

KwaZulu-Natal Province KwaZulu-Natal Province Isifundazwe saKwaZulu-Natali

Provincial Gazette • Provinsiale Koerant • Igazethi Yesifundazwe

(Registered at the post office as a newspaper) • (As 'n nuusblad by die poskantoor geregistreer) (Irejistiwee njengephephandaba eposihhovisi)

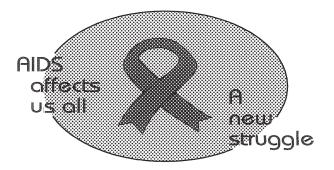
Vol: 15

PIETERMARITZBURG

7 OCTOBER 2021 7 OKTOBER 2021 No: 2327

Part 1 of 2

We all have the power to prevent AIDS



Prevention is the cure

AIDS HEWUNE

0800 012 322

DEPARTMENT OF HEALTH

N.B. The Government Printing Works will not be held responsible for the quality of "Hard Copies" or "Electronic Files" submitted for publication purposes





IMPORTANT NOTICE:

THE GOVERNMENT PRINTING WORKS WILL NOT BE HELD RESPONSIBLE FOR ANY ERRORS THAT MIGHT OCCUR DUE TO THE SUBMISSION OF INCOMPLETE / INCORRECT / ILLEGIBLE COPY.

No future queries will be handled in connection with the above.

Contents

	Ga	zette	Page
No.		Vo.	No.
	MUNICIPAL NOTICES • MUNISIPALE KENNISGEWINGS		
94 95	Business Act 71 of 1991: Mkhambathini Informal Economy Trading Permit Fees Local Government: Municipal Systems Act, 2000 (Act No. 32 of 2000): Planning and Land Use Management	2327	3
	Second Amendment By-Law, 2021	2327	4
	PROVINCIAL NOTICES • PROVINSIALE KENNISGEWINGS		
107	Road Carrier Permits: KwaZulu-Natal	2327	36
108	Local Government Municipal Property Rates Act of 2004: Erratum: Inkosi Langalibalele Municipal Notice	2327	205
109	KwaZulu-Natal Land Administration and Immovable Asset Management Act (2/2014): Notice in terms of		
110	Section 5 (3) of the Act	2327	206
110	KwaZulu-Natal Gaming and Betting Act, 2010 (Act No.8 of 2010): Notice of application received for relocation of a betting business to other premises	2327	210
110	KwaZulu-Natal Dobbelary en Weddery Wet, 2010 (Wet No 8 van 2010): Kennisgewing van aansoeke ontvang		210
110	vir verwydering en verhouding van primêre weddery besighede aan ander premies	2327	212
111	Spatial Planning and Land Use Management Act, 2013 (Act No. 16 of 2013): Request for Public Comment on		
	the Draft KZN Provincial Spatial Development Framework (PSDF) for the KwaZulu-Natal Province	2327	216
112	KwaZulu-Natal Land Administration and Immovable Asset Management Act (2/2014): Various applications	2327	218

MUNICIPAL NOTICES • MUNISIPALE KENNISGEWINGS

MUNICIPAL NOTICE 94 OF 2021



MUNICIPAL NOTICE MKHAMBATHINI INFORMAL ECONOMY TRADING PERMIT FEES

Notice is hereby given in terms of Business Act 71 of 1991 that Mkhambathini Municipal Council has taken a Resolution on 30 June 2021 to the new Informal trading permit fees and penalties as follows:

STALL TYPE	STALL DESCRIPTION	PROPOSED TARRIF INCL VAT
Α	Are well equipped, with electricity, water and fixed structures. They are usually established where there is heavy pedestrian traffic. These markets provide all the advantages of a formal retail outlet, but at a more affordable price and with facilities appropriate to the purchasing patterns and choices of their main consumers	R100.00 per month
В	This type includes traders whose businesses, while not lucrative, are still reasonably viable. These markets have awnings and shelters and individual storage facilities.	R60.00
С	Are linear markets that have a good basic structure on which traders can place their goods These markets operate from business nodes, mostly along streets.	R50.00
D	Are those merely demarcated with a painted out line to indicate trading spaces and have no physical features.	R25.00
Е	Are those that are mobile whether by car or By foot, roving/mobile traders.	R40.00
F	Are those that are trading as tuck shop/ spaza shop	R45.00

ITEM	DETAILS	TARRIF INCL VAT
1	Lost permit	R30.00

OFFENCE	PENALTY
Failure to produce a trading permit upon request	R 50
Dealing in illegal/counterfeit goods	R5000.00 plus 3 months imprisonment
Failure to clean up site after trading	R20 each offence

General:

- 1. Permit application fees are payable when applying for a permit at cashiers or by EFT
- 2. The date on which the determination of permit fees came into operation is on 01 July 2021.
- 3. Permit that expired between March 2020 and June 2021 will remain valid up until December 2022 as per the Ministerial directive issued on 15 July 2021 with notice no 44853. In addition, new permits and licenses issued from 1 July 2021 would also be valid up until 31 December 2022
- 4. This notice is also available on Mkhambathini Municipality's website www.mkhambathini.gov.za.

Mr S Mngwengwe Municipal Manager Mkhambathini Municipality Private Bag X04 Camperdown 3720

MUNICIPAL NOTICE 95 OF 2021



PLANNING AND LAND USE MANAGEMENT SECOND AMENDMENT BY-LAW, 2021

NOTICE IS HEREBY GIVEN that the eThekwini Municipal Council has enacted, by way of resolution in terms of section 12 of the Local Government: Municipal Systems Act, 2000 (Act No. 32 of 2000), the Planning and Land Use Management Second Amendment By-law, 2021 contained hereunder.

Mr Musa Mbhele Acting City Manager

City Hall Dr Pixley KaSeme Street Durban

By 2030 eThekwini will be Africa's most caring and liveable City______



ISICHIBIYELO SESIBILI SOMTHETHO KAMASIPALA OLAWULA EZOKUHLELA NOKUSETSHENZISWA KOMHLABA SIKA-2021

LESI YISAZISO SOKUTHI uMkhandlu kaMasipala waseThekwini, ngesinqumo osithathe ngaphansi kwesigaba 12 somthetho uLocal Government: Municipal Systems Act, 2000 (uMthetho No. 32 ka-2000), usuphasise Isichibiyelo Sesibili Somthetho kaMasipala Olawula Ezokuhlela Nokusetshenziswa Komhlaba, ka-2021, olapha ngenzansi.

Mnu Musa Mbhele iBamba leMenenja yeDolobha

> City Hall Dr Pixley KaSeme Street Durban

By 2030 eThekwini will be Africa's most caring and liveable City______

eTHEKWINI MUNICIPALITY: PLANNING AND LAND USE MANAGEMENT SECOND AMENDMENT BY-LAW, 2021



Adopted by Council on the: 26 August 2021

PLANNING AND LAND USE MANAGEMENT SECOND AMENDMENT BY-LAW, 2021

GENERAL EXPLANATORY NOTE:

[]	Words in bold type in square brackets indicate omissions from the existing
		By-law.
		Words underlined with a solid line indicate insertions in existing By-law.

To amend the eThekwini Municipality: Planning and Land Use Management By law, 2016 so as to insert and amend certain definitions; to amend certain provisions dealing with public participation; to insert provisions dealing with exemptions; to insert provisions regarding refusal of applications; to insert provisions regarding heritage sites; to amend provisions relating to Appeals; to amend provisions relating to composition wof Municipal Planning Tribunal; to insert provisions relating to refusal of applications; to insert Schedules 1, 2 and 3; to amend certain provisions for practicality purposes; and to provide for matters connected therewith.

BE IT MADE by the eThekwini Municipal Council as follows:

Amendment of section 1 of the eThekwini Municipality: Planning and Land Use Management By-law, 2016

- **1.** Section 1 of the eThekwini Municipality: Planning and Land Use Management By-law, 2016 (hereinafter referred to as the principal By-law) is hereby amended by
 - (a) the insertion of the following definition after the definition of 'authorised official':
 - " "Category 1 application" means a complete application which is categorized for consideration and decision making by Council;";
 - (b) the substitution for the definition of 'combined certificate' of the following definition:

- ""combined application" means an application which contains multiple types of land development applications which may be combined and considered in its entirety as provi;ed for in Chapter 8 of this by-law, but excluding a category 1 application;";
- (c) the substitution for the definition of 'compliance certificate' of the following definition:
 - "'compliance certificate' means a certificate issued on-
 - (a) compliance by an applicant with the conditions of approval contained in a decision notice [within six months from the date of notification of the commencement of any operations on the land]; or
 - (b) resolution of a contravention.;";
- (d) the substitution for the definition of 'days' of the following definition:
 - "days" means <u>calendar</u> days, which <u>includes</u> [excludes] Saturdays, Sundays and Public Holidays;";
- (e) the substitution for the definition of 'development rights' of the following definition:
 - ""development rights" means any approval granted to a land development application [development right which is conferred on land by virtue of its zoning; includes a pre-scheme or non-conforming use right and which may be subject to specialist studies];";
- (f) the insertion of the following definition after the definition of 'development rights':
 - " "Deputy Information Officer" means the Office of the Head: City Administration and Secretariat;";
- (g) the insertion of the following definition after the definition of 'diagram':
- ""enforcement officer" has the corresponding meaning as authorized official;";

- (h) the substitution for the definition of 'exemption' of the following definition:
 - ""exemption"; [means a provision contained in the land use scheme where the consent of adjoining or affected owners is required for a particular type of land development application]in the context of section 91A ,it means an exemption from the provisions of this By-law;";
- (i) the substitution for the definition of 'land development' of the following definition:
 - "Iand development" means the erection of building or structures on land, or the change of use of land, including township establishment, the subdivision or consolidation of land or any deviation from the land use or uses permitted in terms of an applicable land use scheme;";
- (j) the substitution for the definition of 'newspaper' of the following definition:
 - ""newspaper" means a <u>local</u> [daily] newspaper circulating in the jurisdiction of the eThekwini Municipal area;";
- (k) the insertion of the following definitions after the definition of 'newspaper':
 - ""non material amendments" means amendments to the Land Use

 Management Scheme deemed by the Municipality to be minor as envisaged in section 28(2)(i);";
- (I) the substitution for the definition of 'public road' of the following definition:
- ""public road" [refers to a street, thoroughfare, path or roadway where the naming rights for that road vests in the Municipality and includes a street, thoroughfare, path or roadway;] means any road, street or thoroughfare or any other place (whether a thoroughfare or not) which is commonly used by the public or any section thereof or to which the public or any section thereof has a right of access, and includes-
 - (a) the verge of any such road, street or thoroughfare;
 - (b) any bridge, traversed by any such road, street or thoroughfare; and
 - (c) any other work or object fonning part of or connected with or belonging to

such road, street or thoroughfare,
where the naming rights for that road vests in the Municipality;";

(m)the substitution for the definition of 'Regional Co-ordinator' of the following definition:

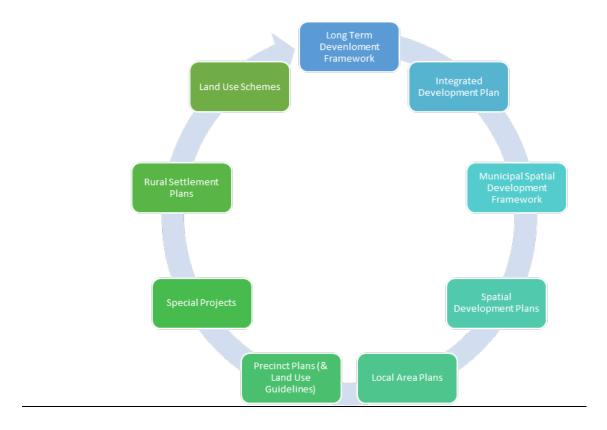
- ""Regional Co-ordinator" means a municipal official who is a Registered Planner who is responsible for any of the regional offices dealing with land use and land use management matters;";
- (n) the substitution for the definition of 'SPLUMA' of the following definition:
- " "SPLUMA" means the Spatial Planning and Land Use [and] Management Act, 2013 (Act No. 16 of 2013);" and
- (o) the substitution for the definition of 'SPLUMA office' of the following definition:
- ""[SPLUMA] Office of the registrar" means the Municipality's Central office for the processing of <u>Tribunal</u> applications and all matters relating to [applications and] appeals;".

Amendment of section 11 of the eThekwini Municipality: Planning and Land Use Management By-law,

- **2.** Section 11 of the principal By-Law is hereby amended by the substitution for section 11 with the following section:
 - "(1) The Development Planning Department of the Municipality—
 - (a) must prepare a Municipal Spatial Development Framework (MSDF) and Wall to Wall Land Use Scheme; and
 - (b) may prepare policies, strategies and special projects and one or more local level spatial plans all of which comprises the Package of Plans and should be read in conjunction with the MSDF, njunction with the MSDF;

the preparation of the package of plans is to assist with translating the strategic intent of the Integrated Development Plan (IDP) and MSDF into land use guidelines and a land use scheme.

(2) The package of plans of the Municipality as set out in the diagram below comprises a series of policies, strategies, special projects and spatial plans prepared through an integrated and iterative process and show the move from policies, strategies and strategic level plans to detailed local and site specific plans:



- (3) The Long-Term Development Framework provides a long term vision for the Municipality to achieve strategic, economic, social and environmental objectives and informs its strategic development direction, strategies and associated action in the long term (between 20-50 years).
- (4) The Integrated Development Plan (IDP) is the principal strategic planning instrument which guides and informs all planning, budgeting, management and decision-making processes in a municipality.

- (5) The Municipal Spatial Development Framework (MSDF) is a framework that—seeks to guide the overall spatial distribution of current and desirable land uses within a municipality in order to give effect to the vision, goals and objectives of the municipal IDP; and
 - (a) provides for the strategic spatial development objectives of the Municipality in the short (0-5), medium (5-10) and long term (10-20+yr), reviewed annually, based on the Long Term Development Framework and IDP.

(6) The Spatial Development Plan (SDP)—

- (a) <u>is used to consolidate, review and update information [related to Sector Plans or specific spatial planning regions; and</u>
- (b) <u>translates the Spatial Development intentions of the MSDF into Land Use, Transport, Environmental and Infrastructure implications.</u>

(7) The local area plan (LAP) is a detailed physical plan—

- a) informed by the recommendations of both the Municipal IDP and SDF [by extension, any relevant SDP] by translating the intentions of these broader plans into a greater level of detail; and
- b) informing the preparation of a future Land Use Management Scheme for the Municipality.
- (8) The primary mandate and focus of precinct plans is to ensure the implementation of broader strategic spatial objectives (as reflected in the MSDFs) at the local level.
- (9) Special Projects provides for the preparation of spatial policy, strategies, plans and guidelines relating to a specific geographic area or theme and may include the City Densification Strategy, Rural Development Strategy, Transit Oriented Development Strategies or Climate Resilience Strategies for Spatial and Land Use Plans Planning etc.
- (10) Rural Settlement Plans, whilst not compulsory, assist with the testing and revision of a Wall-to-Wall Scheme. A Rural Settlement Plan is not cadastrally based

but gives guidance to current and proposed land uses, access and the provision of bulk services. It acts to guide and facilitate orderly development.

(11) The Wall to Wall Land Use Scheme provides for zoning and development control regulations and is the detailed land use management tool and provides for the allocation of potential development rights to public and privately-owned land based on the IDP, MSDF and Package of Plans."

Amendment of section 14 of the eThekwini Municipality: Planning and Land Use Management By-law,

- 3. Section 14 of the principal By-law is hereby amended by-
 - (a) the substitution for paragraph (b) of subsection (2) of the following paragraph:
 - "(b) invite the public to submit written representations in respect of the proposed Land Use Scheme to the Municipality within [60] 30 days after the publication of the notice referred to in paragraph (a);";
 - (b) the substitution for paragraph (e) of subsection (6) of the following paragraph:
 - "(e) the provisions of the Municipal Spatial Development Framework and IDP; [and]";
 - (c) the substitution for paragraph (f) of subsection (6) of the following paragraph:
 - "(f) any land allocation rules set by a Traditional Authority in the area concerned[.]; and";
 - (d) the insertion after paragraph (f) of subsection (6) of the following paragraph:
 - "(g) engineering services to support the land Use Scheme.";
 - (e) the substitution for paragraph (a) of subsection (7) of the following paragraph:

- "(a)specific requirements relating to any special zones identified to address the development priorities of the Municipality; [and]";
- (f) the substitution for paragraph (b) of subsection (7) of the following paragraph:
 - "(b) the variation of conditions of a land use scheme other than a variation which may materially alter or affect conditions relating to the use, size and scale of buildings and the intensity or density of land use[.]; and"; and
- (g) the insertion after paragraph (b) of subsection (6) of the following paragraph: "(c) any restrictions to development rights.".

Amendment of section 18 of the eThekwini Municipality: Planning and Land Use Management By-law,

- 4. Section 18 of the principal By-law is hereby amended by-
 - (a) the substitution for paragraph (b) of subsection (1) of the following paragraph:
 - "(b) to advance the interest of or in the interest of a disadvantaged community; [or]";
 - (b) the substitution for paragraph (c) of subsection (1) of the following paragraph:
 - "(c) in order to further the vision and development goals of the Municipality[.]; or"; and
 - (c) the insertion after paragraph (c) of subsection (1) of the following paragraph:
 - "(d) non material amendment." .

Amendment of section 21 of the eThekwini Municipality: Planning and Land Use Management By-law,

- 5. Section 21 of the principal By-law is hereby amended by-
 - (a) the substitution for subsection (5) of the following subsection:

- "(5) Notwithstanding the provisions of subsection (4), all <u>Category 1</u>, Category 2, Category 3 and special consent applications may only be prepared and compiled by a professional, [person in the built environment who is registered with his or her appropriate governing body, or a person admitted to practice as an attorney in terms of the Attorneys Act, 1979 (Act No. 53 of 1979)
- or as an advocate in terms of the Advocates Act, 1964 (Act No. 74 of 1964) as amended] being a Registered Planner, a person registered in terms of section 18(1)(a) of the Architectural Profession Act, or a person registered in terms of section 13(1)(d) of the Geomatics Professions Act as a Land Surveyor, or a person admitted to practice as an attorney or advocate in terms of the Legal Practice Act 28 of 2014 as amended, or under the direction or in association with such a person who is registered with his or her appropriate governing body.";
- (b) the deletion of subsection (6);
- (c) the deletion of subsection (7); and
- (d) the insertion after subsection (7) of the following subsection:
 - "(8) Prior to the submission of any land development application contemplated in subsection (7), authorisation in terms of the Subdivision of Agricultural Land Act, 1970 (Act No. 70 of 1970) must be obtained if required."

Amendment of section 22 of the eThekwini Municipality: Planning and Land Use Management By-law,

- **6.** Section 22 of the principal By-law is hereby amended by the insertion after subsection (3) of the following subsection:
 - "(4) If the comments or authorisations contemplated in subsection (3) result in material changes in the application, the applicant is required to recirculate the amended application to all internal departments so as to consider the impact of the amendment on their prior approval."

Amendment of section 23 of the eThekwini Municipality: Planning and Land Use Management By-law,

- 7. Section 23 of the principal By-law is hereby amended by-
 - (a) the substitution for paragraph (c) of subsection (2) of the following paragraph:
 - "(c) a comprehensive motivation as outlined in schedule 1 of this Bylaw;"; and
 - (b) the substitution for paragraph (a) of subsection (3) of the following paragraph:
 - "(a) an original or certified copy of a power of attorney;".

Amendment of section 24 of the eThekwini Municipality: Planning and Land Use Management By-law,

- **8.** Section 24 of the principal By-law is hereby amended by the substitution for subsection (1) of the following subsection:
 - "(1) The Municipality must advise the applicant in writing [and, where applicable electronically,] that an application is complete.".

Insertion of sections 24A and 24B into the eThekwini Municipality: Planning and Land Use Management By-law,

9.The principal By-law is hereby amended by the insertion after section 24 of the following sections:

"24A Refusal of an application

- (1) the municipality must refuse to accept an application if-
 - (a) <u>a planning enquiry is required but has not taken place;</u>
 - (b) the municipality has not received the application fee;

- (c) the application does not comply with an information specification,
 lacks necessary information required in terms of Section 23 or
 contains manifestly incorrect information; or
- (d) in the municipality's opinion, a materially similar application was refused within the previous six months and there has been no relevant change in law or policy or the factual considerations upon which the decision to refuse was based have not changed.

24B Heritage sites

- (1) An Applicant who requires a town planning approval in respect of a heritage site must ensure that all the required authorisation and or clearance/s by the relevant authorities are in place prior to the submission of an application to the municipality.
- (2) The Municipality will not accept any application that is within the boundaries of a heritage site if the provisions of subsection(1) are not adhered to.".

Amendment of section 28 of the eThekwini Municipality: Planning and Land Use Management By-law,

- 10. Section 28 of the principal By-law is hereby amended by-
 - (a) the substitution for paragraph (c) of subsection (2) of the following paragraph:
 - "(c) an application for [subdivision and] consolidation;" and
 - (b) the insertion after paragraph (i) of the following paragraph:
 - "(j) a non material amendment.".

Amendment of section 29 of the eThekwini Municipality: Planning and Land Use Management By-law,

- 11. Section 29 of the principal By-law is hereby amended by-
 - (a) the substitution for paragraph (a) of subsection (2) of the following paragraph:

- "(a) an application for a relaxation where the necessary [consent or consents have been obtained;] notification has been issued;";
- (b) the substitution for paragraph (b) of subsection (2) of the following paragraph:
 - "(b) an application for **[exemption]** written consent from the provisions of the land use scheme where the necessary notification or notifications have been issued;"; and
- (c) the deletion of paragraph (c) of subsection (2).

Amendment of section 30 of the eThekwini Municipality: Planning and Land Use Management By-law,

12. Section 30 of the principal By-law is hereby amended by the deletion of subsections (9) and (10).

Amendment of section 32 of the eThekwini Municipality: Planning and Land Use Management By-law,

- 13. Section 32 of the principal By-law is hereby amended by-
 - (a) the substitution of subsection (2) of the following subsection:
 - "(2) An applicant shall only be required to serve written notice of a land development application on adjoining owners, and where applicable, affected owners [requesting their consent] for issuing notification for the following types of applications-";
 - (b) the substitution for paragraph (a) of subsection (2) of the following paragraph:
 - "(a) an application for [exemption] written consent;";
 - (c) the substitution for subsection (3) of the following subsection:
 - "(3) Where an adjoining owner or affected owner <u>has been notified as</u> contemplated in subsection (2) above, and wish to object to the consent, they should furnish the Municipality with valid reasons for objecting to such consent. [does not provide his or her consent in writing to an application

contemplated in subsection (2), such application must be lodged as a special consent application.]"; and

- (d) by the insertion after subsection (3) of the following subsection:
 - "(4) Failure to submit any comments or valid reasons to the notification within the stipulated period will be deemed as consent.".

Amendment of section 33 of the eThekwini Municipality: Planning and Land Use Management By-law,

- **14.** Section 33 of the principal By-law is hereby amended by the substitution of subsection (1) for the following subsection-
 - "33(1) An applicant may **[only]** proceed to give public notice in respect of a land development application once the municipality has confirmed in writing that the application is complete.".

Amendment of section 34 of the eThekwini Municipality: Planning and Land Use Management By-law,

- 15. Section 34 of the principal By-law is hereby amended by-
 - (a) the substitution for paragraph (f) of subsection (1) of the following paragraph:
 - "(f) that written objections must be lodged with the Municipality [and the applicant] within 30 days of—
 - (i) publication of the notice in the newspaper;
 - (ii) delivery of the notice; or
 - (iii) display of the site notice;";
 - (b) the substitution for subsection (2) of the following subsection:
 - "(2) An applicant must give notice of a land development application by:
 - (a) publication thereof once in two <u>local</u> newspapers that circulate in the area: Provided that where the dates of

- publication differ, the date of the last publication is deemed to be the date of publication; and
- (b) simultaneously using other means, which may be required by the municipality which may include announcements through a loudhailer, publication on the municipal website where a copy of the application will be made available for inspection, community notice boards or communication through email or social media."; and
- (c) the substitution for subsection (8) of the following subsection:
 - "(8) Where an adjoining owner or affected owner is a member of a Body Corporate or Home Owners Association, service on the <u>registered adress</u> of Body Corporate or Home Owners Association is deemed to be service on all the owners of the Body Corporate or Home Owners Association."

Amendment of section 35 of the eThekwini Municipality: Planning and Land Use Management By-law,

- **16.** Section 35 of the principal By-law is hereby amended by the substitution for paragraph (b) of subsection (2) of the following paragraph:
 - "(b) an affidavit confirming display of the site notice or site notices for the period concerned; and".

Amendment of section 36 of the eThekwini Municipality: Planning and Land Use Management By-law,

- 17. Section 36 of the principal By-law is hereby amended by-
 - (a) the substitution for subsection (1) of the following subsection:

- "(1) A written objection in respect of any land development application must be served on **[both the applicant and]** the Municipality within the 30 day period allowed for the lodging of objections.";
- (b) the substitution for subsection (2) of the following subsection:
 - "(2) The Municipality must provide the applicant with the objections as soon as reasonably possible, but not more than seven days after the expiry of objection period. An applicant may submit to the Municipality a written response to any objection lodged within 21 days of receiving the objections. [the period contemplated in subsection (1).]"; and
- (c) the insertion after subsection (3) of the following subsection:
 - "(4) An objection that fails to meet the requirements of subsection (3) will be deemed invalid.".

Amendment of section 40 of the eThekwini Municipality: Planning and Land Use Management By-law,

- **18.** Section 40 of the principal By-law is hereby amended by:
 - (a) the substitution for paragraph (b) of subsection (3) of the following paragraph:
 - "(b) a registered Environmental Practitioner; [and] ";
 - (b) the substitution for paragraph (c) of subsection (3) of the following paragraph:
 - "(c) a Senior Legal Advisor, Chief Legal Advisor, Deputy Head or Head of the Municipality's Legal and Compliance Unit[.]; and"; and
 - (c) the insertion after paragraph (c) of subsection (3) of the following paragraph
 - "(d) a registered traffic engineer.".

Amendment of section 42 of the eThekwini Municipality: Planning and Land Use Management By-law,

- **19.** Section 42 of the principal By-law is hereby amended by the substitution of the heading of the section for the following heading:
 - "42. Term of office of external members of Tribunal".

Insertion of section 46A into the eThekwini Municipality: Planning and Land Use Management By-law,

20. The principal By-law is hereby amended by the insertion after section 46 of the following section:

"46.A Effective date of Municipal Planning Approval Authority's decision on application

- 1. A decision on an application for municipal planning approval comes into effect upon—
 - (a) the date of the Record of Decision, if—
 - (i) no comments were received in response to an invitation for the public to comment on the application;
 - (ii) no person has applied for leave to intervene contemplated in section 86(1) before the application was decided; and
 - (iii) the applicant has waived the right to appeal;
 - (b) the expiry of the 21 day period contemplated in section 60(1), if—
 - (i) comments were received in response to an invitation for the public to comment on the application;
 - (ii) a person has applied for leave to intervene contemplated in section 86(1) before the application was decided; or
 - (iii) the applicant has not waived the right to appeal;
 - (c) the date upon which the Presiding Officer of the Municipal Planning Appeal Authority confirmed that an appeal is invalid, if an applicant or a Municipality successfully made an urgent application to declare an appeal invalid, unless the application for municipal planning approval is subject to another valid appeal;
 - (d) the date upon which the Presiding Officer of the Municipal Planning Appeal Authority has confirmed that—

- (i) a decision on an application for municipal planning approval may commence in respect of land that is not affected by the appeal; or
 - (ii) parts of a decision for municipal planning approval that are not affected by the appeal may commence, if an applicant or the Municipality successfully made an urgent application for the partial commencement of a decision to approve an application for municipal approval;
- (e) the date upon which an appeal is withdrawn, unless the application for municipal planning approval is subject to another appeal;
- (f) the finalisation of an appeal, if an appeal was lodged against the decision of a Municipal Planning Authorised Official, or the Municipal Planning Tribunal and—
 - (i) the Chairperson of the Municipal Planning Appeal Authority has not declared the appeal invalid; or
 - (ii) granted approval for the partial commencement of the decision of the Municipal Planning Approval Authority in respect of the properties or parts of the decision of the Municipal Planning Approval Authority."

Amendment of section 49 of the eThekwini Municipality: Planning and Land Use Management By-law,

- 21. Section 49 of the principal By-law is hereby amended by-
 - (a) the deletion of subsection (4).
 - (b) the substitution for subsection (6) of the following subsection:
 - "(6) An applicant must submit the original title deed together with the decision notice, the certificate issued by the Municipality confirming compliance with conditions of approval, [and the proof of notice given in subsection (4),] to the Registrar of Deeds and Surveyor-General within the prescribed timeframes in order for the appropriate entries and endorsements on any relevant register, title deed, diagram or plan to be made in the respective offices."

Amendment of section 50 of the eThekwini Municipality: Planning and Land Use Management By-law,

- 22. Section 50 of the principal By-law is hereby amended by:
 - (a) the substitution for paragraph (a) of subsection (7) of the following paragraph:
 - "(a) compliance with the imposed conditions of establishment; [and]";
 - (b) the substitution for paragraph (b) of subsection (7) of the following paragraph:
 - "(b)in order to further the vision and development goals of the Municipality[.] ;and" ;and
- (c) the insertion after paragraph (b) of subsection (7) of the following paragraph:
 - "(c) necessary guarantees for services have been provided where applicable, and as per the provisions of Schedule 3.".

Amendment of section 60 of the eThekwini Municipality: Planning and Land Use Management By-law,

- 23. Section 60 of the principal By-law is hereby amended by-
 - (a) the substitution for subsection (1) of the following subsection:
 - "(1) A person whose rights are affected by a decision taken by a decision maker in terms of this By-law may appeal against that decision by lodging a Notice of Appeal setting out the grounds of appeal together with the prescribed administration fee where applicable with the Municipal Manager within 21 days of the date of notification of the decision.";
 - (b) the substitution for subsection (4) of the following subsection:
 - "(4) A person who has lodged an appeal with the Municipal Manager must also simultaneously serve the Notice of Appeal on the applicant, any

person who was granted intervener status. [,and any other person who has noted an appeal against the same decision.]";

- (c) the substitution for subsection (5) of the following subsection:
 - "(5) Any person who has been served with a Notice of Appeal contemplated in subsection (4) may oppose the appeal by submitting a Notice to Oppose Appeal setting out their grounds of opposition to the Municipality within 21 days of receipt of the Notice of Appeal."; and
- (c) by the insertion after subsection (6) of the following subsections:
 - "(7) No appeal or opposition to an appeal may be supplemented after submission to the Municipality as contemplated in subsection (1) and (5).
 - (8) No appeal or opposition to an appeal may be entertained after the expiry of the 21 day period as contemplated in subsection (1) and (5).".

Amendment of section 61 of the eThekwini Municipality: Planning and Land Use Management By-law,

- **24.** Section 61 of the principal By-law is hereby amended by the substitution for the section with the following section:
 - **"61. Access to records.**(1) Any person who requires access to records or documents relating to a land development application must make such request in writing to the Office of the Deputy Information Officer in the prescribed form.
 - (2)Notwithstanding the provisions of subsection (1), any person who intends lodging an objection in terms of section 36(1) or an appeal in terms of Section 60(1) may request access to such records or documents relating to the land development application they intend to object or appeal against in writing directly from the office of the Registrar: Provided that the request shall not affect the timeframes provided in section 36(1) and 60(1) and that the provisions of the Promotion of Access to Information Act are adhered to in considering the request."

Amendment of section 63 of the eThekwini Municipality: Planning and Land Use Management By-law,

- 25. Section 63 of the principal By-law is hereby amended by-
 - (a) the deletion of subsection (1);
 - (b) the substitution for subsection (2) of the following subsection:
 - "(2) The [Appeal Authority] <u>Municipal Manager</u> may on receipt of the <u>appeal</u> documentation [contemplated in subsection (1)] screen the documentation to determine whether-
 - (a) the Notice of Appeal and Notice to Oppose Appeal, where applicable, have been fully completed and signed;
 - (b) the Notice of Appeal and where applicable, the Notice to Oppose Appeal have been submitted within the required timeframes;
 - (c) service of the Notice of Appeal has been effected on all the necessary persons;
 - (d) proof of payment is furnished; and
 - (e) the Appeal Authority has jurisdiction over the appeal."; and
 - (c) the substitution for subsection (3) of the following subsection:
 - "(3) The **[Appeal Authority]** Municipal Manager must notify all parties in writing that an appeal shall not be entertained where the—
 - (a) appeal has been submitted outside the permitted timeframes; [or]
 - (b) Appeal Authority does not have jurisdiction over the appeal; or
 - (c) the documentation referred to in subsection (2) is not in order.".

Amendment of section 64 of the eThekwini Municipality: Planning and Land Use Management By-law,

- 26. Section 64 of the principal By-law is hereby amended by-
 - (a) the substitution for subsection (1) of the following subsection:

- "(1) The Appeal Authority must consider and decide on an appeal within [100] 150 days of receipt of the documentation from the Municipal Manager contemplated in section 60(1)."; and
- (b) the substitution for subsection (3) of the following subsection:
 - "(3) Should the **[The]** Appeal Authority decide to proceed with an oral hearing, the Appeal Authority must notify the parties of the date, time and place of the appeal hearing 14 days prior to the commencement of the hearing.".

Amendment of section 72 of the eThekwini Municipality: Planning and Land Use Management By-law,

27. Section 72 of the principal By-law is hereby amended by the deletion of the entire section.

Amendment of section 75 of the eThekwini Municipality: Planning and Land Use Management By-law,

28. Section 75 of the principal By-law is hereby amended by the deletion of subsection (4) in its entirety.

Amendment of section 76 of the eThekwini Municipality: Planning and Land Use Management By-law,

- 29. Section 76 of the principal By-law is hereby amended by-
 - (a) the substitution for paragraph (j) of subsection (1) of the following paragraph:
 - " (j) the managing agent, where the owner of the land is absent from the Republic ofSouth Africa, trustees or directors of companies cannot be located or where the Municipality has, after reasonable attempts, not been able to determine his or her whereabouts; **[or]** ";
 - (b) the insertion after paragraph (j) of subsection (1) of the following paragraph:
 - "(jA) 'a trustee', in the case of a property in a trust; or"; and

(c) the insertion after subsection (10) of the following subsection:

"(11) Any person who complies with the compliance notice, must after doing so submit a compliance affidavit to the Municipality.".

Amendment of section 87 of the eThekwini Municipality: Planning and Land Use Management By-law,

30. Section 87 of the principal By-law is hereby amended by the substitution for subsection (2) of the following subsection:

"(2) A new owner must inform the Municipality in writing that he or she wishes to continue with the land development application and provide the necessary contact details <u>prior to the decision being made.</u>";

Insertion of section 89A into the eThekwini Municipality: Planning and Land Use Management By-law,

31. The principal By-law is hereby amended by the insertion after section 89 of the following section:

"89A. Calculation of number of days

If this By-law prescribes a period for performing an action, the number of days must be calculated by excluding the first day, and by including the last day, unless the last day happens to fall on a Saturday, Sunday or public holiday, in which case the first work day immediately following the Saturday, Sunday or public must be regarded as the last day of the period."

Insertion of section 91A into the eThekwini Municipality: Planning and Land Use Management By-law,

32. The principal By-law is hereby amended by the insertion after section 91 of the following section:

"91A. Exemption

- (1) The Municipality may in writing exempt an application from compliance with the provisions of this By-Law to reduce the financial or administrative burden of
 - (a) the provision of housing with the assistance of a state subsidy;
 - (b) the alignment of municipal development goals with its IDP, SDF and Local Area Plan;
 - (c) the incremental upgrading of an existing settlement; or
 - (d) the installation of other municipal and public infrastructure.
- (2) The Municipality may in writing exempt a person, group of persons or an area of land within the area of jurisdiction of the Municipality from the application of a provision or the whole of this By-Law for a specified period and the exemption may be subject to a condition stated in the exemption, and the Municipality may withdraw or amend the exemption at any time.
- (3) The Municipality must publish an exemption on its website.".

Insertion of Schedule 1, Schedule 2 and Schedule 3 into the eThekwini Municipality: Planning and Land Use Management By-law,

33. The principal By-law is hereby amended by the insertion after section 92 of the following Schedules:

"Schedule 1

MOTIVATIONAL REPORT GUIDELINES

General Criteria for the consideration of Applications:

A comprehensive explanation substantiating the application is required. The extent of this report will vary from one application to the next, depending on the sensitivity of the environment and the size of the proposed development. The following guidelines must be followed when compiling such a report:

1. CONTENT OF THE REPORT: GENERAL INFORMATION

Provide clear and holistic information on the particulars for the proposed application. General information must include the following:

- (A) PROPOSED DEVELOPMENT Discuss and provide an overview of what the proposed application entails. Discuss the accessibility of the property regarding the existing urban development, the main road network, and other infrastructure, as well as the effect of additional traffic, if any, on the environment. In the case of a rezoning to a sub-divisional area, the availability of land units with similar characteristics and the expected pace of development of such units must also be discussed.
- (B) CHARACTER OF THE ENVIRONMENT Discuss the degree of compatibility of the proposed change in land use with the types of land uses in the surrounding area, the accommodation density (e.g. sizes of properties), historical architectural or conservation worthy areas, natural assets, number of community facilities, privacy of neighbours, street scenes, views etc.
- (C) DESIRABILITY OF THE PROPOSED UTILISATION Discuss the potential of the property for other uses, e.g. agriculture (in and existing agricultural area) / conservation (of natural and urban environments) / mining (e.g. are there any economically exploitable minerals on the property? /recreation (especially along the coast) and how the proposal will influence the potential. And the benefit of the proposed utilisation of land will have for the surrounding property owners.
- (D) INVESTIGATIONS CARRIED OUT IN TERMS OF OTHER LAWS WHICH ARE RELEVANT TO THE CONSIDERATION OF THE APPLICATION; Discuss and provide evidence that prior investigations where done. This is done where the proposed application will be influenced by other laws such as the National Heritage Resources Act, Environmental Management: Air Quality, National Environmental Integrated Coastal Management Act, NEMA, Subdivision of Agricultural Land Act, Occupational Health and Safety Act, Management: Waste and the National Water Act etc.
- (E) THE IMPACT OF THE PROPOSED LAND DEVELOPMENT ON MUNICIPAL ENGINEERING SERVICES Discuss the possibility of the provision of services (do you anticipate any problems?); what type of services will be provided; what the cost of providing such services will be and whether it will be desirable to provide such services (e.g. how it would affect the natural environment) possible pollution, etc. Further discuss the accessibility of the property regarding the existing urban development, the main road network, and other

infrastructure, as well as the effect of additional traffic, if any, on the environment. In the case of a rezoning to a sub-divisional area, the availability of land units with similar characteristics and the expected pace of development of such units must also be discussed.

(F) CONSIDERATION OF FORWARD PLANNING AND LAND USE DOCUMENTS Discuss whether the proposed land use is in line with the relevant zoning scheme regulations and forward planning documentation. If the proposed land use is it is not in line with the aforementioned documentation, then the applicant should motivate as to why the application should be considered.

The following is a list of planning documents which must be considered:

- Integrated development plan, including the municipal spatial development framework;
- Applicable local spatial development frameworks adopted by the municipality;
- (G) PLANNING PRINCIPLES As part of the motivation the applicant must also indicate that the policies, principles of planning, development norms and criteria as set out set in Section 42 of the Spatial Planning and Land Use Management Act, 2013 (ACT 16 of 2013) (SPLUMA) was regarded and that the proposed application is incompliance with them.

The principles are compiled and defined below: It is important to note that the explanations below are not legislative definitions, but rather an attempt at exploring each development principle:

'SPATIAL JUSTICE', refers to the need to redress the past apartheid spatial development imbalances and aim for equity in the provision of access to opportunities, facilities, services and land. In the broadest sense, it seeks to promote the integration of communities and the creation of settlements that allow the poorest of the poor to access opportunities. In a spatially just settlement, opportunities and access are provided to those whose historical access and opportunities have been impeded by the practice of apartheid spatial planning. Land development procedures must include provisions that accommodate access to, and facilitation of, security of tenure and the incremental upgrading of informal areas.

'SPATIAL SUSTAINABILITY' essentially refers to a sustainable form of development. A part of this means promoting less resource consuming development typologies that promote compaction, pedestrianisation and mixed-use urban environments which allow for the development of a functional public transport system and space economy. A spatially sustainable settlement will be one which has an equitable land market, while ensuring the protection of valuable agricultural land, environmentally sensitive and biodiversity rich areas, as well as scenic and cultural landscapes and ultimately limits urban sprawl.

EFFICIENCY refers to the need to create settlements that optimise the use of space, energy, infrastructure, resources and land. Inherent in this statement is the need to promote densification and diverse development typologies. This also has to do with the manner in which the settlement itself is designed and functions, which should reduce the need to travel long distances to access services, facilities and opportunities. Efficiency also refers to decision making procedures which are designed to minimise negative financial, social, economic or environmental impacts. In addition, efficiency refers to the need for development application procedures that are efficient and streamlined.

'SPATIAL RESILIENCE' in the context of land use planning refers to the need to promote the development of sustainable livelihoods for the poor (i.e. communities that are most likely to suffer the impacts of economic and environmental shocks). Spatial resilience also refers to the requirement for flexibility in spatial plans, policies and land use management systems to ensure sustainable livelihoods in communities most likely to suffer the impacts of economic and environmental shocks. The spatial plans, policies and land use management systems should enable the communities to be able to resist, absorb and accommodate these shocks and to recover from these shocks in a timely and efficient manner, which includes the preservation and restoration of essential basic infrastructure and functions, but also adaptation in order to ensure increased resilience in terms of future shocks;

'GOOD ADMINISTRATION' in the context of land use planning refers to the promotion of integrated, consultative planning practices in which all spheres of government and other role-players to ensure that a joint planning approach is pursued. Furthermore, it is critical that decisions made in terms of land use planning seek to minimise the negative financial, social, economic and environmental impacts of a development. Furthermore, 'good administration' in the context of land use planning, refers to a system which is efficient, well run and where the timeframe requirements are adhered to.

2. PHOTOS If possible photos of the area under application should be submitted to clarify certain aspects of the application.

Schedule 2

Administrative penalty for failing to obtain prior municipal planning approval

- 1.(1) The Municipality may impose an administrative penalty when it grants municipal planning approval for a building that has been erected without its prior approval or the use of land without its prior approval.
- (2) The Municipality must consider the following matters when it determines whether to impose an administrative penalty and the amount to impose, if applicable—

- (a) the municipality's policy on the imposition of an administrative penalty in terms of this By-law, if any:
- (b) the Municipality's Land Use Scheme, the Municipality's Integrated Development Plan, including its Spatial Development Framework, in terms of section 25(1) of the Municipal Systems Act;
- (c) if the use of the land is similar or compatible with other land uses in the surrounding area, irrespective of whether or not the surrounding land uses have planning approval;
- (d) site specific circumstances in favour or against the use of the land for the purpose for which it is used;
- (e) whether the applicant was the owner or occupant of the land at the time that the buildings were erected on the land or the land was used without prior planning approval;
- (f) the extent to which the applicant has co-operated with the Municipality;
- (g) whether any act, omission or negligence by the Municipality contributed to the failure to obtain prior planning approval;
- (h) the nature, duration and impact of the activity for which prior municipal planning approval was not obtained;
 - (i) the extent and value of any significant profit or other benefit derived from the failure by the applicant to obtain prior municipal planning approval;
- (j) any loss or damage suffered by the Municipality or a third party as a result of the applicant or the person that erected buildings on the land or used the land without prior planning approval's failure to obtain prior municipal planning approval;
- (k) whether the applicant has previously been found in contravention of this By-law or any other planning law.

(3) An administrative penalty may not exceed—

- (a) the value of any building or part of a building erected without the Municipality's prior approval; or
- (b) the value of the unlawful activity, if—
 - (i) the unlawful activity is performed in an existing building that was previously lawfully used for a different purpose; or
 - (ii) the unlawful activity is not performed in a building.
- (4) Unless proven otherwise, the value of an unlawful activity must be regarded as 10% of the aggregate annual turnover generated by the activity—

- (a) calculated over the last 36 months of operation; or;
- (b) if it has been in operation for less than 36 months, calculated over the period that the activity has been in operation.
- (5) The applicant bears the onus of proving the value of the building or part thereof or the value of the unlawful activity.
- (6) The Municipality may request proof from an applicant to substantiate the amount claimed by it to be the value of the building or part thereof or the value of the unlawful activity.
- (7) The Municipality may refuse an application for rectification of a contravention, if an applicant failed to submit adequate proof of the value of the building or part thereof or the value of the unlawful activity.
- (8) The Municipality must specify the period or date by which the administrative penalty must be paid in its Record of Decision, which may not be more than 3 years after notice of municipal planning approval was served on the applicant.
- (9) An administrative penalty imposed in terms of this section constitutes a levy that must be paid in full before the transfer of a property may be registered as contemplated in section 118(1) of the Municipal Systems Act.
- (10) Municipal planning approval does not lapse as a result of failure by an applicant to pay an administrative penalty within the period specified in the Municipality's Record of Decision.
- (11) An applicant may claim an amount equivalent to the amount paid as an administrative penalty to the Municipality together with the costs that he or she incurred in paying the administrative penalty from—
 - (a) the person who owned the land at the time that the building was erected on the land without the municipality's prior approval; or
 - (b) the person who first conducted the unlawful activity, if—
 - (i) the unlawful activity is performed in an existing building that was previously lawfully used for a different purpose; or
 - (ii) the unlawful activity is not performed in a building.

Schedule 3

Development charge

- (1) The applicant must pay a development charge to the Municipality in respect of the provision and installation of bulk engineering services and link engineering services in accordance with a policy adopted by the Municipality, or in accordance with applicable legislation.
- (2) The Municipality may grant an exemption or rebate from the payment of development charges in accordance with a policy approved by the Municipal Council or in accordance with applicable legislation.
- (3) The development charge is subject to annual escalation as provided for in the approved policy." .

Short title and commencement

34. This By-law is called the eThekwini Municipality: Planning and Land Use Management Second Amendment By-law, 2021 and comes into operation on the date of publication in the *Provincial Gazette*.

1)

Provincial Notices • Provinsiale Kennisgewings

PROVINCIAL NOTICE 107 OF 2021



GAZETTE

LGKZNG18-2021-SEP

REGION: ALL

Applicant Address: 15 CHARLES SLATER AVENUE MAIDSTONE VILLAGE

Existing Licence Holder Address: NOT APPLICABLE

1 X 9-16 (SEATED) + 0 (STANDING)

Operating Licence Number: LKNKZN0145850

MAIDSTONE 4399

Application Number: APP0131046 Gazette Number: LGKZNG18-2021-SEP

Applicant: MP SIBIYA ID NO. 6504305353083 3)

Association: INANDA TAXI OWNERS ASSOCIATION

Existing Licence Holder: NOT APPLICABLE ID NO. NOT APPLICABLE 5)

Vehicle Type: MINIBUS TAXI 9)

Type of application: NEW OPERATING LICENCE

11)

Region: GREATER NORTH

2206OA21004R00049208 - 1, MTSEBHENI TO DURBAN VIA EKUKHANYENI.

1.1 EKUKHANYENI TO DURBAN FROM EMTSHEBHENI TAXI RANK(DESPATCHING POINT)ONM25/MR93, ALONG MR93, AROUND THA CIRCLE, PROCEED AND TURNING RIGHT INTO M27, ALONG M27 AND PROCEED INTO EKUKHANYENI, RETURN ALONG M27, TURNING LEFT INTO M893, ALONG M893, INTO KWAMASHU HIGHWAY(M25), ALONG M26, RIGHT INTO N2, ALONG THE N2, TURNING LEFT AT THE OFF-RAMP TO M21 (INANDA ROAD), LEFT INTO INANDA ROAD, INTO SEA COW LAKE ROAD, RIGHT INTO NORTH COAST ROAD, INTO WINTO SEA COW

4)

6)

8)

10)

2206RP21004R00049209 - AMATIKWE TO DURBAN
FROM EMTSHEBHENI TAXI RANK ON MR25/MR93, ALONG MR93, AROUND THE CIRCLE, PROCEED TURNING RIGHT INTO M27, AND PROCEED TO
AMATIKWE(SS), AND RETURN ALONG M27, TURN LEFT INTO MR93, ALONG MR93, INTO KWAMASHU HIGHWAY(M25), ALONG M25, RIGHT INTO N2,
ALONG N2, LEFT INTO INANDA ROAD (M21) OFF-RAMP, LEFT INT INTO INANDA ROAD, ALONG RIANDA ROAD, INTO SEA COW LAKE ROAD, RIGHT INTO
NORTH COAST ROAD, INTO UMGENI ROAD. 12.2

2206OA21004R00049210 - NYONI THWELENYE TO DURBAN

FROM EMTSHEBHENI TAXI RANK ON MR25/MR93, AROUND THE CIRCLE, TURNING RIGHT INTO M27, ALONG M27, PASSING HLOLOHOLO AND PROCEED ALONG ALONG ROAD TO NYONI THWELENYE, AND RETURN TO M27, ALONG M27, LEFT INTO MR93, ALONG MR93, INTO MR936, INTO KWAMASHU HIGHWAY(M25), ALONG M25, RIGHT INTO HE N2, LEFT INTO INANDA ROAD (M21) OFF-RAMP, LEFT INTO INANDA ROAD, ALONG INANDA ROAD, ALONG INANDA ROAD, NOTO SEA COW LAKE ROAD, RIGHT INTO NORTH COAST ROAD, INTO UMGENI ROAD AND CONTINUE AS PER (1.4) OR (1.5) BELOW.

12.4 2206OA2206LS00049211 - 1.4 MTSHEBHENI TO DURBAN VIA NGOQOKAZI.

FROM THE STARTING POINT AT EMTSHEBHENI TAXI RANK ON MR25/MR93, ALONG MR93 AROUND THE CIRCLE, TURNING RIGHT INTO M27, ALONG M27, LEFT INTO MR93/M25, ALONG M25, INTO KWA-MASHU HIGHWAY(M25), TURN RIGHT INTO N2, ALONG THE N2, TURN LEFT INTO THE M21 (INANDA ROAD)OFF-RAMP, LEFT INTO M21, INTO SEA COW LAKE ROAD, RIGHT INTO NORTH COAST ROAD, INTO SOLDIER'S WAY AND PROCEED TO SOLDIER'S WAY TAXI RANK, OR RIGHT INTO LEOPOLD STREET, RIGHT INTO WARWICK AVENUE, INTO CENTENARY ROAD AND PROCEED TO CENTENARY ROAD

2206OA2206LS00049212 - 1.5 EMTSHEBHENI TO DURBAN VIA CONGO INANDA: 12.5

22060A2206LS00049212 - 1.5 EM I SHEBHENI TO DURBAN VIA CONGO INANDA:
CONGO TO DURBAN
FROM THE STARTING POINT AT EMSTHEBHENI TAXI RANK ON M25/MR93, ALONG MR93 AROUND THE CIRCLE, TURNING RIGHT INTO M27, ALONG M27,
TURNING RIGHT INTO UN-NAMED ROAD AND PROCEED TO CONGO AND RETURN ALONG THE SAME ROUTE TURNING LEFT INTO M27, ALONG M27,
TURN LEFT INTO MR93, ALONG MR93, INTO KWAMASHU HIGHWAY (M25), INTO NORTH COAST ROAD (R12), INTO UMGENI ROAD, (INTO SOLDIER'S WAY
AND PROCEED TO SOLDIER'S WAY TAXI RANK), OR (RIGHT INTO LEOPOLD STREET, RIGHT INTO WARWICK AVENUE, INTO CENTENARY ROAD, AND
PROCEED TO CENTENARY ROAD TAXI RANK).

ALTERNATIVELY ALTERNATIVELY

ALTERNATIVELY
UMGENI ROAD, (LEFT INTO ARGYLE ROAD, RIGHT INTO BRICKHILL ROAD, INTO POINT ROAD, RIGHT INTO BAY TERRACE, RIGHT INTO STANGER
STREET, LEFT INTO ORDNANCE ROAD, LEFT INTO SOLDIER'S WAY, RIGHT INTO QUEEN STREET, RIGHT INTO FILD STREET AND PROCEED TO
SOLDIER'S WAY TAXI RANK), SOLDIER'S WAY, RIGHT INTO QUEEN STREET, INTO RUSSEL STREET, LEFT INTO LEOPOLD STREET, RIGHT INTO
WARWICK AVENUE, INTO CENTENARY ROAD AND PROCEED TO CENTENARY ROAD TAXI RANK. SOLDIER'S WAY, RIGHT INTO PINE STREET, INTO
RUSSEL STREET, LEFT INTO LEOPOLD SREET, RIGHT INTO WARWICK AVENUE, INTO CENTENARY ROAD AND PROCEED TO CENTENARY ROAD
RANK. RIGHT INTO LEOPOLD STREET, RIGHT INTO WARWICK AVENUE, RIGHT INTO ALICE STREET, RIGHT INTO SOLDIER'S WAY AND PROCEED TO
SOLDIER'S WAY TAXI RANK.

12.6 2206OA21004R00049213 - EMSTHEBHENI TO DURBAN VIA EMACHOBENI (INANDA) / GWALA'S HOUSE

FROM THE STARTING POINT AT EMSTHABHENI TAXI RANK ON M25/MR93, ALONG MR93, AROUND THE CIRCLE, PROCEED STRAIGHT PASSING INANDA POLICE STATION, ALONG NEWLANDS EXPRESS WAY TURNING LEFT INTO DALMENY ROAD, CONTINUE PASSING (ETHEMBENI) STORE TO EMEPHENI.

ALONG DALMENNY ROAD, TURNING LEFT INTO NEWLANDS EXPRESS WAY, PROCEED ALONG NEWLANDS EXPRESS WAY TO GWALA'S HOUSE AND RETURN ALONG NEWLANDS EXPRESS WAY, INTO MP39, ALONG MR39, INTO KWAMASHU HIGHWAY (M25), ALONG M25, RIGHT INTO N2, ALONG N2, LEFT INTO M25 (OFF-RAMP, (LEFT INTO M21 (INANDA ROAD), ALONG M21, INTO SEA COW LAKE ROAD, RIGHT INTO NORTH COAST ROAD, RIGHT INTO NORTH COAST ROAD OR PROCEED ALONG THE OFF-RAMP, TURN LEFT INTO M19 (UMGENI ROAD) INTO UMGENI ROAD (R102), ALONG UMGENI ROAD, AND CONTINUE AS PER (1.4) OR (1.5).

127 2206OA21004B00049214 - NGONGWENLTO DUBBAN

FROM THE TAXI RANK AT EMSTHEBHENI ON M25/MR93, ALONG MR93 PASSING THE TRAFFIC CIRCLE INTO NEWLANDA EXPRESS WAY (P138), ALONG P138, TURING RIGHT AFTER PASSING EMASTEBHENI, CONTINUE ALONG THE ROADP138, TURNING RIGHT AFTER PASSING EMASTEBHISINI, CONTINUE ALONG THE ROAD TURNING RIGHT INTO OLD MACHOBENI ROAD, TURN LEFT NEAR THE OLD POST OFFICE BUILDING AND CONTINUE PASSING ZIMELENI STORE CONTINUE PASSING VUSUKUKHANYA PRIMARY SCHOOL. AT THE T-JUNCTION WITH M27 AND PROCEED UNTIL THE T-JUNCTION WITH M27 AND PROCEED TO EMTSHEBHENI TAXI RANK ON M25/MR93.



GAZETTE LGKZNG18-2021-SEP

REGION: ALL

2206OA21004R00049215 - EMTSHEBHENI TO DURBAN VIA NAMIBIA (INANDA):

NAMIBIA TO DURBAN

NAMIBIA TO DURBAN
FROM THE STARTING POINT AT EMTSHEBHENI TAXI RANK ON M25/MR93, ALONG MR93 AROUND THE CIRCLE, PROCEED STRAIGHT PASSING INANDA
POLICE STATION, ALONG NEWLANDS EXPRESS WAY, TURNING INTO F16 TREE ROAD, ALONG F16 TREE ROAD, TURNING LEFT INTO AN UN-NAMED
ROAD TO NAMIBIA, CONTINUE ALONG AN UN-NAMED ROAD, TURN RIGHT INTO F16 TREE ROAD, RIGHT INTO NEWLANDS EXPRESS WAY, ALONG
NEWLANDS EXPRESS WAY, INTO MR93, ALONG MR93, INTO KWAMASHU HIGHWAY (M25), ALONG M25, TURN RIGHT INTO N2, ALONG N2, LEFT INTO
M21 OFF-RAMP, CONTINUE ALONG THE OFF-RAMP TO THE INTERSECTION WITH M19 (UMGENI ROAD), LEFT INTO M19, INTO UMGENI ROAD (R102), ALONG UMGENI ROAD AND CONTINUE AS PER (1.4) OR (1.5) ABOVE.

12.9

2206OA21004R00049216 - INANDA TO DURBAN
INANDA GLEBE/ NAMIBIA/ MASTEBHINI/ NONHLANHLA'S PLACE FROM EMTSHEBHENI TAXI RANK ON M25/MR93, ALONG THE M25, PASSING THE
TRAFFIC CIRCLE, INTO NEWLANDS EXPRESS WAY (P138), PASSING INANDA POLICE STATION-(INTO EMASTEBHISINI OR TURA LEFT INTO BHEKUZULU
DRIVE, ALONG BHEKUZULU DRIVE, TURN LEFT INTO A ROAD LEADING TO NAMIBIA AND RETURN TURNING TO BHEKUZULU DRIVE OR TURNING LEFT
INTO ITHENDE DRIVE PASSING THE FIRST LEFT, TURNING LEFT JUST BEFORE ETHEMBENI BUTCHERY, ALONG THIS ROAD UNTIL THE T-JUNCTION
WITH BHEKUZULU DRIVE, TURN LEFT INTO BHEKUZULU DRIVE, RIGHT INTO P138 AND PROCEED TO TAXI RANK IN EMTSHEBHENI ON M25/MR93.

2206OA21004R00049217 - EMTSHEBHENI TO UMHLANGA ROCKS 12.10

FROM EMTSHEBHENI TAXI RANK ON M25/MR93, ALONG MR93, INTO KWAMASHU HIGHWAY (M25), ALONG THE M25, LEFT INTO THE N2, ALONG THE N2, LEFT INTO AN OFF-RAMP TO THE M41, RIGHT INTO THE M41, ALONG THE M41, LEFT INTO AN OFF-RAMP TO UMHLANGA ROCKS DRIVE, LEFT INTO UMHLANGA ROCKS DRIVE, INTO LIGHTHOUSE ROAD, LEFT INTO TANAGER WAY TO AN APPROVED TAXI RANK ON TANAGER WAY.

12.11 2206OA21004R00049218 - INANDA TO DURBAN

22000/22/1004-00049216 - IMANDA 10 DURBAN FOR STANDAY OF THE ABOVE ROUTES IN 1 TO DURBAN: VIA SPHAGHETTI JUNCTION.
INTO MR93, ALONG MR93, INTO KWAMASHU HIGHWAY (M25), ALONG M25 TURN RIGHT INTO THE N2, ALONG THE N2, LEFT INTO THE N3 ON RAMP,
ALONG THE N3, INTO OLD DUTCH ROAD ? (LEFT INTO CENTENARY ROAD AND PROCEED TO CENTENARY ROAD TAXI RANK) OR (INTO ALICE STREET,
RIGHT INTO SOLDIERS WAY AND PROCEED TO SOLDIERS WAY TAXI RANK AND RETURN AS FOLLOWS: RETURN ROUTES:

4.1. FROM CENTENARY ROAD TAXI RANK RETURN TO WESTERN FREEWAY, M3 AND RETURN TO STARTING POINT ALONG THE SAME ROUTE IN

2. FROM SOLDIERS WAY TAXI RANK INTO PINE STREET AND PROCEED TO THE WESTERN FREEWAY (N3) AND RETURN TO THE STARTING POINT AS

5 FROM ANY OF THE ABOVE STARTING POINTS TO DURBAN VIA NORTH COAST BOAD.

INTO MR93, ALONG THE MR93, INTO KWAMASHU HIGHWAY (M25), ALONG M25, INTO NORTH COAST ROAD, INTO UMGENI ROAD AND CONTINUE AS PER(1.4) OR (1.5) ABOVE.

2206OA21004R00049219 - EMTSHEBHENI TO DURBAN. 12.12

22000A2100400049219 - EMISTEDERENI TO DURBAIN.
FROM EMTSHEBHENI TAXI RANK ON M25/MR93, ALONG MR93, INTO KWAMASHU HIGHWAY (M25), ALONG THE M25, LEFT INTO THE N2, ALONG THE N2, LEFT INTO AN OFF-RAMP TO THE M41, RIGHT INTO THE M41, ALONG THE M41, LEFT INTO AN OFF-RAMP TO UMHLANGA ROCKS DRIVE, LEFT INTO UMHLANGA ROCKS DRIVE, LEFT INTO TANAGER WAY TO THE APPROVED TAXI RANK IN TANAGER WAY. RETURN ROUTE:

UMHI ANGA ROCKS TO EMTSHEBHENI

FROM AN APPROVED TAXI RANK IN TANAGER WAY, ALONG TANAGER WAY, RIGHT INTO LAGOON DRIVE, RIGHT INTO LIGHTHOUSE ROAD, INTO UMHLANGA ROCKS DRIVE, ALTERNATE 1

RIGHT INTO THE ON-RAMP TO THE M41, ALONG THE M41, LEFT INTO THE N2, ALONG THE N2, LEFT INTO THE OFF-RAMP TO KWAMASHU HIGHWAY (M25), RIGHT INTO KWAMASHU HIGHWAY, ALONG M25, INTO MR93, AND PROCEED TO EMTSHEBHENI TAXI RANK ON M25/MR93. ALTERNATE 2

AL LENIVA LE 2 UMHLANGA ROCKS DRIVE, RIGHT INTO BLACKBURN ROAD, RIGHT INTO NORTH COAST ROAD, INTO KWAMASHU HIGHWAY (M25), ALONG THE M25, INTO MR33 AND PROCEED TO EMTSHEBHENI TAXI RANK ON M25/MR93. RESTRICTION

NO SETTING DOWN OF PASSENGERS ON UMHLANGA ROCKS DRIVE AND BLACKBURN ROAD ON RETURN LEG, PASSENGERS TO BE DROPPED OFF

2206OA21004R00049220 - PUTCO DEPORT TO DURBAN VIA MSHAYAZAFE. 12.13

> FROM EMTSHEBHENI TAXI RANK ON M25/MR93, ALONG M25, TURN RIGHT INTO KWAMSHAYAZAFE (OLD CASSIM STORE), PROCEED ALONG THAT ROAD, TURNING RIGHT BEFORE DEPART, PROCEED ALONG THE NARROW ROAD AND RETURN TURNING RIGHT INTO M25 AND PROCEED AS IN (1.4) OR (1.5) ABOVE.

12.14 2206OA21004B00049221 - PUTCO DEPOT TO DURBAN

PUTCO DEPORT/SPORTS GROUND/SAWOTIFROM: EMTSHEBHENI TAXI RANK ON M25/MR93, ALONG M25, PASSING SHEMBE
MEMEORIAL/KWAMAWULA, TURN LEFT INTO A ROAD OPPOSITE THE ROAD LEADING TO THE OLD PUTCO DEPORT, ALONG THIS ROAD TURNING LEFT
JUST AFTER THE SPORTS GROUND, CONTINEU PASSING KWASAWOTI, AT THE T-JUNCTION TURN RIGHT PROCEEDING UNTIL THE T-JUNCTION WHICH BECOMES WESTHAM DRIVE, TURN RIGHT PASSING THE SPORTS GROUND, TURN LEFT INTO M25.

12.15 2206LS2206OA00049231 - RETURN ROUTES: DURBAN TO INANDA (EMTSHEBHENI TAXI RANK)

3.1. FROM SOLDIERS WAY TAXI RANK, RIGHT INTO FIELD STREET, INTO ALBERT STREET, INTO UMGENI ROAD (R102) INTO NORTH COAST ROAD, INTO KWAMASHU HIGHWAY (M25), INTO MR93 AND PROCEED TO EMTSHEBHENI TAXI RANK AND TO ANY OF THE STARTING POINTS MENTIONED IN THE FORWARD JOURNEY.

3.2. RIGHT INTO FIELD STREET, LEFT INTO LEOPOLD STREET, INTO CANNONGATE ROAD INTO THE N3, ALONG THE N3 (WEST BOUND), INTO THE N2, ALONG THE N2, LEFT INTO KWAMASHU HIGHWAY (M25), ALONG THE M25AND PROCEED AS IN (1.4.) ABOVE IN REVERSE TO THE STARTING POINT

2206LS2206OA00049232 - FROM CENTENARY ROAD TAXI RANK.

RIGHT INTO MARKET ROAD, LEFT INTO ALICE STREET, LEFT INTO ALBERT STREET INTO UMGENI ROAD, INTO NORTH COAST ROAD, INTO KWAMASHU HIGHWAY (M25) INTO M93, PROCEED TO EMTSHEBHENI TAXI RANK AND TO ANY OF THE STARTING POINTS MENTIONED ON THE FORWARD JOURNEY

RIGHT INTO MARKET ROAD, ALONG MARKET ROAD, RIGHT INTO LEOPOLD STREET, INTO CANONGATE ROAD, INTO THE N3 ALONG THE N3 (WEST I HUAD, HIGHT INTO LEOPOLD STREET, INTO CANONGATE ROAD, INTO THE N3 ALONG THE N3 (WEST BOUND), INTO THE N2 ALONG THE N2, LEFT INTO KWAMASHU HIGHWAY (M25), ALONG THE M25 AND PROCEED A IN (1.5) ABOVE IN REVERSE TO THE STARTING.

LGKZNG18-2021-SEP

REGION: ALL

Operating Licence Number: LGKZN1303000651

Application Number: APP0131542 1)

Applicant: PG KHUMALO 3) ID NO. 8012190406089

Association: CATOR-MANOR TAXI ASSOCIATION

Existing Licence Holder: SF KHUMALO 5) ID NO. 7510245712089

Gazette Number: LGKZNG18-2021-SEP 2)

Applicant Address: 4) 52 SEA GLEN DRIVE MALVERN 4001

Existing Licence Holder Address: P.O. BOX 61774 6)

BISHOPSGATE DURBAN KWAZULU-NATAL

Type of application: DECEASED TRANSFER AND NEW OPERATING 7)

LICENCE

Vehicle Type: MINIBUS

Region: DURBAN CENTRAL 11)

1 X 15 (SEATED) + 0 (STANDING)

21004B21004B00047783 - DURBAN METRO TO DURBAN METRO 12.1

FROM RANK NO.70 (DUNBAR ROAD) CATO MANOR TO DURBAN (CANONGATE SOUTH TAXI RANK)

FROM BANK NO 70 ON DUNBAR BOAD, ALONG DUNBAR ROAD, RIGHT INTO WIGGINS BOAD, LEFT INTO BELLAIR BOAD, RIGHT INTO JAN SMUTS HIGHWAY, LEFT INTO BRICKFIELD ROAD, LEFT INTO RANDLES ROAD, LEFT INTO AN ON-RAMP TO THE WESTERN FREEWAY, (NS), EASTBOUND, (NS), ALONG THE NS, LEFT INTO AN OFF-RAMP TO BEREA ROAD NORTH, ALONG THE NS, LEFT INTO AN OFF-RAMP TO BEREA ROAD NORTH, ALONG BEREA ROAD NORTH, INTO OLD DUTCH ROAD, RIGHT INTO MARKET ROAD, RIGHT INTO CANONGATE ROAD AND PROCEED TO THE END POINT AT CANONGATE SOUTH TAXI RANK.

8)

ROM CANONGATE ROAD SOUTH TAXI RANK (DURBAN) TO STARTING POINT: RANK NO:70 (DURBAR ROAD) CATO MANOR.

INTO CANONGATE ROAD, INTO WESTERN FREEWAY (N3), WESTBOUND, LEFT INTO AN OFF-RAMP TO BRICKFIELD ROAD, LEFT INTO BRICKFIELD ROAD, RIGHT INTO JAN SMUTS HIGHWAY, LEFT INTO BELLAIR ROAD, RIGHT INTO WIGGINS ROAD, LEFT INTO DUNBAR ROAD, ALONG DUNBAR ROAD AND PROCEED TO RANK NO:70 ON DUNBAR ROAD.

FROM VICTORIA STREET TAXI STOP TO STARTING POINT: RANK NO:70 (DUNBAR ROAD) CATO MANOR.

FROM PICK UP POINT ON VICTORIA STREET, RIGHT INTO QUEEN STREET, RIGHT INTO RUSSEL STREET, LEFT INTO LEOPOLD STREET, INTO CANONGATE ROAD, INTO THE WESTERN FREEWAY (N3) WESTBOUND, LEFT INTO AN OFF-RAMP TO BRICKFIELD ROAD, LEFT INTO BRICKFIELD ROAD, RIGHT INTO JAN SMUTS HIGHWAY, LEFT INTO BELLAIR ROAD, RIGHT INTO WIGGINS ROAD, LEFT INTO DUNBAR ROAD, ALONG DUNBAR ROAD AND PROCEED TO RANK NO.70 ON DUNBAR ROAD.

12.2 21004R21004R00047727 - CATO MANOR TO DURBAN

ROUTE 2

INWARD JOURNEY FROM RANK NO. 70 (DURBAR ROAD) CATO MANOR TO DURBAN (VICTORIA STREET TAXI STOP)

FROM RANK NO.70 ON DURBAR ROAD, ALONG DUNBAR ROAD, RIGHT INTO WIGGINS ROAD, LEFT INTO BELLAIR ROAD, RIGHT INTO JAN SMUTS HIGHWAY, LEFT INTO BRICKFIELD ROAD, LEFT INTO RANDLES ROAD, LEFT INTO AN ONRAMP TO THE WESTERN FREEWAY (N3), EASTBOUND, ALONG THE N3, LEFT INTO AN OFF-RAMP T BEREA ROAD NORTH, RIGHT INTO BOTANIC GARDENS ROAD, LEFT INTO BEREA ROAD SOUTH, INTO BEREA ROAD, INTO WEST STREET LEFT INTO FIELD STREET LEFT INTO QUEENS STREET RIGHT INTO VICTORIA STREET TO THE END OF POINT ON VICTORIA STREET OPPOSITE SOLDIERS WAY BUS RANK.

ALTERNATIVE - BOUTE

ALTERINATIVE - NOUTE
FROM RANK NO.70 ON DUNBAR ROAD ALONG DUNBAR ROAD, LEFT INTO BOOTH ROAD INTO FRANCOIS ROAD, LEFT INTO UMBILO ROAD [RIGHT INTO BEREA ROAD INTO WEST STREET OR INTO GALE STREET, RIGHT INTO MOORE ROAD, LEFT INTO WARWICK AVENUE (ALONG WARWICK AVENUE, LEFT INTO CANONGATE ROAD AND PROCEED TO CANONGATE SOUTH TAXI RANK) OR (RIGHT INTO WEST STREET)] - LEFT INTO FIELD STREET, LEFT INTO QUEEN STREET, RIGHT INTO VICTORIA STREET TO THE END POINT ON VICTORIA STREET OPPOSITE SOLDIERS WAY BUS RANK

RESTRICTED FROM PICKING UP ALONG BEREA ROAD SOUTH AND WEST STREET

LGKZNG18-2021-SEP REGION: ALL

12.3 239GUT20018400047779 - PUTNEY PLACE (ENSIMBINI) TO DURBAN TAXI RANK

ENSIMBINI (PUTNEY PLACE) TO DURBAN (VICTORIA STREET TAXI STOP).

FROM THE STARTING POINT AT THE INTERSECTION OF NUBIAN AVENUE AND PUTNEY PLACE/STAFFORD CRESCENT, ALONG NUBIAN AVENUE, LEFT INTO BOROUGH ROAD, LEFT INTO DUNBAR ROAD, RIGHT INTO WIGGINS ROAD, LEFT INTO BELLAIR ROAD, RIGHT INTO JAN SMUTS HIGHWAY LEFT INTO BELLAIR ROAD, LEFT INTO AND LEFT INTO RANDLES ROAD, LEFT INTO AN ON-RAMP OT HE WESTERN FREEWAY (N3)EASTBOUND, ALONG THE N3, LEFT INTO AN OFF-RAMP TO BEREA ROAD NORTH, RIGHT INTO BOTANIC GARDENS ROAD, LEFT INTO BEREA ROAD SOUTH, INTO BEREA ROAD INTO WEST STREET, LEFT INTO FIELD STREET, LEFT INTO GUEENS STREET, RIGHT INTO VICTORIA STREET TO THE END POINT OF VICTORIA STREET OPPOSITE SOLDIER'S WAY BUS RANK.

ALTERNATIVE

FROM THE STARTING POINT AT THE INTERSECTION OF NUBIAN AVENUE AND PUTNEY PLACE/STAFFORD CRESCENT, ALONG NUBIAN AVENUE, RIGHT INTO BOROUGH ROAD, RIGHT INTO DUNBAR ROAD, LEFT INTO BOOTH ROAD, INTO FRANCOIS ROAD, LEFT INTO UMBILO ROAD (RIGHT INTO BEREA ROAD INTO WEST STREET OR INTO GALE STREET, RIGHT INTO MOORE ROAD, LEFT INTO WARRWICK AVENUE, (ALONG WARWICK AVENUE, LEFT INTO CANONGATE ROAD AND PROCEED TO CANONGATE SOUTH TAX! RANK) OR RIGHT INTO WEST STREET), LEFT INTO FIELD STREET, LEFT INTO QUEEN STREET, RIGHT INTO VICTORIA STREET TO THE END POINT ON VICTORIA STREET OPPOSITE SOLDIER'S WAY BUS RANK. INWARD JOURNEY - FROM ENSIMBINI (PUTNEY PLACE) TO DURBAN (CANONGATE SOUTH TAX! RANK)FROM THE STARTING POINT AT THE INTERSECTION OF NUBIAN AVENUE, ALP TUTTO BOROUGH ROAD, LEFT INTO DUNBAR ROAD, RIGHT INTO WIGGINS ROAD, LEFT INTO AN ON-RAMP TO THE WESTERN FREEWAY(N3), EASTBOUND, ALONG THE N3, LEFT INTO AN OFF-RAMP TO BEREA ROAD NORTH, INTO OLD DUTCH ROAD, RIGHT INTO MARKET ROAD, RIGHT INTO LEOPOLD STREET, INTO CANONGATE ROAD AND PROCEED TO THE END POINT AT CANONGATE ROAD SOUTH TAX! RANK.

RESTRICTED FROM PICKING UP ALONG BEREA ROAD SOUTH AND WEST STREET.

RETURN

FROM CANONGATE SOUTH TAXI RANK (DURBAN) TO: ENSIMBINI (PUTNEY PL.) INTO CANONGATE ROAD, INTO THE WESTERN FREEWAY, (N3), WESTBOUND LEFT INTO AN OFF-RAMP TO BRICKFIELD ROAD, LEFT INTO BRICKFIELD ROAD, RIGHT INTO JAN SMUTS HIGHWAY, LEFT INTO BELLAIR ROAD, RIGHT INTO WIGGINS ROAD, LEFT INTO DUNBAR ROAD, RIGHT INTO BOROUR ROAD, RIGHT INTO NUBIAN AVENUE AND PROCEED TO THE END POINT AT THE INTERSECTION OF NUBIAN AVENUE AND PUTNEY PLACE AND STAFFORD CRESCENT. RETURN JOURNEY - FROM VICTORIA STREET TAXI STOP TO STARTING POINT: ENSIMB.

12.4

21004R21004R00047785 - CATO MANOR (DUNBAR ROAD) TO DURBAN (CANNON GATE SOUTH)
FROM RANK NO.70 DUNBAR ROAD, ALONG DUNBAR ROAD, CROSS OVER BOOTH ROAD, INTO RIDGE VIEW ROAD, LEFT INTO SUNDERLAND ROAD,
LEFT INTO UMKUBAAN DRIVE, RETURN ALONG UMKUBAAN DRIVE, RIGHT INTO RIDGE VIEW ROAD, RIGHT INTO BOOTH ROAD, LEFT INTO BELLAIR
ROAD, AND PROCEED ALONG BELLAIR ROAD TO THE RANK ON BELLAIR ROAD, AND PROCEED ALONG BELLAIR ROAD, RIGHT INTO JAN SWUTS
HIGHWAY, LEFT INTO BRICKFIELD ROAD, LEFT INTO RANDLES ROAD, LEFT INTO AN ON-RAMP TO THE WESTERN FREEWAY (N3), EASTBOUND,
ALONG THE N3, LEFT INTO AN OFF-RAMP TO BEREA ROAD NORTH INTO OLD DUTCH ROAD, RIGHT INTO MARKET STREET, RIGHT INTO LEOPOLD
STREET, INTO CANONGATE SOUTH TAXI RANK.

ALTERNATIVE

RIGHT INTO BOTANIC GARDENS ROAD, LEFT INTO BEREA ROAD SOUTH, INTO BEREA ROAD, INTO WEST STREET, LEFT INTO FIELD STREET, LEFT INTO QUEEN STREET, RIGHT INTO VICTORIA STREET TO THE END POINT ON VICTORIA STREET OPPOSITE SOLDIERS WAY BUS RANK AND RETURN AS PER 4.2 OR 4.4

RETURN

FROM VICTORIA STREET TAXI STOP TO STARTING POINT: RANK NO: 70 (DUNBAR ROAD) CATO MANORS.
FROM PICK UP POINT ON VICTORIA STREET, RIGHT INTO QUEEN STREET, RIGHT INTO RUSSEL STREET, LEFT INTO LEOPOLD STREET, INTO
CANONGATE ROAD INTO THE WESTERN FREEWAY (N3), WESTBOUND, LEFT INTO AN OFF-RAMP TO BRICKFIELD ROAD, LEFT INTO BRICKFIELD,
RIGHT INTO JAN SMUTS HIGHWAY, LEFT INTO BELLAIR ROAD, RIGHT INTO WIGGINS ROAD, LEFT INTO DUNBAR ROAD, ALONG DUNBAR ROAD AND
PROCEED TO RANK NO: 70 DUNBAR.

INTO GALE STREET, RIGHT INTO MOORE ROAD, LEFT INTO WARWICK AVENUE, [ALONG WARWICK AVENUE, LEFT INTO CANONGATE ROAD AND PROCEED TO CANONGATE SOUTH TAXI RANK] AND RETURN AS PER 4.2

FROM CANONGATE SOUTH TAXI RANK, INTO CANONGATE ROAD, INTO WESTERN FREEWAY N3, WESTBOUND, LEFT INTO CANONGATE ROAD, INTO AN OFF-RAMP TO BRICKFIELD ROAD, RIGHT INTO JAN SMUTS HIGHWAY, LEFT INTO BELLAIR ROAD PROCEED LEFT INTO BOOTH ROAD, LEFT INTO RIDGE VIEW ROAD, LEFT INTO ORDINDERLAND ROAD, LEFT INTO ORDINER, RIGHT INTO RIDGE VIEW ROAD, LEFT INTO HIGH ROAD ROAD, LEFT INTO WILLIAM AND RIVE, RIGHT INTO RIDGE VIEW ROAD, ACROSS BOOTH ROAD INTO DUNBAR ROAD AND PROCEED TO RANK NO: 70 ON DUNBAR ROAD.

5)



GAZETTE

LGKZNG18-2021-SEP **REGION: ALL**

Application Number: APP0131782 1)

Applicant: SS CONCO ID NO. 8810205795085 3)

Association: UMBUMBULU TAXI OWNERS ASSOCIATION

Existing Licence Holder: NTOMBI CATHRINE NGCONGO ID NO. 7009090615083

Gazette Number: LGKZNG18-2021-SEP 2) **Applicant Address:** 4)

T 29 UMLAZI T/SHIP HIGHWAY

4066

Existing Licence Holder Address: 57 PLUMERIA PLACE LOTUS PARK 6)

ISIPINGO 4133

8) Operating Licence Number: LGKZN1103001294

1 X 15 (SEATED) + 0 (STANDING) 10)

Type of application: NORMAL TRANSFER

Vehicle Type: MINIBUS 9)

11) Region: NINGIZMU 1

2206K92206LS00050218 - UMBUMBULU TO ESTON
FROM APPROVED TAXI RANK AT UMBUMBULU NEAR MAGISTRATES COURT PROCEED TO MAIN ROAD R603, TURN RIGHT AND PROCEED ALONG
R603 TO ESTON APPROVED TAXI RANK AND RETURN TO UMBUMBULU ALONG ON FORWARD ROUTE IN REVERSE.

12.2 2206K92209WC00050219 - UMBUMBULU TO ISIPINGO.

> FROM APPROVED TAXI RANK AT UMBUMBULU NEAR MAGISTRATES COURT, PROCEED TO THE MAIN ROAD R603, TURN LEFT INTO R603 AND PROCEED ALONG R603, LEFT INTO UMBUMBULU ROAD (M38) AND PROCEED PASSING FOLWENI AND MALAKAZI, LEFT INTO OLD MAIN ROAD AT ISIPINGO, LEFT INTO ALEXANDRA AVENUE, RIGHT INTO THOMAS AVENUE INTO APPROVED TAXI RANK OPPOSITE CHECKOUT CENTRE AND RETURN INTO AND ALONG THOMAS AVENUE, RIGHT INTO CHURCH LANE, RIGHT INTO OLD MAIN ROAD AND PROCEED TO UMBUMBULU ALONG THIS FORWARD ROUTE IN REVERSE.



LGKZNG18-2021-SEP

REGION: ALL

Application Number: APP0131789 1)

Applicant: SE SITHOLE ID NO. 8704275878089 3)

Association: UMBUMBULU TAXI OWNERS ASSOCIATION

Existing Licence Holder: NTOMBI CATHRINE NGCONGO ID NO. 7009090615083 5)

Type of application: NORMAL TRANSFER

Vehicle Type: MINIBUS 9)

11) Region: NINGIZMU 1

Gazette Number: LGKZNG18-2021-SEP 2)

Applicant Address: 4) 57 PLUMERIA PLACE LOTUS PARK **ISIPINGO** 4105

Existing Licence Holder Address: 57 PLUMERIA PLACE LOTUS PARK 6)

ISIPINGO 4133

8) Operating Licence Number: LGKZN1103001293

1 X 15 (SEATED) + 0 (STANDING) 10)

2206K92206LS00050218 - UMBUMBULU TO ESTON
FROM APPROVED TAXI RANK AT UMBUMBULU NEAR MAGISTRATES COURT PROCEED TO MAIN ROAD R603, TURN RIGHT AND PROCEED ALONG
R603 TO ESTON APPROVED TAXI RANK AND RETURN TO UMBUMBULU ALONG ON FORWARD ROUTE IN REVERSE.

12.2 2206K92209WC00050219 - UMBUMBULU TO ISIPINGO.

> FROM APPROVED TAXI RANK AT UMBUMBULU NEAR MAGISTRATES COURT, PROCEED TO THE MAIN ROAD R603, TURN LEFT INTO R603 AND PROCEED ALONG R603, LEFT INTO UMBUMBULU ROAD (M38) AND PROCEED PASSING FOLWENI AND MALAKAZI, LEFT INTO OLD MAIN ROAD AT ISIPINGO, LEFT INTO ALEXANDRA AVENUE, RIGHT INTO THOMAS AVENUE INTO APPROVED TAXI RANK OPPOSITE CHECKOUT CENTRE AND RETURN INTO AND ALONG THOMAS AVENUE, RIGHT INTO CHURCH LANE, RIGHT INTO OLD MAIN ROAD AND PROCEED TO UMBUMBULU ALONG THIS FORWARD ROUTE IN REVERSE

LGKZNG18-2021-SEP REGION: ALL

3) Applicant: N MTHETHWA ID NO. 6012300914081 Association: B-RANK TAXI ASSOCIATION Sisting Licence Holder: T MTHETHWA ID NO. 6302015936085 Existing Licence Holder Address: P O BOX 1119 ESIKHAWINI ES					
DI NO. 6012300914081 Association F-RAINIT TAXI ASSOCIATION EVISITING Licence Holder: T MTHETHWA DI NO. 6002015896085 EVISITING Licence Holder: T MTHETHWA DI NO. 6002015896085 EVISITING Licence Holder: T MTHETHWA DI NO. 6002015896085 T Type of application: DECEASED TRANSPER AND NEW OPERATING BY SIGNAL HINE ESIRHAWINI	1)	Application Number: APP0131833	2)	Gazette Number: LGKZNG18-2021-SEP	
ID NO. \$302015936065 PO BOX 1119 ESIKHAWINI	3)	ID NO. 6012300914081	4)	PÖ BOX 386 KWAMBONAMBI	
LICENCE 10) 1 X 15 (SEATED) + 0 (STANDING) 11) Region: UTHUNGULU 2207X.22027010048966 - B-RANK TO STANGER ROMD B-RANK I NEMBANGEN I ALONG TANNER ROAD INTO AND PROCEED WITH RIQ2 UNTIL REACHING GINGINDLOVU, TURN LEFT INTO R86 AND TURN RIGHT TO RIQ2, TURN RIGHT TO RIQ2. TURN RIGHT TO RIQ3. TURN RIGHT TO RIQ3. TURN RIGHT TO RANG TO RIVEN RIGHT TO RIQ3. TURN RIGHT TO RIQ3. TURN RIGHT TO RANG TO RIVEN RIGHT TO RIQ3. TURN RIGHT TO RIQ3. TURN RIGHT TO RANG TO RIVEN RIGHT TO RIQ3. TURN RIGHT TO RIQ4. TURN RIGHT TO RIQ5. TURN RIGHT TO RIGHT RIGHT TO RIGHT	5)		6)	P O BOX 1119 ESIKHAWINI ESIKHAWINI KWA-ZULU NATAL	
11) Region: UTHUNGULU 12.1 2207X22207010049996 - B-RANK TO STANGER 12.2 2207X22207010049996 - B-RANK TO STANGER ROAD INTO AND PROCEED WITH RIQ2 UNTE. REACHING GINGINDLOVU, TURN LEFT INTO R86 AND TURN RIGHT TO RIQ2. TURN RIGHT WITH R74 AND TURN LEFT TO KING SHAKA ROAD, TURN LEFT INTO LINK ROAD, TURN RIGHT TO BLACOMB ROAD TURN RIGHT TO BLACOMB ROAD AND TURN RIGHT TO RIQ2. AND RETURN WITH THE SAME ROAD TURN RIGHT TO RIQ2. AND RETURN WITH THE SAME ROAD TURN RIGHT TO RIQ2. AND RETURN WITH THE SAME ROAD TURN RIGHT TO RIQ2. AND RETURN WITH THE SAME ROAD TURN RIGHT TO RIQ2. AND RETURN WITH THE SAME ROAD TURN RIGHT TO JOIN WHITE STREET AND TURN LEFT TO BLACOMB ROAD AND TURN RIGHT TO JOIN RIGHT AND AND ALONG TANKER ROAD TURN INTO RIQ2 AND TURN RIGHT TO JOIN WHITE STREET AND TURN LEFT AND THREE THEFT ARS SUNDIMINELLAND ROCEED TO MANDINI TAX RANK TURN RIGHT TO JOIN WHITE STREET AND TURN LEFT AND RETURN ALONG THE SAME ROUTE TO B-RANK. 12.3 2207X22206WA10049002 - B-RANK TO AND ALONG TANKER ROAD AND PROCEED TO RIQ2 TURN LEFT AT RIQ2 AND RETURN ALONG THE SAME ROUTE TO GRACIAL AND TURN RIGHT TO GINGINDLOVU TAXI RANK RETURN WITH THE SAME ROUTE TO B-RANK. 12.4 2100N3207X00049005 - B-RANK TO AND ALONG TANKER RETURN WITH THE SAME ROUTE TO B-RANK. 12.5 2207X22207X00049005 - B-RANK TO AND ALONG TANKER RETURN WITH THE SAME ROUTE TO B-RANK. 12.6 2207X22207X00049005 - B-RANK TO AND ALONG TANKER ROAD AND PROCEED TO TO TRIQ2 TURN LEFT INTO TANKER ROAD AND PROCEED TO JOIN ROWNELS AND TURN RIGHT TO GINGINDLOVU TAXI RANK RETURN WITH THE SAME ROUTE TO B-RANK. 12.6 2207X22207X00049005 - B-RANK TO AND ALONG THE RANK RETURN WITH THE SAME ROUTE TO B-RANK. 12.6 2207X22207X00049005 - B-RANK TO AND RIGHT TO JOIN RANG ROUTE TO B-RANK. 12.6 2207X22207X00049005 - B-RANK TO MIGHT TO JOIN RANG ROUTE TO B-RANK. 12.6 2207X22207X00049005 - B-RANK TO MIGHT TO JOIN RANG ROUTE TO B-RANK. 12.7 2207X22207X0049005 - B-RANK TO MIGHT TO JOIN RANG ROUTE TO AND RETURN RIGHT TO ROAD TO RETURN RIGHT TO ROAD TO RETURN RIGHT TO ROAD TO ROAD THE RANG ROUTE TO B-RANK. 12.7	7)		8)	Operating Licence Number: LKNKZN016406	
12.1 2207XL22027Q10048996 - B-RANK TO STANGER FROM B-RANK IN EMPANGENI ALONG TANNER ROAD INTO AND PROCEED WITH RIG2 UNTIL REACHING GINGINDLOVU, TURN LEFT INTO R86 AND TURN RIGHT TO BIAL DATE TO HIGH THE THAY AND TURN LEFT TO KING SHAKA ROAD, TURN LEFT INTO LINK ROAD, TURN RIGHT TO BIAL COMB ROAD TURN RIGHT TO HIGH THE THAY AND TURN RIGHT TO KING SHAKA ROAD, TURN LEFT INTO LINK ROAD, TURN RIGHT TO BIAL COMB ROAD TURN RIGHT TO HIGH STANGER RANK. FROM STANGER TURN LEFT TO BALCOMB ROAD AND TURN RIGHT TO HIGE AND TURN RIGHT TO JOIN RIGHT AND AND RECEED TO MANDIN TAX RANK TURN RIGHT TO JOIN RIGHT TO HIGE AND TURN RIGHT TO HIGE AND TURN RIGHT TO JOIN RIGHT OF SHANK. 12.3 2207XL2200WAT0098002 - B-RANK TO GINGINDLOVU FROM B-RANK TAXI RANK IN EMPANGEN TO AND ALONG TANNER ROAD AND PROCEED TO HIGE TURN LEFT AT RIGH AND RETURN ALONG THE SAME ROAD. THE RIGHT AND THE STANGER ROAD TURN RIGHT TO HIGE AND AND RETURN RIGHT TO HIGE AND AND TURN RIGHT TO HIGH TO HIGH AND THE SAME ROUTE TO B-RANK. 12.4 2207XL2207XL020098000 FB-RANK TO GINGINDLOVU FROM B-RANK TAXI RANK IN EMPANGEN TO AND ALONG TANNER ROAD AND PROCEED TO HIGH TURN WITH THE SAME ROUTE TO B-RANK. AND TURN RIGHT TO HIGH TO HIGH AND THE SAME ROUTE TO B-RANK. AND TURN RIGHT TO HIGH TO HIGH AND THE SAME ROUTE TO B-RANK. AND TURN RIGHT TO HIGH AND THE SAME ROUTE TO B-RANK. AND TURN RIGHT TO HIGH AND THE SAME ROUTE TO B-RANK. AND TURN RIGHT TO HIGH AND THE SAME ROUTE TO B-RANK. AND TURN RIGHT TO HIGH AND THE SAME ROUTE TO B-RANK. AND TURN RIGHT TO HIGH TO THE SAME ROUTE TO B-RANK. AND TURN RIGHT TO HIGH TO THE RIGHT TO TANNER ROAD AND PROCEED TO JOIN R34 TO CENTRAL PARK LOFTHEM AND TURN RIGHT TO RIGHT TO HIGH TO THE ROAD THE RIGHT TO HIGH TO HIGH AND TURN RIGHT TO HIGH TO HIGH AND TURN RIGHT TO HIGH TO HIGH AND TURN RIGHT TO HIGH TO HIGH AND THE RIGHT TO HIGH AND THE ROAD AND PROCEED AND TURN RIGHT TO JOIN R34 AT THE ROBOT, TURN RIGHT T	9)	Vehicle Type: MINIBUS	10)	1 X 15 (SEATED) + 0 (STANDING)	
FROM B-RANK IN EMPANGENI ALONG TANNER ROAD INTO AND PROCEED WITH R102 UNTIL REACHING GINGINDLOVU, TURN LEFT INTO R86 AND TURN RIGHT TO R102, TURN RIGHT TO BALOMB ROAD. TURN RIGHT TO R102, TURN RIGHT WITH R74 AND TURN LEFT TO MAN SHAME AROAD, TURN LEFT INTO LINK RIGHT TO RIGHT TO BALOMB ROAD. SAME ROUTES. R070 LINK STANDARD RANK FROM STANGER TURN LEFT TO BALOMB ROAD AND TURN RIGHT TO RIGHT TO BALOMB ROAD. FROM B-RANK TAXI RANK IN EMPANGENI TO AND ALONG TANNER ROAD TURN INTO R102 AND TURN INTO R102 AND RETURN WITH THE SAME AND PROCEED TO MANDINI TAXI RANK IN EMPANGENI TURN LEFT INTO JOIN R104 TO R104 AND TURN INTO R102 AND TURN RIGHT TO JOIN R104 AND TURN RIGHT TO GING RANK TORN RIGHT TO JOIN WHITE STREET RAND TURN LEFT INTO R208 TO R102, TURN LEFT AT R102 AND RETURN ALONG THE SAME ROUTE TO BRANK. 2207XL2206WAT0096002 - B-RANK TO GINGINDLOVU RR0M B-RANK TAXI RANK IN EMPANGENI TO AND ALONG TANNER ROAD AND PROCEED TO R102 TURN LEFT AT R68 AND TURN RIGHT TO R102 AGAI AND TURN RIGHT TO GINGINDLOVU TAXI RANK RETURN WITH THE SAME ROUTE TO B RANK. 12.4 2010M2207XL00049003 - B-RANK TO ALONG TANNER ROAD AND PROCEED TO R102 TURN LEFT AT R68 AND TURN RIGHT TO R102 AGAI AND TURN RIGHT TO GINGINDLOVU TAXI RANK RETURN WITH THE SAME ROUTE TO B RANK. 12.5 2207XL2207XL00049003 - B-RANK TO ALONG TANNER ROAD AND PROCEED TO JOIN NOWELEZANE ROAD, TURN RIGHT WITH INKANYAMBA ROAD TO MHLATHUZE VILLAGE, AND RETURN WITH THE SAME ROUTE TO B RANK. 12.6 2207XL2207XL004400905 - B-RANK TO METHAL EVEL LAGE RETURN WITH THE SAME ROUTE TO B RANK. 12.6 2207XL2207XL004400905 - B-RANK TO METHAL EVEL LAGE ROAD TO MHLATHUZE VILLAGE, AND RETURN RIGHT TO R104 RANK. 12.6 2207XL2207XL004400905 - B-RANK TO METHAL EVEL LAGE ROAD TO MHLATHUZE VILLAGE, AND RETURN RIGHT TO RIGHT TO R30 FARM. 12.7 2207XL2207XL004400905 - B-RANK TO METHAL EVEL LAGE ROAD TO RANK RIGHT TO RAN	11)	Region: UTHUNGULU			
TURN RIGHT TO RIO2. TURN RIGHT WITH RYA AND TURN LEFT TO KING SHAKA ROAD, TURN LEFT INTO LINK ROAD, TURN RIGHT TO BALCOMB ROAD TURN RIGHT TO RICE AND RETURN WITH THE SAME ROUTES. 227X12250WAY0049997 - B-RANK TO MANDINI FROM B-RANK TAXI RANK IN EMPANGENI TO AND ALONG TANNER ROAD TURN INTO RIG AND TURN RIGHT TO JOIN RIGHT TO JOIN RIGHT AND TURN RIGHT TO JOIN RIGHT TO JOIN RIGHT AND TURN RIGHT TO JOIN RIGHT TO JOIN RIGHT RIGHT TO JOIN RIGHT TO JOIN RIGHT	12.1	2207XJ22027Q10048996 - B-RANK TO STANGER			
FROM B-RANK TAXI RANK IN EMPANGEN TO AND ALONG TANNER ROAD TURN INTO RI92 AND TURN RIGHT TO JOIN RIGHT OF ACAIT URN RIGHT TO STHESE AND PROCESS OF ANABONI. TURN RIGHT WITH STREET FASS SUNDUMBLIAND PROCESS OF ANABONI. TAXI RANK FROM MANDIN TO STHEME AND PROCESS OF ANABONI. TO ANABONI. TAXI RANK FROM MANDIN TO STHEME THE ACT OF ANABONI. TAXI RANK FROM MANDIN TO STHEME THE ACT OF ANABONI. TAXI RANK FROM MANDIN TO STHEME AND TURN LEFT AT RIGE AND FROM THE ACT OF ANABONI. TAXI RANK IN EMPANGEN TO AND ALONG TANNER ROAD AND PROCESS TO RIGE TURN LEFT AT RIGE AND TURN RIGHT TO RIGE AGAI AND TURN RIGHT TO RIGHT AND THE RANK RETURN WITH THE SAME ROUTE TO B-RANK. 12.4 21009821005800049004 - B-RANK TO MHLATHUZE VILLAGE FROM B-RANK IN EMPANGEN TURN LEFT INTO TANNER ROAD AND PROCESS TO JOIN NOWELEZARS ROAD, TURN RIGHT THIN INCANYAMBA ROAD TO MHLATHUZE VILLAGE, AND RETURN WITH THE SAME ROUTES TO B-RANK. 12.5 2207XJ2207XJ00049005 - B-RANK TO LOT 63 FROM B-RANK TAX TEMPANGENI TURN RIGHT TO JOIN TANNER ROAD AND PROCESS DAD TURN LEFT TO JOIN RASH TO CENTRAL PARKLOFTHEIM AND TURN RIGHT TO JOIN TANNER ROAD AND PROCESS DAD TURN LEFT TO JOIN RASH TO CENTRAL PARKLOFTHEIM AND TURN RIGHT TO JOIN TANNER ROAD AND PROCESS DAD TURN LEFT TO JOIN ROAD AT THE ROBOT. TURN RIGHT TO TANNER ROAD AND PROCESS DAND TURN LEFT TO JOIN ROAD AND PROCESS ON TURN RIGHT TO RIGHT TO RIGHT TO RIGHT TO THE ROAD AND PROCESS ON TURN RIGHT TO MAD AND PROCESS ON TURN RIGHT TO MAD AND TURN RIGHT TO JOIN ROAD AND PROCESS ON TURN RIGHT TO JOIN ROA		TURN RIGHT TO R102, TURN RIGHT WITH R74 AND TURN LEFT TO KING SHAKA ROAD, TURN LEFT INTO LINK ROAD, TURN RIGHT TO BALCOMB ROAD, TURN RIGHT AGAIN INTO THE STANGER RANK. FROM STANGER TURN LEFT TO BALCOMB ROAD AND TURN RIGHT TO R102 AND RETURN WITH THE			
TURN RIGHT INTO SITHEBE AND PROCEED TO MANDINI. TURN INTO WHITE STREET PASS SUNDIMBILI AND PROCEED TO MANDINI TAXI RANK. FROM MANDINI TAXI RANK TURN RIGHT TO JOIN WHITE STREET AND TURN LEFT INTO R298 TO R102, TURN LEFT AT R102 AND RETURN ALONG THE SAME ROUTE TO B-RANK. 12.4 2207X/2207W10049007 - B-RANK TO GINGINDLOVU FROM B-RANK TAXI RANK IN EMPANGENI TO AND ALONG TANNER ROAD AND PROCEED TO R102 TURN LEFT AT R66 AND TURN RIGHT TO R102 AGAI AND TURN RIGHT TO GINGINDLOVU TAXI RANK RETURN WITH THE SAME ROUTE TO B-RANK. 12.4 2100AS207S00590009009 - B-RANK TO GINGINDLOVU TAXI RANK RETURN WITH THE SAME ROUTE TO B-RANK. 12.5 2207X/2207X000490005 - B-RANK TO LOT G3 FROM B-RANK AX TEMPANGENI TURN RIGHT TO, JOIN TANNER ROAD AND PROCEED LEFT TO JOIN R34 TO CENTRAL PARK LOFTHEIM AND TURN RIGHT TO THE ROBOT, THEN LEFT TO R34 TO A-RANK AND PROCEED TO LOT 68 AND RETURN ALONG THE SAME ROUTE TO B-RANK. 12.6 2207X/2207410049006 - B-RANK TO MTUBATUBA FROM B-RANK TAXI RANK IN EMPANGENI. TURN RIGHT TO TANNER ROAD AND PROCEED AND TURN LEFT TO JOIN R34 AT THE ROBOT, TURN RIGHT RIGHT RIGHT TO TANNER ROAD AND PROCEED TO HOUSE AND TURN LEFT TO JOIN R34 AT THE ROBOT, TURN RIGHT RIGHT TO TANNER ROAD AND PROCEED TO TO THE SAME ROUTE TO B-RANK. 12.7 2207X/22079A10049007 - B-RANK TO MTUBATUBA FROM B-RANK TAXI RANK IN EMPANGENI. TURN RIGHT TO TANNER ROAD AND PROCEED AND TURN LEFT TO JOIN R34 AT THE ROBOT, TURN RIGHT TO THE SOUTH AND TURN RIGHT TO TANNER ROAD AND PROCEED TO HUBATUBA ROAD AND PROCEED TO MITUBATUBA ROAD AND PROCEED TO MITUBATUBA ROAD AND PROCEED TO MITUBATUBA ROAD AND PROCEED TO HUBATUBA ROAD RANK TAXI RANK IN EMPANGENI TURN RIGHT TO TANNER ROAD AND PROCEED AND TURN LEFT TO JOIN R34 AT THE ROBOT TURN RIGHT TO RIGHT TO RIGHT TO RHANK. 12.9 2207XL2207WL0049008-B-RANK TO ROAD ROAD ROAD RO	12.2	2207XJ2206WA10048997 - B-RANK TO MANDINI			
FROM B-RANK TAXI RANK IN EMPANGENI TO AND ALONG TANNER ROAD AND PROCEED TO R102 TURN LEFT AT R66 AND TURN RIGHT TO R102 AGAI AND TURN RIGHT TO GINGINDLOVU TAXI RANK RETURN WITH THE SAME ROUTE TO B-RANK. 21008/201008800049004 - B-RANK TO MHATHUZE VILLAGE FROM B-RANK IN EMPANGENI TURN LEFT INTO TANNER ROAD AND PROCEED TO JOIN NGWELEZANE ROAD, TURN RIGHT WITH INKANYAMBA ROAD TO MHATHUZE VILLAGE, AND RETURN WITH THE SAME ROUTES TO B-RANK. 2207XJ2207XJ00049005 - B-RANK TO LOT 83 FROM B-RANK AT EMPANGENI TURN RIGHT TO JOIN TANNER ROAD AND PROCEED LEFT TO JOIN R34 TO CENTRAL PARK,LOFTHEIM AND TURN RIGHT AT THE ROBOT, THEN LEFT TO R34 TO A-RANK AND PROCEED TO LOT 63 AND RETURN ALONG THE SAME ROUTE TO B-RANK. 2207XJ22074410049006 - B-RANK TO MTUBATUBA FROM B-RANK TAXI RANK IN EMPANGENI, TURN RIGHT TO TANNER ROAD AND PROCEED AND TURN LEFT TO JOIN R34 AT THE ROBOT, TURN RIGHT R102, JOIN N2 FROM THE SOUTH AND TURN RIGHT TO R615 TO MTUBA, TURN RIGHT TO INKOSI MTUBATUBA ROAD AND PROCEED TO MTUBATUBA TAXI RANK KAND RETURN ALONG THE SAME ROUTE TO B-RANK. 2207XJ22079X10049907 - B-RANK TO MBAZWANA FROM B-RANK TAXI RANK IN EMPANGENI TURN TO TANNER ROAD AND LEFT TO JOIN R34 AT ROBOT, TURN RIGHT TO R102, JOIN N2 FROM SOUTH AND PROCEED TO HLUHLUWE OFF-RAMP AND JOIN R22 TO MBAZWANA AND TURN RIGHT TO MBAZWANA TAXI RANK RETURN ALONG THE SAME ROUTE TO B-RANK. 2207XJ22079X10049909 - B-RANK TO MKHUZE FROM B-RANK TAXI RANK IN EMPANGENI TURN RIGHT TO TANNER ROAD AND PROCEED AND TURN RIGHT TO MBAZWANA TAXI RANK RETURN ALONG THE SAME ROUTE TO B-RANK. 2207XJ2207W110049913 - B-RANK TO PONGOLA FROM B-RANK TAXI RANK IN EMPANGENI TURN RIGHT TO TANNER ROAD AND PROCEED AND TURN RIGHT TO RIG		TURN RIGHT INTO SITHEBE AND PROCEED TO MANDINI. TURN INTO WHITE MANDINI TAXI RANK TURN RIGHT TO JOIN WHITE STREET AND TURN LEFT I	STREET	PASS SUNDUMBILI AND PROCEED TO MANDINI TAXI RANK. FROM	
AND TURN RIGHT TO GINGINDLOVU TAXI RANK RETURN WITH THE SAME ROUTE TO B-RANK. 21000890100580003400940 - B-RANK TO MILATHUZE VILLAGE FROM B-RANK IN EMPANGENI TURN LEFT INTO TANNER ROAD AND PROCEED TO JOIN NGWELEZANE ROAD, TURN RIGHT WITH INKANYAMBA ROAD TO MHLATHUZE VILLAGE, AND RETURN WITH THE SAME ROUTES TO B-RANK. 2207XJ2207XJ00049005 - B-RANK TO LOT 63 FROM B-RANK AT EMPANGENI TURN RIGHT TO JOIN TANNER ROAD AND PROCEED LEFT TO JOIN R34 TO CENTRAL PARK,LOFTHEIM AND TURN RIGHT AT THE ROBOT, THEN LEFT TO R34 TO A-RANK AND PROCEED TO LOT 63 AND RETURN ALONG THE SAME ROUTE TO B-RANK. 2207XJ2207X410049006 - B-RANK TO MTUBATUBA FROM B-RANK TAXI RANK IN EMPANGENI, TURN RIGHT TO TANNER ROAD AND PROCEED AND TURN LEFT TO JOIN R34 AT THE ROBOT, TURN RIGHT RIGZ, JOIN N2 FROM THE SOUTH AND TURN RIGHT TO RIGHT TO TAXI FRANK. 12.7 207XJ2207A10049007 - B-RANK TO MEAZWANA FROM B-RANK TAXI RANK IN EMPANGENI TURN TO TANNER ROAD AND LEFT TO JOIN R34 AT ROBOT, TURN RIGHT TO RIGHT TO ROAD AND RETURN ALONG THE SAME ROUTE TO B-RANK. 12.8 2207XJ2207SA10049007 - B-RANK TO MBAZWANA FROM B-RANK TAXI RANK IN EMPANGENI TURN TO TANNER ROAD AND LEFT TO JOIN R34 AT ROBOT, TURN RIGHT TO RIGHT RIGHT TO RIGHT RIGHT RIGHT TO RIGHT	12.3	2207XJ2206WA10049002 - B-RANK TO GINGINDLOVU			
12.5 207X;2207X;30099005 - B-RANK TO LOT 63 FROM B-RANK AT EMPANGENI TURN RIGHT TO JOIN TANNER ROAD AND PROCEED LEFT TO JOIN R34 TO CENTRAL PARK,LOFTHEIM AND TURN RIGHT AT THE ROBOT,THEN LEFT TO R34 TO A-RANK AND PROCEED TO LOT 63 AND RETURN ALONG THE SAME ROUTE TO B-RANK. 12.6 2207X;22074410049006 - B-RANK TO MTDEATUBA FROM B-RANK AND RANK IN EMPANGENI, TURN RIGHT TO JOIN TANNER ROAD AND PROCEED AND TURN LEFT TO JOIN R34 AT THE ROBOT, TURN RIGHT TO TANNER ROAD AND PROCEED AND TURN LEFT TO JOIN R34 AT THE ROBOT, TURN RIGHT TO R102, JOIN N2 FROM THE SOUTH AND TURN RIGHT TO R103 TO MTUBA, TURN RIGHT TO INKOSI MTUBATUBA ROAD AND PROCEED TO MTUBATUBA TAXI RANK AND RETURN ALONG THE SAME ROUTE TO B-RANK. 12.7 2207X;22073A10099007 - B-RANK TO MEAZWANA FROM B-RANK TAXI RANK IN EMPANGENI TURN TO TANNER ROAD AND LEFT TO JOIN R34 AT ROBOT, TURN RIGHT TO R102, JOIN N2 FROM SOUTH AND PROCEED TO INLUHLUKE OFF-RAMP AND JOIN R22 TO MBAZWANA AND TURN RIGHT TO MBAZWANA TAXI RANK RETURN ALONG THE SAME ROUTE TO B-RANK. 12.8 2207X;22070X10099008 - B-RANK TO MKHUZE FROM B-RANK TAXI RANK IN EMPANGENI TURN RIGHT TO TANNER ROAD AND PROCEED AND TURN LEFT TO JOIN R34 AT THE ROBOT TURN RIGHT TO R102, JOIN N2 FROM SOUTH AND PROCEED TO MKHUZE TAXI RANK AND RETURN ALONG THE SAME ROUTE TO B-RANK. 12.9 2207X;2207W1:0049013 - B-RANK TO PONGOLA FROM B-RANK TAXI RANK IN EMPANGENI TURN RIGHT TO TANNER ROAD AND PROCEED AND TURN LEFT TO JOIN R34 AT THE ROBOT TURN RIGHT TO PI02, JOIN N2 FROM THE SOUTH AND PROCEED TO MKHUZE TAXI RANK AND RETURN ALONG THE SAME ROUTE TO B-RANK. 12.9 2207X;2207W1:10049013 - B-RANK TO PONGOLA FROM B-RANK TAXI RANK IN EMPANGENI TURN RIGHT TO TANNER ROAD AND PROCEED AND TURN LEFT TO JOIN R34 AT THE ROBOT TURN RIGHT TO PI02 PROCEED AND FOLLOW N2 FROM THE SOUTH AND PROCEED TO GOGGLA, TURN AROUND AND PROCEED ALONG THE N2, RIGHT INTO R29 TO PHONGOLA TAXI RANK IN EMPANGENI TURN RIGHT TO JOIN R318 TO HLABISA TAXI RANK, AND RETURN WITH THE SAME ROUTE. 12.11 2207X;2207W10049013 - B-RANK TO NONGOMA FROM B-RANK TAXI RANK IN EMP		FROM B-RANK TAXI RANK IN EMPANGENI TO AND ALONG TANNER ROAD AND PROCEED TO R102 TURN LEFT AT R66 AND TURN RIGHT TO R102 AGAIN AND TURN RIGHT TO GINGINDLOVU TAXI RANK RETURN WITH THE SAME ROUTE TO B-RANK.			
12.5 2207XJ2207XJ00049005 - B-RANK TO LOT 63 FROM B-RANK AT EMPANGENI TURN RIGHT TO JOIN TANNER ROAD AND PROCEED LEFT TO JOIN R34 TO CENTRAL PARK,LOFTHEIM AND TURN RIGHT AT THE ROBOT, THEN LEFT TO 834 TO A-RANK AND PROCEED TO LOT 63 AND RETURN ALONG THE SAME ROUTE TO B-RANK. 12.6 2207XJ22074410049006 - B-RANK TO MTUBATUBA FROM B-RANK TAXI RANK IN EMPANGENI, TURN RIGHT TO TANNER ROAD AND PROCEED AND TURN LEFT TO JOIN R34 AT THE ROBOT, TURN RIGHT RIO2, JOIN N2 FROM THE SOUTH AND TURN RIGHT TO B-RANK. 12.7 2207XJ2207410049007 - B-RANK TO MBAZWANA FROM B-RANK TAXI RANK IN EMPANGENI TURN TO TANNER ROAD AND LEFT TO JOIN R34 AT ROBOT, TURN RIGHT TO RIO2, JOIN N2 FROM SOUTH AND PROCEED TO HUHLUWE OFF-RAMP AND JOIN R22 TO MBAZWANA AND TURN RIGHT TO MBAZWANA TAXI RANK RETURN ALONG THE SAME ROUTE TO B-RANK. 12.8 2207XJ22079410049007 - B-RANK TO MKHUZE FROM B-RANK TAXI RANK IN EMPANGENI TURN RIGHT TO TANNER ROAD AND PROCEED AND TURN LEFT TO JOIN R34 AT ROBOT, TURN RIGHT TO RIO2, JOIN N2 FROM SOUTH AND PROCEED TO HUHLUWE OFF-RAMP AND JOIN R22 TO MBAZWANA AND TURN RIGHT TO MBAZWANA TAXI RANK RETURN ALONG THE SAME ROUTE TO B-RANK. 12.9 2207XJ22100DX10049008 - B-RANK TO MKHUZE FROM B-RANK TAXI RANK IN EMPANGENI TURN RIGHT TO TANNER ROAD AND PROCEED AND TURN LEFT TO JOIN R34 AT THE ROBOT TURN RIGHT TO RIO2, JOIN N2 FROM THE SOUTH AND PROCEED TO MKHUZE TAXI RANK AND RETURN ALONG THE SAME ROUTE TO B-RANK. 12.9 2207XJ2207WL10049013 - B-RANK TO PONGOLA FROM B-RANK TAXI RANK IN EMPANGENI TURN RIGHT TO TANNER ROAD AND PROCEED AND TURN LEFT TO JOIN R34 AT THE ROBOT, TURN RIGHT TO RIO2 PROCEED AND FOLLOW N2 FROM THE SOUTH AND PROCEED TO GOGGELA, TURN AROUND AND PROCEED ALONG THE N2, RIGHT INTO R29 TO PHONGOLA TAXI RANK TO HLABISA FROM B-RANK TAXI RANK IN EMPANGENI TURN RIGHT TO TANNER ROAD AND PROCEED AND TURN LEFT TO JOIN R34 AT THE ROBOT TURN RIGHT TO RIO2 PROCEED AND FOLLOW N2 FROM THE SOUTH AND PROCEED TO GOGGELA, TURN AROUND AND PROCEED ALONG RAB TO ULUNDIA ND TURN LEFT AT NKOBIDE TO JOIN R818 TO HLABISA STRAIGHT TO R34 AT TH	12.4				
RIGHT AT THE ROBOT, THEN LEFT TO R34 TO A-RANK AND PROCEED TO LOT 63 AND RETURN ALONG THE SAME ROUTE TO B-RANK. 12.6 2207X;22074410049006 - B-RANK TO MTUBATUBA FROM B-RANK TAXI RANK IN EMPANGENI, TURN RIGHT TO TANNER ROAD AND PROCEED AND TURN LEFT TO JOIN R34 AT THE ROBOT, TURN RIGHT R102, JOIN N2 FROM THE SOUTH AND TURN RIGHT TO B-15 TO MTUBA, TURN RIGHT TO INKOSI MTUBATUBA ROAD AND PROCEED TO MTUBATUBA TAXI RANK AND RETURN ALONG THE SAME ROUTE TO B-RANK. 12.7 2207X;22079A1009007 - B-RANK TO MBAZWANA FROM B-RANK TAXI RANK IN EMPANGENI TURN TO TANNER ROAD AND LEFT TO JOIN R34 AT ROBOT, TURN RIGHT TO R102, JOIN N2 FROM SOUTH AND PROCEED TO HLUHLUWE OFF-RAMP AND JOIN R22 TO MBAZWANA AND TURN RIGHT TO MBAZWANA TAXI RANK RETURN ALONG THE SAME ROUTE TO B-RANK. 12.8 2207X;2100DX10049008 - B-RANK TO MKHUZE FROM B-RANK TAXI RANK IN EMPANGENI TURN RIGHT TO TANNER ROAD AND PROCEED AND TURN LEFT TO JOIN R34 AT THE ROBOT TURN RIGHT TO R102, JOIN N2 FROM THE SOUTH AND PROCEED TO MKHUZE TAXI RANK AND RETURN ALONG THE SAME ROUTE TO B-RANK. 12.9 2207X;2207W;10049013 - B-RANK TO PONGOLA FROM B-RANK TAXI RANK IN EMPANGENI TURN RIGHT TO TANNER ROAD AND PROCEED AND TURN LEFT TO JOIN R34 AT THE ROBOT, TURN RIGHT TO R102, JOIN N2 FROM THE SOUTH AND PROCEED TO GOGELA, TURN AROUND AND PROCEED ALONG THE N2, RIGHT INTO R29 TO PHONOCOLA TAXI RANK, IN EMPANGENI TURN RIGHT TO TANNER ROAD AND PROCEED AND TURN LEFT TO JOIN R34 AT THE ROBOT, TURN RIGHT TO R102 PROCEED AND FOUND THE NAME ROOTH HE SAME ROUTE TO B-RANK. 12.10 2207X;221007X10049014 - B-RANK TO HLABISA FROM B-RANK TAXI RANK IN EMPANGENI TURN RIGHT TO JOIN TANNER ROAD AND PROCEED AND TURN LEFT TO JOIN R34 AT THE ROBOT TURN RIGHT TO RIGHT TO DOIN R0 NORTH AND TURN LEFT AT INKOBIDE TO JOIN R0 BT TO HLABISA TAXI RANK, AND RETURN WITH THE SAME ROUTE. 12.11 2207X;22106110049015 - B-RANK TO NORGOMA FROM B-RANK IN EMPANGENI TURN RIGHT TO TANNER ROAD AND PROCEED AND TURN LEFT TO JOIN R34 AT THE ROBOT TURN RIGHT TON RAYA AND PROCEED ON TAXI RANK. 12.12 2207X;221001700049015 - B-RANK	12.5	*	-L VILLY	ac, with the office to brink.	
FROM B-RANK TAXI RANK IN EMPANGENI, TURN RIGHT TO TANNER ROAD AND PROCEED AND TURN LEFT TO JOIN R34 AT THE ROBOT, TURN RIGHT RIO2, JOIN N2 FROM THE SOUTH AND TURN RIGHT TO R615 TO MTUBA, TURN RIGHT TO INKOSI MTUBATUBA ROAD AND PROCEED TO MTUBATUBA TAXI RANK AND RETURN ALONG THE SAME ROUTE TO B-RANK. 12.7 2207XJ22079A10049007 - B-RANK TO MBAZWANA FROM B-RANK TAXI RANK IN EMPANGENI TURN TO TANNER ROAD AND LEFT TO JOIN R34 AT ROBOT, TURN RIGHT TO R102, JOIN N2 FROM SOUTH AND PROCEED TO HUHLUWE OFF-RAMP AND JOIN R22 TO MBAZWANA AND TURN RIGHT TO MBAZWANA TAXI RANK RETURN ALONG THE SAME ROUTE TO B-RANK. 12.8 2207XJ2100DX10049008 - B-RANK TO MKHUZE FROM B-RANK TAXI RANK IN EMPANGENI TURN RIGHT TO TANNER ROAD AND PROCEED AND TURN LEFT TO JOIN R34 AT THE ROBOT TURN RIGHT TO R102, JOIN N2 FROM THE SOUTH AND PROCEED TO MKHUZE TAXI RANK AND RETURN ALONG THE SAME ROUTE TO B-RANK. 12.9 2207XJ22007WL10049013 - B-RANK TO PONGOLA FROM B-RANK TAXI RANK IN EMPANGENI TURN RIGHT TO TANNER ROAD AND PROCEED AND TURN LEFT TO JOIN R34 AT THE ROBOT, TURN RIGHT TO R102 PROCEED AND FOLLOW N2 FROM THE SOUTH AND PROCEED TO GOGELA, TURN AROUND AND PROCEED ALONG THE N2, RIGHT INTO R29 TO PHONGOLA TAXI RANK, RETURN ALONG THE SAME ROUTE TO B-RANK. 12.10 2207XJ221007X10049014 - B-RANK TO HLABISA FROM B-RANK TAXI RANK IN EMPANGENI TURN RIGHT TO JOIN R34 BT THE ROBOT, TURN RIGHT TO HONGOLA TAXI RANK, RETURN ALONG THE SAME ROUTE TO B-RANK. 12.11 2207XJ22078I10049014 - B-RANK TO HLABISA FROM B-RANK TAXI RANK IN EMPANGENI TURN RIGHT TO JOIN R3618 TO HLABISA TAXI RANK, AND RETURN NITH THE SAME ROUTE. 12.12 2207XJ220078I10049015 - B-RANK TO NONGOMA FROM B-RANK IN EMPANGENI TURN RIGHT TO TANNER ROAD AND PROCEED AND TURN LEFT TO JOIN R34 AT THE ROBOT TURN RIGHT JOIN R102 PROCEED AND TURN LEFT TO JOIN R34, PROCEED TO B-RANK 12.12 2207XJ22078I10049015 - B-RANK TO NONGOMA FROM B-RANK IN EMPANGENI TURN RIGHT TO TANNER ROAD AND PROCEED AND TURN LEFT TO JOIN R34 AT THE ROBOT TURN RIGHT JOIN R102 PROCEED AND TURN LEFT TO JOIN R34, PROCEED TO B-RANK 12		FROM B-RANK AT EMPANGENI TURN RIGHT TO JOIN TANNER ROAD AND PROCEED LEFT TO JOIN R34 TO CENTRAL PARK,LOFTHEIM AND TURN			
H102, JOIN N2 FROM THE SOUTH AND TURN RIGHT TO R615 TO MTUBA, TURN RIGHT TO INKOSI MTUBATUBA ROAD AND PROCEED TO MTUBATUBA TAXI RANK AND RETURN ALONG THE SAME ROUTE TO B-RANK. 12.7 2207XJ22079A10049007 - B-RANK TO MBAZWANA FROM B-RANK TAXI RANK IN EMPANGENI TURN TO TANNER ROAD AND LEFT TO JOIN R34 AT ROBOT, TURN RIGHT TO R102, JOIN N2 FROM SOUTH AND PROCEED TO HLUHLUWE OFF-RAMP AND JOIN R22 TO MBAZWANA AND TURN RIGHT TO MBAZWANA TAXI RANK RETURN ALONG THE SAME ROUTE TO B-RANK. 12.8 2207XJ2100DX10049008 - B-RANK TO MKHUZE FROM B-RANK TAXI RANK, IN EMPANGENI TURN RIGHT TO TANNER ROAD AND PROCEED AND TURN LEFT TO JOIN R34 AT THE ROBOT TURN RIGHT TO R102, JOIN N2 FROM THE SOUTH AND PROCEED TO MKHUZE TAXI RANK AND RETURN ALONG THE SAME ROUTE TO B-RANK. 12.9 2207XJ2207WL10049013 - B-RANK TO PONGOLA FROM B-RANK TAXI RANK, IN EMPANGENI TURN RIGHT TO TANNER ROAD AND PROCEED AND TURN LEFT TO JOIN R34 AT THE ROBOT, TURN RIGHT TO R102 PROCEED AND FOLLOW N2 FROM THE SOUTH AND PROCEED TO GOGELA, TURN AROUND AND PROCEED ALONG THE N2, RIGHT INTO R29 TO PHONGOLA TAXI RANK, RETURN ALONG THE SAME ROUTE TO B-RANK. 12.10 2207XJ221007X10049014 - B-RANK TO HLABISA FROM B-RANK TAXI RANK IN EMPANGENI TURN RIGHT TO JOIN TANNER ROAD AND PROCEED AND TURN LEFT TO JOIN R34 AT THE ROBOT TURN RIGHT AND JOIN N2 NORTH AND TURN LEFT AT NKOBIDE TO JOIN R618 TO HLABISA TAXI RANK, AND RETURN WITH THE SAME ROUTE. 12.11 2207XJ22076H10049015 - B-RANK TO NONGOMA FROM B-RANK IN EMPANGENI TURN RIGHT TO TANNER ROAD AND PROCEED AND TURN LEFT TO JOIN R34 AT THE ROBOT TURN RIGHT AND JOIN N2 NORTH, AT NKADIBE TURN RIGHT TO TANNER ROAD AND PROCEED AND TURN LEFT TO NONGOMA, PROCEED ALONG R66 TO ULUNDI AND TURN LEFT TO JOIN R34, PROCEED THROUGH MELMOTH AND TURN LEFT TO KNWALINE CONTINUE WITH R34 AND PROCEED ALONG R66 TO ULUNDI AND TURN LEFT TO JOIN R34, PROCEED THROUGH MELMOTH AND TURN LEFT AN KWALINE CONTINUE WITH R34 AND PROCEED TO B-RANK TAXI RANK. 12.12 2207XJ22070W200049016 - B-RANK TO RIGHT TO TANNER ROAD AND PROCEED WITH THE SAME ROUTES TO B-RANK TO	12.6	2207XJ22074410049006 - B-RANK TO MTUBATUBA			
FROM B-RANK TAXI RANK IN EMPANGENI TURN TO TANNER ROAD AND LEFT TO JOIN R34 AT ROBOT, TURN RIGHT TO R102, JOIN N2 FROM SOUTH AND PROCEED TO HLUHLUWE OFF-RAMP AND JOIN R22 TO MBAZWANA AND TURN RIGHT TO MBAZWANA TAXI RANK RETURN ALONG THE SAME ROUTE TO B-RANK. 12.8 2207XJ2100DX10049008 - B-RANK TO MKHUZE FROM B-RANK TAXI RANK IN EMPANGENI TURN RIGHT TO TANNER ROAD AND PROCEED AND TURN LEFT TO JOIN R34 AT THE ROBOT TURN RIGHT TO R102, JOIN N2 FROM THE SOUTH AND PROCEED TO MKHUZE TAXI RANK AND RETURN ALONG THE SAME ROUTE TO B-RANK. 12.9 2207XJ2207WI-10049013 - B-RANK TO PONGOLA FROM B-RANK TAXI RANK IN EMPANGENI TURN RIGHT TO TANNER ROAD AND PROCEED AND TURN LEFT TO JOIN R34 AT THE ROBOT, TURN RIGHT TO R102 PROCEED AND FOLLOW N2 FROM THE SAME ROUTE TO B-RANK. 12.10 2207XJ21007X10049014 - B-RANK TO HLABISA FROM B-RANK TAXI RANK IN EMPANGENI TURN RIGHT TO JOIN TANNER ROAD AND PROCEED AND TURN LEFT TO JOIN R34 AT THE ROBOT TURN RIGHT AND JOIN N2 NORTH AND TURN LEFT AT INCOBIDE TO JOIN R618 TO HLABISA TAXI RANK, AND RETURN WITH THE SAME ROUTE. 12.11 2207XJ2207GH0049015 - B-RANK TO NONGOMA FROM B-RANK IN EMPANGENI TURN RIGHT TO TANNER ROAD AND PROCEED AND TURN LEFT TO JOIN R34 AT THE ROBOT TURN RIGHT TO ULUNDIAND TUND RORTH, AT NIKADIBE TURN LEFT AND JOIN R618 TO HLABISA TAXI RANK, AND RETURN WITH THE SAME ROUTE. 12.11 2207XJ2207GH0049015 - B-RANK TO NONGOMA FROM B-RANK IN EMPANGENI TURN RIGHT TO TANNER ROAD AND PROCEED AND TURN LEFT TO JOIN R34 AT THE ROBOTS TURN RIGHT JOIN R102 PROCEED AND JOIN N2 NORTH, AT NIKADIBE TURN LEFT AND JOIN R618 THROUGH HLABISA STRAIGHT TO NONGOMA, PROCEED ALONG R66 TO ULUNDIAND TURN LEFT TO JOIN R34, PROCEED THROUGH MELMOTH AND TURN LEFT AT NIKWALINE CONTINUE WITH R34 AND PROCEED TO B-RAN TAXI RANK. 12.12 2207XJ2207GH0049016 - B-RANK TO RICHARDS BAY FROM B-RANK IN EMPANGENI TURN RIGHT AND PROCEED TO AND ALONG TANNER ROAD STRAIGHT TO R34, TURN RIGHT INTO R34 AND PROCEED TO RANK AND RETURN ALONG R931, PASS ALKANSTRAND BEACH AND COME BACK JOINING BULLION BOULEVARD STRAIGHT TO RICHARDS B		R102, JOIN N2 FROM THE SOUTH AND TURN RIGHT TO R615 TO MTUBA, TURN RIGHT TO INKOSI MTUBATUBA ROAD AND PROCEED TO MTUBATUBA			
AND PROCEED TO HILUHLUWE OFF-RAMP AND JOIN R22 TO MBAZWANA AND TURN RIGHT TO MBAZWANA TAXI RANK RETURN ALONG THE SAME 12.8 2207XJ2100DX10049008 - B-RANK TO MKHUZE FROM B-RANK TAXI RANK IN EMPANGENI TURN RIGHT TO TANNER ROAD AND PROCEED AND TURN LEFT TO JOIN R34 AT THE ROBOT TURN RIGHT TO RI02, JOIN N2 FROM THE SOUTH AND PROCEED TO MKHUZE TAXI RANK AND RETURN ALONG THE SAME ROUTE TO B-RANK. 12.9 2207XJ2207WL10049013 - B-RANK TO PONGOLA FROM B-RANK TAXI RANK IN EMPANGENI TURN RIGHT TO TANNER ROAD AND PROCEED AND TURN LEFT TO JOIN R34 AT THE ROBOT, TURN RIGHT TO RI02 PROCEED AND FOLLOW N2 FROM THE SOUTH AND PROCEED TO GOGELA, TURN AROUND AND PROCEED ALONG THE N2, RIGHT INTO R29 TO PHONGOLA TAXI RANK, RETURN ALONG THE SAME ROUTE TO B-RANK. 12.10 2207XJ21007X10049014 - B-RANK TO HLABISA FROM B-RANK TAXI RANK IN EMPANGENI TURN RIGHT TO JOIN TANNER ROAD AND PROCEED AND TURN LEFT TO JOIN R34 AT THE ROBOT TURN RIGHT AND JOIN N2 NORTH AND TURN LEFT AT NKOBIDE TO JOIN R618 TO HLABISA TAXI RANK, AND RETURN WITH THE SAME ROUTE. 12.11 2207XJ22076110049015 - B-RANK TO NONGOMA FROM B-RANK IN EMPANGENI TURN RIGHT TO TANNER ROAD AND PROCEED AND TURN LEFT TO JOIN R34 AT THE ROBOT STURN RIGHT JOIN R102 PROCEED AND JOIN N2 NORTH, AT NKADIBE TURN LEFT AND JOIN R618 THHOUGH HLABISA STRAIGHT TO NONGOMA, PROCEED ALONG R66 TO ULUNDIA AND TURN LEFT TO JOIN R34, PROCEED THROUGH MELMOTH AND TURN LEFT AT NKWALINE CONTINUE WITH R34 AND PROCEED TO B-RAN TAXI RANK. 12.12 2207XJ2200700049016 - B-RANK TO RICHARDS BAY FROM B-RANK IN EMPANGENI TURN RIGHT AND PROCEED TO AND ALONG TANNER ROAD STRAIGHT TO R34, TURN RIGHT INTO R34 AND PROCEED TO RAN TAXI RANK. 12.13 2207XJ2207W200049017 - B-RANK TO RICHARDS BAY FROM B-RANK IN EMPANGENI TURN RIGHT AND PROCEED TO AND ALONG TANNER ROAD STRAIGHT TO R34, TURN RIGHT INTO R34 AND PROCEED TO AND AND RETURN ALONG B34, PASS ALKANSTRAND BEACH AND ALONG FTURN AND PROCEED STRAIGHT TO B-RANK AT EMPANGENI ALONG THE SAME	12.7	2207XJ22079A10049007 - B-RANK TO MBAZWANA			
FROM B-RANK TAXI RANK IN EMPANGENI TURN RIGHT TO TANNER ROAD AND PROCEED AND TURN LEFT TO JOIN R34 AT THE ROBOT TURN RIGHT TO R102, JOIN N2 FROM THE SOUTH AND PROCEED TO MKHUZE TAXI RANK AND RETURN ALONG THE SAME ROUTE TO B-RANK. 12.9 2207XJ2207WL10049013 - B-RANK TO PONGOLA FROM B-RANK TAXI RANK IN EMPANGENI TURN RIGHT TO TANNER ROAD AND PROCEED AND TURN LEFT TO JOIN R34 AT THE ROBOT, TURN RIGHT TO R102 PROCEED AND FOLLOW N2 FROM THE SOUTH AND PROCEED TO GOGELA, TURN AROUND AND PROCEED ALONG THE N2, RIGHT INTO R29 TO PHONGOLA TAXI RANK, RETURN ALONG THE SAME ROUTE TO B-RANK. 12.10 2207XJ21007X10049014 - B-RANK TO HLABISA FROM B-RANK TAXI RANK IN EMPANGENI TURN RIGHT TO JOIN TANNER ROAD AND PROCEED AND TURN LEFT TO JOIN R34 AT THE ROBOT TURN RIGHT AND JOIN N2 NORTH AND TURN LEFT AT NKOBIDE TO JOIN R618 TO HLABISA TAXI RANK, AND RETURN WITH THE SAME ROUTE. 12.11 2207XJ22076I10049015 - B-RANK TO NONGOMA FROM B-RANK IN EMPANGENI TURN RIGHT TO TANNER ROAD AND PROCEED AND TURN LEFT TO JOIN R34 AT THE ROBOTS TURN RIGHT JOIN R102 PROCEED AND JOIN N2 NORTH, AT NKADIBE TURN LEFT AND JOIN R618 THROUGH HLABISA STRAIGHT TO NONGOMA, PROCEED ALONG R66 TO ULUNDI AND TURN LEFT TO JOIN R34, PROCEED THROUGH MELMOTH AND TURN LEFT AT NKWALINE CONTINUE WITH R34 AND PROCEED TO B-RANK TAXI RANK. 12.12 2207XJ22070700049016 - B-RANK TO RICHARDS BAY FROM B-RANK IN EMPANGENI TURN RIGHT AND PROCEED TO AND ALONG TANNER ROAD STRAIGHT TO R34, TURN RIGHT INTO R34 AND PROCEED, TURN LEFT TO ALUMINA ALLEE PASS ALTON CAFÉ AND COME BACK JOINING BULLION BOULEVARD STRAIGHT AND TURN LEFT TO GO TOWARDS TH NORTH, AND RETURN ALONG BULLION BOULEVARD TO R34 AND PROCEED WITH THE SAME ROUTES TO B-RANK 12.13 2207XJ2207W200049017 - B-RANK TO MEERENSEE FROM B-RANK TAXI RANK IN EMPANGENI TURN RIGHT TO JOIN TANNER ROAD AND TURN RIGHT TO R34 STRAIGHT TO RICHARDS BAY TAXI RANK AND RETURN ALONG R34, PASS ALKANSTRAND BEACH AND ALBORETUM AND PROCEED STRAIGHT TO B-RANK AT EMPANGENI ALONG THE SAME		AND PROCEED TO HLUHLUWE OFF-RAMP AND JOIN R22 TO MBAZWANA AN	T TO JO D TURN	IN R34 AT ROBOT, TURN RIGHT TO R102, JOIN N2 FROM SOUTH RIGHT TO MBAZWANA TAXI RANK RETURN ALONG THE SAME	
12.9 2207XJ2207WL10049013 - B-RANK TO PONGOLA FROM B-RANK TAXI RANK IN EMPANGENI TURN RIGHT TO TANNER ROAD AND PROCEED AND TURN LEFT TO JOIN R34 AT THE ROBOT, TURN RIGHT TO R102 PROCEED AND FOLLOW N2 FROM THE SOUTH AND PROCEED TO GOGELA, TURN AROUND AND PROCEED ALONG THE N2, RIGHT INTO R29 TO PHONGOLA TAXI RANK, RETURN A LONG THE SAME ROUTE TO B-RANK. 12.10 2207XJ21007X10049014 - B-RANK TO HLABISA FROM B-RANK TAXI RANK IN EMPANGENI TURN RIGHT TO JOIN TANNER ROAD AND PROCEED AND TURN LEFT TO JOIN R34 AT THE ROBOT TURN RIGHT AND JOIN N2 NORTH AND TURN LEFT AT NKOBIDE TO JOIN R618 TO HLABISA TAXI RANK, AND RETURN WITH THE SAME ROUTE. 12.11 2207XJ22076I10049015 - B-RANK TO NONGOMA FROM B-RANK IN EMPANGENI TURN RIGHT TO TANNER ROAD AND PROCEED AND TURN LEFT TO JOIN R34 AT THE ROBOTS TURN RIGHT JOIN R102 PROCEED AND JOIN N2 NORTH, AT NKADIBE TURN LEFT AND JOIN R618 THROUGH HLABISA STRAIGHT TO NONGOMA, PROCEED ALONG R66 TO ULUNDI AND TURN LEFT TO JOIN R34, PROCEED THROUGH MELMOTH AND TURN LEFT AT NKWALINE CONTINUE WITH R34 AND PROCEED TO B-RAN TAXI RANK. 12.12 2207XJ21001700049016 - B-RANK TO RICHARDS BAY FROM B-RANK IN EMPANGENI TURN RIGHT AND PROCEED TO AND ALONG TANNER ROAD STRAIGHT TO R34, TURN RIGHT INTO R34 AND PROCEED, TURN LEFT TO ALUMINA ALLEE PASS ALTON CAFÉ AND COME BACK JOINING BULLION BOULEVARD STRAIGHT AND TURN LEFT TO GO TOWARDS TH NORTH, AND RETURN ALONG BULLION BOULEVARD TO R34 AND PROCEED WITH THE SAME ROUTES TO B-RANK 12.13 2207XJ2207W200049017 - B-RANK TO MEERENSEE FROM B-RANK TAXI RANK IN EMPANGENI TURN RIGHT TO JOIN TANNER ROAD AND TURN RIGHT TO B-RANK AT EMPANGENI ALONG THE SAME	12.8	2207XJ2100DX10049008 - B-RANK TO MKHUZE			
FROM B-RANK TAXI RANK IN EMPANGENI TURN RIGHT TO TANNER ROAD AND PROCEED AND TURN LEFT TO JOIN R34 AT THE ROBOT, TURN RIGHT TO R102 PROCEED AND FOLLOW N2 FROM THE SOUTH AND PROCEED TO GOGELA, TURN AROUND AND PROCEED ALONG THE N2, RIGHT INTO R29 TO PHONGOLA TAXI RANK, RETURN ALONG THE SAME ROUTE TO B-RANK. 12.10 2207XJ21007X10049014 - B-RANK TO HLABISA FROM B-RANK TAXI RANK IN EMPANGENI TURN RIGHT TO JOIN TANNER ROAD AND PROCEED AND TURN LEFT TO JOIN R34 AT THE ROBOT TURN RIGHT AND JOIN N2 NORTH AND TURN LEFT AT NKOBIDE TO JOIN R618 TO HLABISA TAXI RANK, AND RETURN WITH THE SAME ROUTE. 12.11 2207XJ22076i10049015 - B-RANK TO NONGOMA FROM B-RANK IN EMPANGENI TURN RIGHT TO TANNER ROAD AND PROCEED AND TURN LEFT TO JOIN R34 AT THE ROBOTS TURN RIGHT JOIN R102 PROCEED AND JOIN N2 NORTH, AT NKADIBE TURN LEFT AND JOIN R618 THROUGH HLABISA STRAIGHT TO NONGOMA, PROCEED ALONG R66 TO ULUNDI AND TURN LEFT TO JOIN R34, PROCEED THROUGH MELMOTH AND TURN LEFT AT NKWALINE CONTINUE WITH R34 AND PROCEED TO B-RAN TAXI RANK. 12.12 2207XJ21001700049016 - B-RANK TO RICHARDS BAY FROM B-RANK IN EMPANGENI TURN RIGHT AND PROCEED TO AND ALONG TANNER ROAD STRAIGHT TO R34, TURN RIGHT INTO R34 AND PROCEED, TURN LEFT TO ALUMINA ALLEE PASS ALTON CAFÉ AND COME BACK JOINING BULLION BOULEVARD STRAIGHT AND TURN LEFT TO GO TOWARDS TH NORTH, AND RETURN ALONG BULLION BOULEVARD TO R34 AND PROCEED WITH THE SAME ROUTES TO B-RANK 12.13 2207XJ2207W200049017 - B-RANK TO MEERENSEE FROM B-RANK TAXI RANK IN EMPANGENI TURN RIGHT TO JOIN TANNER ROAD AND TURN RIGHT TO B-RANK AT EMPANGENI ALONG THE SAME					
TO R102 PROCEED AND FOLLOW N2 FROM THE SOUTH AND PROCEED TO GOGELA, TURN AROUND AND PROCEED ALONG THE N2, RIGHT INTO R29 TO PHONGOLA TAXI RANK, RETURN ALONG THE SAME ROUTE TO B-RANK. 12.10 2207XJ21007X10049014 - B-RANK TO HLABISA FROM B-RANK TAXI RANK IN EMPANGENI TURN RIGHT TO JOIN TANNER ROAD AND PROCEED AND TURN LEFT TO JOIN R34 AT THE ROBOT TURN RIGHT AND JOIN N2 NORTH AND TURN LEFT AT NKOBIDE TO JOIN R618 TO HLABISA TAXI RANK, AND RETURN WITH THE SAME ROUTE. 12.11 2207XJ22076I10049015 - B-RANK TO NONGOMA FROM B-RANK IN EMPANGENI TURN RIGHT TO TANNER ROAD AND PROCEED AND TURN LEFT TO JOIN R34 AT THE ROBOTS TURN RIGHT JOIN R102 PROCEED AND JOIN N2 NORTH, AT NKADIBE TURN LEFT AND JOIN R618 THROUGH HLABISA STRAIGHT TO NONGOMA, PROCEED ALONG R66 TO ULUNDI AND TURN LEFT TO JOIN R34, PROCEED THROUGH MELMOTH AND TURN LEFT AT NKWALINE CONTINUE WITH R34 AND PROCEED TO B-RAN TAXI RANK. 12.12 2207XJ21001700049016 - B-RANK TO RICHARDS BAY FROM B-RANK IN EMPANGENI TURN RIGHT AND PROCEED TO AND ALONG TANNER ROAD STRAIGHT TO R34, TURN RIGHT INTO R34 AND PROCEED, TURN LEFT TO ALUMINA ALLEE PASS ALTON CAFÉ AND COME BACK JOINING BULLION BOULEVARD STRAIGHT AND TURN LEFT TO GO TOWARDS TH NORTH, AND RETURN ALONG BULLION BOULEVARD TO R34 AND PROCEED WITH THE SAME ROUTES TO B-RANK 12.13 2207XJ2207W200049017 - B-RANK TO MEERENSEE FROM B-RANK TAXI RANK IN EMPANGENI TURN RIGHT TO JOIN TANNER ROAD AND TURN RIGHT TO R34 STRAIGHT TO RICHARDS BAY TAXI RANK AND RETURN ALONG R34, PASS ALKANSTRAND BEACH AND ALBORETUM AND PROCEED STRAIGHT TO B-RANK AT EMPANGENI ALONG THE SAME	12.9	2207XJ2207WL10049013 - B-RANK TO PONGOLA			
FROM B-RANK TAXI RANK IN EMPANGENI TURN RIGHT TO JOIN TANNER ROAD AND PROCEED AND TURN LEFT TO JOIN R34 AT THE ROBOT TURN RIGHT AND JOIN N2 NORTH AND TURN LEFT AT NKOBIDE TO JOIN R618 TO HLABISA TAXI RANK, AND RETURN WITH THE SAME ROUTE. 12.11 2207XJ22076I10049015 - B-RANK TO NONGOMA FROM B-RANK IN EMPANGENI TURN RIGHT TO TANNER ROAD AND PROCEED AND TURN LEFT TO JOIN R34 AT THE ROBOTS TURN RIGHT JOIN R102 PROCEED AND JOIN N2 NORTH, AT NKADIBE TURN LEFT AND JOIN R618 THROUGH HLABISA STRAIGHT TO NONGOMA, PROCEED ALONG R66 TO ULUNDI AND TURN LEFT TO JOIN R34, PROCEED THROUGH MELMOTH AND TURN LEFT AT NKWALINE CONTINUE WITH R34 AND PROCEED TO B-RAN TAXI RANK. 12.12 2207XJ21001700049016 - B-RANK TO RICHARDS BAY FROM B-RANK IN EMPANGENI TURN RIGHT AND PROCEED TO AND ALONG TANNER ROAD STRAIGHT TO R34, TURN RIGHT INTO R34 AND PROCEED, TURN LEFT TO ALUMINA ALLEE PASS ALTON CAFÉ AND COME BACK JOINING BULLION BOULEVARD STRAIGHT AND TURN LEFT TO GO TOWARDS TH NORTH, AND RETURN ALONG BULLION BOULEVARD TO R34 AND PROCEED WITH THE SAME ROUTES TO B-RANK 12.13 2207XJ2207W200049017 - B-RANK TO MEERENSEE FROM B-RANK TAXI RANK IN EMPANGENI TURN RIGHT TO JOIN TANNER ROAD AND TURN RIGHT TO B-RANK AT EMPANGENI ALONG THE SAME AND RETURN ALONG R34, PASS ALKANSTRAND BEACH AND ALBORETUM AND PROCEED STRAIGHT TO B-RANK AT EMPANGENI ALONG THE SAME		TO R102 PROCEED AND FOLLOW N2 FROM THE SOUTH AND PROCEED TO (
RIGHT AND JOIN N2 NORTH AND TURN LEFT AT NKOBIDE TO JOIN R618 TO HLABISA TAXI RANK, AND RETURN WITH THE SAME ROUTE. 2207XJ22076I10049015 - B-RANK TO NONGOMA FROM B-RANK IN EMPANGENI TURN RIGHT TO TANNER ROAD AND PROCEED AND TURN LEFT TO JOIN R34 AT THE ROBOTS TURN RIGHT JOIN R102 PROCEED AND JOIN N2 NORTH, AT NKADIBE TURN LEFT AND JOIN R618 THROUGH HLABISA STRAIGHT TO NONGOMA, PROCEED ALONG R66 TO ULUNDI AND TURN LEFT TO JOIN R34, PROCEED THROUGH MELMOTH AND TURN LEFT AT NKWALINE CONTINUE WITH R34 AND PROCEED TO B-RAN TAXI RANK. 12.12 2207XJ21001700049016 - B-RANK TO RICHARDS BAY FROM B-RANK IN EMPANGENI TURN RIGHT AND PROCEED TO AND ALONG TANNER ROAD STRAIGHT TO R34, TURN RIGHT INTO R34 AND PROCEED, TURN LEFT TO ALUMINA ALLEE PASS ALTON CAFÉ AND COME BACK JOINING BULLION BOULEVARD STRAIGHT AND TURN LEFT TO GO TOWARDS TH NORTH, AND RETURN ALONG BULLION BOULEVARD TO R34 AND PROCEED WITH THE SAME ROUTES TO B-RANK 12.13 2207XJ2207W200049017 - B-RANK TO MEERENSEE FROM B-RANK TAXI RANK IN EMPANGENI TURN RIGHT TO JOIN TANNER ROAD AND TURN RIGHT TO B-RANK AT EMPANGENI ALONG THE SAME	12.10				
FROM B-RANK IN EMPANGENI TURN RIGHT TO TANNER ROAD AND PROCEED AND TURN LEFT TO JOIN R34 AT THE ROBOTS TURN RIGHT JOIN R102 PROCEED AND JOIN N2 NORTH, AT NKADIBE TURN LEFT AND JOIN R618 THROUGH HLABISA STRAIGHT TO NONGOMA, PROCEED ALONG R66 TO ULUNDI AND TURN LEFT TO JOIN R34, PROCEED THROUGH MELMOTH AND TURN LEFT AT NKWALINE CONTINUE WITH R34 AND PROCEED TO B-RAN TAXI RANK. 12.12 2207XJ21001700049016 - B-RANK TO RICHARDS BAY FROM B-RANK IN EMPANGENI TURN RIGHT AND PROCEED TO AND ALONG TANNER ROAD STRAIGHT TO R34, TURN RIGHT INTO R34 AND PROCEED, TURN LEFT TO ALUMINA ALLEE PASS ALTON CAFÉ AND COME BACK JOINING BULLION BOULEVARD STRAIGHT AND TURN LEFT TO GO TOWARDS TH NORTH, AND RETURN ALONG BULLION BOULEVARD TO R34 AND PROCEED WITH THE SAME ROUTES TO B-RANK 12.13 2207XJ2207W200049017 - B-RANK TO MEERENSEE FROM B-RANK TAXI RANK IN EMPANGENI TURN RIGHT TO JOIN TANNER ROAD AND TURN RIGHT TO B-RANK AT EMPANGENI ALONG THE SAME AND RETURN ALONG R34, PASS ALKANSTRAND BEACH AND ALBORETUM AND PROCEED STRAIGHT TO B-RANK AT EMPANGENI ALONG THE SAME					
PROCEED AND JOIN N2 NORTH, AT NKADIBE TURN LEFT AND JOIN R618 THROUGH HLABISA STRAIGHT TO NONGOMA, PROCEED ALONG R66 TO ULUNDI AND TURN LEFT TO JOIN R34, PROCEED THROUGH MELMOTH AND TURN LEFT AT NKWALINE CONTINUE WITH R34 AND PROCEED TO B-RAN TAXI RANK. 12.12 2207XJ21001700049016 - B-RANK TO RICHARDS BAY FROM B-RANK IN EMPANGENI TURN RIGHT AND PROCEED TO AND ALONG TANNER ROAD STRAIGHT TO R34, TURN RIGHT INTO R34 AND PROCEED, TURN LEFT TO ALUMINA ALLEE PASS ALTON CAFÉ AND COME BACK JOINING BULLION BOULEVARD STRAIGHT AND TURN LEFT TO GO TOWARDS TH NORTH, AND RETURN ALONG BULLION BOULEVARD TO R34 AND PROCEED WITH THE SAME ROUTES TO B-RANK 12.13 2207XJ2207W200049017 - B-RANK TO MEERENSEE FROM B-RANK TAXI RANK IN EMPANGENI TURN RIGHT TO JOIN TANNER ROAD AND TURN RIGHT TO R34 STRAIGHT TO RICHARDS BAY TAXI RANK AND RETURN ALONG R34, PASS ALKANSTRAND BEACH AND ALBORETUM AND PROCEED STRAIGHT TO B-RANK AT EMPANGENI ALONG THE SAME	12.11	2207XJ22076I10049015 - B-RANK TO NONGOMA			
FROM B-RANK IN EMPANGENI TURN RIGHT AND PROCEED TO AND ALONG TANNER ROAD STRAIGHT TO R34, TURN RIGHT INTO R34 AND PROCEED, TURN LEFT TO ALUMINA ALLEE PASS ALTON CAFÉ AND COME BACK JOINING BULLION BOULEVARD STRAIGHT AND TURN LEFT TO GO TOWARDS TH NORTH, AND RETURN ALONG BULLION BOULEVARD TO R34 AND PROCEED WITH THE SAME ROUTES TO B-RANK 12.13 2207XJ2207W200049017 - B-RANK TO MEERENSEE FROM B-RANK TAXI RANK IN EMPANGENI TURN RIGHT TO JOIN TANNER ROAD AND TURN RIGHT TO R34 STRAIGHT TO RICHARDS BAY TAXI RANK AND RETURN ALONG R34, PASS ALKANSTRAND BEACH AND ALBORETUM AND PROCEED STRAIGHT TO B-RANK AT EMPANGENI ALONG THE SAME		PROCEED AND JOIN N2 NORTH, AT NKADIBE TURN LEFT AND JOIN R618 THI ULUNDI AND TURN LEFT TO JOIN R34, PROCEED THROUGH MELMOTH AND	ROUGH	HLABISA STRAIGHT TO NONGOMA, PROCEED ALONG R66 TO	
TURN LEFT TO ALUMINA ALLEE PASS ALTON CAFÉ AND COME BACK JOINING BULLION BOULEVARD STRAIGHT AND TURN LEFT TO GO TOWARDS TH NORTH, AND RETURN ALONG BULLION BOULEVARD TO R34 AND PROCEED WITH THE SAME ROUTES TO B-RANK 12.13 2207XJ2207W200049017 - B-RANK TO MEERENSEE FROM B-RANK TAXI RANK IN EMPANGENI TURN RIGHT TO JOIN TANNER ROAD AND TURN RIGHT TO R34 STRAIGHT TO RICHARDS BAY TAXI RANK AND RETURN ALONG R34, PASS ALKANSTRAND BEACH AND ALBORETUM AND PROCEED STRAIGHT TO B-RANK AT EMPANGENI ALONG THE SAME	12.12	2207XJ2100I700049016 - B-RANK TO RICHARDS BAY			
FROM B-RANK TAXI RANK IN EMPANGENI TURN RIGHT TO JOIN TANNER ROAD AND TURN RIGHT TO R34 STRAIGHT TO RICHARDS BAY TAXI RANK AND RETURN ALONG R34, PASS ALKANSTRAND BEACH AND ALBORETUM AND PROCEED STRAIGHT TO B-RANK AT EMPANGENI ALONG THE SAME		TURN LEFT TO ALUMINA ALLEE PASS ALTON CAFÉ AND COME BACK JOININ	IG BULLI	ON BOULEVARD STRAIGHT AND TURN LEFT TO GO TOWARDS THE	
AND RETURN ALONG R34, PASS ALKANSTRAND BEACH AND ALBORETUM AND PROCEED STRAIGHT TO B-RANK AT EMPANGENI ALONG THE SAME	12.13	2207XJ2207W200049017 - B-RANK TO MEERENSEE			
		AND RETURN ALONG R34, PASS ALKANSTRAND BEACH AND ALBORETUM A			



LGKZNG18-2021-SEP **REGION: ALL**

- 2207XJ2207XJ00049148 CONDITIONS

 1. PASSENGERS MAY BE PICKED UP AND OR SET DOWN ON, ONLY AT DESIGNATED TAXI RANK OR TAXI STOPS WHICH SHALL EXCLUDE BUS STOPS

 2. ON THE INBOUND TRIP TO DURBAN, NO PASSENGERS MAY BE PICKED UP EN ROUTE FROM THE N2, UNTIL REACHING THE DURBAN TAXI RANK

 3. ON THE RETURN TRIP TO B-RANK EMPANGENI, NO PASSENGERS MAY BE SET DOWN UNTIL LEAVING THE N2

 4. ENTRY OR RANKING ON PRIVATE PROPERTY IS NOT PERMITTED WITHOUT WRITTEN PERMISSION OF THE LANDLORD, A COPY OF WHICH MUST BE SUPPLIED TO THE BOARD

 5. WITHOUT HAVING ENTERED INTO AN AGREEMENT WITH OTHER OPERATORS ON A COMMON ROUTE, AS CONTEMPLATED BY SECTION 88(2)(B) OF ACT 22 OF 2000, THE PICKING UP OR SETTING DOWN OF PASSENGERS ON SUCH ROUTE IS NOT PERMITTED, A COPY OF SUCH AGREEMENT MUST BE SUPPLIED TO THE BOARD.
- THE RANKS, WHETHER ON -STREET OR OFF STREET, ONLY THE TAXIS THAT CAN BE ACCOMMODATED IN THE DEMARCATED AREA MAY OCCUPY
 THE RANK, EXCESS VEHICLES MUST HOLD ELSEWHERE AT DESIGNATED HOLDING AREAS

2207XJ2206LS10049151 - B-RANK TO DURBAN 12.15

FROM B-RANK IN EMPANGENI ALONG TANNER ROAD, TURN RIGHT INTO R102, AT MTUNZINI GARAGE TURN LEFT INTO ROAD 297 AND TURN RIGHT INTO AND PROCEED WITH N2 TO JOIN M4 BALLITO OR MOUNT EDGECOMBE ON RAMP AND PROCEED TO DURBAN TURN RIGHT INTO ARGYLE ROAD AND TURN LEFT TO UMGENI ROAD (R102), TURN RIGHT INTO LEOPOLD STREET AND PROCEED TO WARWICK AVENUE AND OFF-LOAD, PROCEED WITH WARWICK AVENUE, RIGHT INTO ALICE STREET, TURN LEFT INTO OSBORNE ROAD O RANK 35 RETURN FROM OSBORNE ROAD RANK AND TURN RIGHT FIRST AVENUE AND PROCEED WITH RIGHT HAND SIDE INTO STANFORD HILL ROAD, TURN RIGHT TO ARGYLE ROAD AND PROCEED, TURN LEFT AND JOIN M4 THEN LEFT M4 TO JOIN N2 AND RETURN TO B-RANK ALONG THE SAME ROUTES.

5)



GAZETTE

LGKZNG18-2021-SEP

REGION: ALL

Application Number: APP0131840

Applicant: KK RAJCOOMAR ID NO. 5812265249089 Association: NOT AVAILABLE 3)

Gazette Number: LGKZNG18-2021-SEP 2)

Applicant Address: 8 PARADISE DRIVE ORIENT HEIGHTS, PMBURG 4) KWAZULU-NATAL

Existing Licence Holder Address: NOT APPLICABLE 6)

Type of application: NEW OPERATING LICENCE

Existing Licence Holder: NOT APPLICABLE **ID NO.** NOT APPLICABLE

Vehicle Type: METERED TAXI 9)

11) Region: UMGUNGUNDLOVU

Operating Licence Number: 1322104 8)

1 X 0-8 (SEATED) + 0 (STANDING) 10)

KZPRERC2837847 - FROM 08 PARADISE DRIVE, ORIENT HEIGHTS, PMB TO POINTS WITHIN 50 KM (FIFTY) KILOMETRES THEREROM AND RETURN TO 08 PARADISE DRIVE.



LGKZNG18-2021-SEP **REGION: ALL**

1)	Application	Number:	APP0131866
----	-------------	---------	------------

Applicant: TC NYATHI ID NO. 7309015765082 3)

Association: MALUKAZI TAXI ASSOCIATION

Existing Licence Holder: RM NGCAMU 5) ID NO. 6507155321084

Type of application: NORMAL TRANSFER 7)

Vehicle Type: MINIBUS 9)

11) Region: NINGIZMU 2

Gazette Number: LGKZNG18-2021-SEP 2)

Applicant Address: 4) 98 LINNET ROAD WOODHAVEN 4004

4133

Existing Licence Holder Address: 3 THOMAS LANE 6) **ISIPINGO**

8) Operating Licence Number: LGKZN1203001696

1 X 15 (SEATED) + 0 (STANDING) 10)

12.1 2206QE21004R00049628 - CHARTER SERVICE FROM MALUKAZI TO POINTS WITHIN PROVINCE OF KZN ONLY. NO PICKINNG UP OR SETTING DOWN OF PASSENGERS AN ROUTE.

12.2 2206QE2209WC00049624 - MAI LIKAZI TO ISIPINGO

FROM THE TAXI RANK, CORNER OF LOTUS AND POSTUM ROADS, ALONG POSTUM ROAD, PICKING UP AT THE TAXI STOPS NEAR THE INTERSECTION WITH ROADS 6,5,4,3 AND 2 AND PROCEED ALONG POSTUM ROAD, RIGHT INTO M35 LEFT INTO OLD MAIN ROAD, LEFT INTO ALEXANDRA AVENUE, LEFT INTO RANK C NEAR REDBRO CENTRE, DROP OFF AND PICK UP PASSENGERS AND RETURN TO MALUKAZI TAXI RANK ALONG THE SAME ROUTE

12.3

2209WC209WC00049625 - ISIPINGO TO ISIPINGO
FROM THE TAXI RANK ON ROAD 2456, NEAR EZIMBOKODWENI RIVER, ALONG ROADS 2456, LEFT INTO ROAD 2462, PICKING UP AT DESIGNATED TAXI STOPS, PROCEED ALONG 2456, PASSING ROADS 2464, 2462, EMAFEYZINI PRIMARY SCHOOL, 2456 AND 2403. TURN RIGHT INTO ROAD 2403 AND PROCEED TO PICK NEAR ROAD 2403, TURN LEFT INTO ROAD 2455, RIGHT INTO 2472 AND PROCEED PASSING ROADS 2403 INTO 2472 INTO 2474 PASSING 2475 AND CONTINUE ALONG 2474 TO SOUTH SPINAL ROAD. TURN RIGHT INTO SOUTH SPINAL ROAD, LEFT INTO MR 90, PICKING UP NEAR ROAD 2448 AND M35. TURN LEFT INTO M35 AND PICK UP AT TAXI STOP ON M35 AND PROCEED ALONG M35, PICK UP NEAR ROAD 2103 (NEAR SHELL GARAGE) AND PROCEED PASSING ROAD 108042, PASSING THE POWER STATION, LEFT AT THE FIRST ROBOT INTO OLD MAIN ROAD (ISIPINGO), LEFT AT THE TIRST ROBOT INTO OLD MAIN ROAD (ISIPINGO), LEFT AT THE FIRST ROBOT INTO OLD MAIN ROAD (ISIPINGO), LEFT AT SECOND PROCEED PASSING ROAD CENTRE! AND AT SECOND ROBOT INTO ALEXANDRA AVENUE AND PROCEED ALONG ALEXANDRA AVENUE TO RANK C IN ISIPINGO (NEAR REDBRO`CENTRE). AND

12.4

2206QE21004R00049626 - PHILANI VALLEY TO DURBAN
FROM PHILANI VALLEY TO M35 TURN RIGHT INTO JEFFELS ROAD, CONTINUE TO WILCOX ROAD, TURN RIGHT INTO PROSPECTON ROAD, CONTINUE
WITH PROSPECTON ROAD AND TURN RIGHT INTO N2, AND PROCEED LEFT INTO M4 (INKOSI ALBERT LUTHULI), TURN RIGHT INTO WEST STREET,
LEFT INTO FIELD STREET, INTO QUEEN STREET AND PROCEED TO RANK 104. FROM QUEEN STREET TAXI RANK, RIGHT INTO ALBERT STREET, LEFT
INTO LEOPOLD STREET, LEFT INTO MARKET ROAD, DIRECT INTO THE M4 AND RETURN TO PHILANI VALLEY ALONG THE REMAINDER OF THE
FORWARD ROUTE IN REVERSE.

LGKZNG18-2021-SEP **REGION: ALL**

Application Number: APP0131877 1)

Applicant: MG NTULI 3) ID NO. 7205300610084

Association: BHEKISIZWE TAXI ASSOCIATION

Existing Licence Holder: NOT APPLICABLE 5) **ID NO. NOT APPLICABLE**

Type of application: NEW OPERATING LICENCE 7)

9) Vehicle Type: MINIBUS

Region: UTHUNGULU 11)

Gazette Number: LGKZNG18-2021-SEP

Applicant Address: 4) PO BOX 4419 NKANDLA 3855

2)

Existing Licence Holder Address: 6) NOT APPLICABLE

Operating Licence Number: NOTAVAILABLE 8)

1 X 15 (SEATED) + 0 (STANDING) 10)

2207EP1205GJ10121271 - NKANDLA TO JOHANNESBURG CBD
FROM DOLWANE (NKANDLA) TAXI RANK TAKE P16/2 & P16/3 ROAD, TO R55, TURN LEFT TO R48, THEN LEFT TO R68 IN NQUTHU TO BLOOD RIVER
STREET, INTO R34, UTRECHT CONTINUE TO STOP STREET, TURN RIGHT INTO R23 VOLKSRUST ROAD, INTO LAINGNEK STREET, TURN LEFT INTO
JOUBERT STREET, RIGHT AGAIN INTO PIENAAR STREET IN VOLKSRUST, CONTINUE ALONG R23, INTO BOTHA STREET, RIGHT ON LOMBARD STREET,
LEFT TO R23, PASS ON KROGH STREET, IN STANDERTON, CONTINUE ON R23, PASS GREVLINGSTAD, BALFOUR, TURNING RIGHT INTO N3, CONTINUE
LEFT INTO M2 WEST, SET DOWN PASSENGERS, RIGHT INTO MAIN REEF ROAD, TURNING LEFT ON THE SAME STREET, JOIN JOHN PAGE ROAD, INTO
JEPPE STATION, TURN LEFT INTO COMMISSIONER STREET SET DOWN PASSENGERS, CONTINUE TURN RIGHT INTO VON WIELLIGH, SET DOWN
PASSENGERS, CONTINUE TURN LEFT INTO PLEIN STREET, SET DOWN PASSENGERS, CONTINUE TURN RIGHT INTO RISSIK STREET, SET DOWN
PASSENGERS, CONTINUE TURN RIGHT INTO DE VILIERS STREET, SET DOWN PASSENGERS, CONTINUE INTO PARK CITY IN THE MUNICIPALITY OF
JOHANNESBURG 12.1

FROM PARK CITY ON THE DE VILLIERS. TURN LEFT INTO HARRISON STREET, CONTINUE TURN LEFT INTO MARKET STREET, CONTINUE TURN RIGHT INTO JOHN PAGE INTO MAIN REEF TURN INTO M2, CONTINUE LEFT INTO FREEWAY, CONTINUE SAME ROUTE AS ON THE FORWARD JOURNEY

2207EP22068T10121256 - DOLWANE TO PIETERMARITZBURG 2207EP22088110121256 - DOLWANE 10 PIETEMMAHITZBURG
FROM (INKANDLA) DOLWANE TAXI RANK, TURN RIGHT ON P16/2, PICK UP AND SET DOWN, TO JOHNSON'S DRIFT UP TO KRANSKOP, PICK UP ON THE
STOP SIGN , TURN RIGHT SET DOWN TO JOIN R74, GO (RESTRICTED FROM PICKING UP AND SETTING DOWN) PASS KRANSKOP, BEFORE
GREYTOWN, TURN LEFT TO JOIN R33, GO AHEAD TO PASS MISAPH, AT THE STOP SIGN TURN LEFT TO JOIN R33 AND GREYTOWN ROAD, BHAMBATHA
ROAD, JUST BEFORE ENTERING THE TOWN (PIETERMARITZBURG), TURN RIGHT TO MASUKWANE TAXI RANK AND NOT RETURN TRIP.

12.3 2207EP2206LS10121257 - DOLWANE TO DURBAN FROM (NKANDLA) DOLWANE TAXI RANK, TURN RIGHT O JOIN R16/2, DOWN TO JOHNSON'S DRIFT UP TO KRANSKOP, ON THE STOP SIGN TURN RIGHT TO JOIN R74, PASS KRANSKOP, DOWN TO STANGER, PASS STANGER AND KEEP LEFT TO JOIN N2 TO DURBAN, TURN LEFT TO JOIN VICTORY STREET, TURN LEFT TO JOIN MARKET STREET, TURN LEFT TO MARKET TAXI RANK AND RETURN

2207EP2206Y410121267 - DOLWANE TO MELMOTH 12.4 FROM DOLWANE TAXI RANK, TURN LEFT TO JOIN P16/2. PICK UP AND SET DOWN PASSENGERS, GO AHEAD TILL Y-JUNCTION, WRITTEN QUDENI AND FROM DOLLWAME TAXI RAIM, TURN LET TO JOINT FIDZ, FICK OF AND SET DOWN PASSENGERS, GO AREAD THE TSJUNCTON, WHIT TEN UDDEN AND NOUTU, PICK UP AND SET DOWN PASSENGERS, GO AND PASSENGERS, TAKE THE RIGHT HAND TO JOIN P90, GO DOWN AND CROSS NSUZE BRIDGE, PICK UP AND SET DOWN PASSENGERS, GO AND PASS VULEKA, GO AHEAD AGAIN TILL STOP SIGN, TURN LEFT TO JOIN R68, GO ON AND CROSS MHLATHUZE BRIDGE, SET DOWN PASSENGERS, GO PASS KTAZA, STRAIGHT ON TILL STOP SIGN, TURN LIGHT TO JOIN R34, FROM ULUNDI, SET DOWN PASSENGERS, GO STRAIGHT TILL PASS GARAGE, TURN LEFT ON VICTORIA STREET, TURN LEFT AGAIN INTO MELMOTH TAXI RANK.

12.5 2207EP2206YH10121270 - 8.DOLWANE TO ULUNDI.

> FROM (NKANDLA) DOLWANE TAXI RANK, TURN LEFT TO JOIN P16/2, PICK UP AND SET DOWN PASSENGERS, GO ON TILL Y-JUNCTION WRITTEN QUDENI AND NQUTU, PICK UP AND SET DOWN PASSENGERS, TAKE THE RIGHT HAND TO JOIN P90, PICK UP AND SET DOWN PASSENGERS, GO DOWN TILL NSUZE BRIDGE, GO ON AND PASS VULEKA TILL STOP SIGN, SET DOWN PASSENGERS ONLY, TURN LEFT TO JOIN P50/3, DRIVE 1KM, TURN RIGHT TO JOIN R66, ON AND CROSS MHLATHUZE BRIDGE, SET DOWN PASS KATAZA, JUST AFTER KATAZA, TURN LEFT, GO STRAIGHT PASS MTHONJANENI LODGE TILL STOP SIGN, TURN LEFT TO JOIN R66, GO DOWN TURN RIGHT TILL UNDER RAILWAY BRIDGE, TURN RIGHT TO ULUNDI TAXI RANK AND NO RETURN TRIPS.

12.6

2207EP22071T10121260 - DOLWANE TO ESHOWE
FROM (NKANDLA) DOLWANE TAXI RANK, TURN RIGHT TO JOIN P16/3, SET DOWN, PICK UP PASSENGERS, JUST BEFORE JOHNSONS DRIFT BRIDGE,
TURN LEFT TO JOIN P15, PICK UP AND SET DOWN PASSENGERS, GO AHEAD TILL NSUZE BRIDGE, PICK AND SET DOWN PASSENGERS, CROSS IT UP
TO LINDELA, AT THE STOP SIGN, SET DOWN PASSENGERS ONLY, RIGHT ON P15, GO AHEAD TILL STOP SIGN P50/2, TURN RIGHT, GO STRAIGHT AND
PASS GEORGE HOTEL AT ESHOWE, TAKE LEFT TO ESHOWE TAXI RANK AND RETURN.

12.7

2207EP2207EP00121259 - DOLWANE TO NKANDLA
FROM (NKANDLA) DOLWANE TAXI RANK, TURN LEFT TO JOIN PICK UP AND SET DOWN PASSENGERS P16/2, GO AHEAD TILL Y-JUNCTION, WRITTEN
QUDENI AND NQUTU, TAKE THE RIGHT HAND, JOIN P90, PICK UP AND SET DOWN PASSENGERS, GO ON TILL NSUZE BRIDGE, NO PICK UP AND SET
DOWN, CROSS IT GO ON AND PASS VULEKA ON THE TARRED ROAD TILL STOP SIGN, TURN RIGHT TO JOIN P50/3, GO STRAIGHT TO TOWN PASS
POLICE STATION, TURN RIGHT TO NKANDLA TAXI RANK AND RETURN

FROM (NKANDLA) DOLWANE TAXI RANK, TURN LEFT TO JOIN P16/2, PICK UP SET DOWN GO ON THE Y-JUNCTION, WRITTEN QUDENI AND NQUTU, TAKE THE LEFT HAND TO JOIN P16/3, PICK UP AND SET DOWN PASSENGERS, DIVE ON TO PASS EKOMBE POLICE STATION AND HOSPITAL, PASS QUDENI TAXI RANK, PASS MACHUWNINI CLINIC, UP TO SLUTSHANA PICK UP AND SET DOWN PASSENGERS, ON THE STOP SIGN TURN LEFT TO JOIN R68, SET DOWN PASSENGERS AND GO STRAIGHT TO NQUTU, AT THE 4 WAY STOP, TURN RIGHT TO SET DOWN PASSENGERS, TURN LEFT TO NQUTU TAXI RANK AND RETURN THE SAME AS ABOVE.

2207EP2207KA10121258 - DOLWANE TO KRANSKOP 12.9



LGKZNG18-2021-SEP

REGION: ALL

Application Number: APP0131879 1)

Applicant: MG NTULI 3) ID NO. 7205300610084

Association: BHEKISIZWE TAXI ASSOCIATION

Existing Licence Holder: NOT APPLICABLE 5) **ID NO. NOT APPLICABLE**

Type of application: NEW OPERATING LICENCE 7)

Vehicle Type: MINIBUS 9)

Region: UTHUNGULU 11)

Gazette Number: LGKZNG18-2021-SEP 2)

Applicant Address: 4) PO BOX 4419 NKANDLA 3855

Existing Licence Holder Address: 6) NOT APPLICABLE

Operating Licence Number: NOTAVAILABLE 8)

1 X 14 (SEATED) + 0 (STANDING) 10)

2207EP1205GJ10121271 - NKANDLA TO JOHANNESBURG CBD
FROM DOLWANE (NKANDLA) TAXI RANK TAKE P16/2 & P16/3 ROAD, TO R55, TURN LEFT TO R48, THEN LEFT TO R68 IN NQUTHU TO BLOOD RIVER
STREET, INTO R34, UTRECHT CONTINUE TO STOP STREET, TURN RIGHT INTO R23 VOLKSRUST ROAD, INTO LAINGNEK STREET, TURN LEFT INTO
JOUBERT STREET, RIGHT AGAIN INTO PIENAAR STREET IN VOLKSRUST, CONTINUE ALONG R23, INTO BOTHA STREET, RIGHT ON LOMBARD STREET,
LEFT TO R23, PASS ON KROGH STREET, IN STANDERTON, CONTINUE ON R23, PASS GREVLINGSTAD, BALFOUR, TURNING RIGHT INTO N3, CONTINUE
LEFT INTO M2 WEST, SET DOWN PASSENGERS, RIGHT INTO MAIN REEF ROAD, TURNING LEFT ON THE SAME STREET, JOIN JOHN PAGE ROAD, INTO
JEPPE STATION, TURN LEFT INTO COMMISSIONER STREET SET DOWN PASSENGERS, CONTINUE TURN RIGHT INTO VON WIELLIGH, SET DOWN
PASSENGERS, CONTINUE TURN LEFT INTO PLEIN STREET, SET DOWN PASSENGERS, CONTINUE TURN RIGHT INTO RISSIK STREET, SET DOWN
PASSENGERS, CONTINUE TURN RIGHT INTO DE VILIERS STREET, SET DOWN PASSENGERS, CONTINUE INTO PARK CITY IN THE MUNICIPALITY OF
JOHANNESBURG 12.1

FROM PARK CITY ON THE DE VILLIERS. TURN LEFT INTO HARRISON STREET, CONTINUE TURN LEFT INTO MARKET STREET, CONTINUE TURN RIGHT INTO JOHN PAGE INTO MAIN REEF TURN INTO M2, CONTINUE LEFT INTO FREEWAY, CONTINUE SAME ROUTE AS ON THE FORWARD JOURNEY

2207EP22068T10121256 - DOLWANE TO PIETERMARITZBURG

2207EP22088110121256 - DOLWANE 10 PIETEMMAHITZBURG
FROM (INKANDLA) DOLWANE TAXI RANK, TURN RIGHT ON P16/2, PICK UP AND SET DOWN, TO JOHNSON'S DRIFT UP TO KRANSKOP, PICK UP ON THE
STOP SIGN , TURN RIGHT SET DOWN TO JOIN R74, GO (RESTRICTED FROM PICKING UP AND SETTING DOWN) PASS KRANSKOP, BEFORE
GREYTOWN, TURN LEFT TO JOIN R33, GO AHEAD TO PASS MISAPH, AT THE STOP SIGN TURN LEFT TO JOIN R33 AND GREYTOWN ROAD, BHAMBATHA
ROAD, JUST BEFORE ENTERING THE TOWN (PIETERMARITZBURG), TURN RIGHT TO MASUKWANE TAXI RANK AND NOT RETURN TRIP.

12.3 2207EP2206LS10121257 - DOLWANE TO DURBAN FROM (NKANDLA) DOLWANE TAXI RANK, TURN RIGHT O JOIN R16/2, DOWN TO JOHNSON'S DRIFT UP TO KRANSKOP, ON THE STOP SIGN TURN RIGHT TO JOIN R74, PASS KRANSKOP, DOWN TO STANGER, PASS STANGER AND KEEP LEFT TO JOIN N2 TO DURBAN, TURN LEFT TO JOIN VICTORY STREET, TURN LEFT TO JOIN MARKET STREET, TURN LEFT TO MARKET TAXI RANK AND RETURN

2207EP2206Y410121267 - DOLWANE TO MELMOTH 12.4 FROM DOLWANE TAXI RANK, TURN LEFT TO JOIN P16/2. PICK UP AND SET DOWN PASSENGERS, GO AHEAD TILL Y-JUNCTION, WRITTEN QUDENI AND

FROM DOLLWAME TAXI RAIM, TURN LET TO JOINT FIDZ, FICK OF AND SET DOWN PASSENGERS, GO AREAD THE TSJUNCTON, WHIT TEN UDDEN AND NOUTU, PICK UP AND SET DOWN PASSENGERS, GO AND PASSENGERS, TAKE THE RIGHT HAND TO JOIN P90, GO DOWN AND CROSS NSUZE BRIDGE, PICK UP AND SET DOWN PASSENGERS, GO AND PASS VULEKA, GO AHEAD AGAIN TILL STOP SIGN, TURN LEFT TO JOIN R68, GO ON AND CROSS MHLATHUZE BRIDGE, SET DOWN PASSENGERS, GO PASS KTAZA, STRAIGHT ON TILL STOP SIGN, TURN LIGHT TO JOIN R34, FROM ULUNDI, SET DOWN PASSENGERS, GO STRAIGHT TILL PASS GARAGE, TURN LEFT ON VICTORIA STREET, TURN LEFT AGAIN INTO MELMOTH TAXI RANK.

12.5 2207EP2206YH10121270 - 8.DOLWANE TO ULUNDI.

FROM (NKANDLA) DOLWANE TAXI RANK, TURN LEFT TO JOIN P16/2, PICK UP AND SET DOWN PASSENGERS, GO ON TILL Y-JUNCTION WRITTEN QUDENI AND NQUTU, PICK UP AND SET DOWN PASSENGERS, TAKE THE RIGHT HAND TO JOIN P90, PICK UP AND SET DOWN PASSENGERS, GO DOWN TILL NSUZE BRIDGE, GO ON AND PASS VULEKA TILL STOP SIGN, SET DOWN PASSENGERS ONLY, TURN LEFT TO JOIN P50/3, DRIVE 1KM, TURN RIGHT TO JOIN R66, ON AND CROSS MHLATHUZE BRIDGE, SET DOWN PASS KATAZA, JUST AFTER KATAZA, TURN LEFT, GO STRAIGHT PASS MTHONJANENI LODGE TILL STOP SIGN, TURN LEFT TO JOIN R66, GO DOWN TURN RIGHT TILL UNDER RAILWAY BRIDGE, TURN RIGHT TO ULUNDI TAXI RANK AND NO RETURN TRIPS.

12.6

2207EP22071T10121260 - DOLWANE TO ESHOWE
FROM (NKANDLA) DOLWANE TAXI RANK, TURN RIGHT TO JOIN P16/3, SET DOWN, PICK UP PASSENGERS, JUST BEFORE JOHNSONS DRIFT BRIDGE,
TURN LEFT TO JOIN P15, PICK UP AND SET DOWN PASSENGERS, GO AHEAD TILL NSUZE BRIDGE, PICK AND SET DOWN PASSENGERS, CROSS IT UP
TO LINDELA, AT THE STOP SIGN, SET DOWN PASSENGERS ONLY, RIGHT ON P15, GO AHEAD TILL STOP SIGN P50/2, TURN RIGHT, GO STRAIGHT AND
PASS GEORGE HOTEL AT ESHOWE, TAKE LEFT TO ESHOWE TAXI RANK AND RETURN.

12.7

2207EP2207EP00121259 - DOLWANE TO NKANDLA
FROM (NKANDLA) DOLWANE TAXI RANK, TURN LEFT TO JOIN PICK UP AND SET DOWN PASSENGERS P16/2, GO AHEAD TILL Y-JUNCTION, WRITTEN
QUDENI AND NQUTU, TAKE THE RIGHT HAND, JOIN P90, PICK UP AND SET DOWN PASSENGERS, GO ON TILL NSUZE BRIDGE, NO PICK UP AND SET
DOWN, CROSS IT GO ON AND PASS VULEKA ON THE TARRED ROAD TILL STOP SIGN, TURN RIGHT TO JOIN P50/3, GO STRAIGHT TO TOWN PASS
POLICE STATION, TURN RIGHT TO NKANDLA TAXI RANK AND RETURN

12.8

FROM (NKANDLA) DOLWANE TAXI RANK, TURN LEFT TO JOIN P16/2, PICK UP SET DOWN GO ON THE Y-JUNCTION, WRITTEN QUDENI AND NQUTU, TAKE THE LEFT HAND TO JOIN P16/3, PICK UP AND SET DOWN PASSENGERS, DIVE ON TO PASS EKOMBE POLICE STATION AND HOSPITAL, PASS QUDENI TAXI RANK, PASS MACHUWNINI CLINIC, UP TO SLUTSHANA PICK UP AND SET DOWN PASSENGERS, ON THE STOP SIGN TURN LEFT TO JOIN R68, SET DOWN PASSENGERS AND GO STRAIGHT TO NQUTU, AT THE 4 WAY STOP, TURN RIGHT TO SET DOWN PASSENGERS, TURN LEFT TO NQUTU TAXI RANK AND RETURN THE SAME AS ABOVE.

2207EP2207KA10121258 - DOLWANE TO KRANSKOP 12.9

LGKZNG18-2021-SEP **REGION: ALL**

Application Number: APP0131881 1)

Applicant: BP NTOMBELA 3) ID NO. 5911080692083

Association: BHEKISIZWE TAXI ASSOCIATION

Existing Licence Holder: NOT APPLICABLE 5) **ID NO. NOT APPLICABLE**

Type of application: NEW OPERATING LICENCE 7)

9) Vehicle Type: MINIBUS

Region: UTHUNGULU 11)

Gazette Number: LGKZNG18-2021-SEP 2)

Applicant Address: 4) PO BOX 729 NKANDLA 3855

Existing Licence Holder Address: 6) NOT APPLICABLE

Operating Licence Number: NOTAVAILABLE 8)

1 X 15 (SEATED) + 0 (STANDING) 10)

2207EP1205GJ10121271 - NKANDLA TO JOHANNESBURG CBD
FROM DOLWANE (NKANDLA) TAXI RANK TAKE P16/2 & P16/3 ROAD, TO R55, TURN LEFT TO R48, THEN LEFT TO R68 IN NQUTHU TO BLOOD RIVER
STREET, INTO R34, UTRECHT CONTINUE TO STOP STREET, TURN RIGHT INTO R23 VOLKSRUST ROAD, INTO LAINGNEK STREET, TURN LEFT INTO
JOUBERT STREET, RIGHT AGAIN INTO PIENAAR STREET IN VOLKSRUST, CONTINUE ALONG R23, INTO BOTHA STREET, RIGHT ON LOMBARD STREET,
LEFT TO R23, PASS ON KROGH STREET, IN STANDERTON, CONTINUE ON R23, PASS GREYLINGSTAD, BALFOUR, TURNING RIGHT INTO N3, CONTINUE
LEFT INTO M2 WEST, SET DOWN PASSENGERS, RIGHT INTO MAIN REEF ROAD, TURNING LEFT ON THE SAME STREET, JOIN JOHN PAGE ROAD, INTO
JEPPE STATION, TURN LEFT INTO COMMISSIONER STREET SET DOWN PASSENGERS, CONTINUE TURN RIGHT INTO VON WIELLIGH, SET DOWN
PASSENGERS, CONTINUE TURN LEFT INTO PLEIN STREET, SET DOWN PASSENGERS, CONTINUE TURN RIGHT INTO RISSIK STREET, SET DOWN
PASSENGERS, CONTINUE TURN RIGHT INTO DE VILIERS STREET, SET DOWN PASSENGERS, CONTINUE INTO PARK CITY IN THE MUNICIPALITY OF
JOHANNESBURG 12.1

FROM PARK CITY ON THE DE VILLIERS. TURN LEFT INTO HARRISON STREET, CONTINUE TURN LEFT INTO MARKET STREET, CONTINUE TURN RIGHT INTO JOHN PAGE INTO MAIN REEF TURN INTO M2, CONTINUE LEFT INTO FREEWAY, CONTINUE SAME ROUTE AS ON THE FORWARD JOURNEY

2207EP22068T10121256 - DOLWANE TO PIETERMARITZBURG

2207EP22088110121256 - DOLWANE 10 PIETEMMAHITZBURG
FROM (INKANDLA) DOLWANE TAXI RANK, TURN RIGHT ON P16/2, PICK UP AND SET DOWN, TO JOHNSON'S DRIFT UP TO KRANSKOP, PICK UP ON THE
STOP SIGN , TURN RIGHT SET DOWN TO JOIN R74, GO (RESTRICTED FROM PICKING UP AND SETTING DOWN) PASS KRANSKOP, BEFORE
GREYTOWN, TURN LEFT TO JOIN R33, GO AHEAD TO PASS MISAPH, AT THE STOP SIGN TURN LEFT TO JOIN R33 AND GREYTOWN ROAD, BHAMBATHA
ROAD, JUST BEFORE ENTERING THE TOWN (PIETERMARITZBURG), TURN RIGHT TO MASUKWANE TAXI RANK AND NOT RETURN TRIP.

12.3 2207EP2206LS10121257 - DOLWANE TO DURBAN FROM (NKANDLA) DOLWANE TAXI RANK, TURN RIGHT O JOIN R16/2, DOWN TO JOHNSON'S DRIFT UP TO KRANSKOP, ON THE STOP SIGN TURN RIGHT TO JOIN R74, PASS KRANSKOP, DOWN TO STANGER, PASS STANGER AND KEEP LEFT TO JOIN N2 TO DURBAN, TURN LEFT TO JOIN VICTORY STREET, TURN LEFT TO JOIN MARKET STREET, TURN LEFT TO MARKET TAXI RANK AND RETURN

2207EP2206Y410121267 - DOLWANE TO MELMOTH 12.4 FROM DOLWANE TAXI RANK, TURN LEFT TO JOIN P16/2. PICK UP AND SET DOWN PASSENGERS, GO AHEAD TILL Y-JUNCTION, WRITTEN QUDENI AND FROM DOLLWAME TAXI RAIM, TURN LET TO JOINT FIDZ, FICK OF AND SET DOWN PASSENGERS, GO AREAD THE TSJUNCTON, WHIT TEN UDDEN AND NOUTU, PICK UP AND SET DOWN PASSENGERS, GO AND PASSENGERS, TAKE THE RIGHT HAND TO JOIN P90, GO DOWN AND CROSS NSUZE BRIDGE, PICK UP AND SET DOWN PASSENGERS, GO AND PASS VULEKA, GO AHEAD AGAIN TILL STOP SIGN, TURN LEFT TO JOIN R68, GO ON AND CROSS MHLATHUZE BRIDGE, SET DOWN PASSENGERS, GO PASS KTAZA, STRAIGHT ON TILL STOP SIGN, TURN LIGHT TO JOIN R34, FROM ULUNDI, SET DOWN PASSENGERS, GO STRAIGHT TILL PASS GARAGE, TURN LEFT ON VICTORIA STREET, TURN LEFT AGAIN INTO MELMOTH TAXI RANK.

12.5 2207EP2206YH10121270 - 8.DOLWANE TO ULUNDI.

> FROM (NKANDLA) DOLWANE TAXI RANK, TURN LEFT TO JOIN P16/2, PICK UP AND SET DOWN PASSENGERS, GO ON TILL Y-JUNCTION WRITTEN QUDENI AND NQUTU, PICK UP AND SET DOWN PASSENGERS, TAKE THE RIGHT HAND TO JOIN P90, PICK UP AND SET DOWN PASSENGERS, GO DOWN TILL NSUZE BRIDGE, GO ON AND PASS VULEKA TILL STOP SIGN, SET DOWN PASSENGERS ONLY, TURN LEFT TO JOIN P50/3, DRIVE 1KM, TURN RIGHT TO JOIN R66, ON AND CROSS MHLATHUZE BRIDGE, SET DOWN PASS KATAZA, JUST AFTER KATAZA, TURN LEFT, GO STRAIGHT PASS MTHONJANENI LODGE TILL STOP SIGN, TURN LEFT TO JOIN R66, GO DOWN TURN RIGHT TILL UNDER RAILWAY BRIDGE, TURN RIGHT TO ULUNDI TAXI RANK AND NO RETURN TRIPS.

12.6

2207EP22071T10121260 - DOLWANE TO ESHOWE
FROM (NKANDLA) DOLWANE TAXI RANK, TURN RIGHT TO JOIN P16/3, SET DOWN, PICK UP PASSENGERS, JUST BEFORE JOHNSONS DRIFT BRIDGE,
TURN LEFT TO JOIN P15, PICK UP AND SET DOWN PASSENGERS, GO AHEAD TILL NSUZE BRIDGE, PICK AND SET DOWN PASSENGERS, CROSS IT UP
TO LINDELA, AT THE STOP SIGN, SET DOWN PASSENGERS ONLY, RIGHT ON P15, GO AHEAD TILL STOP SIGN P50/2, TURN RIGHT, GO STRAIGHT AND
PASS GEORGE HOTEL AT ESHOWE, TAKE LEFT TO ESHOWE TAXI RANK AND RETURN.

12.7

2207EP2207EP00121259 - DOLWANE TO NKANDLA
FROM (NKANDLA) DOLWANE TAXI RANK, TURN LEFT TO JOIN PICK UP AND SET DOWN PASSENGERS P16/2, GO AHEAD TILL Y-JUNCTION, WRITTEN
QUDENI AND NQUTU, TAKE THE RIGHT HAND, JOIN P90, PICK UP AND SET DOWN PASSENGERS, GO ON TILL NSUZE BRIDGE, NO PICK UP AND SET
DOWN, CROSS IT GO ON AND PASS VULEKA ON THE TARRED ROAD TILL STOP SIGN, TURN RIGHT TO JOIN P50/3, GO STRAIGHT TO TOWN PASS
POLICE STATION, TURN RIGHT TO NKANDLA TAXI RANK AND RETURN

FROM (NKANDLA) DOLWANE TAXI RANK, TURN LEFT TO JOIN P16/2, PICK UP SET DOWN GO ON THE Y-JUNCTION, WRITTEN QUDENI AND NQUTU, TAKE THE LEFT HAND TO JOIN P16/3, PICK UP AND SET DOWN PASSENGERS, DIVE ON TO PASS EKOMBE POLICE STATION AND HOSPITAL, PASS QUDENI TAXI RANK, PASS MACHUWNINI CLINIC, UP TO SLUTSHANA PICK UP AND SET DOWN PASSENGERS, ON THE STOP SIGN TURN LEFT TO JOIN R68, SET DOWN PASSENGERS AND GO STRAIGHT TO NQUTU, AT THE 4 WAY STOP, TURN RIGHT TO SET DOWN PASSENGERS, TURN LEFT TO NQUTU TAXI RANK AND RETURN THE SAME AS ABOVE.

2207EP2207KA10121258 - DOLWANE TO KRANSKOP 12.9



LGKZNG18-2021-SEP **REGION: ALL**

Applicant: BP NTOMBELA 3) ID NO. 5911080692083

Association: BHEKISIZWE TAXI ASSOCIATION

Existing Licence Holder: NOT APPLICABLE 5) **ID NO. NOT APPLICABLE**

Type of application: NEW OPERATING LICENCE 7)

Vehicle Type: MINIBUS 9)

11) Region: UTHUNGULU

Gazette Number: LGKZNG18-2021-SEP 2)

Applicant Address: 4) PO BOX 729 NKANDLA 3855

Existing Licence Holder Address: 6) NOT APPLICABLE

Operating Licence Number: NOTAVAILABLE 8)

1 X 15 (SEATED) + 0 (STANDING) 10)

2207EP1205GJ10121271 - NKANDLA TO JOHANNESBURG CBD
FROM DOLWANE (NKANDLA) TAXI RANK TAKE P16/2 & P16/3 ROAD, TO R55, TURN LEFT TO R48, THEN LEFT TO R68 IN NQUTHU TO BLOOD RIVER
STREET, INTO R34, UTRECHT CONTINUE TO STOP STREET, TURN RIGHT INTO R23 VOLKSRUST ROAD, INTO LAINGNEK STREET, TURN LEFT INTO
JOUBERT STREET, RIGHT AGAIN INTO PIENAAR STREET IN VOLKSRUST, CONTINUE ALONG R23, INTO BOTHA STREET, RIGHT ON LOMBARD STREET,
LEFT TO R23, PASS ON KROGH STREET, IN STANDERTON, CONTINUE ON R23, PASS GREVLINGSTAD, BALFOUR, TURNING RIGHT INTO N3, CONTINUE
LEFT INTO M2 WEST, SET DOWN PASSENGERS, RIGHT INTO MAIN REEF ROAD, TURNING LEFT ON THE SAME STREET, JOIN JOHN PAGE ROAD, INTO
JEPPE STATION, TURN LEFT INTO COMMISSIONER STREET SET DOWN PASSENGERS, CONTINUE TURN RIGHT INTO VON WIELLIGH, SET DOWN
PASSENGERS, CONTINUE TURN LEFT INTO PLEIN STREET, SET DOWN PASSENGERS, CONTINUE TURN RIGHT INTO RISSIK STREET, SET DOWN
PASSENGERS, CONTINUE TURN RIGHT INTO DE VILIERS STREET, SET DOWN PASSENGERS, CONTINUE INTO PARK CITY IN THE MUNICIPALITY OF
JOHANNESBURG 12.1

FROM PARK CITY ON THE DE VILLIERS. TURN LEFT INTO HARRISON STREET, CONTINUE TURN LEFT INTO MARKET STREET, CONTINUE TURN RIGHT INTO JOHN PAGE INTO MAIN REEF TURN INTO M2, CONTINUE LEFT INTO FREEWAY, CONTINUE SAME ROUTE AS ON THE FORWARD JOURNEY

2207EP22068T10121256 - DOLWANE TO PIETERMARITZBURG

2207EP22088110121256 - DOLWANE 10 PIETEMMAHITZBURG
FROM (INKANDLA) DOLWANE TAXI RANK, TURN RIGHT ON P16/2, PICK UP AND SET DOWN, TO JOHNSON'S DRIFT UP TO KRANSKOP, PICK UP ON THE
STOP SIGN , TURN RIGHT SET DOWN TO JOIN R74, GO (RESTRICTED FROM PICKING UP AND SETTING DOWN) PASS KRANSKOP, BEFORE
GREYTOWN, TURN LEFT TO JOIN R33, GO AHEAD TO PASS MISAPH, AT THE STOP SIGN TURN LEFT TO JOIN R33 AND GREYTOWN ROAD, BHAMBATHA
ROAD, JUST BEFORE ENTERING THE TOWN (PIETERMARITZBURG), TURN RIGHT TO MASUKWANE TAXI RANK AND NOT RETURN TRIP.

12.3 2207EP2206LS10121257 - DOLWANE TO DURBAN

FROM (NKANDLA) DOLWANE TAXI RANK, TURN RIGHT O JOIN R16/2, DOWN TO JOHNSON'S DRIFT UP TO KRANSKOP, ON THE STOP SIGN TURN RIGHT TO JOIN R74, PASS KRANSKOP, DOWN TO STANGER, PASS STANGER AND KEEP LEFT TO JOIN N2 TO DURBAN, TURN LEFT TO JOIN VICTORY STREET, TURN LEFT TO JOIN MARKET STREET, TURN LEFT TO MARKET TAXI RANK AND RETURN

2207EP2206Y410121267 - DOLWANE TO MELMOTH 12.4

FROM DOLWANE TAXI RANK, TURN LEFT TO JOIN P16/2. PICK UP AND SET DOWN PASSENGERS, GO AHEAD TILL Y-JUNCTION, WRITTEN QUDENI AND FROM DOLLWAME TAXI RAIM, TURN LET TO JOINT FIDZ, FICK OF AND SET DOWN PASSENGERS, GO AREAD THE TSJUNCTON, WHIT TEN UDDEN AND NOUTU, PICK UP AND SET DOWN PASSENGERS, GO AND PASSENGERS, TAKE THE RIGHT HAND TO JOIN P90, GO DOWN AND CROSS NSUZE BRIDGE, PICK UP AND SET DOWN PASSENGERS, GO AND PASS VULEKA, GO AHEAD AGAIN TILL STOP SIGN, TURN LEFT TO JOIN R68, GO ON AND CROSS MHLATHUZE BRIDGE, SET DOWN PASSENGERS, GO PASS KTAZA, STRAIGHT ON TILL STOP SIGN, TURN LIGHT TO JOIN R34, FROM ULUNDI, SET DOWN PASSENGERS, GO STRAIGHT TILL PASS GARAGE, TURN LEFT ON VICTORIA STREET, TURN LEFT AGAIN INTO MELMOTH TAXI RANK.

12.5 2207EP2206YH10121270 - 8.DOLWANE TO ULUNDI.

> FROM (NKANDLA) DOLWANE TAXI RANK, TURN LEFT TO JOIN P16/2, PICK UP AND SET DOWN PASSENGERS, GO ON TILL Y-JUNCTION WRITTEN QUDENI AND NQUTU, PICK UP AND SET DOWN PASSENGERS, TAKE THE RIGHT HAND TO JOIN P90, PICK UP AND SET DOWN PASSENGERS, GO DOWN TILL NSUZE BRIDGE, GO ON AND PASS VULEKA TILL STOP SIGN, SET DOWN PASSENGERS ONLY, TURN LEFT TO JOIN P50/3, DRIVE 1KM, TURN RIGHT TO JOIN R66, ON AND CROSS MHLATHUZE BRIDGE, SET DOWN PASS KATAZA, JUST AFTER KATAZA, TURN LEFT, GO STRAIGHT PASS MTHONJANENI LODGE TILL STOP SIGN, TURN LEFT TO JOIN R66, GO DOWN TURN RIGHT TILL UNDER RAILWAY BRIDGE, TURN RIGHT TO ULUNDI TAXI RANK AND NO RETURN TRIPS.

12.6

2207EP22071T10121260 - DOLWANE TO ESHOWE
FROM (NKANDLA) DOLWANE TAXI RANK, TURN RIGHT TO JOIN P16/3, SET DOWN, PICK UP PASSENGERS, JUST BEFORE JOHNSONS DRIFT BRIDGE,
TURN LEFT TO JOIN P15, PICK UP AND SET DOWN PASSENGERS, GO AHEAD TILL NSUZE BRIDGE, PICK AND SET DOWN PASSENGERS, CROSS IT UP
TO LINDELA, AT THE STOP SIGN, SET DOWN PASSENGERS ONLY, RIGHT ON P15, GO AHEAD TILL STOP SIGN P50/2, TURN RIGHT, GO STRAIGHT AND
PASS GEORGE HOTEL AT ESHOWE, TAKE LEFT TO ESHOWE TAXI RANK AND RETURN.

12.7

2207EP2207EP00121259 - DOLWANE TO NKANDLA
FROM (NKANDLA) DOLWANE TAXI RANK, TURN LEFT TO JOIN PICK UP AND SET DOWN PASSENGERS P16/2, GO AHEAD TILL Y-JUNCTION, WRITTEN
QUDENI AND NQUTU, TAKE THE RIGHT HAND, JOIN P90, PICK UP AND SET DOWN PASSENGERS, GO ON TILL NSUZE BRIDGE, NO PICK UP AND SET
DOWN, CROSS IT GO ON AND PASS VULEKA ON THE TARRED ROAD TILL STOP SIGN, TURN RIGHT TO JOIN P50/3, GO STRAIGHT TO TOWN PASS
POLICE STATION, TURN RIGHT TO NKANDLA TAXI RANK AND RETURN

12.8

FROM (NKANDLA) DOLWANE TAXI RANK, TURN LEFT TO JOIN P16/2, PICK UP SET DOWN GO ON THE Y-JUNCTION, WRITTEN QUDENI AND NQUTU, TAKE THE LEFT HAND TO JOIN P16/3, PICK UP AND SET DOWN PASSENGERS, DIVE ON TO PASS EKOMBE POLICE STATION AND HOSPITAL, PASS QUDENI TAXI RANK, PASS MACHUWNINI CLINIC, UP TO SLUTSHANA PICK UP AND SET DOWN PASSENGERS, ON THE STOP SIGN TURN LEFT TO JOIN R68, SET DOWN PASSENGERS AND GO STRAIGHT TO NQUTU, AT THE 4 WAY STOP, TURN RIGHT TO SET DOWN PASSENGERS, TURN LEFT TO NQUTU TAXI RANK AND RETURN THE SAME AS ABOVE.

2207EP2207KA10121258 - DOLWANE TO KRANSKOP 12.9



LGKZNG18-2021-SEP **REGION: ALL**

Application Number: APP0131883 1)

Applicant: NJ KHANYILE 3) ID NO. 6409015742080

Association: BHEKISIZWE TAXI ASSOCIATION

Existing Licence Holder: NOT APPLICABLE 5) **ID NO. NOT APPLICABLE**

Type of application: NEW OPERATING LICENCE 7)

9) Vehicle Type: MINIBUS

Region: UTHUNGULU 11)

Gazette Number: LGKZNG18-2021-SEP 2)

Applicant Address: 4) PRIVATE BAG X203 KRANSKOP 3268

Existing Licence Holder Address: 6) NOT APPLICABLE

Operating Licence Number: NOTAVAILABLE 8)

1 X 15 (SEATED) + 0 (STANDING) 10)

2207EP1205GJ10121271 - NKANDLA TO JOHANNESBURG CBD
FROM DOLWANE (NKANDLA) TAXI RANK TAKE P16/2 & P16/3 ROAD, TO R55, TURN LEFT TO R48, THEN LEFT TO R68 IN NQUTHU TO BLOOD RIVER
STREET, INTO R34, UTRECHT CONTINUE TO STOP STREET, TURN RIGHT INTO R23 VOLKSRUST ROAD, INTO LAINGNEK STREET, TURN LEFT INTO
JOUBERT STREET, RIGHT AGAIN INTO PIENAAR STREET IN VOLKSRUST, CONTINUE ALONG R23, INTO BOTHA STREET, RIGHT ON LOMBARD STREET,
LEFT TO R23, PASS ON KROGH STREET, IN STANDERTON, CONTINUE ON R23, PASS GREYLINGSTAD, BALFOUR, TURNING RIGHT INTO N3, CONTINUE
LEFT INTO M2 WEST, SET DOWN PASSENGERS, RIGHT INTO MAIN REEF ROAD, TURNING LEFT ON THE SAME STREET, JOIN JOHN PAGE ROAD, INTO
JEPPE STATION, TURN LEFT INTO COMMISSIONER STREET SET DOWN PASSENGERS, CONTINUE TURN RIGHT INTO VON WIELLIGH, SET DOWN
PASSENGERS, CONTINUE TURN LEFT INTO PLEIN STREET, SET DOWN PASSENGERS, CONTINUE TURN RIGHT INTO RISSIK STREET, SET DOWN
PASSENGERS, CONTINUE TURN RIGHT INTO DE VILIERS STREET, SET DOWN PASSENGERS, CONTINUE INTO PARK CITY IN THE MUNICIPALITY OF
JOHANNESBURG

FROM PARK CITY ON THE DE VILLIERS. TURN LEFT INTO HARRISON STREET, CONTINUE TURN LEFT INTO MARKET STREET, CONTINUE TURN RIGHT INTO JOHN PAGE INTO MAIN REEF TURN INTO M2, CONTINUE LEFT INTO FREEWAY, CONTINUE SAME ROUTE AS ON THE FORWARD JOURNEY

2207EP22068T10121256 - DOLWANE TO PIETERMARITZBURG 2207EP22088110121256 - DOLWANE 10 PIETEMMAHITZBURG
FROM (INKANDLA) DOLWANE TAXI RANK, TURN RIGHT ON P16/2, PICK UP AND SET DOWN, TO JOHNSON'S DRIFT UP TO KRANSKOP, PICK UP ON THE
STOP SIGN , TURN RIGHT SET DOWN TO JOIN R74, GO (RESTRICTED FROM PICKING UP AND SETTING DOWN) PASS KRANSKOP, BEFORE
GREYTOWN, TURN LEFT TO JOIN R33, GO AHEAD TO PASS MISAPH, AT THE STOP SIGN TURN LEFT TO JOIN R33 AND GREYTOWN ROAD, BHAMBATHA
ROAD, JUST BEFORE ENTERING THE TOWN (PIETERMARITZBURG), TURN RIGHT TO MASUKWANE TAXI RANK AND NOT RETURN TRIP.

12.3 2207EP2206LS10121257 - DOLWANE TO DURBAN FROM (NKANDLA) DOLWANE TAXI RANK, TURN RIGHT O JOIN R16/2, DOWN TO JOHNSON'S DRIFT UP TO KRANSKOP, ON THE STOP SIGN TURN RIGHT TO JOIN R74, PASS KRANSKOP, DOWN TO STANGER, PASS STANGER AND KEEP LEFT TO JOIN N2 TO DURBAN, TURN LEFT TO JOIN VICTORY STREET, TURN LEFT TO JOIN MARKET STREET, TURN LEFT TO MARKET TAXI RANK AND RETURN

2207EP2206Y410121267 - DOLWANE TO MELMOTH 12.4 FROM DOLWANE TAXI RANK, TURN LEFT TO JOIN P16/2. PICK UP AND SET DOWN PASSENGERS, GO AHEAD TILL Y-JUNCTION, WRITTEN QUDENI AND FROM DOLLWAME TAXI RAIM, TURN LET TO JOINT FIDZ, FICK OF AND SET DOWN PASSENGERS, GO AREAD THE TSJUNCTON, WHIT TEN UDDEN AND NOUTU, PICK UP AND SET DOWN PASSENGERS, GO AND PASSENGERS, TAKE THE RIGHT HAND TO JOIN P90, GO DOWN AND CROSS NSUZE BRIDGE, PICK UP AND SET DOWN PASSENGERS, GO AND PASS VULEKA, GO AHEAD AGAIN TILL STOP SIGN, TURN LEFT TO JOIN R68, GO ON AND CROSS MHLATHUZE BRIDGE, SET DOWN PASSENGERS, GO PASS KTAZA, STRAIGHT ON TILL STOP SIGN, TURN LIGHT TO JOIN R34, FROM ULUNDI, SET DOWN PASSENGERS, GO STRAIGHT TILL PASS GARAGE, TURN LEFT ON VICTORIA STREET, TURN LEFT AGAIN INTO MELMOTH TAXI RANK.

12.5 2207EP2206YH10121270 - 8.DOLWANE TO ULUNDI.

> FROM (NKANDLA) DOLWANE TAXI RANK, TURN LEFT TO JOIN P16/2, PICK UP AND SET DOWN PASSENGERS, GO ON TILL Y-JUNCTION WRITTEN QUDENI AND NQUTU, PICK UP AND SET DOWN PASSENGERS, TAKE THE RIGHT HAND TO JOIN P90, PICK UP AND SET DOWN PASSENGERS, GO DOWN TILL NSUZE BRIDGE, GO ON AND PASS VULEKA TILL STOP SIGN, SET DOWN PASSENGERS ONLY, TURN LEFT TO JOIN P50/3, DRIVE 1KM, TURN RIGHT TO JOIN R66, ON AND CROSS MHLATHUZE BRIDGE, SET DOWN PASS KATAZA, JUST AFTER KATAZA, TURN LEFT, GO STRAIGHT PASS MTHONJANENI LODGE TILL STOP SIGN, TURN LEFT TO JOIN R66, GO DOWN TURN RIGHT TILL UNDER RAILWAY BRIDGE, TURN RIGHT TO ULUNDI TAXI RANK AND NO RETURN TRIPS.

12.6

2207EP22071T10121260 - DOLWANE TO ESHOWE
FROM (NKANDLA) DOLWANE TAXI RANK, TURN RIGHT TO JOIN P16/3, SET DOWN, PICK UP PASSENGERS, JUST BEFORE JOHNSONS DRIFT BRIDGE,
TURN LEFT TO JOIN P15, PICK UP AND SET DOWN PASSENGERS, GO AHEAD TILL NSUZE BRIDGE, PICK AND SET DOWN PASSENGERS, CROSS IT UP
TO LINDELA, AT THE STOP SIGN, SET DOWN PASSENGERS ONLY, RIGHT ON P15, GO AHEAD TILL STOP SIGN P50/2, TURN RIGHT, GO STRAIGHT AND
PASS GEORGE HOTEL AT ESHOWE, TAKE LEFT TO ESHOWE TAXI RANK AND RETURN.

12.7

2207EP2207EP00121259 - DOLWANE TO NKANDLA
FROM (NKANDLA) DOLWANE TAXI RANK, TURN LEFT TO JOIN PICK UP AND SET DOWN PASSENGERS P16/2, GO AHEAD TILL Y-JUNCTION, WRITTEN
QUDENI AND NQUTU, TAKE THE RIGHT HAND, JOIN P90, PICK UP AND SET DOWN PASSENGERS, GO ON TILL NSUZE BRIDGE, NO PICK UP AND SET
DOWN, CROSS IT GO ON AND PASS VULEKA ON THE TARRED ROAD TILL STOP SIGN, TURN RIGHT TO JOIN P50/3, GO STRAIGHT TO TOWN PASS
POLICE STATION, TURN RIGHT TO NKANDLA TAXI RANK AND RETURN

FROM (NKANDLA) DOLWANE TAXI RANK, TURN LEFT TO JOIN P16/2, PICK UP SET DOWN GO ON THE Y-JUNCTION, WRITTEN QUDENI AND NQUTU, TAKE THE LEFT HAND TO JOIN P16/3, PICK UP AND SET DOWN PASSENGERS, DIVE ON TO PASS EKOMBE POLICE STATION AND HOSPITAL, PASS QUDENI TAXI RANK, PASS MACHUWNINI CLINIC, UP TO SLUTSHANA PICK UP AND SET DOWN PASSENGERS, ON THE STOP SIGN TURN LEFT TO JOIN R68, SET DOWN PASSENGERS AND GO STRAIGHT TO NQUTU, AT THE 4 WAY STOP, TURN RIGHT TO SET DOWN PASSENGERS, TURN LEFT TO NQUTU TAXI RANK AND RETURN THE SAME AS ABOVE.

2207EP2207KA10121258 - DOLWANE TO KRANSKOP 12.9



LGKZNG18-2021-SEP **REGION: ALL**

Application Number: APP0131885 1)

Applicant: F NGUBANE 3) ID NO. 6607190280087

Association: BHEKISIZWE TAXI ASSOCIATION

Existing Licence Holder: NOT APPLICABLE 5) **ID NO. NOT APPLICABLE**

Type of application: NEW OPERATING LICENCE 7)

Vehicle Type: MINIBUS 9)

Region: UTHUNGULU 11)

Gazette Number: LGKZNG18-2021-SEP 2)

Applicant Address: 4) PO BOX 188 NKANDLA 3855

Existing Licence Holder Address: 6) NOT APPLICABLE

Operating Licence Number: NOTAVAILABLE 8)

1 X 15 (SEATED) + 0 (STANDING) 10)

2207EP1205GJ10121271 - NKANDLA TO JOHANNESBURG CBD
FROM DOLWANE (NKANDLA) TAXI RANK TAKE P16/2 & P16/3 ROAD, TO R55, TURN LEFT TO R48, THEN LEFT TO R68 IN NQUTHU TO BLOOD RIVER
STREET, INTO R34, UTRECHT CONTINUE TO STOP STREET, TURN RIGHT INTO R23 VOLKSRUST ROAD, INTO LAINGNEK STREET, TURN LEFT INTO
JOUBERT STREET, RIGHT AGAIN INTO PIENAAR STREET IN VOLKSRUST, CONTINUE ALONG R23, INTO BOTHA STREET, RIGHT ON LOMBARD STREET,
LEFT TO R23, PASS ON KROGH STREET, IN STANDERTON, CONTINUE ON R23, PASS GREVLINGSTAD, BALFOUR, TURNING RIGHT INTO N3, CONTINUE
LEFT INTO M2 WEST, SET DOWN PASSENGERS, RIGHT INTO MAIN REEF ROAD, TURNING LEFT ON THE SAME STREET, JOIN JOHN PAGE ROAD, INTO
JEPPE STATION, TURN LEFT INTO COMMISSIONER STREET SET DOWN PASSENGERS, CONTINUE TURN RIGHT INTO VON WIELLIGH, SET DOWN
PASSENGERS, CONTINUE TURN LEFT INTO PLEIN STREET, SET DOWN PASSENGERS, CONTINUE TURN RIGHT INTO RISSIK STREET, SET DOWN
PASSENGERS, CONTINUE TURN RIGHT INTO DE VILIERS STREET, SET DOWN PASSENGERS, CONTINUE INTO PARK CITY IN THE MUNICIPALITY OF
JOHANNESBURG 12.1

FROM PARK CITY ON THE DE VILLIERS. TURN LEFT INTO HARRISON STREET, CONTINUE TURN LEFT INTO MARKET STREET, CONTINUE TURN RIGHT INTO JOHN PAGE INTO MAIN REEF TURN INTO M2, CONTINUE LEFT INTO FREEWAY, CONTINUE SAME ROUTE AS ON THE FORWARD JOURNEY

2207EP22068T10121256 - DOLWANE TO PIETERMARITZBURG 2207EP22088110121256 - DOLWANE 10 PIETEMMAHITZBURG
FROM (INKANDLA) DOLWANE TAXI RANK, TURN RIGHT ON P16/2, PICK UP AND SET DOWN, TO JOHNSON'S DRIFT UP TO KRANSKOP, PICK UP ON THE
STOP SIGN , TURN RIGHT SET DOWN TO JOIN R74, GO (RESTRICTED FROM PICKING UP AND SETTING DOWN) PASS KRANSKOP, BEFORE
GREYTOWN, TURN LEFT TO JOIN R33, GO AHEAD TO PASS MISAPH, AT THE STOP SIGN TURN LEFT TO JOIN R33 AND GREYTOWN ROAD, BHAMBATHA
ROAD, JUST BEFORE ENTERING THE TOWN (PIETERMARITZBURG), TURN RIGHT TO MASUKWANE TAXI RANK AND NOT RETURN TRIP.

12.3 2207EP2206LS10121257 - DOLWANE TO DURBAN FROM (NKANDLA) DOLWANE TAXI RANK, TURN RIGHT O JOIN R16/2, DOWN TO JOHNSON'S DRIFT UP TO KRANSKOP, ON THE STOP SIGN TURN RIGHT TO JOIN R74, PASS KRANSKOP, DOWN TO STANGER, PASS STANGER AND KEEP LEFT TO JOIN N2 TO DURBAN, TURN LEFT TO JOIN VICTORY STREET, TURN LEFT TO JOIN MARKET STREET, TURN LEFT TO MARKET TAXI RANK AND RETURN

2207EP2206Y410121267 - DOLWANE TO MELMOTH 12.4 FROM DOLWANE TAXI RANK, TURN LEFT TO JOIN P16/2. PICK UP AND SET DOWN PASSENGERS, GO AHEAD TILL Y-JUNCTION, WRITTEN QUDENI AND FROM DOLLWAME TAXI RAIM, TURN LET TO JOINT FIDZ, FICK OF AND SET DOWN PASSENGERS, GO AREAD THE TSJUNCTON, WHIT TEN UDDEN AND NOUTU, PICK UP AND SET DOWN PASSENGERS, GO AND PASSENGERS, TAKE THE RIGHT HAND TO JOIN P90, GO DOWN AND CROSS NSUZE BRIDGE, PICK UP AND SET DOWN PASSENGERS, GO AND PASS VULEKA, GO AHEAD AGAIN TILL STOP SIGN, TURN LEFT TO JOIN R68, GO ON AND CROSS MHLATHUZE BRIDGE, SET DOWN PASSENGERS, GO PASS KTAZA, STRAIGHT ON TILL STOP SIGN, TURN LIGHT TO JOIN R34, FROM ULUNDI, SET DOWN PASSENGERS, GO STRAIGHT TILL PASS GARAGE, TURN LEFT ON VICTORIA STREET, TURN LEFT AGAIN INTO MELMOTH TAXI RANK.

12.5 2207EP2206YH10121270 - 8.DOLWANE TO ULUNDI.

> FROM (NKANDLA) DOLWANE TAXI RANK, TURN LEFT TO JOIN P16/2, PICK UP AND SET DOWN PASSENGERS, GO ON TILL Y-JUNCTION WRITTEN QUDENI AND NQUTU, PICK UP AND SET DOWN PASSENGERS, TAKE THE RIGHT HAND TO JOIN P90, PICK UP AND SET DOWN PASSENGERS, GO DOWN TILL NSUZE BRIDGE, GO ON AND PASS VULEKA TILL STOP SIGN, SET DOWN PASSENGERS ONLY, TURN LEFT TO JOIN P50/3, DRIVE 1KM, TURN RIGHT TO JOIN R66, ON AND CROSS MHLATHUZE BRIDGE, SET DOWN PASS KATAZA, JUST AFTER KATAZA, TURN LEFT, GO STRAIGHT PASS MTHONJANENI LODGE TILL STOP SIGN, TURN LEFT TO JOIN R66, GO DOWN TURN RIGHT TILL UNDER RAILWAY BRIDGE, TURN RIGHT TO ULUNDI TAXI RANK AND NO RETURN TRIPS.

12.6

2207EP22071T10121260 - DOLWANE TO ESHOWE
FROM (NKANDLA) DOLWANE TAXI RANK, TURN RIGHT TO JOIN P16/3, SET DOWN, PICK UP PASSENGERS, JUST BEFORE JOHNSONS DRIFT BRIDGE,
TURN LEFT TO JOIN P15, PICK UP AND SET DOWN PASSENGERS, GO AHEAD TILL NSUZE BRIDGE, PICK AND SET DOWN PASSENGERS, CROSS IT UP
TO LINDELA, AT THE STOP SIGN, SET DOWN PASSENGERS ONLY, RIGHT ON P15, GO AHEAD TILL STOP SIGN P50/2, TURN RIGHT, GO STRAIGHT AND
PASS GEORGE HOTEL AT ESHOWE, TAKE LEFT TO ESHOWE TAXI RANK AND RETURN.

12.7

2207EP2207EP00121259 - DOLWANE TO NKANDLA
FROM (NKANDLA) DOLWANE TAXI RANK, TURN LEFT TO JOIN PICK UP AND SET DOWN PASSENGERS P16/2, GO AHEAD TILL Y-JUNCTION, WRITTEN
QUDENI AND NQUTU, TAKE THE RIGHT HAND, JOIN P90, PICK UP AND SET DOWN PASSENGERS, GO ON TILL NSUZE BRIDGE, NO PICK UP AND SET
DOWN, CROSS IT GO ON AND PASS VULEKA ON THE TARRED ROAD TILL STOP SIGN, TURN RIGHT TO JOIN P50/3, GO STRAIGHT TO TOWN PASS
POLICE STATION, TURN RIGHT TO NKANDLA TAXI RANK AND RETURN

12.8

FROM (NKANDLA) DOLWANE TAXI RANK, TURN LEFT TO JOIN P16/2, PICK UP SET DOWN GO ON THE Y-JUNCTION, WRITTEN QUDENI AND NQUTU, TAKE THE LEFT HAND TO JOIN P16/3, PICK UP AND SET DOWN PASSENGERS, DIVE ON TO PASS EKOMBE POLICE STATION AND HOSPITAL, PASS QUDENI TAXI RANK, PASS MACHUWNINI CLINIC, UP TO SLUTSHANA PICK UP AND SET DOWN PASSENGERS, ON THE STOP SIGN TURN LEFT TO JOIN R68, SET DOWN PASSENGERS AND GO STRAIGHT TO NQUTU, AT THE 4 WAY STOP, TURN RIGHT TO SET DOWN PASSENGERS, TURN LEFT TO NQUTU TAXI RANK AND RETURN THE SAME AS ABOVE.

2207EP2207KA10121258 - DOLWANE TO KRANSKOP 12.9



LGKZNG18-2021-SEP

REGION: ALL

1) Application Number: APP0131897

Applicant: BP MAJOLA ID NO. 6006195467080 Association: NOT AVAILABLE 3)

Gazette Number: LGKZNG18-2021-SEP 2) 4)

Applicant Address: P O BOX 199 HOWICK

Existing Licence Holder: NOT APPLICABLE ID NO. NOT APPLICABLE 5)

Existing Licence Holder Address: NOT APPLICABLE 6)

Type of application: NEW OPERATING LICENCE 7)

Operating Licence Number: 1320766 8)

9) Vehicle Type: MOTORCAR 11) Region: UMGUNGUNDLOVU 10) 1 X 4 (SEATED) + 0 (STANDING)

KZPRERC2841375 - FROM 35 HAVARD STREET, HOWICK TO PRE ARRANGED PICK UP POINTS WITHIN THE PROVINCE OF KWA ZULU NATAL AND FROM SUCH POINTS TO POINTS WITHIN THE REPUBLIC OF SOUTH AFRICA AND RETURN. 12.1



LGKZNG18-2021-SEP

REGION: ALL

Gazette Number: LGKZNG18-2021-SEP

1) Application Number: APP0131899

Applicant: BP MAJOLA ID NO. 6006195467080 Association: NOT AVAILABLE 3)

4)

Applicant Address: PO BOX 199 HOWICK

2)

Existing Licence Holder Address: NOT APPLICABLE 6)

Type of application: NEW OPERATING LICENCE 7)

Existing Licence Holder: NOT APPLICABLE ID NO. NOT APPLICABLE

9) Vehicle Type: MOTORCAR 11) Region: UMGUNGUNDLOVU

5)

Operating Licence Number: 1324864 8)

10) 1 X 6 (SEATED) + 0 (STANDING)

KZPRERC2841375 - FROM 35 HAVARD STREET, HOWICK TO PRE ARRANGED PICK UP POINTS WITHIN THE PROVINCE OF KWA ZULU NATAL AND FROM SUCH POINTS TO POINTS WITHIN THE REPUBLIC OF SOUTH AFRICA AND RETURN. 12.1

7)

9)



GAZETTE

LGKZNG18-2021-SEP

REGION: ALL

1) Application Number: APP0131900

Applicant: BP MAJOLA ID NO. 6006195467080 Association: NOT AVAILABLE 3)

Gazette Number: LGKZNG18-2021-SEP 2)

Applicant Address: PO BOX 199 HOWICK 4)

Existing Licence Holder Address: NOT APPLICABLE 6)

Existing Licence Holder: NOT APPLICABLE ID NO. NOT APPLICABLE 5)

Type of application: NEW OPERATING LICENCE

Operating Licence Number: 1320767 8)

10) 1 X 4 (SEATED) + 0 (STANDING)

Vehicle Type: MOTORCAR 11) Region: UMGUNGUNDLOVU

KZPRERC2841375 - FROM 35 HAVARD STREET, HOWICK TO PRE ARRANGED PICK UP POINTS WITHIN THE PROVINCE OF KWA ZULU NATAL AND FROM SUCH POINTS TO POINTS WITHIN THE REPUBLIC OF SOUTH AFRICA AND RETURN. 12.1

This gazette is also available free online at www.gpwonline.co.za



LGKZNG18-2021-SEP

REGION: ALL

Gazette Number: LGKZNG18-2021-SEP

1) Application Number: APP0131901

Applicant: BP MAJOLA ID NO. 6006195467080 Association: NOT AVAILABLE 3)

4)

Applicant Address: PO BOX 199 HOWICK

2)

Existing Licence Holder Address: NOT APPLICABLE 6)

Type of application: NEW OPERATING LICENCE 7)

Existing Licence Holder: NOT APPLICABLE ID NO. NOT APPLICABLE

9) Vehicle Type: MOTORCAR 11) Region: UMGUNGUNDLOVU

5)

Operating Licence Number: 1324865 8)

10) 1 X 6 (SEATED) + 0 (STANDING)

KZPRERC2841375 - FROM 35 HAVARD STREET, HOWICK TO PRE ARRANGED PICK UP POINTS WITHIN THE PROVINCE OF KWA ZULU NATAL AND FROM SUCH POINTS TO POINTS WITHIN THE REPUBLIC OF SOUTH AFRICA AND RETURN. 12.1

1)



GAZETTE

LGKZNG18-2021-SEP REGION: ALL

3)	Applicant: NI HLATSHWAYO ID NO. 5108300543085 Association: BERGVILLE TAXI ASSOCIATION

4) Applicant Address: P.O BOX 397 BERGVILLE 3350

2)

5) Existing Licence Holder: TC HLATSHWAYO ID NO. 5208235678087

Application Number: APP0131906

6) Existing Licence Holder Address: P.O BOX 397 BERGVILLE

7) Type of application: DECEASED TRANSFER

BEHGVILLE 3350

Operating Licence Number: LGKZN0303001250

Gazette Number: LGKZNG18-2021-SEP

9) Vehicle Type: MINIBUS

8) Operating Licence Number: LGKZ10) 1 X 15 (SEATED) + 0 (STANDING)

11) Region: UTHUKELA

12.1 | 2202F721001900047650 - OKHOMBE -

2202F721001900047650 - OKHOMBE - BERGVILLE FROM OKHOMBE TAXI RANK STRAIGHT WITH D1264, TURN RIGHT TO P288, TURN RIGHT TO P340, TURN RIGHT TO KINGSWAY, TURN RIGHT TO TATHAM ROAD, TURN LEFT TO WEST STREET, TURN LEFT TO BERGVILLE TAXI RANK AND RETURN TO THE SAME ROUTE.

12.2 2203BJ2202ER00047603 - MOYENI TO BERGVILLE FROM MOYENI TAXI RANK, STRAIGHT WITH P288, TURN RIGHT TO KINGSWAY, TURN RIGHT TO TATHAM ROAD, TURN LEFT TO BERGVILLE TAXI RANK AND RETURN ON THE SAME ROUTE.

12.3
21001911008Z10047652 - BERGVILLE TO JOHANNESBURG
FROM BERGVILLE TAXI RANK, STRAIGHT WITH HIGH STREET, TURN LEFT TO SHARRAT STREET, TURN RIGHT TO TATHAM ROAD, TURN TO
KINGSWAY, AND TURN RIGHT TO P340. TURN RIGHT TO F74, TURN RIGHT TO NS, TURN LEFT N3, STRAIGHT JOIN M2, LEFT TO HORROW ROAD, LEFT
TO UNDERSON STREET, RIGHT TO VON WILLEG, TURN LEFT TO JEPPE STREET, RIGHT INTO RISSIK STREET, TURN RIGHT TO DEVILLIERS STREET,
STRAIGHT TO PARK CITY TAXI RANK IN JOHANNESBURG AND DIRECT AND RETURN TO THE SAME ROUTE.



LGKZNG18-2021-SEP

REGION: ALL

Application Number: APP0131907

Applicant: NI HLATSHWAYO ID NO. 5108300543085 Association: BERGVILLE TAXI ASSOCIATION 3)

Existing Licence Holder: TC HLATSHWAYO ID NO. 5208235678087

Type of application: DECEASED TRANSFER

Vehicle Type: NOT AVAILABLE

11) Region: UTHUKELA

Gazette Number: LGKZNG18-2021-SEP 2)

Applicant Address: P.O BOX 397 BERGVILLE 4) 3350

2001

Existing Licence Holder Address: 208/212 JEPPE AND VONWEILIG STREET 6) VON WEILIG JOHANNESBURG GAUTENG

Operating Licence Number: LKNKZN0144766 8)

1 X 14 (SEATED) + 0 (STANDING) 10)

2202ER21005110047636 - BERGVILLE TO ESTCOURT/WEMBEZI
FROM BERGVILLE TAXI RANK STRAIGHT WITH HIGH STREET, TURN LEFT TO SHARRAT STREET, TURN LEFT INTO WEST STREET, TURN LEFT INTO P11
-1, TURN RIGHT INTO N3, TURN LEFT R103, TURN LEFT INTO SHEPSTONE AVENUE, TURN RIGHT INTO ALBERT STREET, TURN RIGHT INTO ESTCOURT
TAXI RANK AND RETURN INTO THE SAME ROUTE.



LGKZNG18-2021-SEP

REGION: ALL

- 1) Application Number: APP0131910
- 3) Applicant: NI HLATSHWAYO
 ID NO. 5108300543085
 Association: BERGVILLE TAXI ASSOCIATION
- 5) Existing Licence Holder: TC HLATSHWAYO ID NO. 5208235678087
- 7) Type of application: DECEASED TRANSFER
- 9) Vehicle Type: MINIBUS
- 11) Region: UTHUKELA

- 2) Gazette Number: LGKZNG18-2021-SEP
- 4) Applicant Address: P.O BOX 397 BERGVILLE 3350
- 6) Existing Licence Holder Address: P.O BOX 397 BERGVILLE 3350
- 8) Operating Licence Number: LGKZN0303000426
- 10) 1 X 15 (SEATED) + 0 (STANDING)

12.1 2203BI21001900047607 - DUKUZA TO BERGVILLE

FROM DUKUZA TAXI RANK, TURN LEFT TO D1377, TURN RIGHT TO P288, TURN LEFT TO D1375, TURN RIGHT TO P304, TURN LEFT TO KINGSWAY, AND TURN RIGHT TO TATHAM ROAD, LEFT TO WEST STREET, LEFT TO BERGVILLE TAXI RANK AND RETURN.



LGKZNG18-2021-SEP

REGION: ALL

Gazette Number: LGKZNG18-2021-SEP

Application Number: APP0131925 1)

Applicant: MR MAZIBUKO ID NO. 7509285313089 3)

Association: KLIPRIVER TAXI ASSOCIATION

P O BOX 4699 EZAKHENI LADYSMITH KWA-ZULU NATAL

2)

4)

3381

Applicant Address:

Existing Licence Holder: NOT APPLICABLE ID NO. NOT APPLICABLE Existing Licence Holder Address: NOT APPLICABLE 6)

Type of application: NEW OPERATING LICENCE 8) Operating Licence Number: LGKZN0303000207

7) Vehicle Type: MINIBUS 1 X 14 (SEATED) + 0 (STANDING) 9) 10)

11) Region: UTHUKELA

5)

2202DH2202DH00051140 - FROM KLIPRIVER TAXI RANK TO POINTS WITHIN THE PROVINCE OF KWAZULU-NATAL ONLY. NO PICKING UP OR SETTING DOWN OF PASSENGERS EN ROUTE. 12.1

12.2 2202DH2100BF00051106 - EZAKHENI TO LADYSMITH/EMNAMBITHI

IMBOUND.
FROM APPROVED TAXI RANK AT SECTION E SUPERMARKET, CHIEF LUTHULI STREET TURN RIGHT INTO MOSES MABIDA STREET, TURN LEFT INTO P333 ROAD, TURN RIGHT INTO PIETERS ROAD, TURN LEFT TO HELPMEKAAR ROAD, DANSKRAAL LOAD AND OFFLOAD, PROCEED TO HELPMEKAAR ROAD, TURN LEFT INTO NEWCASTLE ROAD AND TURN LEFT INTO THOMPSON ROAD, ILLING ROAD LOAD AND OFFLOAD, TURN RIGHT INTO ALFRED STREET, TURN LEFT INTO CRAWSHAW ROAD INTO LYELL STREET TURN LEFT INTO LYELL STREET, ALTERNATIVELY, PROCEED ALONG ALFRED STREET TURN LEFT INTO MURCHISON STREET OFF LOAD ALONG MURCHISON AND TURN LEFT INTO KING STEED AND LEFT INTO LYELL STREET AND TURN RIGHT INTO LYELL STREET TAXI RANK.

OUTBOUND. FROM ILLING ROAD TAXI RANK, TURN RIGHT INTO ALFRED STREET, TURN RIGHT INTO NEWCASTLE ROAD N11, TURN LEFT INTO DRIEFONTEIN ROAD, TURN LEFT INTO D287 ROAD ALONG D287 OFFLOAD AND LOAD, TURN LEFT OR RIGHT INTO ESIDAKENI BURFORD TAXI RANK.

NB: LOAD AND OFFLOAD AT APPROVED AREAS ONLY.

12.3 2202DH2100BF00051107 - EZAKHENI E SECTION TO PIETERS INDUSTRIAL AREA.

INBOUND

FROM SECTION E SUPERMARKET, CHIEF LUTHULI STREET TURN LEFT INTO MOSES MABIDA STREET ALONG MOSES MABIDA STREET, ALONG MOSES MADIBA, TURN RIGHT INTO RHOLIHLANHLA ROAD, ALONG RHOLIHLANHLA INTO PIETERS INDUSTRIAL AREA.

FROM SECTION E SUPERMARKET, CHIEF ALBERT LUTHULI STREET, TURN RIGHT INTO MOSES MADIBA STREET, ALONG MOSES MADIBA STREET, TURN LEFT INTO P333 ROAD, ALONG P333 ROAD, INTO PIETERS INDUSTRIAL AREA.

LGKZNG18-2021-SEP

REGION: ALL

Application Number: APP0131930 1)

Applicant: M SATHANLAL 3) ID NO 6612055115089 Association: NOT AVAILABLE

Gazette Number: LGKZNG18-2021-SEP 2)

Applicant Address: 4) P O BOX 1220 TONGAAT

4400

Existing Licence Holder: NOT APPLICABLE 5) **ID NO. NOT APPLICABLE**

Existing Licence Holder Address: 6) NOT APPLICABLE

Type of application: NEW OPERATING LICENCE

Operating Licence Number: LGKZN0401000191 8)

Vehicle Type: BUS 9)

10) 1 X 36+ (SEATED) + 0 (STANDING)

Region: DURBAN CENTRAL 11)

12.1 KZPRERC2758712 - VARIOUS BUS ROUTES - OKWAZINI, DISTRICT OF NDWEDWE TO VERULAM BUS RANK AND RETURN

ASSENGERS AND THEIR PERSONAL EFFECTS FROM OKWAZINI, DISTRCIT OF NDWEDWE TO VERULAM BUS RANK AND RETURN.

FORWARD JOURNEY: FROM OKWAZINI, DISTRICT OF NDWEDWE. MADLOKOVU SCHOOL, NDWEDWE MISSION SCHOOL, ZIPATHE STORE, ALONG ROAD ZD1314. TURN RIGHT THOM ORWARIN, DISTRICT OF NOWEDWE, MADLONGY SCHOOL, NOWEDWE MISSION SCHOOL, ZIFATHE STORE, ALCHAR ADAD ZDT314, TOWN INTO ROAD ZM306, PASS BOFFA'S STORE, MSUNDUZE MISSION SCHOOL, EZUNDLOVINI SCHOOL, ONTO ROAD 100, MKHALELA STORE, MAHILALL STORE, COTTONLAND SCHOOL, CANELANDS, TURN RIGHT ONTO (R79) PROVINCIAL SERVICE ROAD (OLD MAIN ROAD) ACROSS UMDLOTI RIVER BRIDGE TO RUSSOM STREET, THEN LEFT TO TODD STREET, PROCEED TO VERULAM RAILWAY STATION, BACK TO TODD STREET, TURN RIGHT TO IRELAND STREET, THEN INTO VERULAM BUS RANK SITUATED ON THE CORNER OF MOSS STREET AND IRELAND STREET. RETURN JOURNEY:

HELIURN JOURNEY:
FROM VERDILAM BUS RANK ONTO IRELAND STREET, TURN LEFT INTO TODD STREET, THEN VERULAM RAILWAY STATION, THEN ONTO TODD STREET,
TURN RIGHT ONTO IRELAND STREET, TURN LEFT ONTO MOSS STREET, THEN TURN RIGHT INTO PROVINCIAL SERVICE ROAD (R79) OLD MAIN ROAD,
CROSS UMBLOTI RIVER BRIDGE, TURN LEFT ONTO ROAD 100, PASS CANELANDS, COTTONLANDS SCHOOL, MAHILALL STORE, THEN MKHABELA
STORE, THEN ONTO ROAD ZM 306, PASS EZINDLOVINI SCHOOL, MURDUZE MISSION SCHOOL, BOFFA'S STORE, TURN LEFT ONTO ROAD ZD 1314,
PASS ZIPATHE STORE, NDWEDWE MISSION SCHOOL, MADLOKOVA SCHOOL TO OKWAZINI.

FORWARD JOURNEY:
FROM MADDINSULA STORE, PASS ZIPATHE STORE ALONG ROAD ZD 1314, TURN RIGHT ONTO ROAD ZM 306, BOFFA'S STORE, MSUNDUZE MISSION
SCHOOL, EZINDLOVINI SCHOOL, ONTO ROAD 100, PASS MAKHABELA STORE, MAHILALL STORE, COTTONLANDS SCHOOL, CANELANDS TURN RIGHT
ONTO PROVINCIAL SERVICE ROAD (OLD MAIN ROAD) (R79), ACROSS UMDLOTI RIVER BRIDGE PROCEED TO RUSSOM STREET, TURN LEFT TO TODD
STREET, THEN INTO VERULAM RAILWAY STATION, THEN ONTO TODD STREET, TURN RIGHT ONTO IRELAND STREET PROCEED INTO VERULAM BUS
RANK SITUATED AT THE CORNER OF MOSS AND IRELAND STREET. RETURN JOURNEY

HETURN JOURNEY:
FROM VERULAM BUS RANK INTO IRELAND STREET, TURN LEFT ONTO TODD STREET INTO VERULAM RAILWAY STATION, BACK ONTO TODD STREET,
TURN RIGHT ONTO IRELAND STREET, TURN LEFT ONTO MOSS STREET, TURN RIGHT ONTO PROVIBCIAL SERVICE ROAD (R79) (OLD MAIN ROAD)
ACROSS UNDLOTH RIVER BRIDGE, TURN LEFT ONTO ROAD 100, PASS CANELANDS, COTTONLANDS SCHOOL, MAHILALL STORE, MKHABELA STORE
ONTO ROAD ZM 306, PASS EZINDLOVINI SCHOOL, MSUNDUZE MISSION SCHOOL, BOFFA'S STORE THEN TURN LEFT ONTO ROAD ZD 1314, PASS ONTO NOAD 2M 300, FASS EZINDLOVINI SCHOOL, MISDINDUZE MISSION SCHOOL, BOFFA'S STORE THEN TOWN LEFT ONTO NOAD 2D 1314, F ZIPATHE STORE PROCEED TO MADUNSULA STORE. ROUTE 3 PASSENGERS AND THEIR PERSONAL EFFECTS FROM NDWEDWE MAGISTRATES COURT DISTRICT OF NDWEDWE TO VERULAM BUS RANK.

FORWARD JOURNEY:
FORM NDWEDWE MAGISTRATES COURT ALONG UNNAMED ROAD, TURN RIGHT ONTO NDWEDWE MAIN ROAD ZM 306, RIGHT ONTO GUNJINI ROAD ZM 308, PASSING MAKHANYA'S HOUSE, NCGOBO'S HOUSE, ACROSS UMDLOTI RIVER, GUNJINI SHOPPING CENTRE, TURN LEFT ONTO ROAD 98 AT OSIDISWENI HOSPITAL, PROCEED ALONG ROAD 98 ONTO TODD STREET, THEN VERULAM RAILWAY STATION BACK ONTO TODD STREET TURN RIGHT ONTO IRELAND STREET INTO VERULAM BUS RANK.

SUBJECT TO THE RESTRICTION THAT ON THE FORWARD JOURNEY FROM NDWEDWE COURT NO PASSENGERS BE PICKED UP AFTER REACHING NGABAZINI BUS STOP ON ZM308 BEING 1.3 KILOMETERS FROM THE JUNCTION OF ZM306 AND ROAD 98

INGABAZINI BUS STOP ON ZM308 BEING 1.3 KILOMETERS FROM THE JUNCTION OF ZM306 AND ROAD 98.

RETURN JOURNEY:
FROM VERULAM BUS RANK ONTO IRELAND STREET TURN LEFT TO TODD STREET THEN VERULAN RAILWAY STATION BACK ONTO TODD STREET,
ALONG ROAD 98 THEN OSINDISWENI HOSPITAL TURN RIGHT ONTO GUNJINI ROAD ZM308, PASS GUNJINI SHOPPING CENTRE ACROSS UMDLOTI
RIVER TURN LEFT ONTO NDWEDWE MAIN ROAD AZ 306 TURN LEFT ONTO UNNAMED ROAD LEADIN TO THE NDWEDWE MAIN ROAD AZ 306 TURN LEFT ONTO UNNAMED ROAD LEADIN TO THE NDWEDWE MAIN ROAD AZ 306 TURN LEFT ONTO UNNAMED ROAD LEADIN TO THE NDWEDWE MAIN ROAD AZ 306 TURN LEFT ONTO UNNAMED ROAD RANK NO PASSENGERS BE SET DOWN UNTIL NGABAZINI
BUS STOP IS REACHED ON ZM308 BEING 1.3 KILOMETERS FROM THE JUNCTION OF ZM 308 AND ROAD 98. ROUTE 4:

PASSENGERS AND THEIR PERSONAL EFFECTS FROM OKWAZINI DISTRICT OF NDWEDWE TO VERULAM BUS RANK AND RETURN.

PASSENGERS AND THEIR PERSONAL EFFECTS FHOM OKWAZINI DISTRICT OF NUWEDWE TO VEHULAM BUS HANK AND RETURN.
FORWARD JOURNEY:
FROM OKWAZINI DISTRICT OF NDWEDWE, MADLOKOVU SCHOOL, NDWEDWE MISSION SCHOOL, ZIPATHE STORE ALONG ROAD ZD 1314, TURN RIGHT
INTO ROAD ZM 306, PASS BOFA'S STORE, MSUNDUZE MISSION SCHOOL, EXIDALOVINI SCHOOL ONTO ROAD 100, THEN MKHABELA STORE, MAHILALL
STORE, COTTONLANDS SCHOOL, CANELANDS, THEN TURN RIGHT INTO PROVINCIAL SERVICE ROAD (R79) OLD MAIN ROAD ACROSS UMDLOTI RIVER
BRIDGE TO RUSSOM STREET, THEN TURN LEFT ONTO TODD STREET THEN TO VERULAM RAILWAY STATION AND RETURN ONTO TODD STREET TURN

BRIDGE TO RUSSOM STREET, THEN TURN LEFT ONTO TODD STREET THEN TO VERULAM RAILWAY STATION AND RETURN ONTO TODD STREET TURN RIGHT ONTO IRELAND STREET THEN INTO VERULAM BUS RANK WHICH IS SITUATED AT THE CORNER OF MOSS AND IRELAND STREETS. RETRUN JOURNEY:
FROM VERULAM BUS RANK ONTO IRELAND STREET TURN LEFT ONTO TODD STREET THEN TO VERULAM RAILWAY STATION THEN ONTO TODD STREET THEN TURN RIGHT ONTO IRELAND STREET THEN TURN LEFT INTO MOSS STREET AND THEN TURN RIGHT INTO PROVINCIAL SERVICE ROAD (R79) (OLD MAIN ROAD) ACROSS UMDLOTI RIVER BRIDGE TURN LEFT ONTO ROAD 100 PASS CANELANDS, COTTONLANDS SCHOOL, MAHILALL STORE THEN MKHABELA, PASS EZINDLOVINI SCHOOL, MSUNDUZE MISSION SCHOOL, BOFA'S STORE THEN LEFT TO ROAD ZD 1314 PASS ZIPATHE STORE, NDWEDWE MISSION SCHOOL, MADLOKOVU SCHOOL TO OKWAZINI DISTRICT TO NDWEDWE. ROUTE 5:

PASSENGERS AND THEIR PERSONAL EFFECTS FROM NDWEDWE COURT DISTRICT OF NDWEDWE TO VERULAM BUS RANK AND RETURN.

PASSENGERS AND THEIR PERSONAL EFFECTS FROM NDWEDWE COURT DISTRICT OF NDWEDWE TO VERULAM BUS RANK AND RETURN. INWARD JOURNEY:
FROM NDWEDWE COURT, DISTRICT OF NDWEDWE ALONG UNNAMED ROAD, TURN RIGHT ONTO ROAD ZM 306, THEN TURN RIGHT ONTO ROAD ZM 308, THEN TURN LEFT AT JIKENI ONTO UNNAMED ROAD THEN TURN RIGHT AT NTAPUKA SCHOOL ALONG UNNAMED ROAD, THEN PASS SUGAR CANE LOADING ZONE NEAR MTSHEWASPRUIT, THEN RETURN ALONG SAME UNNAMED ROAD, THEN AT NTAPUKA SCHOOL TURN RIGHT ALONG UNNAMED ROAD PASS SUKUMANI GARAGE, THEN TURN RIGHT AT MSUNDUZE OTO ROAD ZM 306, PASS EZINDLOVINI SCHOOL, THEN ONTO ROAD 100, MKHUBELA, MAHILALL STORE, COTTONLANDS SCHOOL, CANELANDS THEN TURN RIGHT ONTO (879) PROVINCIAL SERVICE ROAD (OLD MAIN ROAD) ACROSS UMDLOTI RIVER BRIDGE, PROCEED TO RUSSOM STREET THEN TURN RIGHT ONTO ORD STREET THEN INTO VERULAM RAILWAY STATION THN BACK TO TODD STREET THEN TURN RIGHT INTO VERULAM RAILWAY STATION THN BACK TO TODD STREET THEN TURN RIGHT INTO IRELAND STREET OF VERULAM BUS RANK WHICH IS SITUATED AT THE CORNER OF MOSS AND IRELAND STREETS.

FROM VERULAM BUS RANK INTO IRELAND STREET TURN LEFT INTO TODD STREET INTO VERULAM RAILWAY STATION THEN BACK INTO TODD



LGKZNG18-2021-SEP

REGION: ALL

STREET TURN RIGHT INTO IRELAND STREET TURN LEFT INTO MOSS STREET TURN RIGHT INTO PROVINCIAL SERVICE ROAD (R79) (OLD MAIN ROAD) ACROSS UMDLOTI RIVER BRIDGE TURN LEFT ONTO ROAD 100 PASS CANELANDS, COTTONLANDS SCHOOL, MAHILALL STORE, MKHABELA ONTO ROA ZM 306 PASS EZINDLOVINI SCHOOL TURN LEFT AT MSUNDUZE ALONG UNNAMED ROAD PASS SUKUMANI GARAGE, TURN LEFT AT NTAPUKA SCHOOL ONTO UNNAMED ROAD, SUGAR CANE LOADING ZONE (NEAR MTSHEQASPRUIT) THEN RETURN ALONG SAME UNNAMED ROAD TURN LEFT AT NTAPUKA SCHOOL ONTO UNNAMED ROAD. TURN LEFT AT NTAPUKA SCHOOL ONTO UNNAMED ROAD TURN RIGHT AT JIKENI ONTO ROAD ZM308 TURN LEFT ONTO ROAD ZM306 TURN LEFT ONTO UNNAMED ROAD. BOAD TO NOWEDWE COURT

FROM RAJKUMAR'S HOUSE (COTTONLANDS) TO VERULAM BUS RANK AND RETURN ALONG THE SAME ROUTE.
FROM RAJKUMAR'S HOUSE PROCEED ALONG UNNAMED ROAD TO ITS INTERSECTION WITH THE UNNAMED ROAD LEADING TO GOLDEN STEPS
TRAINING CENTRE, PROCEED ALONG THE SECOND MENTIONED UNNAMED ROAD TO THE GOLDEN STEPS TRAINING CENTRE AND RETURN ALONG
THE SAME ROAD TO ITS INTERSECTION WITH THE MAIN NOWEDWE ROAD ROAD TOO TURN RIGHT INTO MAIN NOWEDWE ROAD AND PROCEED
ALONG THIS ROAD, TURN RIGHT INTO PROVINCIAL SERVICE ROAD MR 79, LEFT INTO MOSS STREET AND RIGHT INTO IRELAND STREET TO TERMINUS AT VERULAM BUS RANK IN RELAND STREET. RETURN ALONG THE SAME ROUTE IN REVERSE BOUTE 7

ROUTE 7:
FROM VERULAM BUS RANK TO HAZELMERE DAM (TERMINAL POINT AT ENTRANCE TO RESORT AND RETURN VIA SAME ROUTE)
FROM VERULAM BUS RANK PROCEED ALONG IRELAND STREET, TURN LEFT INTO MOSS STREET, RIGHT INTO PROVINCIAL SERVICE ROAD (MR79),
LEFT INTO GLASGOW ROAD (P239) RIGHT INTO STATION ROAD TO CANELANDS RAILWAY STATION, RETURN ALONG STATION ROAD TO NEW
GLASGOW ROAD (P239) TURN RIGHT INTO AND PROCEED ALONG NEW GLASGOW ROAD VIA FACTORIES IN CANELANDS INDUSTRIAL AREA (ALONG
NEW GLASGOW ROAD) TO TERMINAL POINT AT ENTRANCE TO THE HAZELMERE DAM RESORT, RETURN ALONG THE SAME ROUTE IN REVERSE.
ROUTE 8:

FROM VERULAM BUS RANK TO MOUNT MORELAND AND RETURN ALONG THE SAME ROUTE.
FROM VERULAM BUS RANK PROCEED ALONG IRELAND STREET TURN LEFT INTO MOSS STREET RIGHT INTO PROVINCIAL SERVICE ROAD MR79,
RIGHT INTO LINK ROAD ACROSS MR2/1 INTO ROAD P99 VIA CONISTON & WINDEMERE ESTATE TO TERMINUS AT MOUNT MORELAND ESTATE & RETURN ALONG THE SAME ROUTE IN REVERSE ROUTE 9:

NDWEDWE STATION TO VERULAM BUS RANK

NOWEDWE STATION TO VERULAM BUS RANK FORWARD JOURNEY:
FROM NDWEDWE POLICE STATION PROCEED ON NDWEDWE MAIN ROAD P100 FOR 0.6KM AND THEN TURN RIGHT ONTO THE OGUNGINI ROAD (ZM308). TRAVEL ALONG THIS ROAD FOR 2.1KM AND AT OR NEAR MPUNGEN TRADING STORE TURN LEFT ONTO AN UNNAMED ROAD. CONTINUE ALONG THIS ROAD FOR 4.1KM UNTIL A 4-WAY JUNCTION IS REACHED. AT THE JUNCTION TURN LEFT INTO ROAD D1600 AND TRAVEL FOR 2.4KM UNTIL NDWEDWE ROAD (P100) IS REACHED. TURN RIGHT ONTO NDWEDWE MAIN ROAD (P100) AND CONTINUE ALONG THIS ROAD PASSING THE UMSUNDUZE TRADING STORE. TRAVEL ALONG ROAD P100 PASSING THE COST ROAD. TRAVEL ALONG THIS ROAD PASSING THE UMSUNDUZE TRADING STORE. THAVEL ALONG ROAD P100 PASSING THE COST ROAD. TRAVEL ALONG THIS ROAD PASSING THE UMDLOTH RIVER VIA THE OLD STEEL BRIDGE FOR 1.0KM AND TURN LEFT INTO MOSS STREET. TRAVEL ALONG THIS ROAD AND THEN TURN RIGHT INTO IRELAND STREET, AND THEN TURN RIGHT INTO IRELAND STREET BUS TERMINUS.

RETURN. JOI INNEY! RETURN JOURNEY:

THIS RETURN JOURNEY FROM NDWEDWE POLICE STATION WILL BE FROM VERULAM BUS RANK ALONG TE ONLY UNNAMED AUTHORISED EXIT AND FOLLOW THE SAME ROUTE AS THE FORWARD JOURNEY EITHER TURNING LEFT OR RIGHT IN ORDER TO REMAIN ON THE SAME ROUTE AS THE FORWARD JOURNEY.

ROUTE 10:

SCHOLARS OR STUDENTS FROM EDUCATIONAL INSTITUTIONS OR BOY SCOUTS, VOORTREKKERS OR MEMBERS OF A SIMILAR ORGANISATION SCHOLARS OR STUDENTS FROM EDUCATIONAL INSTITUTIONS OR BUY SCOUTS, WOOM HERNERS OF MEMBERS OF A SIMILAR ORGANISA TRAVELLING TOGETHER OR ATTENDING A CAMP, PICNIC OR OTHER GATHERING OR A PARTY VISITING ANY PLACE FOR THE PURPOSE OF 1. ATTENDING ANY RELIGIOUS GATHERING, FUNERAL OR WEDDING; 2. TAKING PART IN A PICNIC CONCERT OR OTHER FORM OF AMUSEMENT;

3. JOINTLY TAKING PART IN OR ATTENDING ANY COMPETITION OR GAME.

WITHIN A RADIUS OF 10KM FROM OAKFORD PRIORY TO POINTS WITHIN A RADIUS OF 160 (ONE HUNDRED AND SIXTY) KILOMETERS FROM OAKFORD PRIORY, PROVIDED THAT THE SAME PASSENGERS CONVEYED ON THE FORWARD JOURNEY RETURN TO THE POINT OF COMMENCEMENT AND PROVIDED THAT NO PASSENGERS BE PICKED UP OR SET DOWN ON ROUTE. ROUTE 11:

HOUTE 11:
PERSONS WHO HAVE ORGANISED THEMSELVES INTO A GROUP AND THEIR PERSONAL EFFECTS;
FROM VERULAM OR NDWEDWE TO POINTS WITHIN AN AREA WITH A RADIUS OF 160 (ONE HUNDRED AND SIXTY) KILOMETERS FROM VERULAM POST
OFFICE AND RETURN.
SUBJECT TO THE EXPLICIT CONDITION THAT THE CONVEYANCE OF SUCH A GROUP OF PERSONS MAY ONLY BE UNDERTAKEN IF THE SAME GROUP
OF PERSONS UNDERTAKE THE FORWARD JOURNEY AND THE RETURN JOURNEY AS A PARTY FOR THE EXCLUSIVE MUTUAL PURPOSE TO ATTEND ONE OR MORE OF THE FOLLOWING OCCASIONS: (I) A WEDDING;

(II) A FUNERAL

(III) A RELIGIOUS GATHERING:

(IV) A SPORTS MEETING FITHER AS COMPETITORS OR AS SUPPORTERS

V) A PICNIC OR ANY OTHER SIMILAR FORM OF ORGANISED AMUSEMENTS OR RECREATION.

LGKZNG18-2021-SEP **REGION: ALL**

Application Number: APP0131960 1)

Applicant: JW MALINGA ID NO. 5405045402084 3)

Association: ESTCOURT DISTRICT TAXI ASSOCIATION

Existing Licence Holder: NOT APPLICABLE 5) **ID NO.** NOT APPLICABLE

Type of application: NEW OPERATING LICENCE 7)

9) Vehicle Type: MINIBUS

11) Region: UTHUKELA

Gazette Number: LGKZNG18-2021-SEP 2)

Applicant Address: 4) P O BOX 848 ESTCOURT KWAZULU-NATAL 3310

Existing Licence Holder Address: NOT APPLICABLE 6)

Operating Licence Number: LGKZN0303000584 8)

10) 1 X 15 (SEATED) + 0 (STANDING)

12.1 2202EN2202EN00050177 - CHARTER: FROM ESTCOURT TAXI RANK TO POINT WITHIN THE PROVINCE KZN ONLY. NO PICKING OR SETTING DOWN OF

FROM APPROVED TAXI RANK IN MYUNDLWENI KWANDABA, MHLUNGWINI SCHOOL, A 1416, LOADING AND OFFLOADING INTO EMTSHEZI HIGH SCHOOL, INTO P29, NTABAMHLOPHE ROAD, OFFLOADING ONLY PASS SHAYAMOYA, NEWLANDS, LOCKSLOY, WEMBEZI INTO A MARTIN ROAD, HELLET ROAD, RICHMOND ROAD, CONNOR STREET AND TURN LEFT INTO ALEXANDRA STREET INTO THE TAXI RANK, OFFLOADING AND LOADING AND RETURN ALONG THE FORWARD ROUTE IN REVERSE. 2202EN2202EN00050208 - ESTCOURT TO ESTCOURT

ALTERNATIVE FROM P29 INTO HARRY MILLER ROAD, SUBWAY ROAD, ALBERT STREET ALONG ALEXANDRA STREET, INTO THE TAXI RANK, OFFLOADING, LOADING

12.3 2202EK2202EN00050211 - WEMBEZI TO ESCOURT

FROM APPROVED TAXI RANK IN WEMBEZI TO APPROVED TAXI RANK IN ESCOURT AND WEMBEZI RANK, INTO LONGHOMES, MAHHASHINI, KHWEZI, V. Q. DEPO, FIVE ROOM, NKWEZELA, TURN LEFT TO LOCKSLOY, NEWLANDS, LOADING AND OFFLOADING AND TURN INTO C SECTION LOADING AND OFFLOADING TURN RIGHT INTO P29 NTABAMHLOPHE ROAD INTO MARTIN ROAD, HELLET ROAD, CONNOR STREET AND TURN LEFT INTO ALEXANDRA STREET INTO TAXI RANK, OFFLOADING AND LOADING AND RETURN ALONG THE FORWARD ROUTE IN REVERSE.

ALTERNATIVE ROUTE

FROM P29 NTABAMHLOPHE ROAD, INTO HARRY MILLER ROAD, SUBWAY ROAD, ALBERT STREET, PHILLIP STREET, AND TURN RIGHT INTO ALEXANDRA STREET INTO TAXI RANK. OFFLOADING, LOADING AND RETURN THE FORWARD ROUTE IN REVERSE.

SETTING DOWN AND PICKING UP PASSENGERS:

- 1. BACON FACTORY ROAD R103 INTO CONNOR STREET INTO ALEXANDRA STREET INTO TAXI RANK.
- 2. NARROWTEX INTO LOSKOP ROAD.
 3. MASONITE INTO BROOMCLIFFE ROAD.
 4. MASONITE INTO BANK ROAD.
- MOSAIC INTO BANK ROAD.



LGKZNG18-2021-SEP **REGION: ALL**

Application Number: APP0131965 1)

Applicant: BM TSHOBENI 3) ID NO. 7810107150083

Association: MANDINI-SUNDUMBILI AND TUGELA TAXI O.A

Existing Licence Holder: L TSHOBENI 5) ID NO. 4807040573085

Type of application: DECEASED TRANSFER 7)

Vehicle Type: MINIBUS 9)

11) Region: ILEMBE

Gazette Number: LGKZNG18-2021-SEP 2)

Applicant Address: 4) A1098 DARK CITY SUNDUMBILI 4491

Existing Licence Holder Address: P O BOX 3914 6) SUNDUMBILI 4491

Operating Licence Number: LGKZN0903000131 8)

1 X 15 (SEATED) + 0 (STANDING) 10)

12.1 2206WA2206W900047517 - MANDINI TAXI RANK TO NONGOMA

> FROM MANDINI TAXI RANK USE THE OUTWARDS ROUTES AS STATED IN ROUTE 2 ABOVE THEN ALONG R66 BECOMING KING DINIZULU HIGHWAY IN ULUNDI WHICH CHANGES BACK TO R66 AFTER PASSING ULUNDI, THEN IN NONGOMA STILL ALONG THE SAME ROUTE TURN LEFT INTO NONGOMA TAXI RANK.

FROM NONGOMA TAXI RANK TURN RIGHT INTO R66 THEN PROCEED STRAIGHT TO THE STARTING POINT USING THE SAME FORWARD ROUTE.

12.2 2206WA2202H110047518 - MANDINI TO EMPANGENI

FROM MANDINI TAXI RANK EITHER DRIVE ALONG ROAD NO.P459 THEN JOIN ROAD NO.258 TOWARDS R102 NORTHWARDS OR DRIVE ALONG ROAD NO.P459 BECOMING WHITE STREET AT ISITHEBE AND PROCEED ALONG AS DETAILED ABOVE IN ROUTE 2 TOWARDS R102,AT EMPANGENI R102 BECOMES GRANTHAM HIGHWAY THEN TURN RIGHT TOWARDS FOURTH AVENUE CIRCLE THEN LEFT AND DRIVE ALONG TANNER ROAD THEN RIGHT INTO A DRIVE-WAY WHICH LEADS TO EMPANGENI TAXI RANK A AND FINALLY LEFT INTO A LONG DISTANCE TAXI RANK.

REVERSE ROUTE.

FROM EMPANGENI TAXI RANK JOIN TANNER ROAD THEN TURN LEFT AND DRIVE INTO FOURTH AVENUE CIRCLE AND PROCEED ALONG R102, USE THE SAME FORWARD ROUTE TO DRIVE BACK TO THE STARTING POINT.

12.3 2206WA1205GJ10047523 - MANDINI TO STANGER

FROM MANDINI TAXI RANK MAKE USE OF OUTWARD ROUTES AS DETAILED IN ROUTE 1 ABOVE THEN AT AN INTERSECTION OF R102 AND BLYTHEDALE BEACH IN STANGER TURN RIGHT INTO LINK STREET AND RIGHT AGAIN JOINING BALCOMB STREET THEN LEFT INTO STANGER TAXI RANK. RETURN USING THE SAME ROUTE

12.4

2206WA2206LS10047529 - MANDINI TAXI RANK TO DURBAN TAXI RANK
FROM MANDINI TAXI RANK PROCEED ALONG AN OUTWARD ROAD FROM THE RANK THEN TURN RIGHT INTO ROAD NO.P459, DRIVE ALONG THEN
TURN LEFT INTO ROAD NO.258 THEN PROCEED ONTO AN ON RAMP TO R102, TURN LEFT SOUTHWARDS ALONG R102.AT STANGER TURN LEFT INTO
BLYTHEDALE BEACH DRIVE ALONG R74 AND THEN JOIN INTO N2 FREEWAY. PROCEED ALONG N2 FREEWAY AND TURN LEFT AT UMHLANGA INTO M41
LEFT INTO M4, THEN PROCEED TOWARDS THE CITY CENTRE ALONG M4 AND TURN RIGHT INTO M17W ARGYLE ROAD THEN LEFT INTO R102 UMGENI
ROAD. PROCEED ALONG AND TURN RIGHT INTO LEOPOLD STREET THEN LEFT MARKET ROAD AND THEN JOIN WILLIAMS ROAD. TURN RIGHT INTO
SMITH STREET THEN RIGHT INTO WARWICK AVENUE. RIGHT INTO ALICE STREET AND THEN LEFT INTO ALBERT STREET AND PARK ON THE RIGHT
INTO THE TEACHER'S CENTRE TAY BANK INTO THE TEACHER'S CENTRE TAXI RANK.

ALTERNATIVE ROUTE
FROM MANDINI TAXI RANK PROCEED AS STATED ABOVE IN ROUTE 1.ALONG ROAD NO.258 TURN RIGHT INTO N2 FREEWAY DRIVE ALONG AND AT E.B.
CLOETE JUNCTION TURN LEFT INTO N3 TOWARDS EAST THEN JOIN OLD DUTCH ROAD BECOMING ALICE STREET THEN RIGHT INTO MARKET ROAD
PROCEED ALONG AND DROP OFF PASSENGERS AT BEREA STATION THEN PROCEED ALONG WILLIAMS ROAD AND TURN RIGHT INTO SMIT STREET AND PROCEED AS STATED ABOVE TO THE FINAL DESTINATION.

RETURN ROUTE

HELUMIN HOUTE.
FROM TEACHER'S CENTRE TAXI RANK EITHER RIGHT INTO UMGENI ROAD TURN RIGHT INTO LEOPOLD STREET AND JOIN CANONGATE ROAD THEN
PROCEED STRAIGHT INTO N3 FREEWAY AND DRIVE BACKWARDS USING THE SAME FORWARD ROUTE AS STATED ABOVE OR DRIVE ALONG UMGENI
ROAD THEN PROCEED AS STATED IN THE FORWARD ROUTE ABOVE.

12.5

2206WA2100DX10047487 - MANDINI TAXI RANK TO MELMOTH TAXI RANK FROM MANDINI TAXI RANK USE THE OUTWARD ROUTES AS STATED IN ROUTE 2 ABOVE THEN ALONG R66/ R34 MELMOTH BECOMING PIET RETIEF STREET TURN RIGHT INTO VICTORIA STREET AND THEN TURN LEFT INTO MELMOTH TAXI RANK

IELMOTH TAXI RANK TURN RIGHT INTO VICTORIA STREET AND LEFT INTO PIET RETIEF STREET BECOMING R66 PROCEED ALONG BACKWARDS TO THE STARTING POINT USING THE SAME FORWARD ROUTE

12.6

2206WA22076I10047489 - MANDINI TAXI RANK TO ULUNDI TAXI RANK FROM MANDINI TAXI RANK USE THE OUTWARD ROUTES AS STATED IN ROUTE 2 ABOVE THEN ALONG R66/ R34 BECOMING R66 WHICH CHANGES INTO KING DINIZULU HIGHWAY IN ULUNDI TURN RIGHT INTO PRINCESS MAGOGO STREET THEN LEFT INTO ULUNDI TAXI RANK.

FROM ULUNDI TAXI RANK TURN RIGHT INTO PRINCESS MAGOGO STREET THEN LEFT INTO KING DINIZULU HIGHWAY BECOMING R66 THEN DRIVE BACKWARDS ALONG THE SAME FORWARD ROUTE.



LGKZNG18-2021-SEP **REGION: ALL**

2206WA22071T10047514 - MANDINI TO ESHOWE 12.7

FROM MANDINI TAXI RANK TURN LEFT INTO ROAD NO.P459 BECOMING WHITE STREET AT ISITHEBE WHICH ALSO CHANGES INTO ROAD NO.P265, PROCEED ALONG AND TURN LEFT AND JOIN R102.TURN LEFT AND PROCEED ALONG R66, TURN LEFT INTO ROAD NO.P323 BECOMING JOHN ROSS HIGHWAY THEN RIGHT INTO OSBORNE ROAD AND INTO A ROAD WHICH LEADS TO ESHOWE TAXI RANK.

ALTERNATIVE BOUTE

RECUINATIVE TO THE STATE OF THE

DRIVE ALONG ROAD NO.258 AND TURN LEFT INTO N2 FREE WAY THEN LEFT INTO R66 ESHOWE DIRECTION AND PROCEED ALONG R66 THEN LEFT TURN INTO KANGELA ROAD AND LEFT TURN IN TO MANGOSUTHU BUTHELEZI DRIVE AND LEFT INTO OSBORNE ROAD THEN RIGHT INTO A ROAD WHICH LEADS TO ESHOWE TAXI RANK.

BEVERSE BOUTE

FROM ESHOWE TAX! RANK TURN LEFT INTO MAIN ROAD THEN RIGHT INTO JOHN ROSS HIGHWAY BECOMING ROAD NO.P323 AND THEN DRIVE BACKWARDS USING THE SAME FORWARD ROUTE OR FROM JOHN ROSS HIGHWAY PROCEED INTO OSBORNE ROAD, THEN RIGHT INTO MANGOSUTHU BUTHELEZI DRIVE AND RIGHT INTO KANGELA ROAD THEN RIGHT INTO R66 AND DRIVE BACKWARDS USING THE SAME FORWARD

12.8

2206WA2206W900047516 - MANDINI TAXI RANK TO MTUBATUBA TAXI RANK FROM MANDINI TAXI RANK USE THE OUTWARD ROUTES MENTIONED IN ROUTE 2 ABOVE THEN ALONG ROAD NO. 258 TURN LEFT AND PROCEED ALONG N2 FREE WAY. DRIVE ALONG N2 AND AFTER PASSING KWAMSANE TOWNSHIP TURN RIGHT INTO ROAD NO.P237/ R618 PROCEED ALONG THEN TURN LEFT INTO RIVERVIEW ROAD AND THEN RIGHT INTO INVATHI ROAD RIGHT AGAIN INTO INKOSI MTUBATUBA ROAD THEN PROCEED

RETURN ROUTE

FROM MTUBATUBA TAXI RANK DRIVE ALONG INKOSI MTUBATUBA ROAD THE TURN LEFT INTO INYATHI ROAD AND THEN DRIVE BACKWARDS USING THE SAME FORWARD ROUTE.

2206WA2209QT00047515 - UNIVERSITY PARK TO REKENS/ISITHEBE, SUNDUMBILI TO ISITHEBE INDUSTRIAL AREA FROM MANDINI TAXI RANK DRIVE ALONG AS DETAILED IN ROUTE 2 ABOVE THEN AT ISITHEBE TURN LEFT INTO BLUE STREET THEN GO ALONG GREEN STREET THEN DRIVE ALONG ALL THE MAIN STREETS SUCH AS YELLOW STREET, BROWN STREET, ORANGE STREET AND RED STREET. 12.9

FROM AGREED UPON PICK-UP POINTS IN ISITHEBE INDUSTRIAL AREA DRIVE ALONG ALL MAIN STREETS BACK TO THE STARTING POINT USING THE SAME FORWARD ROUTE.

12.10 2206WA2207X.I10047520 - MANDINI TAXI BANK TO EMPANGENI TAXI BANK

ROOM MANDINI TAXI RANK TO EMPANGENI TAXI RANK, TURN RIGHT FROM MANDINI ROBOT, TURN LEFT INTO R102 (N2), TURN RIGHT USING TANNER ROAD TO EMPANGENI TAXI RANK DROP OFF AND PICK UP AT THE RANK, BACK TO MANDINI USING THE SAME ROUTE

12.11 2206WA22074410047527 - MANDINI TAXI BANK TO MKUZE TAXI BANK

FROM MANDINI TAXI RANK MAKE USE OF OUTWARDS ROUTES AS DETAILED IN ROUTES 8 & 9 ABOVE, THEN ALONG R102 PROCEED ALONG AS STATED IN ROUTE 14 ABOVE AND ARRIVE AT MKUZE TAXI RANK.



LGKZNG18-2021-SEP **REGION: ALL**

Application Number: APP0131972 1)

Applicant: BM NTSHOBENI 3) ID NO. 7810107150083

Association: MANDINI-SUNDUMBILI AND TUGELA TAXI O.A

Existing Licence Holder: L TSHOBENI 5)

ID NO. 4807040573085

Type of application: DECEASED TRANSFER 7)

Vehicle Type: MINIBUS 9)

11) Region: ILEMBE

Gazette Number: LGKZNG18-2021-SEP 2)

Applicant Address: 4) A 1098 DARK CITY SUNDUMBILI 4491

4491

Existing Licence Holder Address: P O BOX 3914 6) SUNDUMBILI

Operating Licence Number: LGKZN0903000070 8)

1 X 15 (SEATED) + 0 (STANDING) 10)

12.1 2206WA2206W900047517 - MANDINI TAXI RANK TO NONGOMA

> FROM MANDINI TAXI RANK USE THE OUTWARDS ROUTES AS STATED IN ROUTE 2 ABOVE THEN ALONG R66 BECOMING KING DINIZULU HIGHWAY IN ULUNDI WHICH CHANGES BACK TO R66 AFTER PASSING ULUNDI, THEN IN NONGOMA STILL ALONG THE SAME ROUTE TURN LEFT INTO NONGOMA TAXI RANK.

FROM NONGOMA TAXI RANK TURN RIGHT INTO R66 THEN PROCEED STRAIGHT TO THE STARTING POINT USING THE SAME FORWARD ROUTE.

12.2 2206WA2202H110047518 - MANDINI TO EMPANGENI

FROM MANDINI TAXI RANK EITHER DRIVE ALONG ROAD NO.P459 THEN JOIN ROAD NO.258 TOWARDS R102 NORTHWARDS OR DRIVE ALONG ROAD NO.P459 BECOMING WHITE STREET AT ISITHEBE AND PROCEED ALONG AS DETAILED ABOVE IN ROUTE 2 TOWARDS R102,AT EMPANGENI R102 BECOMES GRANTHAM HIGHWAY THEN TURN RIGHT TOWARDS FOURTH AVENUE CIRCLE THEN LEFT AND DRIVE ALONG TANNER ROAD THEN RIGHT INTO A DRIVE-WAY WHICH LEADS TO EMPANGENI TAXI RANK A AND FINALLY LEFT INTO A LONG DISTANCE TAXI RANK.

REVERSE ROUTE.

FROM EMPANGENI TAXI RANK JOIN TANNER ROAD THEN TURN LEFT AND DRIVE INTO FOURTH AVENUE CIRCLE AND PROCEED ALONG R102, USE THE SAME FORWARD ROUTE TO DRIVE BACK TO THE STARTING POINT.

12.3 2206WA1205GJ10047523 - MANDINI TO STANGER

FROM MANDINI TAXI RANK MAKE USE OF OUTWARD ROUTES AS DETAILED IN ROUTE 1 ABOVE THEN AT AN INTERSECTION OF R102 AND BLYTHEDALE BEACH IN STANGER TURN RIGHT INTO LINK STREET AND RIGHT AGAIN JOINING BALCOMB STREET THEN LEFT INTO STANGER TAXI RANK. RETURN USING THE SAME ROUTE

12.4

2206WA2206LS10047529 - MANDINI TAXI RANK TO DURBAN TAXI RANK
FROM MANDINI TAXI RANK PROCEED ALONG AN OUTWARD ROAD FROM THE RANK THEN TURN RIGHT INTO ROAD NO.P459, DRIVE ALONG THEN
TURN LEFT INTO ROAD NO.258 THEN PROCEED ONTO AN ON RAMP TO R102, TURN LEFT SOUTHWARDS ALONG R102.AT STANGER TURN LEFT INTO
BLYTHEDALE BEACH DRIVE ALONG R74 AND THEN JOIN INTO N2 FREEWAY. PROCEED ALONG N2 FREEWAY AND TURN LEFT AT UMHLANGA INTO M41
LEFT INTO M4, THEN PROCEED TOWARDS THE CITY CENTRE ALONG M4 AND TURN RIGHT INTO M17W ARGYLE ROAD THEN LEFT INTO R102 UMGENI
ROAD. PROCEED ALONG AND TURN RIGHT INTO LEOPOLD STREET THEN LEFT MARKET ROAD AND THEN JOIN WILLIAMS ROAD. TURN RIGHT INTO
SMITH STREET THEN RIGHT INTO WARWICK AVENUE. RIGHT INTO ALICE STREET AND THEN LEFT INTO ALBERT STREET AND PARK ON THE RIGHT
INTO THE TEACHER'S CENTRE TAY BANK INTO THE TEACHER'S CENTRE TAXI RANK.

ALTERNATIVE ROUTE
FROM MANDINI TAXI RANK PROCEED AS STATED ABOVE IN ROUTE 1.ALONG ROAD NO.258 TURN RIGHT INTO N2 FREEWAY DRIVE ALONG AND AT E.B.
CLOETE JUNCTION TURN LEFT INTO N3 TOWARDS EAST THEN JOIN OLD DUTCH ROAD BECOMING ALICE STREET THEN RIGHT INTO MARKET ROAD
PROCEED ALONG AND DROP OFF PASSENGERS AT BEREA STATION THEN PROCEED ALONG WILLIAMS ROAD AND TURN RIGHT INTO SMIT STREET AND PROCEED AS STATED ABOVE TO THE FINAL DESTINATION.

RETURN ROUTE

HELUMIN HOUTE.
FROM TEACHER'S CENTRE TAXI RANK EITHER RIGHT INTO UMGENI ROAD TURN RIGHT INTO LEOPOLD STREET AND JOIN CANONGATE ROAD THEN
PROCEED STRAIGHT INTO N3 FREEWAY AND DRIVE BACKWARDS USING THE SAME FORWARD ROUTE AS STATED ABOVE OR DRIVE ALONG UMGENI
ROAD THEN PROCEED AS STATED IN THE FORWARD ROUTE ABOVE.

12.5

2206WA2100DX10047487 - MANDINI TAXI RANK TO MELMOTH TAXI RANK FROM MANDINI TAXI RANK USE THE OUTWARD ROUTES AS STATED IN ROUTE 2 ABOVE THEN ALONG R66/ R34 MELMOTH BECOMING PIET RETIEF STREET TURN RIGHT INTO VICTORIA STREET AND THEN TURN LEFT INTO MELMOTH TAXI RANK

IELMOTH TAXI RANK TURN RIGHT INTO VICTORIA STREET AND LEFT INTO PIET RETIEF STREET BECOMING R66 PROCEED ALONG BACKWARDS TO THE STARTING POINT USING THE SAME FORWARD ROUTE

12.6

2206WA22076I10047489 - MANDINI TAXI RANK TO ULUNDI TAXI RANK FROM MANDINI TAXI RANK USE THE OUTWARD ROUTES AS STATED IN ROUTE 2 ABOVE THEN ALONG R66/ R34 BECOMING R66 WHICH CHANGES INTO KING DINIZULU HIGHWAY IN ULUNDI TURN RIGHT INTO PRINCESS MAGOGO STREET THEN LEFT INTO ULUNDI TAXI RANK.

FROM ULUNDI TAXI RANK TURN RIGHT INTO PRINCESS MAGOGO STREET THEN LEFT INTO KING DINIZULU HIGHWAY BECOMING R66 THEN DRIVE BACKWARDS ALONG THE SAME FORWARD ROUTE.

GAZETTE LGKZNG18-2021-SEP

REGION: ALL

2206WA22071T10047514 - MANDINI TO ESHOWE 12.7

FROM MANDINI TAXI RANK TURN LEFT INTO ROAD NO.P459 BECOMING WHITE STREET AT ISITHEBE WHICH ALSO CHANGES INTO ROAD NO.P265, PROCEED ALONG AND TURN LEFT AND JOIN R102.TURN LEFT AND PROCEED ALONG R66, TURN LEFT INTO ROAD NO.P323 BECOMING JOHN ROSS HIGHWAY THEN RIGHT INTO OSBORNE ROAD AND INTO A ROAD WHICH LEADS TO ESHOWE TAXI RANK.

ALTERNATIVE BOUTE

RECUINATIVE TO THE STATE OF THE

DRIVE ALONG ROAD NO.258 AND TURN LEFT INTO N2 FREE WAY THEN LEFT INTO R66 ESHOWE DIRECTION AND PROCEED ALONG R66 THEN LEFT TURN INTO KANGELA ROAD AND LEFT TURN IN TO MANGOSUTHU BUTHELEZI DRIVE AND LEFT INTO OSBORNE ROAD THEN RIGHT INTO A ROAD WHICH LEADS TO ESHOWE TAXI RANK.

BEVERSE BOUTE

FROM ESHOWE TAX! RANK TURN LEFT INTO MAIN ROAD THEN RIGHT INTO JOHN ROSS HIGHWAY BECOMING ROAD NO.P323 AND THEN DRIVE BACKWARDS USING THE SAME FORWARD ROUTE OR FROM JOHN ROSS HIGHWAY PROCEED INTO OSBORNE ROAD, THEN RIGHT INTO MANGOSUTHU BUTHELEZI DRIVE AND RIGHT INTO KANGELA ROAD THEN RIGHT INTO R66 AND DRIVE BACKWARDS USING THE SAME FORWARD

12.8

2206WA2206W900047516 - MANDINI TAXI RANK TO MTUBATUBA TAXI RANK FROM MANDINI TAXI RANK USE THE OUTWARD ROUTES MENTIONED IN ROUTE 2 ABOVE THEN ALONG ROAD NO. 258 TURN LEFT AND PROCEED ALONG N2 FREE WAY. DRIVE ALONG N2 AND AFTER PASSING KWAMSANE TOWNSHIP TURN RIGHT INTO ROAD NO.P237/ R618 PROCEED ALONG THEN TURN LEFT INTO RIVERVIEW ROAD AND THEN RIGHT INTO INVATHI ROAD RIGHT AGAIN INTO INKOSI MTUBATUBA ROAD THEN PROCEED

RETURN ROUTE

FROM MTUBATUBA TAXI RANK DRIVE ALONG INKOSI MTUBATUBA ROAD THE TURN LEFT INTO INYATHI ROAD AND THEN DRIVE BACKWARDS USING THE SAME FORWARD ROUTE.

2206WA2209QT00047515 - UNIVERSITY PARK TO REKENS/ISITHEBE, SUNDUMBILI TO ISITHEBE INDUSTRIAL AREA FROM MANDINI TAXI RANK DRIVE ALONG AS DETAILED IN ROUTE 2 ABOVE THEN AT ISITHEBE TURN LEFT INTO BLUE STREET THEN GO ALONG GREEN STREET THEN DRIVE ALONG ALL THE MAIN STREETS SUCH AS YELLOW STREET, BROWN STREET, ORANGE STREET AND RED STREET. 12.9

FROM AGREED UPON PICK-UP POINTS IN ISITHEBE INDUSTRIAL AREA DRIVE ALONG ALL MAIN STREETS BACK TO THE STARTING POINT USING THE SAME FORWARD ROUTE.

12.10 2206WA2207X.I10047520 - MANDINI TAXI BANK TO EMPANGENI TAXI BANK

ROOM MANDINI TAXI RANK TO EMPANGENI TAXI RANK, TURN RIGHT FROM MANDINI ROBOT, TURN LEFT INTO R102 (N2), TURN RIGHT USING TANNER ROAD TO EMPANGENI TAXI RANK DROP OFF AND PICK UP AT THE RANK, BACK TO MANDINI USING THE SAME ROUTE

12.11 2206WA22074410047527 - MANDINI TAXI BANK TO MKUZE TAXI BANK FROM MANDINI TAXI RANK MAKE USE OF OUTWARDS ROUTES AS DETAILED IN ROUTES 8 & 9 ABOVE, THEN ALONG R102 PROCEED ALONG AS STATED IN ROUTE 14 ABOVE AND ARRIVE AT MKUZE TAXI RANK.



LGKZNG18-2021-SEP

REGION: ALL

Application Number: APP0131974 1)

Applicant: BM NTSHOBENI 3) ID NO. 7810107150083

Association: MANDINI-SUNDUMBILI AND TUGELA TAXI O.A

Existing Licence Holder: L TSHOBENI 5) **ID NO.** 4807040573085

Type of application: DECEASED TRANSFER 7)

Vehicle Type: MINIBUS 9)

Region: ILEMBE

11)

Gazette Number: LGKZNG18-2021-SEP 2)

Applicant Address: 4) A 1098 DARK CITY SUNDUMBILI

Existing Licence Holder Address: 6)

P O BOX 3914 SUNDUMBILI

Operating Licence Number: LGKZN0903000040 8)

1 X 15 (SEATED) + 0 (STANDING) 10)

12.1 2206WA2206W900047517 - MANDINI TAXI BANK TO NONGOMA

FROM MANDINI TAXI RANK USE THE OUTWARDS ROUTES AS STATED IN ROUTE 2 ABOVE THEN ALONG R66 BECOMING KING DINIZULU HIGHWAY IN ULUNDI WHICH CHANGES BACK TO R66 AFTER PASSING ULUNDI, THEN IN NONGOMA STILL ALONG THE SAME ROUTE TURN LEFT INTO NONGOMA TAXI RANK.

FROM NONGOMA TAXI RANK TURN RIGHT INTO R66 THEN PROCEED STRAIGHT TO THE STARTING POINT USING THE SAME FORWARD ROUTE.

12.2 2206WA2202H110047518 - MANDINI TO EMPANGENI

> FROM MANDINI TAXI RANK EITHER DRIVE ALONG ROAD NO.P459 THEN JOIN ROAD NO.258 TOWARDS R102 NORTHWARDS OR DRIVE ALONG ROAD NO.P459 BECOMING WHITE STREET AT ISITHEBE AND PROCEED ALONG AS DETAILED ABOVE IN ROUTE 2 TOWARDS R102,AT EMPANGENI R102 BECOMES GRANTHAM HIGHWAY THEN TURN RIGHT TOWARDS FOURTH AVENUE CIRCLE THEN LEFT AND DRIVE ALONG TANNER ROAD THEN RIGHT INTO A DRIVE-WAY WHICH LEADS TO EMPANGENI TAXI RANK A AND FINALLY LEFT INTO A LONG DISTANCE TAXI RANK.

FROM EMPANGENI TAXI RANK JOIN TANNER ROAD THEN TURN LEFT AND DRIVE INTO FOURTH AVENUE CIRCLE AND PROCEED ALONG R102, USE THE SAME FORWARD ROUTE TO DRIVE BACK TO THE STARTING POINT.

12.3

2206WA2206LS10047529 - MANDINI TAXI RANK TO DURBAN TAXI RANK
FROM MANDINI TAXI RANK PROCEED ALONG AN OUTWARD ROAD FROM THE RANK THEN TURN RIGHT INTO ROAD NO.2459, DRIVE ALONG THEN
TURN LEFT INTO ROAD NO.258 THEN PROCEED ONTO AN ON RAMP TO R102, TURN LEFT SOUTHWARDS ALONG R102.AT STANGER TURN LEFT INTO
BLYTHEDALE BEACH DRIVE ALONG R74 AND THEN JOIN INTO N2 FREEWAY. PROCEED ALONG N2 FREEWAY AND TURN LEFT AT UMHLANGA INTO M41
LEFT INTO M4, THEN PROCEED TOWARDS THE CITY CENTRE ALONG M4 AND TURN RIGHT INTO M17W ARGYLE ROAD THEN LEFT INTO R102 UMGEN
ROAD. PROCEED ALONG AND TURN RIGHT INTO LEOPOLD STREET THEN LEFT MARKET ROAD AND THEN JOIN WILLIAMS ROAD. TURN RIGHT INTO
SMITH STREET THEN RIGHT INTO WARWICK AVENUE. RIGHT INTO ALICE STREET AND THEN LEFT INTO ALBERT STREET AND PARK ON THE RIGHT INTO THE TEACHER'S CENTRE TAXI RANK

FROM MANDINI TAXI RANK PROCEED AS STATED ABOVE IN ROUTE 1.ALONG ROAD NO.258 TURN RIGHT INTO N2 FREEWAY DRIVE ALONG AND AT E.B. CLOETE JUNCTION TURN LEFT INTO N3 TOWARDS EAST THEN JOIN OLD DUTCH ROAD BECOMING ALICE STREET THEN RIGHT INTO MARKET ROAD PROCEED ALONG AND DROP OFF PASSENGERS AT BEREA STATION THEN PROCEED ALONG WILLIAMS ROAD AND TURN RIGHT INTO SMIT STREET AND PROCEED AS STATED ABOVE TO THE FINAL DESTINATION.

RETURN ROUTE

RETURN MODIFERS.

FROM TEACHER'S CENTRE TAXI RANK EITHER RIGHT INTO UMGENI ROAD TURN RIGHT INTO LEOPOLD STREET AND JOIN CANONGATE ROAD THEN PROCEED STRAIGHT INTO N3 FREEWAY AND DRIVE BACKWARDS USING THE SAME FORWARD ROUTE AS STATED ABOVE OR DRIVE ALONG UMGENI ROAD THEN PROCEED AS STATED IN THE FORWARD ROUTE ABOVE.

12.4

2206WA2100DX10047487 - MANDINI TAXI RANK TO MELMOTH TAXI RANK FROM MANDINI TAXI RANK USE THE OUTWARD ROUTES AS STATED IN ROUTE 2 ABOVE THEN ALONG R66/ R34 MELMOTH BECOMING PIET RETIEF STREET TURN RIGHT INTO VICTORIA STREET AND THEN TURN LEFT INTO MELMOTH TAXI RANK.

FROM MELMOTH TAXI RANK TURN RIGHT INTO VICTORIA STREET AND LEFT INTO PIET RETIEF STREET BECOMING R66 PROCEED ALONG BACKWARDS TO THE STARTING POINT USING THE SAME FORWARD ROUTE.

2206WA22071T10047514 - MANDINI TO ESHOWE

FROM MANDINI TAXI RANK TURN LEFT INTO ROAD NO.P459 BECOMING WHITE STREET AT ISITHEBE WHICH ALSO CHANGES INTO ROAD NO.P265, PROCEED ALONG AND TURN LEFT AND JOIN R102.TURN LEFT AND PROCEED ALONG R66, TURN LEFT INTO ROAD NO.P323 BECOMING JOHN ROSS HIGHWAY THEN RIGHT INTO OSBORNE ROAD AND INTO A ROAD WHICH LEADS TO ESHOWE TAXI RANK.

ALTERNATIVE ROUTE:

FROM MANDINI TAXI RANK TURN RIGHT INTO ROAD NO.459 TURN LEFT INTO ROAD NO. 258 PROCEED STRAIGHT AND TURN LEFT INTO R102 THEN DRIVE ALONG AS STATED ABOVE TO THE FINAL DESTINATION.

ARLIAMSTIVELY.

BOTHVE ALONG ROAD NO.258 AND TURN LEFT INTO N2 FREE WAY THEN LEFT INTO R66 ESHOWE DIRECTION AND PROCEED ALONG R66 THEN LEFT TURN INTO KANGELA ROAD AND LEFT TURN IN TO MANGOSUTHU BUTHELEZI DRIVE AND LEFT INTO OSBORNE ROAD THEN RIGHT INTO A ROAD WHICH LEADS TO ESHOWE

REVERSE BOUTE

REVERSE ROULE. I RANK TURN LEFT INTO MAIN ROAD THEN RIGHT INTO JOHN ROSS HIGHWAY BECOMING ROAD NO.P323 AND THEN DRIVE BACKWARDS USING THE SAME FORWARD ROUTE OR FROM JOHN ROSS HIGHWAY PROCEED INTO OSBORNE ROAD, THEN RIGHT INTO MANGOSUTHU BUTHELEZI DRIVE AND RIGHT INTO KANGELA ROAD THEN RIGHT INTO R66 AND DRIVE BACKWARDS USING THE SAME FORWARD ROUTE



GAZETTE LGKZNG18-2021-SEP

REGION: ALL

2206WA2206W900047516 - MANDINI TAXI RANK TO MTUBATUBA TAXI RANK FROM MANDINI TAXI RANK USE THE OUTWARD ROUTES MENTIONED IN ROUTE 2 ABOVE THEN ALONG ROAD NO. 258 TURN LEFT AND PROCEED ALONG N2 FREE WAY. DRIVE ALONG N2 AND AFTER PASSING KWAMSANE TOWNSHIP TURN RIGHT INTO ROAD NO.P237/ R618 PROCEED ALONG THEN TURN LEFT INTO RIVERVIEW ROAD AND THEN RIGHT INTO INYATHI ROAD RIGHT AGAIN INTO INKOSI MTUBATUBA ROAD THEN PROCEED STRAIGHT TO THE TAXI RANK.

RETURN ROUTE

FROM MTUBATUBA TAXI RANK DRIVE ALONG INKOSI MTUBATUBA ROAD THE TURN LEFT INTO INYATHI ROAD AND THEN DRIVE BACKWARDS USING THE SAME FORWARD ROUTE.

12.7

2206WA22074410047527 - MANDINI TAXI RANK TO MKUZE TAXI RANK FROM MANDINI TAXI RANK MAKE USE OF OUTWARDS ROUTES AS DETAILED IN ROUTES 8 & 9 ABOVE, THEN ALONG R102 PROCEED ALONG AS STATED IN ROUTE 14 ABOVE AND ARRIVE AT MKUZE TAXI RANK.

2)

4)

6)



GAZETTE

LGKZNG18-2021-SEP **REGION: ALL**

Application Number: APP0131995 1)

Applicant: JJ MUNGAL ID NO. 7511145116082 3)

Association: NORTHERN SUBURBS TAXI ASSOCIATION

Existing Licence Holder: NOT APPLICABLE 5)

Type of application: NEW OPERATING LICENCE 7)

9) Vehicle Type: MINIBUS TAXI Region: UMGUNGUNDLOVU

ID NO. NOT APPLICABLE

Operating Licence Number: LGKZN0403000599 8)

Existing Licence Holder Address: NOT APPLICABLE

Gazette Number: LGKZNG18-2021-SEP

10) 1 X 9-16 (SEATED) + 0 (STANDING)

Applicant Address:

ORIENT HEIGHTS PIETERMARITZBURG

3201

23 EXECUTIVE DRIVE

11) 12.1 22068T22068T00053102 - NORTHDALE NO.1 - DUNVERIA TO FREEDOM SQUARE TERMINAL

INBOUND: BOMBAY / REGINA TERMINUS - IN BOMBAY (KPR0004) TO FREEDOM SQUARE TERMINAL NO- CHURCH (KPC0001).

FROM BOMBAY, REGINA, SPRINGVALE, BOMBAY, CHOTA MOTALA (OLD GREYTOWN), BHAMBAHTHA (GREYTOWN), CHURCH,

OUTBOUND: FREEDOM SQUARE TERMINAL NO. OFF CHURCH (KPC0001) TO BOMBAY / REGINA TERMINUS - IN BOMBAY (KPC0001).

FROM OLD MARKET, LANGALIBALELE (LONGMARKET), MURPHY, CHURCH, BOMBAY, SPRINGVALE, REGINA, BOMBAY.

ALTERNATIVE ROUTING.

OUTBOUND: A. CHURCH, GREYTOWN, OLD GREYTOWN, BOMBAY, SPRINGVALE, REGINA, BOMBAY.

ONLY OFF-LOADING OF PASSENGERS IS PERMITTED ALONG GREYTOWN ROAD FROM MANCHESTER ROAD TO OLD GREYTOWN ROAD, AND IN ORHRTMANN ROAD FROM MANNING AVENUE TO ECHO ROAD.

ORHRTMANN ROAD FROM MANNING AVENUE TO ECHO
SECONDARY ROUTES:
ALLANDALE: KHAN - OLD GREYTOWN
AMOD: KARACHI - OLD GREYTOWN
ARTHUR
BAIJOO: ALLANDALE - NAIDOO
BOMBAY: BOMBAY/REGINA TERMINUS - SPRINGVALE
BOSHOFF: CHURCH - LOOP
BUTTERFLY
DECCAN: DEHLI - OLD GREYTOWN
DEFHLI

DEHLI

DERLI EAST : CHURCH – LOOP FAILSWORTH GINGER : OLD GREYTOWN – MANCHESTER KARACHI

KAHACHI KHAN: ALLANDALE _ OLD GREYTOWN KITTY BOYD LONGMARKET: EAST – MURPHY LOOP: BOSHOP -EAST MANCHESTER

MANCHESTER
MANNING: BOSHOP – OHRTMAN
MATTISON
NAIDOO: KHAN – OLD GREYTOWN
OHRTHMANN: GREYTOWN – MANNING
OTTOS BLUFF: GREYTOWN – ROYSTON
PASTORAL: BOMAY – BOMBAY
ROSEDALE
BOYSTON: MANNING BOSEDALE

ROYSTON: MANNING ROSEDALE SIRKHOD: KITTY BOYD - OLD GREYTOWN TRICHY: KARACHI -OLD GREYTOWN ROAD



LGKZNG18-2021-SEP

REGION: ALL

Application Number: APP0132003 1)

Applicant: JD HLOPHE ID NO. 5501295252086 3)

Association: SYDENHAM TAXI OWNERS ASSOCIATION

Existing Licence Holder: NOT APPLICABLE 5) **ID NO.** NOT APPLICABLE

Type of application: NEW OPERATING LICENCE

9) Vehicle Type: MIDIBUS

Region: DURBAN CENTRAL 11)

Gazette Number: LGKZNG18-2021-SEP 2)

Applicant Address: 4) P O BOX 11690 HAMMERSDALE KWA-ZULU NATAL 3700

Existing Licence Holder Address: NOT APPLICABLE 6)

Operating Licence Number: LGKZN1303000648 8)

10) 1 X 21 (SEATED) + 0 (STANDING)

21004B21004B00047765 - SYDENHAM TO DUBBAN

21004R21004R00047765 - SYDENHAM TO DURBAN
DURBAN TO SYDENHAM AND RETURN.
FROM APPROVED TAXI RANK 53A ON SOLDIERS WAY, ALONG SOLDIERS WAY, RIGHT INTO PINE STREET, RIGHT INTO RUSSEL STREET, LEFT INTO
LEOPOLD STREET, INTO MARKET ROAD, RIGHT INTO SMITH STREET, RIGHT INTO WARWICK AVENUE, LEFT INTO CONNONGATE ROAD, INTO
WESTERN FREEWAY (N3), WESTBOUND, ALONG N3, LEFT INTO BRICKFIELD ROAD OFF-RAMP, INTO GARTH ROAD, ALONG GARTH ROAD PASSING
JESUS DOME CHRISTIAN CENTRE, TURNING RIGHT INTO WATERFALL ROAD, PROCEED STRAIGHT INTO RANDLES ROAD, TURNING RIGHT INTO
STANLEY COPLEY DRIVE, TURNING LEFT INTO ALPINE ROAD, PROCEED ALONG ALPINE INTO INTERSITE AVENUE, THEN LEFT INTO ILALA ROAD, INTO
SUPPLY ROAD LEFT INTO ELECTRON ROAD, INTO ROYAL PALM, RIGHT INTO INTERSITE AVENUE, INTO ALPINE ROAD PROCEED ALONG ALPINE
TURNING RIGHT INTO STANLEY COPLEY DRIVE, TO THE END POINT ON STANLEY COPLEY DRIVE, NEAR KING GEORGE HOSPITAL'S MAIN GATE, FROM
THE STARTING POINT ON STANLEY COPLEY DRIVE, OUTSIDE KING GEORGE HOSPITAL, PROCEED STRAIGHT INTO RIPPON ROAD, TURN LEFT INTO
ABREY ROAD, INTO SPARKS ROAD, TURNING RIGHT INTO RANDLES ROAD, LEFT ALONG RANDLES ROAD INTO WESTERN FREEWAY (N3),
EASTBOUND, ALONG THE N3, INTO OLD DUTCH ROAD INTO ALICE STREET, RIGHT INTO GREY STREET, TURNING LEFT INTO COMMERCIAL ROAD,
LEFT INTO FIELD STREET, RIGHT INTO PRINCE EDWARD STREET, RIGHT INTO SOLDIERS WAY AND PROCEED TO THE END POINT ON SOLDIERS WAY,
RANK 53A. NB: PASSENGERS TO BE PICKED UP AND DROPPED OFF AT THE TAXI STOPS PROVIDED AND AUTHORISED BY THE MUNICIPALITY. RESTRICTED FROM PICKING UP PASSENGERS ALONG THE INNER CIRCLE ROUTE.



LGKZNG18-2021-SEP REGION: ALL

1) Application	Number: APP0132004
---	---------------	--------------------

3) Applicant: BH MTOLO ID NO. 8210090577088 Association: NOT AVAILABLE

5) Existing Licence Holder: NOT APPLICABLE ID NO. NOT APPLICABLE

7) Type of application: NEW OPERATING LICENCE

9) Vehicle Type: MOTORCAR

11) Region: UGU-OGWINI

2) Gazette Number: LGKZNG18-2021-SEP

4) Applicant Address: PO BOX 2324 MARGATE 4275

6) Existing Licence Holder Address: NOT APPLICABLE

8) Operating Licence Number: NOTAVAILABLE

10) 1 X 4 (SEATED) + 0 (STANDING)

12.1 KZPRERC2841473 - FROM PORT SHEPSTONE CBD TO POINTS WITHIN THE RADIUS OF 50KM AND RETURN.



LGKZNG18-2021-SEP REGION: ALL

- 1) Application Number: APP0132005
- 3) Applicant: BH MTOLO ID NO. 8210090577088 Association: NOT AVAILABLE
- 5) Existing Licence Holder: NOT APPLICABLE ID NO. NOT APPLICABLE
- 7) Type of application: NEW OPERATING LICENCE
- 9) Vehicle Type: OTHER
- 11) Region: UGU-OGWINI

- 2) Gazette Number: LGKZNG18-2021-SEP
- 4) Applicant Address: PO BOX 2324 MARGATE 4275
- 6) Existing Licence Holder Address: NOT APPLICABLE
- 8) Operating Licence Number: NOTAVAILABLE
- 10) 1 X 4 (SEATED) + 0 (STANDING)
- 2.1 KZPRERC2841473 FROM PORT SHEPSTONE CBD TO POINTS WITHIN THE RADIUS OF 50KM AND RETURN.



LGKZNG18-2021-SEP

1) Application Number: APP0132006

Applicant: EZ SHOZI ID NO. 6906115437081 Association: NOT AVAILABLE 3)

Existing Licence Holder: NOT APPLICABLE **ID NO.** NOT APPLICABLE 5)

Type of application: NEW OPERATING LICENCE 7)

Vehicle Type: MOTORCAR 9)

11) Region: UGU-OGWINI

REGION: ALL Gazette Number: LGKZNG18-2021-SEP

Applicant Address: PO BOX 23170 PORT SHEPSTONE 4) 4240

2)

6)

Existing Licence Holder Address: NOT APPLICABLE

Operating Licence Number: NOTAVAILABLE 8)

1 X 4 (SEATED) + 0 (STANDING) 10)

KZPRERC2841473 - FROM PORT SHEPSTONE CBD TO POINTS WITHIN THE RADIUS OF 50KM AND RETURN.



LGKZNG18-2021-SEP **REGION: ALL**

Application Number: APP0132007 1)

Applicant: PR BINDA ID NO. 6101085111086 3)

Association: ISIPINGO MOBENI TAXI ASSOCIATION

Existing Licence Holder: NOT APPLICABLE 5)

ID NO. NOT APPLICABLE

Type of application: NEW OPERATING LICENCE 9) Vehicle Type: MINIBUS

11) Region: NINGIZMU 1

Gazette Number: LGKZNG18-2021-SEP 2)

Applicant Address: 4) 7 DELHOO LANE ISIPINGO HILLS

Existing Licence Holder Address: NOT APPLICABLE 6)

Operating Licence Number: NOTAVAILABLE 8)

10) 1 X 13 (SEATED) + 0 (STANDING)

2206LS2206LS00053499 - ISIPINGO TO MOBENI

2206L520053499 - ISIPINGO TO MOBENI ISIPINGO TO MOBENI ISIPINGO TO MOBENI RANK 32 FROM APPROVED MUNICIPALI RANK A IN ISIPINGO NORTH ONTO OLD MAIN ROAD ISIPINGO, RIGHT ONTO OLD SOUTH COAST ROAD, RIGHT ONTO SOUTH COAST ROAD DIRECT TO APPROVED MUNICIPAL RANK 732? IN MOBENI DROPPING AND PICKING PASSENGERS AND RETURN.ALTERNATIVE ROUTE: 1.2. FROM APPROVED MUNICIPAL RANK 7A? IN ISIPINGO NORTH ONTO OLD MAIN ROAD ISIPINGO RIGHT ONTO POROSPECTON ROAD, LEFT ONTO SOUTH COAST ROAD, DIRECT TO APPROVED MUNICIPAL RANK 732? IN MOBENI DROPPING AND PICKING PASSENGERS AND RETURN.

2209WC2202JH00053500 - ISIPINGO TO CLAIRWOOD (HOSPITAL)
FROM APPROVED MUNICIPAL RANK A IN ISIPINGO NORTH ONTO OLD MAIN ROAD ISIPINGO, RIGHT ONTO PROSPECTON ROAD, LEFT ONTO SOUTH
COAST ROAD, LEFT ONTO PENDLE BURY ROAD, RIGHT ONTO LEICESTER, LEFT ONTO CROWE ROAD TO CLAIRWOOD HOSPITAL DROPPING AND
PICKING PASSENGERS AND RETURN.



LGKZNG18-2021-SEP

REGION: ALL

- 1) Application Number: APP0132008
- 3) Applicant: BT MSELEKU ID NO. 8504095440080 Association: NOT AVAILABLE
- 5) Existing Licence Holder: NOT APPLICABLE ID NO. NOT APPLICABLE

Type of application: NEW OPERATING LICENCE

- 9) Vehicle Type: METERED TAXI
- 11) Region: UGU-OGWINI

- 2) Gazette Number: LGKZNG18-2021-SEP
- 4) Applicant Address: PO BOX 70639 PORT SHEPSTONE 4240
- 6) Existing Licence Holder Address: NOT APPLICABLE
- 8) Operating Licence Number: NOTAVAILABLE
- 10) 1 X 0-8 (SEATED) + 0 (STANDING)
- 2.1 KZPRERC2841473 FROM PORT SHEPSTONE CBD TO POINTS WITHIN THE RADIUS OF 50KM AND RETURN.



LGKZNG18-2021-SEP

REGION: ALL

1) Application Number: APP0132011

3) Applicant: MG KHOSO ID NO. 8109115348089 Association: NOT AVAILABLE

5) Existing Licence Holder: NOT APPLICABLE ID NO. NOT APPLICABLE

7) Type of application: NEW OPERATING LICENCE

9) Vehicle Type: MOTORCAR

11) Region: UGU-OGWINI

2) Gazette Number: LGKZNG18-2021-SEP

4) Applicant Address: PO BOX 63785 PORT SHEPSTONE 4240

6) Existing Licence Holder Address: NOT APPLICABLE

8) Operating Licence Number: NOTAVAILABLE

10) 1 X 4 (SEATED) + 0 (STANDING)

12.1 KZPRERC2841473 - FROM PORT SHEPSTONE CBD TO POINTS WITHIN THE RADIUS OF 50KM AND RETURN.



LGKZNG18-2021-SEP **REGION: ALL**

Application Number: APP0132021 1)

Applicant: MS MLAMBO 3) ID NO. 6405200857089

Association: NONGOMA TAXI ASSOCIATION

Existing Licence Holder: NOT APPLICABLE 5) **ID NO. NOT APPLICABLE**

Type of application: NEW OPERATING LICENCE 7)

Vehicle Type: MINIBUS 9) Region: ZULULAND

Operating Licence Number: LGKZN0803000461 8)

NOT APPLICABLE

Applicant Address:

P O BOX 1851

NONGOMA 3950

1 X 15 (SEATED) + 0 (STANDING) 10)

Gazette Number: LGKZNG18-2021-SEP

Existing Licence Holder Address:

11) 22076I21004R10050355 - NONGOMA TO DURBAN

> FROM AN APPROVED NONGOMA TAXI RANK, TURN RIGHT TO NONGOMA MAIN ROAD INTO R66, PROCEED ALONG R66 AND PASS ULUNDI AND MELMOTH (NO DROP OR PICK UP WILL BE MADE). PROCEED INTO R34 AND PASS NDUNDULU AND TURN RIGHT INTO R66 AND PASS ESHOWE. FROM ESHOWE TOWN TURN LEFT TO TOTAL GARAGE (WHICH IS REFRESHMENT AREA. NO DROP OR PICK UP WILL BE MADE). PROCEED ALONG R66 AND PASS GIRGINDLOVU (NO DROP OR PICK UP WILL BE MADE). AND PROCEED TO DOKODWENI N2 ON-RAMP TURN RIGHT AND JOIN N2 TOLL ROAD, PASS THROUGH UMVOTI PLAZA AND PASS BALLITO AND TURN INTO RIGHT INTO M4 (DROP MAY BE MADE, NO PICKUPS), AND PROCEED ALONG M4 TO DURBAN INTO ORDINANCE ROAD, TURN LEFT INTO SOLDIERS WAY (DROP OFF AT THE KINGS GATE), TURN RIGHT INTO LEOPOLD ROAD REACHING WARWICK AVENUE, TURN RIGHT AND (DROP CAN BE MADE AT MARKET, NO PICK-UPS. PROCEED TO ALBERT ROAD AND TURN RIGHT TO UMNGENI ROAD, AND EXIT LEFT TO OSBORNE STREET AT THE APPROVED TAXI RANK. OFF LOAD, LOAD AND RETURN ALONG THE FORWARD ROUTE IN REVERSE.

2)

4)

6)

ALTERANTIVE ROUTE
FROM APPROVED TAXI RANK IN NONGOMA FOLLOW ROUTE AS PER NO.1 ABOVE UP TO BALLITO, PROCEED ALONG N2 TOLL ROAD THROUGH
UMVOTI PLAZA AND EXIT TO R102 AT THE GATEWAY MALL TO UMNGEN! ROAD, TURN LEFT AND DROP OFF AT THE DURBAN STATION, PROCEED TO
LEOPOLD ROAD AND DROP OFF AT KING'S GATE AND PROCEED ALONG AS DETAILED ABOVE.

ALTERNATIVE ROUTE
FROM APPROVED TAXI RANK IN NONGOMA, PROCEED TO N2 TOLL ROAD, EXITING LEFT INTO N3. PROCEED ALONG N3, EXIT TO M13. DROP-OFF AT
ENGEN GARAGE, CROSS OVER TO WARWICK AVENUE, INTO ALICE ROAD (DROP WILL BE MADE AT GREY STREET), PROCEED TO AN APPROVED
RANK AT OSBORNE STREET AND RETURN ALONG ROUTE NUMBER 1 ABOVE.

12.2 22076I2202BQ10050359 - NONGOMA TO NEWCASTLE

FROM NONGOMA TAXI RANK, TURN LEFT INTO R618, PROCEED ALONG R618 TO NGOME (DROP ONLY), AND TURN LEFT INTO R69, AND CROSS OVER TO R33 ALONG VRYHEID. PROCEED ALONG R33 AND BLOOD RIVIER T-JUNCTION TURN RIGHT INTO R34 PROCEED ALONG R34 TO UTRECHT (DROP CAN BE MADE ONLY). PROCEED ALONG R34 AND PASS OSIZWENI AND MADADENI (NO DROP ONLY) AND PROCEED TO NEWCASTLE, INTO NEWCASTLE TAXI RANK. OFF LOAD, LOAD AND RETURN ALONG THE FORWARD ROUTE IN REVERSE.

12.3 22076I2207J510050360 - NONGOMA TO VRYHEID

FROM NONGOMA TAXI RANK, TURN LEFT INTO R618, PROCEED ALONG R618 TO NGOME (DROP CAN BE MADE ONLY), PROCEED ALONG R618 AND TURN LEFT INTO R69, PROCEED ALONG TO VRYHEID TAXI RANK. OFFLOAD, LOAD AND RETURN ALONG FORWARD ROUTE IN REVERSE.

22076l22076l00050361 - NONGOMA TO PONGOLA 12.4

FROM NONGOMA TAXI RANK, TURN RIGHT INTO R66, PROCEED ALONG R66 AND PASS MAHLANGASI (DROP CAN BE MADE), AND PROCEED TO MAGUDU ALONG R66, AT THE T JUNCTION TURN LEFT ALONG N2 ROAD, ENTERING TOWN, AND TURN RIGHT TO THE APPROVED TAXI RANK IN PONGOLA. OFF-LOAD, LOAD AND RETURN ALONG FORWARD ROUTE IN REVERSE.

22076I22077Z10050362 - NONGOMA TO MKHUZE 12.5

> FROM NONGOMA TAXI RANK, TURN LEFT TO MAIN ROAD AND PROCEED TO THE JUNCTION AND TAKE RIGHT ALONG R618 AT SIPHAMBANWENI, TURN LEFT ALONG P234, AND PASS EKUTHOKOZENI (PICK-UPS IS MADE SUBJECT TO CONDITION 5 BELOW), PROCEED ALONG P234 TO N2 AND CROSS OVER TO N2 TO MKHUZE MAIN ROAD AND TURN LEFT TO APPROVED TAXI RANK AT MKHUZE. OFFLOAD AND LOAD RETURN ALONG THE FORWARD BOUTE IN REVERSE

12.6 22076I2207XJ10050363 - NONGOMA TO EMPANGENI

> FROM NONGOMA TAXI RANK TURN LEFT TO THE MAIN ROAD AT THE JUNCTION TURN RIGHT ALONG R618. AND PASS ALONG BUXEDEN AND HLABISA (NO PICK AND DROP MADE), PROCEED TO MATUBATUBA, AT THE N2 JUNCTION, TURN RIGHT INTO N2 AND PROCEED TO RICHARDS BAY (DROP IS MADE, NO PICK UPS). PROCEED ALONG R34 TO EMPANGENI AND DROP OFF ONLY PASSENGERS AT 'B' RANK AND PROCEED TO 'A' RANK. OFF-LOAD, LOAD AND RETURN ALONG THE FORWARD ROUTE IN REVERSE.

ALTERNATIVE ROUTE

FROM NONGOMA TAXI RANK, TURN RIGHT ALONG R66 AND PASS ULUNDI (NO PICK OR DROP) AND PROCEED TO MELMOTH ALONG R66 AND DROP WILL BE MADE ONLY. PROCEED ALONG R34 TO NDUNDULU (DROP ONLY), AND PROCEED ALONG R34 TO EMPANGENI. OFFLOAD AND LOAD AT EMPANGENI 'A' RANK AND RETURN ALONG THE FORWARD ROUTE IN REVERSE.

12.7 22076I11008Z10050364 - NONGOMA TO JOHANNESBURG

FROM NONGOMA APPROVED TAXI RANK, TURN LEFT AT JUNCTION, TURN RIGHT INTO R618, PROCEED ALONG R618 INTO R69. PROCEED ALONG R69 AND PASS VRYHEID AND CROSS OVER INTO R33; AT BLOOD RIVIER T JUNCTION TURN RIGHT INTO R34, AND PASS UTRECHT AND NEWCASTLE (NO PICK UP OR DROP WILL BE MADE). AT NEWCASTLE TURN RIGHT INTO N11, PROCEED ALONG N11 TO VOLKRUST (REFRESHMENT POINT) (NO PICK UP PICK), TURN LEFT INTO R23 AND PROCEED TO STANDERTON, HEIDELBERG AND BALFOUR (DROP CAN BE MADE, NO PICKS UPS), AND PROCEED INTO N3 SUBWAY AND TURN RIGHT INTO N3. PROCEED ALONG N3 TO JOHANNESBURG, AND PASS BOKSBURG, VOSLOORUS (NO PICK OR DROP) AND TURN LEFT INTO M2. PROCEED ALONG M3 AND TURN LEFT INTO M2. PROCEED ALONG M2 AND TURN LEFT INTO RISSIK STREET, INTO WOLMARANS STREET, TURN RIGHT INTO WANDERERS STREET AND TURN LEFT INTO AN APPROVED TAXI RANK. OFFLOAD AND LOAD AND RETURN ALONG THE FORWARD ROUTE IN REVERSE.

128 22076122076100050365 - NONGOMA TO LIMEOLOZI

> FROM APPROVED TAXI RANK IN NONGOMA, TURN RIGHT INTO R66, PROCEED ALONG R66 AND PASS HOLINYOKA (DROPPING ONLY), TURN LEFT TO L428 TO EZIMPISINI AREA (DROPPING ONLY), AND RETURN TO R66, PROCEEDING ALONG R66 TO DENGE AREA (DROP ONLY), TURN RIGHT INTO D1819 TO KWA-MINYA AREA, INTO R618, TURN LIEFT ALONG R01818 AND PROCEED TO KWA-GOMONDO AREA, TURN LIEFT ALONG R01818 AND PROCEED TO KWA-MINYA AREA AND RETURN TO R66. PROCEED ALONG R66 TO ESIGANGENI AREA AND TURN RIGHT INTO D1821 TO PHANGODE AND RETURN TO R66. PROCEED ALONG R66 TO MFEMFENI AREA, TURN LIEFT INTO P703 TO MATHENI AREA AND UKHUKHO AND RETURN TO R66. PROCEED ALONG R66 TO KWA-MUSI AREA AND TO MFOLOZI APPROVED TAXI RANK AND RETURN ALONG THE FORWARD ROUTE IN REVERSE.



LGKZNG18-2021-SEP **REGION: ALL**

22076I22076I00050366 - NONGOMA TO MAPHOPHOMA 12.9

FROM APPROVE TAXI RANK IN NONGOMA, TURN LEFT INTO MAIN ROAD, INTO ESIKHALENI AREAS TURN LEFT INTO D1810 TO MAPHOPHOMA. TURN LEFT INTO D1855 TO EKUVUKENI AREA AND RETURN BACK INTO D1810. PROCEED ALONG D1810 AND TURN RIGHT INTO D1853 TO SHELEZA AND PASS MPUMALANGA AREA AND RETURN BACK INTO D1810. PROCEED ALONG D1810 AND TURN LEFT INTO D1903 TO DABHAZI AREA AND RETURN BACK INTO D1810. PROCEED ALONG D1810 AND TASS HLABISA AND PROCEED TO MAPHOPHOMA APPROVED TAXI RANK. OFFLOAD, LOAD AND RETURN ALONG THE FORWARD ROUTE IN REVERSE.

12.10 22076122076100050367 - NONGOMA TO BUXEDEN

> FROM APPROVED TAXI RANK IN NONGOMA, INTO R618, AT ESIPHAMBANWENI TURN RIGHT INTO D1801 TO ESIKHOKHWANENI, TURN RIGHT INTO R618. AT ODUSHWINI AREA TURN RIGHT INTO D1856 TO ESIDINSINI AND PASS NJAMPELA AREA INTO D1810, TURN RIGHT INTO R66 INTO NONGOMA MAIN ROAD.

ALTERNATIVE ROUTE FROM APPROVED TAXI RANK IN NONGOMA UP TO R618 PROCEED TO DUSHWINI, TURN LEFT INTO D1857 TO DONGOTHULI AREA, AND RETURN BACK TO R618 AND PROCEED TO ESINKONKONKO AREA, TURN LEFT INTO D2032 TO MTHWADLANA AREA AND RETURN BACK INTO R618 TO BUXEDEN TAXI RANK. OFFLOAD, LOAD AND RETURN ALONG THE FORWARD ROUTE IN REVERSE.

22076122076100050368 - NONGOMA TO USUTHU

FROM APPROVED TAXI RANK IN NONGOMA TURN LEFT INTO R66. AT ESIGANGENI AREA TURN RIGHT TO D1821 TO PHANGODE. TURN RIGHT INTO D1820 TO USUTHU APPROVED TAXI RANK. OFFLOAD, LOAD AND RETURN ALONG THE FORWARD ROUTE IN REVERSE



LGKZNG18-2021-SEP **REGION: ALL**

1) Application Number: APP0132022

Applicant: P NZIMANDE ID NO. 9202295208089
Association: NOT AVAILABLE 3)

Existing Licence Holder: NOT APPLICABLE **ID NO.** NOT APPLICABLE 5)

Type of application: NEW OPERATING LICENCE

Vehicle Type: MOTORCAR 9)

11) Region: UGU-OGWINI

2) Gazette Number: LGKZNG18-2021-SEP

Applicant Address: P.O BOX 1886 PORT SHEPSTONE 4) 4250

Existing Licence Holder Address: NOT APPLICABLE 6)

Operating Licence Number: NOTAVAILABLE 8)

1 X 4 (SEATED) + 0 (STANDING) 10)

KZPRERC2841473 - FROM PORT SHEPSTONE CBD TO POINTS WITHIN THE RADIUS OF 50KM AND RETURN.



LGKZNG18-2021-SEP

REGION: ALL

- 1) Application Number: APP0132023
- Applicant: SS NXUMALO ID NO. 8304185797089 Association: NOT AVAILABLE 3)
- Existing Licence Holder: NOT APPLICABLE ID NO. NOT APPLICABLE 5)
- Type of application: NEW OPERATING LICENCE
- Vehicle Type: METERED TAXI 9)
- 11) Region: UGU-OGWINI

- 2) Gazette Number: LGKZNG18-2021-SEP
- Applicant Address: PRVATE BAG X710 PORT SHEPSTONE 4) 4250
- **Existing Licence Holder Address:** NOT APPLICABLE 6)
- Operating Licence Number: NOTAVAILABLE 8)
- 1 X 0-8 (SEATED) + 0 (STANDING) 10)
- KZPRERC2841473 FROM PORT SHEPSTONE CBD TO POINTS WITHIN THE RADIUS OF 50KM AND RETURN.



LGKZNG18-2021-SEP **REGION: ALL**

- 1) Application Number: APP0132024
- Applicant: ET MTHEMBU ID NO. 6505285538080 Association: NOT AVAILABLE 3)
- **Existing Licence Holder:** NOT APPLICABLE **ID NO.** NOT APPLICABLE 5)
- Type of application: NEW OPERATING LICENCE
- Vehicle Type: MOTORCAR 11) Region: UGU-OGWINI
- 9)

- 2) Gazette Number: LGKZNG18-2021-SEP
- Applicant Address: P.O BOX 23343 PORT SHEPSTONE 4) 4250
- **Existing Licence Holder Address:** NOT APPLICABLE 6)
- Operating Licence Number: NOTAVAILABLE 8)
- 1 X 4 (SEATED) + 0 (STANDING) 10)
- KZPRERC2841473 FROM PORT SHEPSTONE CBD TO POINTS WITHIN THE RADIUS OF 50KM AND RETURN.



LGKZNG18-2021-SEP **REGION: ALL**

1) Application Number: APP0132025

Applicant: MM MLAMBO ID NO. 6906135521088 Association: NOT AVAILABLE 3)

Existing Licence Holder: NOT APPLICABLE ID NO. NOT APPLICABLE 5)

Type of application: NEW OPERATING LICENCE

Vehicle Type: MOTORCAR 9)

11) Region: UGU-OGWINI

2) Gazette Number: LGKZNG18-2021-SEP

Applicant Address: P.O BOX 1129 PORT SHEPSTONE 4) 4250

Existing Licence Holder Address: NOT APPLICABLE 6)

Operating Licence Number: NOTAVAILABLE 8)

1 X 4 (SEATED) + 0 (STANDING) 10)

KZPRERC2841473 - FROM PORT SHEPSTONE CBD TO POINTS WITHIN THE RADIUS OF 50KM AND RETURN.



LGKZNG18-2021-SEP **REGION: ALL**

- 1) Application Number: APP0132026
- Applicant: A NCOYI ID NO. 8808106031089 Association: NOT AVAILABLE 3)
- Existing Licence Holder: NOT APPLICABLE ID NO. NOT APPLICABLE 5)
- Type of application: NEW OPERATING LICENCE 7)
- Vehicle Type: MOTORCAR 9)
- 11) Region: UGU-OGWINI

- 2) Gazette Number: LGKZNG18-2021-SEP
- **Applicant Address:** P. O BOX 1055 PORT SHEPSTONE 4) 4249
- **Existing Licence Holder Address:** NOT APPLICABLE 6)
- Operating Licence Number: NOTAVAILABLE 8)
- 1 X 4 (SEATED) + 0 (STANDING) 10)
- KZPRERC2841473 FROM PORT SHEPSTONE CBD TO POINTS WITHIN THE RADIUS OF 50KM AND RETURN.

LGKZNG18-2021-SEP

REGION: ALL

1) Application Number: APP0132044

3) Applicant: KB SHEZI ID NO. 6106140498089

Association: UMZINTO TAXI OWNERS ASSOCIATION

5) Existing Licence Holder: BV SHEZI ID NO. 4902035466088

7) Type of application: DECEASED TRANSFER

9) Vehicle Type: MINIBUS

11) Region: UGU-OGWINI

2) Gazette Number: LGKZNG18-2021-SEP

4) Applicant Address: PO BOX 11233 UMZINTO 4200

6) Existing Licence Holder Address: P O BOX 11233 UMZINTO 4200

8) Operating Licence Number: LGKZN1003000320

10) 1 X 15 (SEATED) + 0 (STANDING)

12.1 2209WC2206LS00053657 - UMZINTO TO SCOTTBURGH & RETURN

DEPART FROM UMZINTO TAXI RANK, TURN LEFT INTO UMZINTO OLD MAIN ROAD, TURN LEFT INTO UMZINTO PARK RYNIE ROAD, DROP OFF AND PICK UP AT UMZINTO SECONDARY SCHOOL POINT, TURN LEFT INTO COURT ROAD DROP OFF AND PICK UP AT OK FOOD MARKET PROCEED AND TURN LEFT INTO ROIZ DROP OFF AND PICK UP AND DROP OFF AT ROAD DROP OFF AT ELINGHAM ESTATES TURN OFF, PROCEED PICK UP AND DROP OFF AT TENDRY ROAD (PARK HILL GARAGE) PROCEED ALONG THE SAME ROAD PICK UP AND DROP OFF AT PENNY ROAD (PARK HILL GARAGE) PROCEED ALONG THE SAME ROAD PICK UP AND DROP OFF AT ROAD PICK UP AND DROP OFF AND PICK UP AT CONVENT ROAD TURN OFF, PROCEED ALONG FIRST STREET PARK RYNIE TURN LEFT INTO MAIN STREET, BRACH ROAD, BROP OFF AND PICK AT THE PILLAY MARKET, PROCEED ALONG MAIN STREET AT THE INTERSECTION TURN RIGHT INTO RIGU DROP OFF AND PICK UP AT MONTANA POINT, PROCEED ALONG RIGU DROP OFF AND PICK UP AT MONTANA POINT, PROCEED ALONG PAT SCOTTBURGH MALLTURN OFF, DROP OFF AND PICK UP AT GJ CROOKES HOSPITAL, PROCEED ON THE SAME ROAD INTO SCOTTBURGH TAXI RANK.

12.2 2209WC2209WC00053658 - UMZINTO TO DUMISA

FORWARD JOURNEY.

FROM UMZINTO TAXI RANK, TURN RIGHT INTO UMZINTO OLD MAIN, TURN LEFT INTO RIVERSIDE PARK, DROP OFF AND PICK UP PASSENGERS AT THE PARKING AREA, PROCEED TO THE UMZINTO OLD MAIN ROAD AND TURN LEFT, ALONG THE MAIN ROAD, DROP OFF AND PICK UP PASSENGERS AT TEMPLE ROAD, DROP OFF AND PICK UP PASSENGERS AT HAZELWOOD STORE, PROCEED ALONG THE OLD MAIN ROAD, TURN LEFT INTO D153 ROAD, PROCEED ALONG THE D153 ROAD, THEN DROP OFF AND PICK UP AT KARIMS, ROCEED ALONG D153 ROAD, DROP OFF AND PICK UP AT OQALWENI, PROCEED ALONG THE D153 ROAD THEN DROP OFF AND PICK UP PASSENGERS AT GODENI, DROP OFF AND PICK UP PASSENGERS AT MALUNGISA, DROP OFF AND PICK UP PASSENGERS AT KWAMKHANYA, PROCEED ALONG THE SAME ROAD, DROP OFF AND PICK UP PASSENGERS AT KWAMYUBU ESIQIWINI, PROCEED ALONG THE SAME ROAD, DROP OFF AND PICK UP PASSENGERS AT KWAMVUBUL ESIQIWINI, PROCEED ALONG THE SAME ROAD, DROP OFF AND PICK UP PASSENGERS AT KWAMVUBUL ESIQIWINI, PROCEED ALONG THE SAME ROAD, DROP AND PICK UP PASSENGERS AT KWAMUBUL ESIQIWINI, PROCEED ALONG THE SAME ROAD, DROP AND PICK UP PASSENGERS AT KWADUMISA ERINGINI.

FORWARD JOURNEY.

PICK UP AND DROP OFF PASSENGERS AT KWADUMISA ERINGINI, PROCEED ALONG D153 ROAD, PICK UP AND DROP AT KWAMBULU ESIQIWINI, PROCEED ALONG THE SAME ROAD, PICK UP AND DROP OFF PASSENGERS AT KWANTOBELA STORE PROCEED, PICK UP AND DROP OFF PASSENGERS AT EDIPHWINI RANK, PROCEED ALONG THE SAME ROAD, PICK UP AND DROP OFF PASSENGERS AT EDIPHWINI RANK, PROCEED ALONG THE SAME ROAD, PICK UP AND DROP OFF PASSENGERS AT KWAMAKHANYA, PROCEED PICK UP AND DROP OFF PASSENGERS AT KWAMAKHANYA, PROCEED PICK UP AND DROP OFF PASSENGERS AT KWAMAKHANYA, PROCEED PICK UP AND DROP OFF PASSENGERS AT KARIMS, PROCEED ALONG THE SAME ROAD (D153), TURN RIGHT INTO UMZINTO OLD MAIN ROAD, PICK UP AND DROP OFF PASSENGERS AT HAZELWOOD STORE, PROCEED ALONG THE SAME ROAD, PICK UP AND DROP OFF PASSENGERS AT HAZELWOOD STORE, PROCEED ALONG THE SAME ROAD, PICK UP AND DROP OFF PASSENGERS AT HAZELWOOD STORE, PROCEED ALONG THE SAME ROAD, PICK UP AND DROP OFF PASSENGERS AT HAZELWOOD STORE, PROCEED ALONG THE SAME ROAD, PICK UP AND DROP OFF PASSENGERS AT HAZELWOOD STORE, PROCEED ALONG THE SAME ROAD, TURN RIGHT INTO RIVERSIDE PARK PARKING AREA, DROP OFF AND PICK UP PASSENGERS AND RETURN INTO UMZINTO OLD MAIN ROAD, TURN LEFT INTO UMZINTO TAXI RANK.

12.3 2209WC22067A10053656 - 9. UMZINTO TO PORT SHEPSTONE

FROM UMZINTO TAXI RANK, TURN LEFT INTO OLD MAIN ROAD, TURN LEFT INTO ESPERANZA TO SEZELA ROAD, TURN RIGHT TO (N2) SOUTH BOUNDARY, TURN LEFT INTO R102, DROP OFF ONLY AT HIBBERDENE ALONG R102, DROP OFF ONLY, AT THE INTERSECTION OF R102 PAIRVIEW MISSION UMZUMBE ROAD, DROP OFF ONLY AT THE INTERSECTION OF R102 AND UMZUMBE STATION ROAD, DROP OFF MELVILLE ROAD INTERSECTION AND R102, DROP OFF ONLY AT SOUTH PORT, TURN OFF ALONG R102, DROP OFF ONLY AT THE SEA PARK ALONG R102, TURN RIGHT INTO AKIEN STREET, TURN LEFT INTO NELSON MANDELA DRIVE, TURN RIGHT INTO RYDER ROAD, PROCEED INTO THE RANK, OFFLOAD AND PICK UP

RETURN JOURNEY

FROM PORT SHEPSTONE TAXI RANK, INTO RYDER ROAD, TURN LEFT INTO SHEPSTONE STREET, TURN RIGHT INTO REYNOLD STREET, TURN RIGHT INTO COLLEY STREET, TURN LEFT INTO BAZLEY STREET, LEFT AGAIN INTO R102, TURN RIGHT AGAIN IN N2 FREEWAY NORTH BOUNDARY, TURN LEFT INTO ESPERANZA SEZELA RADD, DROP OF AT BURTON INTERSECTION OF ESPERANZA SEZELA AND R102, DROP OFF AT KWA NYUSWA AT SHABALALA, DROP OFF AT GLIBHENI DROP OFF AT KWAIJIJ JUNCTION, TURN RIGHT INTO UMZINTO OLD MAIN ROAD, TURN RIGHT INTO UMZINTO OLD MAIN ROAD, TURN RIGHT INTO UMZINTO TAXI RANK AND OFF LOAD PASSENGERS.

12.4 2209WC21004R00053648 - UMZINTO TO DURBAN

DEPART FROM UMZINTO TAXI RANK, TURN LEFT INTO UMZINTO OLD MAIN ROAD, TURN LEFT INTO PARK RYNIE — UMZINTO ROAD, TURN LEFT INTO R6129 (PARK RYNIE IXOPO ROAD), TURN LEFT INTO B104, THEN INTO N2 FREEWAY NORTH BOUND, TURN LEFT INTO JOYNER ROAD, TURN RIGHT INTO PRINCE MCWAYIZENI DRIVE, TURN RIGHT INTO MANGOSUTHU HIGHWAY, DROP OFF POINT AT THE UMLAZI TEHUIS HOTEL ENTRANCE, PROCEED ALONG SOUTH COAST ROAD, DROP OFF POINT AT THE UMLAZI TEHUIS HOTEL ENTRANCE, PROCEED ALONG SOUTH COAST ROAD, DROP OFF POINT AT MEREBBANK RAILWAY STATION, PROCEED ALONG SOUTH COAST ROAD, THEN TURN LEFT INTO EDWIN SWALES VC DRIVE, PROCEED TO UMBILO ROAD DROP OFF POINT AT KING EDWARD ENTRANCE, PROCEED ALONG WHILD ROAD THEN TURN RIGHT INTO THE RANK NO 2900-293 AND OFFLOAD PASSENGERS.

(RETURN JOURNEY)

DEPART FROM THE TAXI RANK 290-293 WARWICK AVENUE, DURBAN, TURN LEFT INTO WEST STREET, TURN RIGHT INTO PARK STREET AT THE INTERSECTION WITH SMITH STREET, TURN RIGHT INTO SOUTHERN FREEWAY (M4), LEFT INTO THE N2 SOUTH BOUND, PROCEED STRAIGHT, TURN LEFT INTO THE R100, TURN RIGHT INTO RI20, DROP OFF POINT AT THE GJ CROOKES HOSPITAL ENTRANCE, PROCEED ALONG THE R102, TURN RIGHT INTO R612, DROP OFF AND PICK UP AT UMZINTO PRISON ENTRANCE, TURN RIGHT INTO PARK RYNIE UMZINTO ROAD, TURN RIGHT INTO UMZINTO OLD MAIN ROAD, TURN RIGHT INTO UMZINTO TAXI RANK AND OFF LOAD THE PASSENGERS.



LGKZNG18-2021-SEP **REGION: ALL**

2209WC2209WC00053652 - UMZINTO TO KELSO
DEPART FROM UMZINTO TAXI RANK, TURN LEFT UMZINTO OLD MAIN ROAD, TURN LEFT INTO ESPERANZA SEZELA ROAD PROCEED, TURN LEFT INTO
D13 ROAD, PROCEED, TURN LEFT INTO R102, DROP OFF AND PICK UP AT SELBOURNE HOTEL GOLF CLUB, DROP AND PICK UP AT UMDONI PARK
ENTRANCE, PROCEED AT TEA GARDEN, DROP OFF AND PICK UP AT AIRES NURSERY TURN OFF, PROCEED ALONG R102, DROP OFF AND PICK UP AT
KELSO CLINIC SHELTER, PROCEED AND TURN RIGHT INTO KELSO STATION ROAD, DROP OFF AND PICK UP AT THE STATION, PROCEED ALONG THE
SAME ROAD AT HAPPY WANDERERS CARAVAN PARK CIRCLE, DROP OFF AND PICK UP PASSENGERS, TURN BACK ALONG STATION ROAD, TURN
RIGHT INTO R102, DROP OFF AND PICK UP AT ABRAMS FARM, TURN OFF, PROCEED ALONG R102, DROP OFF AND PICK UP AT ELLINGHAM ESTATE
HOLIDAY RESORT, PROCEED, DROP OFF AND PICK UP AT HALFWAY SERVICE STATION, PROCEED RIGHT INTO R612, PROCEED STRAIGHT TO PARK
RYNIE STATION, DROP OFF AND PICK UP PASSENGERS

RETURN JOURNEY)
DEPART FROM PARK RYNIE STATION, TURN LEFT INTO R612, DROP OFF AND PICK UP PASSENGERS, AT PARK RYNIE SERVICE STATION, TURN LEFT
INTO R102, DROP OFF AND PICK UP PASSENGERS AT ABRAMS FARMS, PROCEED ALONG R102, DROP OFF AND PICK UP PASSENGERS AT KELSO
STATION ROAD, TURN OFF PROCEED ALONG R102, DROP OFF AND PICK UP PASSENGERS AT THE CLINIC SHELTER, DROP OFF AND PICK UP
PASSENGERS AT PENNINGTON TEA GARDENS, TURN OFF, PROCEED, TURN RIGHT INTO D13 ROAD, DROP OFF AND PICK UP PASSENGERS AT
NKOMBO POINT, PROCEED ALONG D13 ROAD, AT INTERSECTION, TURN RIGHT INTO SEZELA ESPERANZA ROAD, TURN RIGHT AGAIN INTO OLD MAIN
ROAD UMZINTO AND TURN RIGHT INTO UMZINTO TAXI RANK



LGKZNG18-2021-SEP REGION: ALL

1) Application Number: APP0132058

3) Applicant: CZP MKHIZE ID NO. 7211080734086

Association: MOLWENI WYEBANK TAXI ASSOCIATION

5) Existing Licence Holder: CN MKHIZE

ID NO. 6408265436088

2) Gazette Number: LGKZNG18-2021-SEP

4) Applicant Address: P.O. BOX 592 LINKHILLS 3652

6) Existing Licence Holder Address: P O BOX 592

MOLWENI HILLCREST KWA-ZULU NATAL

8) Operating Licence Number: LGKZN1503000041

10) 1 X 15 (SEATED) + 0 (STANDING)

7) Type of application: DECEASED TRANSFER

9) Vehicle Type: MINIBUS11) Region: DURBAN WEST

11) Region: DURBAN WEST

12.1 | 122060522060Y00047572 - MOLWENLTO HILL CREST.

FROM MOLWENI TAXI RANK TURN RIGHT TO INANDA ROAD AND TURN LEFT OLD MAIN ROAD (R103) PROCEED TO A TAXI STOP NEAR BUS TOYOTA AND THEN TURN BACK AT ASHLEY DRIVE TO HILLCREST TAXI RANK AND RETURN TO MOLWENI BY THE SAME ROUTE.

12.2 2206O52206PE00047575 - MOLWENLTO WATERFALL

FROM MOLWENI TAXI RANK, TURN RIGHT TO INANDA ROAD AND TURN LEFT TO LINK RD AND THEN TURN RIGHT TO ROCK ROAD AND THEN TURN RIGHT INTO INANDA ROAD AND DRIVE INTO WATERFALL TAXI RANK AND THEN BACK TO MOLWENI TAXI RANK ALONG THE SAME ROUTE.

12.3 2206NE2206BK00047577 - HILLCREST TO PINETOWN.

FROM HILLCREST TAXI RANK LEFT INANDA ROAD, LEFT OLD MAIN ROAD, TURN LEFT TO M13 AND TURN LEFT TO OLD MAIN ROAD AND THEN TURN RIGHT TO ANDERSON ROAD AND INTO ANDERSON ROAD TAXI RANK AND RETURN TO HILLCREST TAXI RANK.

12.4 2206O52206OY00047578 - MOLWENLTO KLOOF

FROM MOLWENI TAXI RANK TURN RIGHT TO INANDA ROAD AND TURN LEFT TO LINK ROAD AND TURN RIGHT INTO BRIDLE ROAD AND PROCEED PAST KRANSKLOOF NATURE RESERVE PROCEED ON KLOOF FALLS ROAD INTO CHURCH ROAD TURN RIGHT INTO OLD MAIN ROAD INTO VILLAGE SHOPPING CENTRE AND RETURN.

12.5 2206O52206LS00047579 - MOLWENI TO DURBAN.

FROM MOLWENI TAXI RANK TURN RIGHT TO INANDA ROAD, LEFT OLD MAIN ROAD THEN TURN LEFT INTO M13 AND LEFT INTO N3 AT PARADISE VALLEY AND PROCEED INTO DURBAN, TURN LEFT INTO BEREA ROAD NORTH, INTO OLD DUTCH ROAD, TURN RIGHT INTO MARKET ROAD, RIGHT INTO UNIVERSITY AVENUE, RIGHT TO LANCERS ROAD, RIGHT INTO WILLS ROAD PROCEED INTO THE ALLOCATED TAXI RANK.

RETURN

FROM WILLS ROAD TAXI RANK, RIGHT INTO WARWICK AVENUE / MARKET ROAD, LEFT INTO WEST STREET, LEFT INTO RUSSEL STREET AND PROCEED DIRECTLY TO THE WESTERN FREEWAY (N3) AND RETURN TO MOLWENI TAXI RANK ALONG THE SAME ROUTE IN THE OPPOSITE DIRECTION.

12.6 2206OZ2206PA00047581 - WYEBANK TO NEW GERMANY - PINETOWN AND RETURN.

FROM WYEBANK TAXI RANK TURN LEFT TO HILLTOP ROAD, AND TURN LEFT INTO CRESCENT THEN TURN RIGHT INTO HILLTOP ROAD, TURN RIGHT INTO WYEBANK ROAD, AND TURN LEFT INTO GLAMIS ROAD, THEN CROSS INTO SANDER ROAD AND TURN LEFT INTO CONVENTRY AVENUE AND LEFT INTO SHEPSTONE ROAD, RIGHT INTO BLASE ROAD AND TURN RIGHT INTO CHELSEA AVENUE AND LEFT INTO ESCOM ROAD, LEFT VALLEY VIEW ROAD, RIGHT INTO LENDER ROAD, LEFT INTO FALCON ROAD, RIGHT INTO TO VOLEK ROAD, THEN PROCEED ON STAPLETON ROAD, RIGHT INTO OLD MAIN ROAD, RIGHT INTO ESCOM ROAD, LEFT INTO SUFFERT STREET, RIGHT INTO MASON STREET, RIGHT INTO OPPENHEIMER STREET, LEFT INTO DEVON ROAD RIGHT INTO OPPENHEIMER STREET, RIGHT INTO BEVISS ROAD, LEFT INTO CHERRY ROAD, LEFT INTO HENWOOD ROAD AND TURN AROUND ON HENWOOD ROAD TO REJOIN CHERRY ROAD, LEFT INTO CHERRY ROAD, LEFT INTO CROMPTON STREET, RIGHT INTO HALIFAX ROAD TO REJOIN CHERRY ROAD, LEFT INTO SCOTT ROAD, LEFT INTO MANORS ROAD, LEFT INTO GLENUGIE ROAD, THEN PROCEED ON MOODIE STREET, RIGHT INTO HILL STREET THEN JOIN ANDERSON ROAD AND RANK AT ANDERSON ROAD TAXI RANK AND RETURN TO WYBANK ALONG THE SAME ROUTE.

12.7 2206OZ2206RK00047582 - WYEBANK TO PINETOWN

8.1 FROM WYEBANK TAXI RANK TURN LEFT TO CIRCLE DRIVE, PROCEED AND TURN RIGHT TO ORCHID AVENUE AND TURN LEFT INTO DAISY LANE AND TURN RIGHT INTO ALMOND AVENUE AND RIGHT INTO ALMOND AVENUE AND ENTER AND TURN RIGHT INTO CIRCLE DRIVE AND RIGHT INTO WYEBANK ROAD, AND TURN RIGHT INTO CIRCLE DRIVE AND RIGHT INTO WYEBANK ROAD, RIGHT INTO MYEBANK ROAD, RIGHT INTO MYEBANK ROAD, RIGHT INTO MYEBANK ROAD, RIGHT INTO MYEBANK ROAD AND TURN RIGHT INTO GORDON PIRRIE CRESCENT AND RIGHT INTO GLAMIS ROAD THEN TURN RIGHT INTO BOSSE STREET AND RIGHT INTO BOHMER ROAD CROSS INTO HIGH STREET, TURN RIGHT INTO CAMPBELL ROAD WHICH BECOMES GLENUGIE ROAD AND TURN RIGHT INTO KINGS ROAD AND LEFT INTO ANDERSON ROAD TAXI RANK AND RETURN BY THE SAME ROUTE TO WYBANK TAXI RANK.

8.2 FROM WYBANK TAXI RANK TURN LEFT INTO UMUNGA ROAD, THEN TURN RIGHT INTO UMDONI CRESCENT AND TURN LEFT INTO UMUNGA ROAD AND LEFT INTO WYBANK ROAD AND RIGHT INTO THUTHUKA DRIVE AND LEFT INTO WYBANK ROAD, THEN LEFT INTO GLAMIS ROAD, TURN RIGHT INTO BOSSE STREET, RIGHT INTO BOHMER ROAD THEN CROSS INTO HIGH SREET AND RIGHT INTO MANORS ROAD AND RIGHT INTO DOONE ROAD, LEFT INTO BEARE DRIVE, CROSS TO JOIN FAIRVIEW CRESCENT AND RIGHT INTO FERNLEIGH ROAD LEFT INTO TYRONE SPY, RIGHT INTO PADFIELD ROAD AND LEFT INTO MANORS ROAD, TURN RIGHT INTO GLENUGIE ROAD AND TURN RIGHT INTO KINGS ROAD AND LEFT INTO ANDERSON ROAD INTO ANDERSON ROAD INTO ANDERSON ROAD TAXI RANK AND RETURN BY THE SAME ROUTE TO WYBANK TAXI RANK.

8.3 FROM WYBANK TAXI RANK TURN RIGHT INTO DAHLIA DRIVE,RIGHT INTO ZAMOKUHLE ROAD AND TURN RIGHT INTO ROCK AND TURN RIGHT INTO WYBANK ROAD,RIGHT INTO MARIEVALE DRIVE AND TURN RIGHT INTO KRANTZVIEW ROAD AND TURN LEFT INTO EDWIN SWALES ROAD AND PROCEED INTO KLOOFLANDS ROAD AND LEFT INTO BUCKINGHAM ROAD AND LEFT INTO EMOLWENI ROAD AND RIGHT INTO DAN PIENAAR ROAD,LEFT INTO DOUGLAS ROAD AND TURN LEFT INTO KLOOF FALLS ROAD AND RIGHT INTO IMPANGELE ROAD,TURN LEFT INTO ABELIA ROAD AND RIGHT INTO CHURCH ROAD,PROCEED TO WILLINGDON AVENUE TURN RIGHT INTO PIONEER ROAD,PROCEED INTO OLD MAIN ROAD, AND TURN LEFT INTO WILLAGE ROAD LEFT INTO M13 AND TURN LEFT INTO OLD MAIN ROAD AND RIGHT INTO ANDERSON ROAD INTO ANDERSON TAXI RANK AND RETURN BY THE SAME ROUTE TO WYBANK TAXI RANK.



GAZETTE LGKZNG18-2021-SEP

REGION: ALL

12.8 2206OZ2206R400049196 - WYEBANK AND WESTMEAD.

FROM WYEBANK TAXI RANK TURN RIGHT INTO FANNIN ROAD, PROCEED TO UMGABABA ROAD AND TURN BACK BY THE SAME ROAD AND TURN RIGHT INTO WYEBANK ROAD, PROCEED TO PIONEER ROAD, TURN LEFT INTO M13 AND RIGHT INTO RICHMOND ROAD, TURN RIGHT TO TRAFFORD ROAD, HILLCLIMB ROAD INTO GOODWOOD ROAD, PROCEED TO P.M.C. GROUP AND RETURN BY THE SAME ROUTE AND TURN RIGHT INTO HILLCLIMB ROAD, TURN LEFT INTO SUKUZA ROAD, TURN RIGHT INTO KYLAMI ROAD, TURN LEFT INTO CIRCUIT ROAD AND TURN LEFT INTO MALCOLM ROAD, TURN RIGHT INTO ALBERT ROAD, TURN LEFT INTO WESTMEAD ROAD AND TURN LEFT INTO RICHMOND ROAD, CROSS INTO OLD MAIN ROAD AND TURN RIGHT INTO ANDERSON ROAD INTO ANDERSON ROAD TAXI RANK AND RETURN TO WYEBANK ALONG THE SAME ROUTE.

12.9 2206OZ21004R00049197 - WYEBANK TO DURBAN.

FROM MOLWENI TAXI RANK PROCEED BY WYBANK ROAD, TURN LEFT INTO GLAMIS ROAD, CROSS TO SANDER ROAD, TURN LEFT INTO CONVENTRY AVENUE, TURN RIGHT INTO SHEPSTONE ROAD, TURN LEFT INTO M13 JOIN N3 TOWARDS DURBAN, LEFT INTO BEREA ROAD NORTH, PROCEED TO JOIN OLD DUTCH ROAD, RIGHT INTO MARKET ROAD, RIGHT INTO UNIVERSITY AVENUE, RIGHT INTO LANCERS LANE, RIGHT INTO WILLS ROAD AND RANK AT WILLS ROAD TAXI RANK.
RETURN ALONG WARWICK AVENUE/MARKET ROAD, LEFT INTO WEST STREET, LEFT INTO RUSSEL STREET AND PROCEED DIRECTLY INTO WESTERN FREEWAY (N3) AND RETURN TO MOLWENI TAXI RANKALONG THE SAME ROUTE IN THE OPPOSITE DIRECTION.

12.10 | 2206RK2206RK00047568 - MOLWENI TO PINETOWN

FROM MOLWENI TAXI RANK TURN RIGHT TO INANDA ROAD AND PROCEED PASS WATERFALL TO HILLCREST THEN TURN LEFT TO OLD MAIN ROAD AND LEFT TO M13 PROCEED AND TURN LEFT INTO OLD MAIN ROAD AND TURN RIGHT TO ANDERSON RD. INTO ANDERSON RD. TAXI RANK AND RETURN TO MOLWENI.

12.11 2206RK2206RK00047569 - MOLWENI TO NEW GERMANY

FROM MOLWENI TAXI RANK TURN RIGHT TO INANDA ROAD PROCEED TURN LEFT OLD MAIN RD. AND TURN LEFT TO M13 AND TURN LEFT TO OLD MAIN ROAD IN PINETOWN AND TURN LEFT TO GLENUGIE RD. AND THEN TURN RIGHT TO LAUTH ROAD AND TURN LEFT TO CROMPTON STREET AND THEN LEFT TO SHEPSTONE RD. TO NEW GERMANY AND TURN AROUND AND RETURN BY THE SAME ROUTE.

12.12 2206RK2206R400047571 - MOLWENI TO WESTMEAD

FROM MOLWENI TAXI RANK TURN RIGHT TO INANDA RD. TURN LEFT OLD MAIN ROAD AND TURN LEFT TO M13 TURN RIGHT TO RICHMOND ROAD LEFT TO TRAFFORD ROAD LEFT TO ALEXANDER ROAD, LEFT ALEXANDER ROAD AND RETURN BY THE SAME ROUTE.



LGKZNG18-2021-SEP REGION: ALL

1) Application Number: APP0132064

3) Applicant: CZP MKHIZE ID NO. 7211080734086

Association: MOLWENI WYEBANK TAXI ASSOCIATION

5) Existing Licence Holder: CN MKHIZE

ID NO. 6408265436088

2) Gazette Number: LGKZNG18-2021-SEP

4) Applicant Address: P.O. BOX592 LINKHILLS 3652

6) Existing Licence Holder Address:

P O BOX 592 MOLWENI HILLCREST KWA-ZULU NATAL

7) Type of application: DECEASED TRANSFER AND NEW OPERATING

LICENCE

10) 1 X 15 (SEATED) + 0 (STANDING)

Operating Licence Number: LGKZN1503000042

9) Vehicle Type: MINIBUS

11) Region: DURBAN WEST

12.1 2206O52206OY00047572 - MOLWENI TO HILLCREST.

FROM MOLWENI TAXI RANK TURN RIGHT TO INANDA ROAD AND TURN LEFT OLD MAIN ROAD (R103) PROCEED TO A TAXI STOP NEAR BUS TOYOTA AND THEN TURN BACK AT ASHLEY DRIVE TO HILLCREST TAXI RANK AND RETURN TO MOLWENI BY THE SAME ROUTE.

8)

12.2 2206O52206PE00047575 - MOLWENI TO WATERFALL.

FROM MOLWENI TAXI RANK, TURN RIGHT TO INANDA ROAD AND TURN LEFT TO LINK RD AND THEN TURN RIGHT TO ROCK ROAD AND THEN TURN RIGHT INTO INANDA ROAD AND DRIVE INTO WATERFALL TAXI RANK AND THEN BACK TO MOLWENI TAXI RANK ALONG THE SAME ROUTE.

12.3 2206O52206LS00047579 - MOLWENI TO DURBAN.

FROM MOLWENI TAXI RANK TURN RIGHT TO INANDA ROAD, LEFT OLD MAIN ROAD THEN TURN LEFT INTO M13 AND LEFT INTO N3 AT PARADISE VALLEY AND PROCEED INTO DURBAN, TURN LEFT INTO BEREA ROAD NORTH, INTO OLD DUTCH ROAD, TURN RIGHT INTO MARKET ROAD, RIGHT INTO UNIVERSITY AVENUE, RIGHT TO LANCERS ROAD, RIGHT INTO WILLS ROAD PROCEED INTO THE ALLOCATED TAXI RANK.

RETURN

FROM WILLS ROAD TAXI RANK, RIGHT INTO WARWICK AVENUE / MARKET ROAD, LEFT INTO WEST STREET, LEFT INTO RUSSEL STREET AND PROCEED DIRECTLY TO THE WESTERN FREEWAY (N3) AND RETURN TO MOLWENI TAXI RANK ALONG THE SAME ROUTE IN THE OPPOSITE DIRECTION.

12.4 2206OZ2206PA00047581 - WYEBANK TO NEW GERMANY - PINETOWN AND RETURN

FROM WYEBANK TAXI RANK TURN LEFT TO HILLTOP ROAD, AND TURN LEFT INTO CRESCENT THEN TURN RIGHT INTO HILLTOP ROAD, TURN RIGHT INTO WYEBANK ROAD, AND TURN LEFT INTO GLAMIS ROAD, THEN CROSS INTO SANDER ROAD AND TURN LEFT INTO CONVENTRY AVENUE AND LEFT INTO SHEPSTONE ROAD, RIGHT INTO BLASE ROAD AND TURN RIGHT INTO CHELSEA AVENUE AND LEFT INTO ESCOM ROAD, LEFT VALLEY VIEW ROAD, RIGHT INTO LENNER ROAD, LEFT INTO FALCON ROAD, RIGHT INTO ODEN STAPLETON ROAD, RIGHT INTO ODEN STAPLETON ROAD, RIGHT INTO OPPENHEIMER STREET, LEFT INTO DEVON ROAD RIGHT INTO OPPENHEIMER STREET, LEFT INTO DEVON ROAD RIGHT INTO OPPENHEIMER STREET, RIGHT INTO BEVISS ROAD, LEFT INTO CHERRY ROAD, LEFT INTO HENWOOD ROAD AND TURN AROUND ON HENWOOD ROAD TO REJOIN CHERRY ROAD, LEFT INTO CROMPTON STREET, RIGHT INTO HALIFAX ROAD TO REJOIN CROMPTON STREET ALONG CROMPTON STREET, RIGHT INTO SCOTT ROAD, LEFT INTO MANORS ROAD, LEFT INTO GLENUGIE ROAD, THEN PROCEED ON MOODIE STREET, RIGHT INTO HILL STREET THEN JOIN ANDERSON ROAD AND RANK AT ANDERSON ROAD TAXI RANK AND RETURN TO WYBANK ALONG THE SAME ROUTE.

12.5 2206OZ2206RK00047582 - WYEBANK TO PINETOWN

8.1 FROM WYEBANK TAXI RANK TURN LEFT TO CIRCLE DRIVE, PROCEED AND TURN RIGHT TO ORCHID AVENUE AND TURN LEFT INTO DAISY LANE
AND TURN RIGHT INTO ALMOND AVENUE AND RIGHT INTO ALOE AVENUE AND LEFT INTO CHERRY ROAD, AND TURN RIGHT INTO CIRCLE DRIVE AND
RIGHT INTO WYEBANK ROAD AND TURN RIGHT INTO THUTHUKA DRIVE AND LEFT INTO WYEBANK ROAD, RIGHT INTO UMUNGA ROAD, LEFT UMUNGA
ROAD RIGHT MODNI CRESCENT, LEFT UMUNGA ROAD, RIGHT WYBANK ROAD THEN TURN LEFT INTO GLAMIS ROAD AND TURN RIGHT INTO GORDON
PIRRIE CRESCENT AND RIGHT INTO GLAMIS ROAD THEN TURN RIGHT INTO BOSSE STREET AND RIGHT INTO BOHMER ROAD CROSS INTO HIGH
STREET, TURN RIGHT INTO CAMPBELL ROAD WHICH BECOMES GLENUGIE ROAD AND TURN RIGHT INTO KINGS ROAD AND LEFT INTO ANDERSON
ROAD INTO ANDERSON ROAD TAXI RANK AND RETURN BY THE SAME ROUTE TO WYBANK TAXI RANK.

8.2 FROM WYBANK TAXI RANK TURN LEFT INTO UMUNGA ROAD, THEN TURN RIGHT INTO UMDONI CRESCENT AND TURN LEFT INTO UMUNGA ROAD AND LEFT INTO WYBANK ROAD AND RIGHT INTO THUTHUKA DRIVE AND LEFT INTO WYBANK ROAD, THEN LEFT INTO GLAMIS ROAD, TURN RIGHT INTO BOSSE STREET, RIGHT INTO BOHMER ROAD THEN CROSS INTO HIGH SREET AND RIGHT INTO MANORS ROAD AND RIGHT INTO DOONE ROAD, LEFT INTO BEARE DRIVE, CROSS TO JOIN FAIRVIEW CRESCENT AND RIGHT INTO FERNLEIGH ROAD LEFT INTO TYRONE SPY, RIGHT INTO PADFIELD ROAD AND LEFT INTO MANORS ROAD, TURN RIGHT INTO GLENUGIE ROAD AND TURN RIGHT INTO KINGS ROAD AND LEFT INTO ANDERSON ROAD INTO ANDERSON ROAD TAXI RANK AND RETURN BY THE SAME ROUTE TO WYBANK TAXI RANK.

8.3 FROM WYBANK TAXI RANK TURN RIGHT INTO DAHLIA DRIVE,RIGHT INTO ZAMOKUHLE ROAD AND TURN RIGHT INTO ROCK AND TURN RIGHT INTO WYBANK ROAD,RIGHT INTO MARIEVALE DRIVE AND TURN RIGHT INTO KRANTZVIEW ROAD AND TURN LEFT INTO EDWIN SWALES ROAD AND PROCEED INTO KLOOFLANDS ROAD AND LEFT INTO BUCKINGHAM ROAD AND LEFT INTO EMOLWENI ROAD AND RIGHT INTO DAN PIENAAR ROAD,LEFT INTO DOUGLAS ROAD AND TURN LEFT INTO KLOOF FALLS ROAD AND RIGHT INTO IMPANGELE ROAD,TURN LEFT INTO ABELIA ROAD AND RIGHT INTO CHURCH ROAD,PROCEED TO WILLINGDON AVENUE TURN RIGHT INTO PIONEER ROAD,PROCEED INTO OLD MAIN ROAD,AND TURN LEFT INTO NITO WILLINGDON AVENUE TURN RIGHT INTO ANDERSON ROAD INTO ANDERSON TAXI RANK AND RETURN BY THE SAME ROUTE TO WYBANK TAXI RANK.

12.6 2206OZ2206R400049196 - WYEBANK AND WESTMEAD.

FROM WYEBANK TAXI RANK TURN RIGHT INTO FANNIN ROAD, PROCEED TO UMGABABA ROAD AND TURN BACK BY THE SAME ROAD AND TURN RIGHT INTO WYEBANK ROAD, PROCEED TO PIONEER ROAD, TURN LEFT INTO M13 AND RIGHT INTO RICHMOND ROAD, TURN RIGHT TO TRAFFORD ROAD, HILLCLIMB ROAD INTO GOODWOOD ROAD, PROCEED TO P.M.C. GROUP AND RETURN BY THE SAME ROUTE AND TURN RIGHT INTO HILLCLIMB ROAD, TURN LEFT INTO SUKUZA ROAD, TURN RIGHT INTO KYLAMI ROAD, TURN LEFT INTO CIRCUIT ROAD AND TURN LEFT INTO MALCOM ROAD, TURN RIGHT INTO ALBERT ROAD, TURN LEFT INTO WESTMEAD ROAD AND TURN LEFT INTO RICHMOND ROAD, CROSS INTO OLD MAIN ROAD AND TURN RIGHT INTO ANDERSON ROAD INTO ANDERSON ROAD TAXI RANK AND RETURN TO WYEBANK ALONG THE SAME ROUTE.



GAZETTE LGKZNG18-2021-SEP

REGION: ALL

12.7	2206OZ21004R00049197 - WYEBANK TO DURBAN. FROM MOLWENI TAXI RANK PROCEED BY WYBANK ROAD, TURN LEFT INTO GLAMIS ROAD, CROSS TO SANDER ROAD, TURN LEFT INTO CONVENTRY AVENUE, TURN RIGHT INTO SHEPSTONE ROAD, TURN LEFT INTO OLD MAIN ROAD, TURN RIGHT INTO STAPLETON ROAD, LEFT INTO M13 JOIN N3 TOWARDS DURBAN, LEFT INTO BEREA ROAD NORTH, PROCEED TO JOIN OLD DUTCH ROAD, RIGHT INTO MARKET ROAD, RIGHT INTO UNIVERSITY AVENUE, RIGHT INTO LANCERS LANE, RIGHT INTO WILLS ROAD AND RANK AT WILLS ROAD TAXI RANK. RETURN ALONG WARWICK AVENUE/MARKET ROAD, LEFT INTO WEST STREET, LEFT INTO RUSSEL STREET AND PROCEED DIRECTLY INTO WESTERN FREEWAY, (N3) AND RETURN TO MOLWEN! TAXI RANKALONG THE SAME ROUTE IN THE OPPOSITE DIRECTION.
12.8	2206RK2206RK00047568 - MOLWENI TO PINETOWN FROM MOLWENI TAXI RANK TURN RIGHT TO INANDA ROAD AND PROCEED PASS WATERFALL TO HILLCREST THEN TURN LEFT TO OLD MAIN ROAD AND LEFT TO M13 PROCEED AND TURN LEFT INTO OLD MAIN ROAD AND TURN RIGHT TO ANDERSON RD. INTO ANDERSON RD. TAXI RANK AND RETURN TO MOLWENI.
12.9	2206RK2206RK00047569 - MOLWENI TO NEW GERMANY FROM MOLWENI TAXI RANK TURN RIGHT TO INANDA ROAD PROCEED TURN LEFT OLD MAIN RD. AND TURN LEFT TO M13 AND TURN LEFT TO OLD MAIN ROAD IN PINETOWN AND TURN LEFT TO GLENUGIE RD. AND THEN TURN RIGHT TO LAUTH ROAD AND TURN LEFT TO CROMPTON STREET AND THEN LEFT TO SHEPSTONE RD. TO NEW GERMANY AND TURN AROUND AND RETURN BY THE SAME ROUTE.
12.10	2206RK2206R400047571 - MOLWENI TO WESTMEAD. FROM MOLWENI TAXI RANK TURN RIGHT TO INANDA RD. TURN LEFT OLD MAIN ROAD AND TURN LEFT TO M13 TURN RIGHT TO RICHMOND ROAD LEFT TO TRAFFORD ROAD LEFT TO ALEXANDER ROAD, LEFT ALEXANDER ROAD AND RETURN BY THE SAME ROUTE.

LGKZNG18-2021-SEP **REGION: ALL**

Application Number: APP0132067 1)

Applicant: □ MARINPINE TRANSPORT(PTY) LTD 3) ID NO. 1970/014849/07 Association: NOT AVAILABLE

Existing Licence Holder: NOT APPLICABLE **ID NO.** NOT APPLICABLE 5)

Type of application: NEW OPERATING LICENCE 7)

9) Vehicle Type: BUS

Region: ETHEKWENI AND ILEMBE 11)

Gazette Number: LGKZNG18-2021-SEP 2)

Applicant Address: 4) PO BOX 386 PINETOWN 3600

Existing Licence Holder Address: 6) NOT APPLICABLE

8) Operating Licence Number: 1281355 1 X 36+ (SEATED) + 0 (STANDING) 10)

KZPRERC2780468 - PERSONS AND THEIR PERSONAL EFFECTS:

FROM DESAI STORE. UMLAAS TO PINETOWN HILL STREET BUS RANK AND NEW GERMANY INDUSTRIAL AREA VIA MARIANNHILL STATION. MARIANNHILL HOSPITAL, MARIANNHILL ROAD, RICHMOND ROAD, OLD MAIN ROAD, ANDERSON ROAD, HILL STREET BUS RANK, MOODIE STREET, OLD MAIN ROAD, CROMPTON STREET, SHEPSTONE ROAD, CHELSEA AVENUE, RICHMOND AVENUE, PINESIDE ROAD, ESCOM ROAD, OPPENHEIMER STREET, MASON STREET, OLD MAIN ROAD, ANDERSON ROAD TO HILL STREET BUS RANK AND RETURN VIA THE SAME ROUTE TO OUTER TERMINAL POINTS.

ALTERNATIVELY

ARTERINATIVELY.

FROM DESAI STORE (UMLAAS) TO PINETOWN (HILL STREET BUS RANK) AND NEW GERMANY INDUSTRIAL AREA VIA MARIANNHILL STATION
MARIANNHILL. HOSPITAL, MARIANNHILL ROAD, WESTMEAD ROAD, CIRCUIT ROAD, CLARK ROAD, MOSS ROAD, ALEXANDER ROAD, TRAFFORD ROAD,
GILLITTS ROAD, AND THE NORMAL ROUTE TO PINETOWN/ NEW GERMANY AND RETURN TO OUTER TERMINAL POINTS.

FROM INTAKE TO PINETOWN HILL STREET BUS RANK AND NEW GERMANY INDUSTRIAL AREA VIA KLAARWATER ROAD. ROAD MR85. MARIANNHILL STATION, MARIANNHILL HOSPITAL, MARIANNHILL ROAD, RICHMOND ROAD, OLD ROAD, ANDERSON ROAD, HILL STREET BUS RANK, MODDIE STREET, OLD MAIN ROAD, CROMPTON STREET, SHEPSTONE ROAD, BLAZE ROAD. CHELSEA AVENUE, RICHMOND AVENUE. PINESIDE ROAD, ESCOM ROAD, OPPENHEIMER STREET, MASON STREET, OLD MAIN ROAD, ANDERSON ROAD TO HILL STREET BUS RANK AND RETURN TO OUTER TERMINAL

ALTERNATIVELY
FROM INTAKE TO PINETOWN (HILL STREET BUS RANK) AND NEW GERMANY INDUSTRIAL AREA, VIA KLAARWATER ROAD, ROAD MR85, MARIANNHILL
STATION, MARIANNHILL HOSPITAL, MARIANNHILL ROAD, WESTMEAD ROAD, CIRCUIT ROAD, CLARK ROAD, MOSS ROAD, ALEXANDER ROAD,
TRAFFORD ROAD, GILLITTS ROAD AND THE NORMAL ROUTE TO PINETOWN/ NEW GERMANY AND RETURN TO OUTER TERMINALS POINTS. ROUTE 3

FROM MOTALA STORE TO PINETOWN AND NEW GERMANY LNDUSTRIAL AREA VIA UNNAMED ROADS INTAKE ROAD, KLAARWATER ROAD, ROAD
MR85, MARIANNHILL STATION, MARIANNHILL HOSPITAL, MARIANNHILL ROAD, RICHMOND ROAD, 014 MAIN ROAD, ANDERSON ROAD, HILL STREET
BUS RANK, MOODIE STREET, OLD MAIN ROAD, CROMPTON STREET, SHEPSTONE ROAD, BLAZE ROAD, CHELSEA AVENUE, RICHMOND ROAD,
PINESIDE ROAD, ESCOM ROAD, OPPENHEIMER STREET, MASON ROAD, OLD MAIN ROAD, ANDERSON ROAD TO HILL STREET BUS RANK AND RETURN TO OUTER TERMINAL POINTS.

TO OUTER TERMINAL POINTS.
ALTERNATIVELY
FROM MOTALA STORE TO PINETOWN AND NEW GERMANY INDUSTRIAL AREA, VIA UNNAMED ROAD, INTAKE ROAD, KLAARWATER ROAD. ROAD MR85,
MARIANNHILL STATION, MARIANNHILL HOSPITAL, MARIANNHILL ROAD, WESTMEAD ROAD, CIRCUIT ROAD, CLARK ROAD, MOSS ROAD. ALEXANDER
ROAD, TRAFFORD ROAD, GILLITTS ROAD AND THE NORMAL ROUTE TO PINETOWN / NEW GERMANY AND RETURN TO OUTER TERMINAL POINTS.

ROUTE 4
FROM KLAARWATER STATION TO PINETOWN (HILL STREET BUS RANK), AND NEW GERRMANY INDUSTRIAL AREA VIA MARIANNHILL HOSPITAL,
MARIANNHILL ROAD, RICHMOND ROAD, OLD MAIN ROAD, ANDERSON ROAD, HILL STREET BUS RANK, MOODIE STREET, OLD MAIN ROAD, CROMPTON
STREET, SHEPSTONE ROAD, BLAZE ROAD, CHELSEA AVENUE, RICHMOND AVENUE, PINESIDE ROAD, ESCOM ROAD, OPPENHEIMER STREET, MASON ROAD, OLD MAIN ROAD, ANDERSON ROAD, HILL STREET BUS RANK AND RETURN TO OUTER TERMINAL POINTS.

ROAD, OLD MAIN ROAD, ANDERSON ROAD, HILL STREET BUS HANK AND HEIDRIN TO GOTETT TETRINITY. TO STREET. STATE OF THE TOWN TO PINETOWN (HILL STREET BUS HANK) AND NEW GERMANY INDUSTRIAL AREA, VIA MARIANNHILL HOSPITAL, MARIANNHILL ROAD, RICHMOND ROAD, OLD MAIN ROAD, ANDERSON ROAD, HILL STREET BUS RANK, STREET, OLD MAIN ROAD, CROMPTON STREET, SHEPSTONE ROAD, BLAZE ROAD, CHELSEA AVENUE, RICHMOND AVENUE, ROAD, ESCOM ROAD, OPPENHEIMER STREET, MASON ROAD, OLD MAIN ROAD, ANDERSON ROAD TO HILL STREET BUS RANK, RETURN TO OUTER TERMINAL POINTS.
ALTERNATIVELY
VIA MARIANNHILL HOSPITAL, MARIANNHILL ROAD, WESTMEAD ROAD, CIRCUIT ROAD, CLARK ROAD, MOSS ROAD, ALEXANDER ROAD, TRAFFORD ROAD, GILLITTS ROAD, AND THE NORMAL ROUTE TO PINETOWN/ NEW GERMANY AND RETURN TO OUTER TERMINAL.

BOLITE 6

FROM UMLAAS (DESAI STORE) TO LEICESTER ROAD, MOBEN I VIA MARIANNHILL, ROAD MR 85, UNNAMED ROAD, STREET, ROAD 110I, ROAD 934, ROAD 917, HIGGINSON HIGHWAY, GRIMSBY ROAD, LEICESTER ROAD, AND RETURN TO CORNER TERMINAL POINTS. MOBENI TO PINETOWN AND NEW GERMANY

FROM CORNER OF SOLITH COAST BOAD AND GRIMSBY ROAD ALONG GRIMSBY BOAD HIGGINSON HIGHWAY VIA ALL SLIPWAYS ALONG HIGGINSON FIGURE CONSTRUCTION AND GRINNEST ROAD ACTIONS GRINNEST ROAD, INTEGRISSON INGUINED INTEGRISSON ALL SLEWARTS ALLONG RIGHINOUN HIGHWAY OFF RAMP INTO ARENA PARK DRIVE, RIGHT INTO MOORCROSS DRIVE, RIGHT INTO CROSSMOOR ROAD, GRANADA STREET, KLARWATER ROAD, INTO HANS DETTMAN HIGHWAY, RIGHT ONTO (M1) HIGGINSON HIGHWAY, (M1) MARIANNHILL ROAD, RICHMOND ROAD, OLD MAIN ROAD, ANDERSON ROAD, STANFIELD LANE INTO HILL STREET BUS RANK, HILL STREET, ANDERSON ROAD, OLD MAIN ROAD, CROMPTON, SHEPSTONE ROAD, OTTO VOLÉK ROAD, OLD MAIN ROAD, ANDERSON ROAD, STANFIELD LANÉ INTO HILL STREET.

HILL STREET, ANDERSON ROAD, OLD MAIN ROAD, RICHMOND ROAD, MARIANNHILL ROAD, (M1) HIGGINSON HIGHWAY, (M1) HANS DETTMAN, KLAARWATER ROAD, GRANADA STREET, CROSSMOOR DRIVE, MOORTON DRIVE, CLINIC ROAD, HIGGINSON HIGHWAY, GRIMSBY ROAD. **ROUTE 7**

FROM ST, MARY'S HOSPITAL TO PINETOWN (HILL STREET BUS RANK) VIA MARIANNHILL ROAD, RICHMOND ROAD, OLD MAIN ROAD, ANDERSON ROAD, HILL STREET BUS RANK AND RETURN VIA MOODIE STREET TO OUTER TERMINAL POINTS.

ROOTE FROM MARIANNRIDGE TOWNSHIP TO DURBAN (VICTORIA STREET BUS RANK) VIA MARIANNHILL ROAD, ROAD MR 85, HIGGINSON HIGHWAY, GRIMSBY ROAD, SOUTH COAST ROAD, SARNIA ROAD, UMBILO ROAD, SYDNEY ROAD, WARWICK AVENUE, VICTORIA STREET BUS RANK.

RETURN VICTORIA STREET BUS RANK, WARWICK AVENUE, WILLIAMS ROAD, CANBERRA ROAD, SYDNEY ROAD, UMBILO ROAD, ROAD, SOUTH COAST ROAD, GRIMSBY ROAD, HIGGINSON HIGHWAY, ROAD MR 85, MARIANNRIDGE TOWNSHIP.

PERSONS AND THEIR PERSONAL EFFECTS.

FEROM MARIANNRIDGE TOWNSHIP TO DURBAN (WINTERTON WALK BUS RANK) VIA MARIANNHILL ROAD, ST. MARY'S HOSPITAL, MARIANNHILL ROAD, RICHMOND ROAD, OLD MAIN ROAD, KIRK ROAD, NATIONAL ROAD N3, WESTERN FREEWAY, AND RETURN VIA MANSFIELD ROAD, CENTENARY ROAD, MARKET ROAD, LEOPOLD STREET, BEREA ROAD, OFF RAMP INTO RICHMOND ROAD, SWANFIELD ROAD, DER SANGROUND ROAD, OFF RAMP INTO RICHMOND ROAD, SWANFIELD ROAD, BERS RANK, GILLITTS ROAD, RICHMOND ROAD, SWANFIELD ROAD, BERS RANK, GILLITTS ROAD, RICHMOND ROAD, SWANFIELD ROAD, BERS RANK, GILLITTS ROAD, RICHMOND ROAD, MARIANNHILL ROAD, ST. MARY'S HOSPITAL, MARIANNHILL ROAD INTO MARIANNRIDGE TOWNSHIP

MARIAMATIDGE 1970/01 : ROUTE 10 PERSONS AND THEIR PERSONAL EFFECTS 1 (A) FROM UMLAAS (DESAI STORE) TO PINETOWN AND NEW GERMANY INDUSTRIAL AREAS VIA MARIANNHILL STATION, MARIANNHILL HOSPITAL,



LGKZNG18-2021-SEP

REGION: ALL

MARIANNHILL ROAD, RICHMOND ROAD, OLD MAIN ROAD, GLENUGIE ROAD, LAUTH ROAD, CROMPTON STREET, SHEPSTONE ROAD, BLAZE ROAD,

MARIANNHILL ROAD, RICHMOND ROAD, OLD MAIN ROAD, GLENUGIE ROAD, LAUTH ROAD, CROMPTON STREET, SHEPSTONE ROAD, BLAZE ROAD, CHELSEA AVENUE, RICHMOND AVENUE, VALLEY VIEW ROAD, RICHMOND AVENUE, ESCOM ROAD, HENDERSON ROAD, OPPENHEIMER STREET, MASON ROAD, OLD MAIN ROAD AND RETURN TO OUTER TERMINAL POINTS.

1 (B) FROM UMLAAS STORE TO PINETOWN VIA MARIANNHILL STATION, MARIANNHILL HOSPITAL, MARIANNHILL ROAD, RICHMOND ROAD, OLD MAIN ROAD, GLENUGIE ROAD, KINGS ROAD, ANDERSON ROAD, OLD MAIN ROAD AND RETURN TO OUTER TERMINAL POINTS.
2 (A) FROM INTAKE TO PINETOWN AND NEW GERMANY INDUSTRIAL AREAS VIA KLAARWATER ROAD, ROAD MR 85, MARIANNHILL STATION.
MARIANNHILL HOSPITAL, MARIANNHILL ROAD, OLD MAIN ROAD, GLENUGIE ROAD, LAUTH ROAD, CROMPTON STREET, SHEPSTONE ROAD, BLAZE ROAD, CHELSEA AVENUE, RICHMOND AVENUE, VALLEY VIEW ROAD, RICHMOND AVENUE, ESCOM ROAD, HENDERSON ROAD, OPPENHEIMER STREET, MASON ROAD, OLD MAIN ROAD AND RETURN TO OUTER TERMINAL POINTS.
2 (B) FROM INTAKE TO PINETOWN VIA KLAARWATER ROAD, ROAD MR 85, MARIANNHILL STATION, MARIANNHILL HOSPITAL, MARIANNHILL ROAD, RICHMOND ROAD, OLD MAIN ROAD, GLENUGIE ROAD, KINGS ROAD, ANDERSON ROAD, OLD MAIN ROAD AND RETURN TO OUTER TERMINAL POINTS.
3 (A) FROM MOTALA STORE TO PINETOWN AND NEW GERMANY INDUSTRIA L AREAS VIA UNNAMED ROAD, LINTAKE ROAD, KLAARWATER ROAD, ROAD, MR 85, MARIANNHILL STATION, MARIANNHILL HOSPITAL, MARIANNHILL HOSPITAL, MARIANNHILL HOSPITAL, MARIANNHILL HOSPITAL, MARIANNHILL HOSPITAL, MARIANNHILL HOSPITAL, MARIANNHILL STATION, MARIANNHILL STATION, MARIANNHILL HOSPITAL, MARIANNHILL STATION, MARIANNHILL STATION, MARIANNHILL HOSPITAL, MARIANNHILL ROAD, CHOMPON STREET, SHEPSTONE ROAD, BLAZE ROAD, CHELSEA AVENUE, RICHMOND ROAD, OLD MAIN ROAD, CIEDMIGE ROAD, LAUTH ROAD, CROMPTON STREET, SHEPSTONE ROAD, BLAZE ROAD, CHELSEA AVENUE, RICHMOND ROAD, OLD MAIN ROAD, RICHMOND AVENUE, ESCOM ROAD, HENDERSON ROAD, OPPENHEIMER STREET, MASON ROAD, OLD MAIN ROAD, AND RETURN TO OUTER TERMINAL POINTS.
1 (B) FROM MOTALA STORE TO PINETOWN VIA UNNAMED ROAD, NITAKE ROAD, ROAD RA BS, MARIA

ROUTE 11

PERSONS AND THEIR PERSONAL EFFECTS

MARIANNHILL TOWNSHIP TO PINETOWN (HILL STREET BUS RANK) AND NEW GERMANY INDUSTRIAL AREA VIA UNNAMED ROAD, MARIANNHILL HOSPITAL, MARIANNHILL ROAD, RICHMOND ROAD, MAIN ROAD, CROMPTON SHEPSTONE ROAD, BLAZE ROAD, CHELSEA AVENUE, RICHMOND AVENUE, PINESIDE ROAD, ESCOM ROAD, OPPENHEIMER STREET, MASON ROAD, OLD MAIN ROAD, ANDERSON ROAD TO HILL STREET BUS RANK AND RETURN.

ROUTE 12

MARIANNRIDGE TOWNSHIP TO DURBAN (I) INWARDS

TROM TERMINAL POINT IN NEPTUNE DRIVE AT MERCURY CRESCENT, THEN LEFT ALONG MERCURY CRESCENT, RIGHT INTO NEPTUNE DRIVE, LEFT INTO MILKY WAY, RIGHT INTO CENTRAL DRIVE, LEFT INTO CARINA ROAD, RIGHT INTO GEMINI WAY, LEFT INTO MILKY WAY, CROSS OVER RICHMOND ROAD, OLD RICHMOND ROAD, CROSS OVER 455, OLD RICHMOND ROAD, SARNIA ROAD, R610, N2, N3, WESTERN FREEWAY, RAMSEY AVENUE, BEREA ROAD NORTH, OLD DUTCH ROAD, ALICE STREET, CENTENARY ROAD, MANSFIELD ROAD TO WINTERTON WALK BUS RANK. (I I) ALTERNATIVELY

(II) ALTERNATIVELY
AS PER ROUTE (I) ABOVE TO GEMINI WAY, THEN MILKY WAY, CROSS OVER RICHMOND ROAD, OLD RICHMOND ROAD, MR 455, R610, THENCE AS PER ROUTE (I) TO TERMINAL POINT AT WINTERTON WALK BUS RANK.

(III) OUTWARDS

WINTERTON WALK BUS RANK, MANSFIELD ROAD, CENTENARY ROAD, MARKET ROAD, LEOPOLD STREET, CANONGATE ROAD, BEREA ROAD SOUTH, WESTERN FREEWAY, N3, N2, R610, SARNIA ROAD, OLD RICHMOND ROAD, CROSS OVER RICHMOND ROAD, MILKY WAY, RIGHT INTO GEMINI WAY, LEFT INTO CARINA ROAD, RIGHT INTO CENTRAL DRIVE, LEFT INTO MILKY WAY, RIGHT INTO NEPTUNE DRIVE, RIGHT INTO MERCURY CRESCENT TO TERMINAL POINT IN NEPTUNE DRIVE AT MERCURY CRESCENT.

(IV) ALTERNATIVELY
AS PER ROUTE (III) ABOVE TO R610, THEN MR 455, OLD RICHMOND ROAD, CROSS OVER RICHMOND ROAD, MILKY WAY, THENCE AS PER ROUTE (III) TO TERMINAL POINT IN NEPTUNE DRIVE AT MERCURY CRESCENT.

TO TERMINAL POINT IN NEPTUNE DRIVE AT MERCURY CRESCENT.

ROUTE 13
PERSONS AND THEIR PERSONAL EFFECTS
FROM CUTSHWAYO'S KRAAL ADJOINING JOE BHANA'S FARM TO NEW GERMANY
FROM CUTSHWAYO'S KRAAL ADJOINING JOE BHANAS FARM ALONG MR 518, 468, 85 MARIANNHILL ROAD, TURN LEFT INTO MONASTERY/ ST. MARY'S
JUNCTION AND TRAVEL ALONG OLD MR 85 MARIANNHILL ROAD UNTIL WE REACH THE MONASTERY/ ST. MARY'S BUS STOP, MAKE U TURN AND
TRAVEL ALONG OLD MR 85, MARIANNHILL ROAD, AT THE T JUNCTION TURN LEFT INTO MARIANNHILL ROAD, WESTMEAD ROAD, CIRCUIT ROAD,
CLARK ROAD, ALEXNNDER ROAD, RICHMOND ROAD, SWANFIELD ROAD, AUBREY ROAD.

MARIANNRDGE TO PINETOWN AND NEW GERMANY

INWARUS
FROM TERMINAL POINT IN NEPTUNE DRIVE AT MERCURY CRESCENT THEN LEFT ALONG MERCURY CRESCENT, RIGHT INTO NEPTUNE DRIVE, LEFT
INTO MILKY WAY, RIGHT INTO CENTRAL DRIVE, LEFT INTO CARINA ROAD, RIGHT INTO GEMINI WAY, LEFT INTO MILKY WAY, LEFT INTO MARIANNHILL
ROAD, RICHMOND ROAD, OLD MAIN ROAD, ANDERSON ROAD, STANFIELD LANG, TITO HILL BUS RANK, INTO HILL STREET, ANDERSON ROAD, OLD
MAIN ROAD, GLENUGIE ROAD, LAUTH ROAD, CROMPTON STREET, SHEPSTONE ROAD, OTTO VOLEK ROAD, VALLEY VIEW ROAD, ESCOM ROAD, CHELSEA AVENUE, BLASE ROAD, TO TERMINUS AT NOTEX FACTORY.

OU WARDS
FROM NOTEX FACTORY IN BLASE ROAD, ALONG BLASE ROAD, CHELSEA AVENUE, ESCOM ROAD, VALLEY VIEW ROAD, OTTO VOLEK ROAD,
SHEPSTONE ROAD, CROMPTON STREET, LAUTH ROAD, GLENUGIE ROAD, OLD MAIN ROAD, ANDERSON ROAD, STANFORD LANE, INTO HILL STREET
BUS RANK, INTO HILL STREET, ANDERSON ROAD, OLD MAIN ROAD, RICHMOND ROAD, MARIANNHILL ROAD, MILKY WAY, LEFT INTO GEMINI WAY,
LEFT INTO CARINA WAY, RIGHT INTO CENTRAL DRIVE, LEFT INTO MILKY WAY, RIGHT INTO NEPTUNE DRIVE, RIGHT INTO MERCURY CRESCENT TO
TERMINAL POINT IN NEPTUNE DRIVE IT MERCURY CRESCENT.

ROUTE 15

MARIANNRIDGE TOWNSHIP TO DURBAN (WINTERTON ROAD BUS RANK)
FROM THE CORNER OF NEPTUNE DRIVE AND MERCURY CRESCENT ALONG MERCURY CRESCENT, NEPTUNE DRIVE, MILKY WAY, MARIANNHILL
ROAD, RICHMOND ROAD, SWANFIELD ROAD, AUBREY ROAD, GILLITTS ROAD INTO SURPRISE FARM BUS RANK (BIERS RANK) SWANFIELD,
RICHMOND ROAD, OLD MAIN ROAD, ANDERSON ROAD, STANFIELD LANE INTO PINETOWN HILL STREET BUS RANK THEN ALONG HILL STREET,
ANDERSON ROAD, OLD MAIN ROAD, STAPLETON ROAD, GLIDE ON N3, R 103, JAN SMUTS HIGHWAY, BRICKFIELD ROAD, TILLS CRESCENT, GLIDE ON
N3 (WESTERN FREEWAY) RAMSEY AVENUE, BERBEA ROAD, OLD DUTCH ROAD, CENTENAR Y ROAD, MANSFIELD ROAD, TO WINTERTON ROAD BUS
RANK, AND RETURN FROM WINTERTON ROAD BUS RANK ALONG MANSFIELD ROAD, CENTENARY ROAD, MARKET ROAD, LEOPOLD STREET,
CANONGATE ROAD, N3, (WESTERN FREEWAY), OFF RAMP INTO BRICKFIELD ROAD, JAN SMUTS HIGHWAY, R 103, GLIDE OFF INTO UNNAMED ROAD
LEADING TO STAPLETON ROAD, OLD MAIN ROAD, ANDERSON ROAD, OLD MAIN ROAD, SWANFIELD LANE, INTO PINETOWN HILL STREET BUS RANK
THEN ALONG HILL STREET, ANDERSON ROAD, SWANFIELD ROAD, AUBREY ROAD, GILLITTS ROAD, INTO SURPRISE FARM BUS RANK (BIERS RANK),
SWANFIELD ROAD, RICHMOND ROAD, MARIANNHILL ROAD, MILKY WAY, NEPTUNE DRIVE, TO THE TERMINUS AT THE COMER OF NEPTUNE DRIVE AND
MERCURY CRESCENT.
ROUTE 16

PERSONS AND THEIR PERSONAL EFFECTS

PERSONS AND THEIR PERSONAL EFFECTS
FROM TERMINAL POINT TO NEPTUNE DRIVE AT MERCURY CRESCENT THEN LEFT ALONG MERCURY CRESCENT, RIGHT INTO NEPTUNE DRIVE, LEFT
INTO MILKY WAY, RIGHT INTO CENTRA L DRIVE, LEFT INTO CARINA ROAD, RIGHT INTO GEMINI WAY, LEFT INTO MIIKY WAY, LEFT INTO MARIANNHILL
ROAD, RICHMOND ROAD, OLD MAIN ROAD, ANDERSON ROAD, STANFIELD LANE, INTO HILL STREET BUS RANK, INTO HILL STREET, ANDERSON ROAD,
OLD MAIN ROAD. STAPLETON ROAD, LINK ROAD N3, R 103, JAN SMUTS HIGHWAY, GLIDE ONTO N3, WESTERN FREEWAY, OLD DUTCH ROAD,
CENTENARY ROAD, MANSFIELD ROAD INTO WINTERTON WALK BUS RANK, FROM WINTERTON WALK BUS RANK INTO MANSFIELD ROAD, CENTENARY
ROAD, MARKET ROAD, LEOPOLD STREET, CANONGATE ROAD, N3 WESTERN FREEWAY, GLIDE ON INTO JAN SMUTS HIGHWAY, R 103, GLIDE OFF INTO
UNNAMED ROAD LEADING TO STAPLETON ROAD, STAPLETON ROAD, OLD MAIN ROAD, ANDERSON ROAD, STANFIELD LANE, INTO HILL STREET BUS
RANK, INTO HILL STREET, ANDERSON ROAD, OLD MAIN ROAD, RICHMOND ROAD, MARIANNHILL ROAD, MILKY WAY, GEMINI WAY, CARINA ROAD,
CENTRAL DRIVE, LEFT MILKY WAY, RIGHT NEPTUNE DRIVE, RIGHT MERCURY CRESCENT, TO TERMINAL POINT IN NEPTUNE DRIVE AT MERCURY CRESCENT

CRESCENT.
FROM MARIANNHILL, RICHMOND, OLD MAIN, ANDERSON ROADS, HILL AND MOODIE STREETS, OLD MAIN, STAPLETON ROAD, NATIONAL N3 ROADS, JAN SMUTS HIGHWAY, RANDLES ROAD, BRICKFIELD ROADS, TILLS CRESCENT, GLIDE ON FREEWAY, BEREA, OLD DUTCH, LEATHERN, MANSFIELD ROADS TO BUS RANK AND RETURN.



LGKZNG18-2021-SEP

REGION: ALL

FROM DEMAT (TERMINAL POINT AT E.M. MOTALA STORE) VIA DEMAT ROAD, INTAKE ROAD, KLAARWATER BOAD, MR 85, MR 455, KLAARWATER BOAD, SHALLGROSS ROAD, BLUNDELL ROAD, MAIN ROAD, SARNIA ROAD, UNNAMED ROAD, SARNIA ROAD, UMBILO ROAD, SYDNEY ROAD, WARWICK AVENUE, INTO VICTORIA BUS TERMINUS AND RETURN FROM VICTORIA BUS TERMINUS INTO WARWICK AVENUE, WILLIAMS ROAD, SYDNEY ROAD, UMBILO ROAD, SARNIA ROAD, MAIN ROAD, BLUNDELL ROAD, SHALLGROSS ROAD, KLAARWATER ROAD, MR 455, MR 85, KLAARWATER ROAD, INTAKE ROAD, DEMAT ROAD, TO TERMINUS AT E.M MOTALA STORE AT DEMAT. BOUTE 18

ROUTE 18
DEMAT TO DURBAN
PERSONS AND THEIR PERSONAL EFFECTS
DEMAT (TERMINAL POINT AT E.M. MOTALA STORE) ALONG DEMAT ROAD (PILLAY'S ROAD) RIGHT INTO PEARL ROAD, LEFT INTO THORNTREE
AVENUE, INTO SAVANNA ROAD, LEFT INTO ACCESS ROAD, RIGHT INTO MR85, LEFT INTO MR 455, RIGHT INTO KLAARWATER ROAD, RIGHT INTO
GRANADA STREET, LEFT INTO CROSSMONR DRIVE, LEFT INTO MOORCROSS DRIVE, LEFT INTO SLIPWAY INTO HIGGINSON HIGHWAY, GRIMSBY ROAD
, LEFT INTO SOUTH COAST ROAD, LEFT INTO EDWIN SWALES DRIVE (R610) ACCESS ROAD INTO SARNIA ROAD, UMBILO ROAD, SYDNEY ROAD,
WARWICK AVENUE, INTO VICTORIA STREET BUS RANK.
FROM VICTORIA STREET BUS RANK INTO WARWICK AVENUE, WILLIAMS ROAD, SYDNEY ROAD, UMBILO ROAD, SARNIA ROAD, ACCESS ROAD IN TO
EDWIN SWALES DRIVE (R610) RIGHT INTO SOUTH COAST ROAD, RIGHT INTO GRIMSBY ROAD, HIGGINSON HIGHWAY, ACCESS ROAD INTO
MOORCROSS DRIVE, RIGHT INTO CROSSMOORD RIVE, RIGHT INTO GRANADA STREET, LEFT INTO KLAARWATER ROAD, LEFT INTO MR 455, RIGHT
INTO MR 85, LEFT INTO ACCESS ROAD, INTO SAVANNA DRIVE, IN TO THORNTREE AVENUE INTO PEARL ROAD, LEFT INTO DEMAT ROAD (PILLAY
ROAD) TO TERMINUS AT E.M MOTALA STORE IN DEMAT. ROUTÉ 19

FROM INTAKE (MOTALA STORE) TO DURBAN (VICTORIA STREET BUS RANK) VIA UNNAMED ROAD, INTAKE ROAD, KLAARWATER ROAD, ROAD MR 85, UNNAMED ROAD, GRANADA STREET, ROAD 1101, ROAD 934, ROAD 917, INTO SLIPWAY AND THEN ALONG HIGGINSON HIGHWAY, GRIMSBY ROAD, SOUTH COAST ROAD, EDWIN SWALES V C DRIVE, SARNIA ROAD, UMBILD ROAD, CONGELLA ROAD, SYDNEY ROAD, WARWICK AVENUE, TO TERMINAL POINT AT VICTORIA STREET BUS RANK AND RETURN VIA WARWICK AVENUE, WILLIAMS ROAD, CANBERRA ROAD, SYDNEY ROAD, CONGELLA ROAD, UMBILO ROAD, SARNIA ROAD, EDWIN SWALES V C DRIVE, SOUTH COAST ROAD, GRIMSBY ROAD, HIGGINSON HIGHWAY, INTO SLIPWAY AND THEN ALONG ROAD 917, ROAD 934, ROAD 1101, GRANADA STREET, UNNAMED ROAD, ROAD MR 85, KLAARWATER ROAD, INTAKE ROAD, UNNAMED ROAD TO TERMINAL POINT AT MOLALA STORE ROUTE 20

FROM MARINPINE'S BUS DEPOT IN MARIANNHILL TO POINT AND RETURN

FROM MARINPINE'S BUS DEPOT IN MARIANNHILL TO POINT AND RETURN FROM THE DEPOT IN MARIANNHILL, ALONG MR 468, RIGHT INTO MR 85, LEFT I NTO M R455, RIGHT INTO KL AARWATER ROAD, RIGHT INTO GRANADA STREET, LEFT INTO ROAD 1101 (CROSSMOOR,) LEFT INTO ROAD 917 (MOORCROSS DRIVE,) LINK ROAD INTO HIGGINSON HIGHWAY, ALONG HIGGINSON HIGHWAY INTO GRIMSBY ROAD, LEFT INTO SOUTH COAST ROAD, ALONG SOUTH COAST ROAD, LEFT INTO EDWIN SWALES VC DRIVE (R610) LINK ROAD INTO SARNIA ROAD, UMBLO ROAD, HIGHT INTO SYDNEY ROAD, WARWICK AVENUE, RIGHT INTO LOCE STREET, ALONG ALICE STREET, ALONG ALICE STREET, ALONG WINDER STREET, RIGHT INTO POINT ROAD TO AUTHORIZED TERMINAL POINT AT THE END OF POINT ROAD IN VICINITY OF SIGNAL ROAD.

ROAD.

AND RETURN FROM TERMINAL POINT AT END OF POINT ROAD IN THE VICINITY OF SIGNAL ROAD, ALONG POINT ROAD, LEFT INTO AND ALONG BAY ATERRACE, LEFT INTO AND ALONG VICTORIA EMBANKMENT, RIGHT INTO AND ALONG STANGER STREET, LEFT INTO AND ALONG ORDNANCE ROAD, RIGHT INTO PRIOR ROAD, ALONG PRIOR ROAD, LEFT INTO AND ALONG OLD FORT ROAD, INTO AND ALONG LEOPOLD STREET, LEFT INTO AND ALONG MARKET ROAD, LEFT INTO WARRWICK AVENUE, RIGHT INTO WILLIAMS ROAD, INTO SYDNEY ROAD, LEFT INTO UMBILD ROAD, INTO SARNIA ROAD, LINK ROAD INTO EDWIN SWALES DRIVE 8610), RIGHT INTO SOUTH COAST ROAD, ALONG SOUTH COAST ROAD, RIGHT INTO GRIMSBY ROAD, INTO HIGGINSON HIGHWAY, ALONG HIGGINSON HIGHWAY, ALONG HIGHWAY LINK ROAD 1 INTO ROAD 601 (RENA PARK) ROAD 917 (MOORCROSS DRIVE), RIGHT INTO ROAD 101 (CROSSRNOOR DRIVE), ALONG CROSSMOOR DRIVE, RIGHT INTO GRANADA STREET, LEFT INTO KLAARWATER ROAD, LEFT INTO MR 455 RIGHT INTO MR 85, LEFT INTO MR 468 TO TERMINAL POINT AT MARINPINE'S BUS DEPOT.

ROUTE 21 - CIRCULAR SERVICE
FROM CUTSHWAYO'S KRAAL ADJOINING JOE BHANAS FARM TO MALVERN SHOPPING CENTRE
PERSONS AND THEIR PERSONAL EFFECTS

PERSONS AND THEIR PERSONAL EFFECTS
FROM CUTSHWAYO'S KRAAL ADJOINING JOE BHANA'S FARM IO MALVERN SHOPFING CENTRE
PERSONS AND THEIR PERSONAL EFFECTS
FROM CUTSHWAYO'S KRAAL ADJOINING JOE BHANA'S FARM ALONG MR 518, 468, 85, 455, RIGHT INTO KLAARWATER ROAD, RIGHT INTO GRANADA
STREET, LEFT INTO ROAD 1101, LEFT INTO 917, LEFT INTO RAMP INTO HIGHWAY, LEFT OFF RAMP INTO ASTRAL DRIVE, ALONG ASTRAL
DRIVE, ERICA AVENUE, CROSS BRIDGE (UMHLATUZANA RIVER) INTO GARRICK ROAD, (CAVENDISH RAILWAY STATION) TURN LEFT OVER RAILWAY
BRIDGE, PROCEED ALONG GARRICK ROAD, TURN LEFT INTO STELLA ROAD, ALONG STELLA ROAD, TURN RIGHT INTO STELA ROAD, TURN R

MARIANNHILL TO DURBAN (FREEWAY EXPRESS)

FROM MARINPINE BUS DEPOT IN MARIANNHILL ALONG MR 468, MR 85, HIGGINSON HIGHWAY, GRIMSBY ROAD, SOUTH COAST ROAD, BLAMEY ROAD, LINK ROAD INTO SOUTHERN FREEWAY, LINK ROAD INTO MOORE ROAD, MOORE ROAD, SYDNEY ROAD, WARWICK AVENUE INTO VICTORIA STREET

AND RETURN FROM VICTORIA STREET BUS RANK ALONG WARWICK AVENUE, WILLIAMS ROAD, LINK ROAD INTO SOUTHERN FREEWAY, LINK ROAD INTO BLAMEY ROAD, SOUTH COAST ROAD, GRIMSBY ROAD, HIGGINSON HIGHWAY, MR85, MR 468, TO TERMINUS AT MARINPINE BUS DEPOT IN MARIANNHILL.

MARIANNRIDGE TO POINT ROAD

FROM THE CORNER OF NEPTUNE DRIVE AND MERCURY CRESCENT ALONG MERCURY CRESCENT, NEPTUNE DRIVE, MILKY WAY, LEFT, RIGHT INTO FROM THE CORNER OF NEPTUNE DRIVE AND MERCURY CRESCENT ALONG MERCURY CRESCENT, NEPTUNE DRIVE, MILKY WAY, LEFT, RIGHT INTO CENTRAL DRIVE, LEFT IN TO CARINA ROAD, RIGHT INTO GEMINI WAY, LEFT INTO MILKY WAY, LEFT INTO MARIANNHILL ROAD, RICHMOND ROAD, OLD MAIN ROAD, STAPLETON ROAD, LINK ROAD N3, R 103, JAN SMUTS HIGHWAY, WESTRIDGE OVERPASS BRIDGE, RAMSEY AVENUE, BEREA ROAD NORTH, OLD DUTCH ROAD, ALICE STREET, OLD FORT ROAD, PRINCE ALFRED STREET, CATO STREET, WINDER STREET, POINT ROAD TO AUTHORISED TERMINIS AT END OF POINT ROAD NEAR SIGNAL ROAD, FROM TERMINAL POINT AT END OF POINT ROAD NEAR SIGNAL ROAD, ALONG POINT ROAD, BEYER ROAD, LEOPOLD STREET, CANONGATE ROAD, BEREA ROAD, BEREA ROAD SOUTH, JAN SMUTS HIGHWAY, R 103, GLIDE OFF INTO UNNAMED ROAD LEADING TO STAPLETON ROAD, STAPLETON ROAD, LEFT INTO OLD MAIN ROAD, RICHMOND ROAD, MARIANNHILL ROAD, RIGHT IN TO MILKY WAY, RIGHT INTO GEMINI WAY, LEFT INTO CARINA ROAD, RIGHT INTO CENTRAL DRIVE, LEFT INTO MILKY WAY, RIGHT INTO NEPTUNE DRIVE, RIGHT INTO MERCURY CRESCENT TO TERMINAL POINT IN PETUNE DRIVE, A MERCURY CRESCENT TO TERMINAL POINT IN PETUNE DRIVE AT MERCURY CRESCENT. TERMINAL POINT IN NEPTUNE DRIVE AT MERCURY CRESCENT.

CUTSHWAYO'S KRAA L TO DURBAN (VICTORIA STREET BUS RANK)

CUTSHWAYO'S KRAA L TO DURBAN (VICTORIA STREET BUS RANK)
FROM CUTSHWAYO'S KRAAL ALOONG MR 518, 488, 85, 455, RIGHT INTO KLAARWATER ROAD, RIGHT INTO GRANADA STREET, LEFT INTO ROAD 1101,
LEFT INTO ROAD 917, ON RAMP INTO HIGGINSON HIGHWAY, GRIMSBY ROAD, LEFT INTO SOUTH COAST ROAD, LEFT INTO EDWIN SWALES DRIVE (R6
10), RIGHT INTO LINK ROAD INTO SARNIA ROAD, CONGELLA ROAD, UMBILO ROAD, RIGHT INTO SYDNEY ROAD, WARWICK AVENUE, OLD DUTCH
ROAD, ALICE STREET, RIGHT INTO MARKET ROAD, INTO VICTORIA BUS RANK AND RETURN FROM VICTORIA STREET BUS RANK, WARWICK AVENUE,
WILLIAMS ROAD, CANBERRA ROAD, LEFT INTO SYDNEY ROAD, LEFT INTO UMBILO ROAD, CONGELLA ROAD, SARNIA ROAD, LINK ROAD, INTO EDWIN
SWALES DRIVE (R610), RIGHT INTO SOUTH COAST ROAD, RIGHT INTO GRIMSBY ROAD, HIGGINSON HIGHWAY, OFF RAMP INTO ROAD 601/917, RIGHT
INTO ROAD 917, RIGHT INTO ROAD 1101, RIGHT INTO GRANADA STREET, LEFT INTO KLAARWATER ROAD, LEFT INTO MR 455, MR 85, MR 468, MR 518
TO CUTSHWAYO'S KRAAL.



LGKZNG18-2021-SEP

REGION: ALL

A PARTY OF PERSONS WHO HAVE ORGANISED THEMSELVES INTO A GROUP, AND THEIR PERSONAL EFFECTS, FROM POINTS WITHIN A RADIUS OF AFAIT OF TEAGONS WIND TAVE ORDANISED THEMSELVES TO POINTS WITHIN THE REPUBLIC OF SOUTH AFRICA AND RETURN TO POINTS WITHIN A RADIUS OF 25KM (TWENTY-FIVE KILOMETRES) FROM MARIANNHILL POST OFFICE. SUTHIN A RADIUS OF 25KM (TWENTY-FIVE KILOMETRES) FROM MARIANNHILL POST OFFICE. SUBJECT: TO THE EXPLICIT CONDITION THAT THE CONVEYANCE OF SUCH A GROUP OF PERSONS MAY ONLY BE UNDERTAKEN IF SAME GROUP OF PERSONS UNDERTAKE THE FORWARD JOURNEY AND THE RETURN JOURNEY AS A PARTY FOR THE EXCLUSIVE MUTUAL PURPOSE TO ATTEND ONE

OR MORE OF THE FOLLOWING OCCASIONS:

(I) A WEDDING (II) A FUNERAL (III) A RELIGIOUS GATHERING

(IV) A SPORTS MEETING, EITHER AS COMPETITORS OR AS SPECTATORS (V) A PICNIC OF ANY OTHER SIMILAR FORM OF ORGANISED AMUSEMENT OR RECREATION

PERSONS WHO ARE IN POSSESSION OF VALID RAIL OR S.A RAILWAY ROAD TRANSPORT SERVICE TICKET AND PARCELS ON A VEHICLE HIRE BASIS ON BEHALF OF THE S.A RAILWAYS, ON ROUTES OR WITHIN AREAS COVERED BY PERMITS ISSUED TO THE S.A RAIL WAYS BY LOCAL ROAD

ROUTE 26A
FROM ST. WENDOLIN TO DURBAN VIA ESCOMBE
FROM ST. WENDOLIN ALONG ST. WENDOLIN ROAD MR 85 (M 1) MR 455 (M34), KLAARWATER ROAD, SHALLCROSS ROAD, BLUNDELL ROAD, MAIN
ROAD, SARNIA ROAD, UMBILO ROAD, SYDNEY ROAD, WARWICK AVENUE INTO VICTORIA STREET.
AND RETURN FROM VICTORIA STREET BUS RANK INTO WARWICK AVENUE, WILLIAM ROAD, SYDNEY ROAD, UMBILO ROAD, SARNIA ROAD, MAIN
ROAD, BLUNDELL ROAD, SHALLCROSS ROAD, KLAARWATER ROAD, MR 455 (M34) MR85 (M 1) ST. WENDOLIN ROAD.
ROUTE 26B
BREDASFONTEIN TO DURBAN

BREDASFONTEIN TO DURBAN

BREDASFONTEIN ALONG D 72, D561, 2M 65, EASTERLY DIRECTION KNOWN AS MNTANONTENENGAYO, PASS CLIFTON HEIGHTS STORE, ALONG 2M 65 KNOWN AS ZWELIBOMYU PASS MKHIZE STORE PASS AMADUNGE BOTTLE STORE WERE WERET UMLAAS BRIDGE RIGHT MR 518, MR 468, M1, UNNAMED ROAD, KLAARWATER ROAD, GRANADA STREET, CROSSMOOR DRIVE, MOORCROSS DRIVE, LINK ROAD, HIGGINSON HIGHWAY, GRIMSBY ROAD, SOUTH COAST ROAD, EDWIN SWALES DRIVE, UMBILO ROAD, GALE STREET, WARWICK AVENUE TO VICTORIA BUS TERMINAL AND RETURN VIA THE SAME ROUTE.

THE SAME ROUTE.

ROUTE 27

FROM ST. WENDOLIN TERMINUS ALONG ST. WENDOLIN ROAD, MR 85, MARIANNHILL ROAD, WESTMEAD ROAD, CIRCUIT ROAD, CLARK ROAD, MOSS ROAD. ALEXANDRA ROAD, TRAFFORD ROAD, GILLITTS ROAD, RICHMOND ROAD, OLD MAIN ROAD, ANDERSON ROAD, STANFIELD LANE, HILL STREET BUS TERMINUS, HILL STREET, ANDERSON ROAD, OLD MAIN ROAD, CROMPTON ROAD, SHEPSTONE ROAD, OTTO VOLEK ROAD, VALLEY VIEW ROAD, ESCOM ROAD, CHELSEA ROAD, BLASE ROAD, TO AT NOTEX FACTORY IN BLASE ROAD.

AND RETURN RHOM NOTEX FACTORY IN BLASE ROAD, ALONG BLASE ROAD, CHELSEA AVENUE, ESCOM ROAD, VALLEY VIEW ROAD, OTTO VOLEK ROAD, SHEPSTONE ROAD, CROMPTON STREET, OLD MAIN ROAD, ANDERSON ROAD, STANFIELD ROAD, HILL STREET BUS RANK, HILL STREET, ANDERSON ROAD, OLD MAIN ROAD, ALEXANDRA ROAD, MALCOLM ROAD, CIRCUIT ROAD, WESTMEAD ROAD, MARIANNHILL ROAD, MR 85, ST WENDOLIN ROAD TO TERMINUS AT ST WENDOLIN.

BROILTE 28 **BOUTE 28**

KLAARWATER TOWNSH IP ALONG KLAARWATER ROAD, MR 85, MARIANNHILL ROAD, WESTMEAD ROAD, CIRCUIT ROAD, CLARK ROAD, MOSS ROAD, ALEXANDRA ROAD, TRAFFORD ROAD, GILLITTS ROAD, RICHMOND ROAD, OLD MAIN ROAD, ANDERSON ROAD, STANFIELD ROAD, HILL STREET TERMINUS, HILL STREET, ANDERSON ROAD, OLD MAIN ROAD, CROMPTON ROAD, SHEPSTONE ROAD, OTTO VOLEK ROAD, VALLEY VIEW ROAD,

TERMINIONS, RILLS TREET, ANDERSON ROAD, OLD MAIN ROAD, CHOMIT TON ROAD, SHEFTSTONE ROAD, OTTO VOLER ROAD, VALLET VIEW ROAD, ESCOM ROAD, CHELSEA AVENUE, BLASE ROAD.

AND RETURN FROM NOTEX FACTORY IN BLASE ROAD, ALONG BLASE ROAD, CHELSEA AVENUE, ESCOM ROAD, VALLEY VIEW ROAD, OTTO VOLEK ROAD, SHEPSTONE ROAD, CROMPTON STREET, OLD MAIN ROAD, ANDERSON ROAD, STANFIELD ROAD, HILL STREET TERMINUS, HILL STREET, ANDERSON ROAD, OLD MAIN ROAD, RICHMOND ROAD, ALEXANDRA ROAD, ALBERT ROAD, MALCOLM ROAD, CIRCUIT ROAD, WESTMEAD ROAD, MARIANNHILL ROAD, MR 85, KLAARWATER ROAD TO TERMINUS AT KLAARWATER ROAD IN KLAARWATER TOWNSHIP. **BOUTE 29**

ROUTE 29
KWA NDENGEZI TO PINETOWN AND NEW GERMANY
FROM KWA NDENGEZI STARTING POINT OPPOSITE KWA NDENGEZI SHOPPING CENTRE ALONG UNNAMED ROAD FOR APPROXIMATELY 4.0
KILOMETRES, TURN LEFT INTO ROAD 518 PROCEED ALONG ROAD 518, PASS LINDA STORE AT JUNCTION OF ROAD 559 TURN RIGHT VIA ST. XAVIER
SCHOOL ALONG ROAD 559, TURN LEFT INTO MI VIA ST MARY'S HOSPITAL, MARIAN HUR ROAD, WESTMEAD ROAD, RIGHT INTO CIRCUIT ROAD,
RIGHT INTO CLARK ROAD, RIGHT INTO A LEXANDRA ROAD, LEFT INTO MI ROAD, ANDERSON ROAD, STANFIELD LANE, INTO HILL
STREET BUS TERMINUS INTO HILL STREET, ANDERSON ROAD, RIGHT INTO OLD MAIN ROAD, LEFT GLENRIDGE ROAD, LAUTH ROAD, LEFT INTO
CROMPTON LEFT SHEPSTONE ROAD, RIGHT BLASE AVENUE, RIGHT CHELSEA AVENUE, TO TERMINAL POINT IN CHELSEA AVENUE, (OPPOSITE
NOTEY SEATORY) NOTEX FACTORY).

RETURN

RETURN
FROM NOTEX FACTORY IN CHELSEA AVENUES LEFT INTO ESCOM ROAD, PINESIDE ROAD, RIGHT INTO ST JOHNS AVENUE, LEFT INTO CROMPTON
STREET, RIGHT INTO LAUTH ROAD, LEFT INTO GLENRIDGE ROAD, RIGHT INTO OLD MAIN ROAD, LEFT INTO ANDERSON ROAD, LEFT INTO STANFIELD
LANE, INTO HILL STREET BUS TERMINUS, INTO HILL STREET, ANDERSON ROAD, LEFT INTO OLD MAIN ROAD, M1, RIGHT INTO ALEXANDRA ROAD,
LEFT INTO ALBERT ROAD, RIGHT INTO MALCOLM ROAD, LEFT INTO CIRCUIT ROAD, LEFT INTO WESTMEAD ROAD, RIGHT INTO M1, PASS ST. MARY'S
HOSPITAL, MARIANNHILL ROAD, RIGHT INTO ROAD 559 VIA ST XAVIER SCHOOL LEFT INTO ROAD 518 PASS LINDA STORE RIGHT INTO KWA NDENGEZI TOWNSHIP, ALONG TOWNSHIP FOR APPROXIMATELY 4.0 KILOMETRES TO TERMINUS AT KWA NDENGEZI SHOPPING CENTRE. ROUTE 30

PERSONS AND THEIR PERSONA L EFFECTS

KWA NDENGEZI TO PINETOWN AND RETURN FORWARD JOURNEY

FORWARD JOURNEY
FROM KWA NDENGEZI (STARTING POINT OPPOSITE KWA NDENGEZI SHOPPING CENTRE) (MAGISTERIAL DISTRICT OF PINETOWN) ALONG UNNAMED
4, 0 KILOMETRES, TURN RIGHT ONTO ROAD 518 PROCEED ALONG ROAD 518 TO ROAD 468, PROCEED ALONG ROAD 468 TO THE JUNCTION WITH
ROAD 85, TURN LEFT ONTO ROAD 85 CONTINUE ALONG ROAD 85 PAST THE JUNCTION OF ROAD 559, PROCEEDING ALONG ROAD 85, MARIANNHILL
ROAD, RICHMOND ROAD, WESTERN INTERCHANGE AND OLD MAIN ROAD, FROM OLD MAIN ROAD TURN RIGHT INTO ANDERSON STREET TURN LEFT
INTO STANFIELD LANE TO THE HILL BUS RANK.
RETURN JOURNEY
FROM HILL STREET BUS RANK TURN RIGHT INTO HILL STREET AND RIGHT INTO ANDERSON STREET, FROM ANDERSON STREET TURN LEFT INTO
OLD MAIN ROAD FOLLOW FORWARD JOURNEY IN REVERSE.
ALTERNATE ERDWARD IN DIRECT

DLD MAIN ROAD FOLLOW FORWARD JOURNEY IN REVERSE.

ALTERNATE FORWARD JOURNEY
FROM KWA NDENGEZI STARTING POINT OPPOSITE KWA NDENGEZI SHOPPING CENTRE (MAGISTERIAL DISTRICT OF PINETOWN) ALONG UNNAMED
ROAD FOR APPROXIMATELY 4.0 KILOMETRES AS DEPICTED ON ANNEXURE AS TURN RIGHT ONTO ROAD 518, PROCEED ALONG ROAD 518 TO ROAD
68, PROCEED ALONG ROAD 488 TO THE JUNCTION WITH ROAD 85, TURN LEFT ONTO ROAD 85 CONTINUE ALONG ROAD 85, PAST THE JUNCTION OF
ROAD 559, PROCEED ALONG ROAD 85, MARIANNHILL ROAD, TO WESTMEAD ROAD, TURN LEFT INTO WESTMEAD ROAD RIGHT INTO CIRCUIT ROAD,
RIGHT INTO CLARK ROAD, TO JUNCTION OR CLARK ROAD AND ALEXANDER ROAD, TURN RIGHT INTO ALEXANDER ROAD TO JUNCTION OF
ALEXANDER ROAD AND RICHMOND ROAD, TURN LEFT INTO RICHMOND ROAD PROCEED ALONG RICHMOND ROAD TO SWANSFIELD ROAD, TURN
LEFT INTO SWANSFIELD ROAD LEFT INTO AUBREY ROAD TO JUNCTION OF AUBREY ROAD AND GILLITTS ROAD, TURN LEFT INTO GURLITTS ROAD
TURN LEFT INTO SURPRISE FARM RANK. FROM SURPRISE FARM RANK TURN RIGHT INTO SWANSFIELD ROAD TO JUNCTION OF SWANSFIELD ROAD

LAND BICHMOND ROAD TURN I EFT INTO RICHMOND ROAD AND PROCEED VIA WESTERN INTER-CHANGE AND OLD MAIN ROAD TO ANDERSON AND RICHMOND ROAD, TURN LEFT INTO RICHMOND ROAD AND PROCEED VIA WESTERN INTER-CHANGE AND OLD MAIN ROAD TO ANDERSON STREET, TURN RIGHT INTO ANDERSON STREET, LEFT INTO STANFIELD LANE AND RIGHT INTO HILL BUS RANK. FROM HILL STREET BUS RANK, RIGHT INTO HILL STREET, RIGHT INTO ANDERSON STREET, RIGHT INTO ANDERSON STREET, RIGHT INTO HILL BUS RANK, FROM HILL STREET BUS RANK, RIGHT INTO HILL STREET, RIGHT INTO ANDERSON STREET, RIGHT INTO ALD MAIN ROAD, LEFT GLENDLE, LAUTH ROAD, LEFT CROMPTON STREET, LEFT SHEPSTONE ROAD, RIGHT BLASE AVENUE, RIGHT CHELSEA AVENUE, TO THE TERMINAL POINT IN CHELSEA AVENUE (OPPOSITE NOTEX FACTORY).

NOLLA FAUTONI, POINT IN CHELSEA AVENUE, LEFT ESCOM ROAD, PINESIDE AVENUE, RIGHT ST. JOHN'S AVENUE, LEFT CROMPTON STREET, RIGHT LAUTH ROAD. LEFT GLENUGIE ROAD, LEFT GLENUGIE AVENUE, RIGHT OLD MAIN ROAD, LEFT ANDERSON STREET, LEFT STANSFIELD LANE, RIGHT INTO HILL STREET BUS RANK, FROM HILL STREET BUS RANK TURN RIGHT INTO HILL STREET, RIGHT INTO ANDERSON STREET, FROM ANDERSON STREET TURN LEFT INTO OLD MAIN ROAD, VIA WESTERN INTER-CHANGE AND RICHMOND ROAD TO SWANSFIELD ROAD, TURN RIGHT



LGKZNG18-2021-SEP

REGION: ALL

INTO SWANSFIELD ROAD, LEFT INTO AUBREY ROAD TO JUNCTION OR AUBREY ROAD AND GILLITTS ROAD TURN LEFT INTO GILLITTS ROAD AND LEFT INTO SURPRISE FARM BUS RANK. FROM SURPRISE FARM BUS RANK TURN RIGHT INTO SWANSFIELD ROAD TO JUNCTION OF SWANSFIELD ROAD AND RICHMOND ROAD, TURN RIGHT INTO RICHMOND ROAD AND PROCEED ALONG RICHMOND ROAD TO JUNCTION OF RICHMOND ROAD AND RIGHT INTO ALEXANDER ROAD, TURN RIGHT INTO ALEXANDER ROAD TURN LEFT INTO ALEXANDER ROAD TURN LEFT INTO ALEXANDER ROAD TURN LEFT INTO CIRCUIT ROAD TO JUNCTION OF MALCOLM ROAD, TURN LEFT INTO CIRCUIT ROAD TO JUNCTION OF CIRCUIT ROAD AND WESTMEAD ROAD TURN LEFT INTO WESTMEAD ROAD AND MARIANNHILL BOAD

MANIANMILL ROAD.
TURN RIGHT INTO ROAD 468 AND PROCEED ALONG ROAD 468 WHICH BECOMES ROAD 518 PROCEED ALONG ROAD 518 TO KWA NDENGEZI
TOWNSHIP TURN OFF, TURN LEFT INTO UNNAMED ROAD AND PROCEED ALONG APPROXIMATELY 4.0 KILOMETRES OF UNNAMED ROAD TO
STARTING POINT OPPOSITE KWA NDENGEZI SHOPPING CENTRE.

ROUTE 32

PERSONS AND THEIR PERSONAL EFFECTS

FROM KWA NDENGEZI TOWNSHIP TO MPUMALANGA COURT HOUSE AND RETURN
ROUTE DESCRIPTION
FROM KWA NDENGEZI TOWNSHIP ALONG MAIN KWA NDENGEZI ROAD VIA LINDA STORE TO INTERSECTION OF PROVINCIAL ROAD 559 THEN LEFT IN PR 559, PROCEED WITH PR 559 UNTIL INTERSECTION OF PR 559 WITH PR 454 THEN RIGHT ALONG PR 454 UNTIL INTERSECTION WITH NATIONAL ROAD N3, TURN LEFT INTO N3 AND PROCEED ALONG THIS ROAD UNTIL THE HAMMERSDALE TURN-OFF THEN LEFT INTO PR 385 TO HAMMERSDALE, PROCEED ALONG THIS ROAD UNTIL KELLY ROAD TURN-OFF, THEN LEFT INTO KELLY ROAD BUS RANK, BACK ALONG KELLY ROAD AND THEN LEFT INTO PR385, PROCEED ALONG THIS ROAD UNTIL THE MPUMALANGA TURN-OFF, THEN LEFT UNTIL MPUMALANGA MAGISTRATES COURT AND RETURN ALONG THE SAME ROUTE.

ROUTE 33

FROM KRANSKLOO F FARM DURBAN (WINTERTON) VIA CLAIRMONT ROAD (WYEBANK) FIELDS HILL R613 PINETOWN, OLD MAIN ROAD, ANDERSON ROAD, HILL STREET BUS RANK, ANDERSON ROAD, OLD MAIN ROAD, STAPLETON ROAD, JAN SMUTS HIGHWAY, WESTERN FREEWAY N3, VICE VERSA. SUBJECT TO THE RESTRICTION THAT ON JOURNEYS FROM KRANSKLOOF NO PASSENGERS BE PICKED UP AT ANY POINT WITHIN HALF A MILE FROM WYEBANK RAIIWAY STATION AND ON JOURNEYS TO KRANSKLOOF NO PASSENGERS BE SET DOWN AT ANY POINT WITH IN HALF A MILE FROM WYEBANK RAILWAY STATION .

FROM CUTSHWAYO KRAAL ALONG MR518, MR 468, MR 85, MR455, KLAARWATER ROAD, GRANADA STREET, CROSSMOOR DRIVE, MOORCROSS

FROM CUTSHWAYO KRAAL ALONG MR518, MR 468, MR 85, MR455, KLAARWATER ROAD, GRANADA STREET, CROSSMOOR DRIVE, MOORCROSS DRIVE, HIGGINSON HIGHWAY, GRIMSBY ROAD, SOUTH COAST ROAD, EDWIN SWALES DRIVE (R610) LINK ROAD INTO SARNIA ROAD, UMBI LO ROAD, SYDNEY ROAD, WARWICK AVENUE, AL ICE STREET, SOLDIERS WAY BUS RANK.
AND RETURN FROM SOLDIERS WAY BUS RANK ALONG QUEEN STREET, FIELD STREET, LEOPOLD STREET, MARKET ROAD, WARWICK AVENUE, WILLIAM ROAD, SYDNEY ROAD, UMBILO ROAD, SARNIA ROAD, EDWIN SWALES DRIVE (R610) SOUTH COAST ROAD, GRIMSBY ROAD, HIGGINSON HIGHWAY, LINK ROAD INTO MOORCROSS DRIVE, CROSSMOOR DRIVE, GRANADA STREET, KLAARWATER ROAD, MR 455, MR 85, MR 468, MR 518 TO TERMINUS AT CUTSHWAYO KRAAL.
ALTERNATIVELY
SOLDIERS WAY BUS RANK, QUEEN STREET, RUSSEL STREET, LEOPOLD STREET, MARKET ROAD, WARWICK AVENUE.
OR

SOLDIERS WAY, QUEEN STREET, ALBERT STREET, LEOPOLD STREET, MARKET ROAD, WARWICK AVENUE

ROUTE 36
FROM DURBAN (VICTORIA STREET BUS RANK) TO WELBEDACHT (BHANA'S STORE) AND RETURN VIA WARWICK AVENUE, GALE STREET ALTERNATIVELY SYDNEY, UMBILO, STELLA, CARRICK, WELBEDACHT ROAD TO OUTER TERMINAL. **ROUTE 37**

FROM BHANA'S STORE (WELBEDACHT) AND ROAD 751 AND ROAD 918 AND ALTERNATIVELY ROAD 901 AND ROAD 601, AND INTO HIGGINSON HIGHWAY AND INTO A PORTION OF ERICA AVENUE, ALTERNATIVELY, FALCON STREET, SYRINGA AVENUE, FINCH STREET, AND ERICA ROAD (STOP 4) CARRICK ROAD, STELLA ROAD, UMBILO ROAD, CONGELLA ROAD, ALTERNATIVELY GALE STREET, WARWICK AVENUE AND INTO VICTORIA STREET BUS RANK EXTENSION AND RETURN VIA THE ABOVE MENTIONED ROUTES. ROUTE 38

FROM BHANA'S STORE (WELBEDACHT) TO DURBAN VIA ROAD 915, AND ROAD 918 AND 917 AND ALTERNATIVELY ROAD 901 AND 601 INTO HIGGINSON HIGHWAY, GRIMSBY ROAD, SOUTH COAST ROAD, EDWIN SWALES DRIVE, SARNIA ROAD, UMBILO, CONGELLA ROAD ALTERNATIVELY, GALE STREET, SYDNEY ROAD, WARWICK AVENUE, AND VICTORIA STREET BUS RANK EXTENSION AND RETURN VIA THE ABOVE-MENTIONED ROUTES.

ROUTE 39
FROM VICTORIA BUS RANK INTO WARWICK AVENUE, WILLIAMS ROAD, SYDNEY ROAD, UMBILO ROAD, CONGELLA ROAD, SARNIA ROAD, ACCESS
ROAD, INTO EDWIN SWALES DRIVE, SOUTH COAST ROAD, GRIMSBY ROAD, HIGGINSON HIGHWAY, ACCESS ROAD INTO MOORCROSS DRIVE,
CROSSMOOR DRIVE, GRANADA STREET, KLARWATER ROAD, MR 455,MR85, MARIANNHILL ROAD, RICHMOND ROAD, OLD MAIN ROAD, ANDERSON
ROAD, STANFIELD LANE INTO HILL STREET BUS RANK, AND RETURN FROM HILL STREET BUS RANK INTO HILL STREET, ANDERSON ROAD, OLD MAIN
ROAD, RICHMOND ROAD, MARIANNHILL ROAD, MR 85, MR 455, KLAARWATER ROAD, GRANADA STREET, CROSSMOOR DRIVE, LEFT INTO
MOORCROSS DRIVE, ACCESS ROAD, INTO HIGGINSON HIGHWAY, GRIMSBY ROAD, SOUTH COAST ROAD, EDWIN SWALES DRIVE, ACCESS ROAD INTO
SARNIA ROAD, UMBILO ROAD, SYDNEY ROAD, WARWICK AVENUE INTO VICTORIA BUS RANK.

ROUTE 40
FROM TERMINUS IN INTAKE (MOTALA STORE) ALONG INTAKE ROAD, DEMAT ROAD, (PILAY ROAD), PEARL ROAD, THORNTREE AVENUE, SAVANNA ROAD, ACCESS ROAD, MR 85, HIGGINSON HIGHWAY, GRIMSBY ROAD, SOUTH COAST ROAD, EDWIN SWALES DRIVE (R610), LINK ROAD INTO SARNIA ROAD, UMBILO ROAD, SYDNEY ROAD, WARWICK AVENUE, ALICE STREET, OLD FORT ROAD, PRINCE ALFRED STREET, CATO STREET, WINDER STREET, POINT ROAD, TO AUTHORISED TERMINUS AT THE END OF POINT ROAD NEAR SIGNAL ROAD, FROM TERMINAL AT POINT AT THE END OF SIGNAL ROAD, ALONG POINT ROAD, BAY TERRACE, VICTORIA EMBANKMENT, STANGER STREET, ORDINANCE ROAD, LEOPOLD STREET, WARWICK AVENUE, WILLIAMS ROAD, SYDNEY ROAD, UMBILO ROAD, SARNIA, LINK ROAD INTO EDWIN SWALES DRIVE. (R610), SOUTH COAST ROAD, GRIMSBY ROAD, HIGHWAY, MR 85, ACCESS ROAD, SAVANNA DRIVE, THORNTREE AVENUE, PEARL ROAD, DEMAT ROAD (PILLAY ROAD), INTAKE TO TERMINUS AT MOTALA STORE INTAKE.

ROUTE 40

ROUTE 41 ST. MARY'S HOSPITAL TO POINT ROAD

ST. MARY'S HOSPITAL TO POINT HOUR.
FROM TERMINAL POINT AT ST. MARY'S HOSPITAL ALONG UNNAMED ROAD, MR 85, MARIANNHILL ROAD, RICHMOND ROAD, OLD MAIN ROAD,
ANDERSON ROAD, STANFIELD LANE, HILL STREET BUS RANK, INTO HILL STREET BUS RANK, ANDERSON ROAD, OLD MAIN ROAD, STAPLETON ROAD,
LINK ROAD INTO NS. R103, JAN SMUTS HIGHWAY, WESTRIDGE OVERPASS BRIDGE, RAMSEY AVENUE, BEREA ROAD NORTH, OLD DUTCH ROAD,
CENTENARY ROAD, MANSFIELD ROAD, WINTERTON WALK BUS RANK, MANSFIELD ROAD, CENTENARY ROAD, ALICE STREET, OLD FORT ROAD, NMR
AVENUE, SOMTSEU ROAD, STANGER STREET, PRINCE ALFRED STREET, CATO STREET, WINDER STREET, POINT ROAD TO TERMINAL POINT AT END

OF POINT ROAD IN THE VICINITY OF SIGNAL ROAD.

AND RETURN FROM TERMINAL POINT ALONG POINT ROAD, BAY TERRACE, VICTORIA EMBANKMENT, STANGER STREET, SOMTSEU ROAD, NMR
AVENUE. WALNUT ROAD, ORDINANCE ROAD, PRIOR ROAD, OLD FORT ROAD, LEOPOLD STREET, CANONGATE ROAD, BEREA ROAD, BEREA ROAD
SOUTH, JAN SMUTS HIGHWAY. R 103, N3, GLIDE OFF INTO UNNAMED ROAD LEADING TO STAPLETON ROAD, OLD MAIN ROAD, ANDERSON ROAD, STANFIELD LANE, HILL STREET BUS RANK, HILL STREET, ANDERSON ROAD, OLD MAIN ROAD, RICHMOND ROAD, MARIANNHILL ROAD, MR85, TO TERMINUS AT ST. MARY'S HOSPITAL

TERMINUS AT ST. MARY'S HOSPITAL.

ROUTE 42

FROM CORNER OF NEPTUNE DRIVE AND MERCURY CRESCENT ALONG MERCURY CRESCENT, NEPTUNE DRIVE, MILKY WAY, RIGHT INTO CENTRAL
DRI VE, LEFT INTO CARINA ROAD, RIGHT INTO GEMINI WAY, LEFT INTO MILKY WAY, RIGHT INTO MARIANNHILL ROAD, MR 85, HIGGINSON HIGHWAY,
GRIMSBY ROAD, SOUTH COAST ROAD, EDWIN SWALES DRIVE (R610), ACCESS ROAD INTO SARNIA ROAD, UMBILO ROAD, SYDNEY ROAD, WARWICK
AVENUE, ALICE STREET, OLD FORT ROAD, NMR AVENUE, SOMTSEU ROAD, STANGER STREET, PRINCE ALFRED STREET, CATO STREET, WINDER
STREET, POINT ROAD, TO TERMINAL POINT AT THE END OF POINT ROAD IN THE VICINITY OF SIGNAL ROAD. RETURN FROM TERMINAL POINT IN
POINT ROAD IN THE VICINITY OF SIGNAL ROAD, POINT ROAD, BAY TERRACE, VICTORIA EMBANKMENT, STANGER STREET, SOMTSEU ROAD, NMR
AVENUE, WALNUT ROAD, ORDINANCE ROAD, LEOPOLD STREET, WARWICK AVENUE.
WILLIAMS ROAD, SYDNEY ROAD, UMBILO ROAD, SARNIA ROAD, ACCESS ROAD INTO EDWIN SWALES DRIVE (R610) SOUTH COAST ROAD, GRIMSBY
ROAD, HIGGINSON HIGHWAY, M R 85, MARIANNHILL ROAD, MILKY WAY, RIGHT INTO GEMINI WAY, LEFT INTO CARINA ROAD, RIGHT INTO CENTRAL
DRIVE, LEFT INTO MILKY WAY, RIGHT INTO NEPTUNE DRIVE, RIGHT INTO MERCURY CRESCENT TO TERMINAL POINT IN NEPTUNE DRI VE AT
MERCURY CRESCENT.

MERCURY CRESCENT



LGKZNG18-2021-SEP

REGION: ALL

ROUTE 43

HOUTE 43
HILLVIEW - SHALLCROSS - DURBAN
FROM THE TERMINUS AT RAS DASHAN STREET IN HILLVIEW ALONG RAS DASHAN STREET, WINGEN WALK, KLAARWATER ROAD, KILIMANJARO
STREET, HIMALAYA DRIVE, SIERRA MADRA STREET, KLAARWATER ROAD, SHALLCROSS ROAD, BLUNDELL ROAD, MAIN ROAD, STELLA ROAD, SARNIA
ROAD, UMBILO ROAD, GLASTONBURY MACE, SYDNEY ROAD, WARWICK AVENUE INTO VICTORIA STREET BUS TERMINUS.
AND RETURN FROM VICTORIA STREET BUS TERMINUS ALONG WARWICK AVENUE, WILLIAM ROAD, SYDNEY ROAD, GLASTONBURY PLACE, UMBILO RODD, SARN FROM VICTORIA STREET BOS TERMINOS ALONG WARWICK AVENUE, WILLIAM RODD, STELLA RODD, GLASTONBORT FLACE, UMBILI RODD, SARNIA RODD, STELLA RODD, MAIN ROAD, BLUNDELL ROAD, SHALLCROSS ROAD, KLAARWATER ROAD, WINGEN WALK, SPENCER STREET RAS DASHAN STREET TERMINUS. ALTERNATIVELY

WARWICK AVENUE, ALICE STREET, GREY STREET, COMMERCIAL ROAD, SOLDIERS WAY, GARDINER STREET, WEST STREET, STANGER STREET, PINE STREET TO TERMINUS IN PINE STREET.
ALTERNATIVE RETURN
FROM PINE STREET TERMINUS ALONG PINE STREET, FIELD STREET, QUEEN STREET, RUSSELL STREET, LEOPOLD STREET, WARWICK AVENUE.

BOUTF 44

BOTHA'S HILL/ HILLCREST PINETOWN - DURBAN

BOTHA'S HILL/ HILLGREST PINETOWN - DURBAN PERSONS AND THEIR PERSONS AND THEIR PERSONS AND THEIR PERSONS AND THEIR PERSONAL EFFECTS FROM BOTHA'S HILL ALONG OLD MAIN ROAD, HILLCREST OLD MAIN ROAD, GILLITTS OLD MAIN ROAD, R613, INTO OLD MAIN ROAD AT EXIT 24 PROCEEDING TO KLOOF RAILWAY STATION BUS STOP, RAILWAY STATION ROAD, PROCEED ALONG OLD MAIN ROAD TO EXTENSION 22 ONTO THE R613 OFF RAMP INTO RICHMOND ROAD, OLD MAIN ROAD, STAPLETON ROAD, R613, N3, R 103, JAN SMUTS HIGHWAY, GLIDE ON N3, WESTERN FREEWAY, OFF RAMP RAMSEY/AVENUE, BEREA ROAD NORTH, RIGHT CLEAVER ROAD BRIDGE, BEREA ROU, WEST STREET, POINT ROAD, ROCHESTER STREET, GILLESPIE STREET, PRINCE STREET TO TERMINUS AT BELL STREET. AND RETURN

FROM TERMINUS AT BELL STREET, BELL STREET ERSKINE TERRACE, RUTHERFORD STREET, POINT ROAD, WEST STREET, FAREWELL STREET, SMITH STREET, STANGER STREET, PINE STREET, RUSSELL STREET, LEOPOLD STREET, MARKET ROAD, CANONGATE ROAD, N3, WESTERN
FREEWAY, OFF RAMP MAYVILLE/ SHERWOOD, JAN SMUTS HIGHWAY, R 103, R613, OFF RAMP STAPLETON ROAD, STAPLETON ROAD, OLD MAIN ROAD,
ANDERSON ROAD, OLD MAIN ROAD, RICHMOND ROAD, ON RAMP ONTO R613 (FIELDS HILL) R613, ION RAMP 22 OVER BRIDGE TO OLD MAIN ROAD, TO
FIELDS HOTEL BUS STOP, PROCEED ALONG MAIN ROAD, LEFT INTO VILLAGE ROAD, PROCEED ON RAMP 23 ONTO 613, ON RAMP HILLCREST, OLD

MAIN ROAD, PASS HILLCREST ALONG OLD MAIN ROAD TO BOTHA'S HILL. ALTERNATIVE ROUTE: SMITH STREET, RUSSEL STREET, LEOPOLD STREET. ROUTE 45 PINETOWN TO BREDASFONTEIN

PINETOWN TO BREDASFONTEIN
FROM HILL STREET BUS TERMINUS ALONG HILL STREET ANDERSON ROAD, OLD MAIN ROAD, RICHMOND ROAD, MARIANNHILL ROAD, PAST
MARIANNHILL MONASTERY, MARIANNHILL ROAD, ALONG MR 468, MR 518, OVER UMLAAS RIVER BRIDGE, ZM 65, PAST AMADUNGE BOTTLE STORE
AND MKHIZE STORE, PROCEED ALONG SAME ROUTE INTO THE AREA KNOWN AS ZWELIBOMVU, ALONG ZM 65, INTO MAGISTERIAL DISTRICT OF
CAMPERDOWN, PAST CLIFTON HEIGHT STORE, ALONG SAME ROAD PAST THE AREA KNOWN AS MATANONTENGAYO, PROCEED ALONG ZM 65,
BECOMES D561, ALONG D561, AND D72, TURN RIGHT INTO D72, ALONG D72, TO TERMINUS AT BREDASFONTEIN.
AND RETURN FROM BREDASFONTEIN ALONG D72, LEFT AT D561, ALONG D561, BECOMES ZM65, PROCEED ALONG ZM65, IN AN EASTERLY DIRECTION
PAST THE AREA KNOWN AS MITANONTENGAYO AND PAST CLIFTON HEIGHT STORE, PROCEED ALONG ZM66, INTO THE AREA KNOWN AS
ZWELIBOMVU, PROCEED ALONG SAME ROAD PAST MKHIZE STORE AND THEN ONTO AMADUNGE BOTTLE STORE, PROCEED FURTHER ALONG ZM 65,
WERE ZM 65 MEETS THE UMLAAS RIVER BRIDGE, OVER UMLAAS RIVER BRIDGE, ALONG MR 518, MR 468, MARIANNHILL ROAD, PAST MARIANNHILL

MONASTERSY MARIANNHILL ROAD RICHMOND ROAD OLD MAIN BOAD ANDERSON BOAD. STABIELD LANG INTO HILL STEEFE HIS TERMINIS

MONASTERY, MARIANNHILL ROAD, RICHMOND ROAD. OLD MAIN ROAD, ANDERSON ROAD, STANFIELD LANE INTO HILL STREET BUS TERMINUS.

HOUTE 46
JAMAICA/ DURBAN -EXPRESS SERVICE
FROM JAMAICA MOTORS, SHALLCROSS ALONG KLAARWATER ROAD, MR 455, M34, UNDERWOOD ROAD, STAPLETON ROAD, ON RAMP N3 WESTERN
FREEWAY, AL ICE STREET, GREY STREET, COMMERCIAL ROAD, FIELD STREET, INTO SOLDIERS WAY BUS TERMINUS. RETURN

HELUHN FROM SOLDIERS WAY BUS TERMINUS ALONG QUEEN STREET, RUSSELL LEOPOLD STREET, MARKET ROAD, CANONGATE ROAD, N3, WESTERN FREEWAY GLIDE OFF TO SARNIA, STAPLETON ROAD, UNDERWOOD ROAD, M34, MR455, KLAARWATER TO JAMAICA MOTORS, SHALLCROSS. ROUTE 47 HILLVIEW - SHALLCROSS -DURBAN

INWARDS

INWARDS
FROM TERMINUS AT RAS DASHAN STREET IN HILLVIEW ALONG RAS DASHAN STREET, WINGEN WALK, KLAARWATER ROAD, KILIMANJARO STREET,
HIMALAYA DRIVE, SIERRA MADRA STREET, KLAARWATER ROAD, SHALLCROSS ROAD, NEW LINK ROAD SHALLCROSS TO HIGGINSON HIGHWAY,
HIGGINSON HIGHWAY, GRIMSBY ROAD, SOUTH COAST ROAD EDWIN SWALES V.C. DRIVE (R610), UMBILO ROAD, GLASTONBURY PLACE, SYDNEY
ROAD, WARWICK AVENUE INTO VICTORIA BUS RANK.

OUI WARDS
FROM VICTORIA BUS RANK INTO WARWICK AVENUE, WILLIAMS ROAD, SYDNEY ROAD, UMBILO ROAD, EDWIN SWALES V C DRIVE, SOUTH COAST
ROAD, GRIMSBY ROAD, HIGGINSON HIGHWAY, OFF RAMP, SHALLCROSS - NEW LINK ROAD, TO SHALLCROSS, SHALLCROSS ROAD, KLAARWATER
ROAD, WINGEN WALK, SPENCER STREET, RAS DASHAN STREET, TO TERMINUS IN RAS DASHAN STREET. **BOUTF 48**

ROUTE 48
FORWARD JOURNEY
FROM KWA DABEKA BUS TERMINUS IN UNIT SUB-5, SITUATED IN UNNAMED ROAD, CLERMONT, WITHIN THE MAGISTERIAL DISTRICT OF PINETOWN VIA KWA DABEKA POLICE STATION, INTO KWA-DABEKA ROAD, VIA LKWEZI SERVICE STATION, TURN INTO NORTH ROAD, VIA CLERMONT CENTRAL TAXI RANK, INTO CLERMONT ROAD, INTO SHEPSTONE ROAD, TURN INTO CROMPTON STREET, TURN INTO OLD MAIN ROAD, TURN INTO HILL STREET BUS RANK. FROM HILL STREET BUS RANK TURN LEFT INTO OLD MAIN ROAD TURN LEFT INTO M13 TOWARDS DURBAN, TURN INTO N3, INTO OLD DUTCH ROAD, INTO MARKET ROAD, INTO WARWICK AVENUE INTO SOUTHERN FREEWAY AND PROCEED TO BORDER OF REPUBLIC OF SOUTH A FRICA AND TRANSKEI AT PORT EDWARD ON ROUTE TO WILD COAST SUN.

FROM BORDER OF REPUBLIC OF SOUTH AFRICA AND TRANSKEI AT PORT EDWARD ALONG SOUTHERN FREEWAY VIA MARGATE, PORT SHEPSTONE, HIBBERDENE, AMANZIMTOTI, LOUIS BOTHA AIRPORT INTO WARWICK AVENUE, TURN INTO N3, INTO M3, AT PINETOWN, TURN INTO OLD MAIN ROAD, INTO HILL STREET BUS TERMINUS AND PROCEED TO KWA DABEKA BUS TERMINUS AS PER FORWARD JOURNEY.

FROM TERMINAL POINT AT INTERSECTION OF PROGRESS PLACE AND DEMAT ROAD, ALONG DENRNT ROAD, RIGHT INTO THORNTREE,

ALTERNATIVELY
ALONG THORNTREE DRIVE INTO SAVANNAH DRIVE LEFT INTO MEADOW ROAD, RIGHT INTO PEARL ROAD ALONG PEARL ROAD RIGHT INTO
GRASSLAND AVENUE, ALONG GRASSLAND AVENUE RIGHT INTO MEADOW ROAD ALONG MEADOW ROAD RIGHT INTO M1, ALONG M1 RIGHT INTO M34
ALONG M34 RIGHT INTO WINGEN WALK ALONG WINGEN WALK RIGHT INTO RAS DASHAN STREET, ALONG RAS DASHAN STREET, LEFT INTO HILLVIEW

ALONG M34 HIGHT INTO WINGEN WALK ALONG WINGEN WALK HIGHT INTO HAS DASHAN STREET, ALONG HAS DASHAN STREET, LEFT INTO HILLVIE DRIVE INTO CHILTERN ALONG CHILTERN DRIVE RIGHT IN TO SHALLCROSS ROAD, ALONG SHALLCROSS ROAD.

ALTERNATIVELY
LINK HIGGINSON HIGHWAY, KLAARWATER ROAD, LEFT GRANADA STREET, LEFT CROSSMOOR DRIVE, LEFT MOORCROSS DRIVE, LINK ROAD INTO HIGGINSON HIGHWAY, GRIMSBY ROAD LEFT INTO SOUTH COAST ROAD LEFT INTO EDWIN SWALES DRIVE, LINK ROAD TO JUNCTION WITH SARINA ROAD, TO JUNCTION WITH UMBILO ROAD, ALONG UMBILO ROAD TO JUNCTION WITH BEREA ROAD, ALONG BEREA ROAD TO JUNCTION WITH WARWICK AVENUE, ALONG WARWICK AVENUE INTO VICTORIA BUS RANK. ALTERNATIVELY

WARWICK AVENUE, ALICE STREET, GREY STREET, COMMERCIAL ROAD, SOLDIERS WAY, GARDINER STREET, WEST STREET, STANGER STREET, PINE STREET TO TERMINUS IN PINE STREET.

ALTERNATIVELY

WARWICK AVENUE, ALICE STREET, OLD FORT ROAD, BRICKHILL ROAD, PINE STREET INTO PINE STREET TERMINUS.

PINE STREET, FIELD STREET, QUEEN STREET, RUSSEL STREET, LEOPOLD STREET, WARWICK AVENUE, INTO VICTORIA BUS RANK, WARWICK AVENUE. SYDNEY ROAD. UMBILO ROAD. LINK ROAD INTO EDWIN SWALES DRIVE. SOUTH COAST ROAD. GRIMSBY ROAD. HIGGINSON HIGHWAY AND

GAZETTE LGKZNG18-2021-SEP

REGION: ALL

FOLLOW FORWARD JOURNEY IN REVERSE TO TERMINAL TO SAVANNA PARK.

NOUTE 30
SHALLCROSS-DURBAN
KLAARWATER ROAD, WINGEN WALK, RAS DASHAN STREET, HILLVIEW DRIVE, CHILTERN DRIVE, SHALLCROSS ROAD, BLUNDELL ROAD, MAIN ROAD,
SARNIA ROAD, UMBILO ROAD, BEREA ROAD, WEST STREET, BRICKHILL ROAD, PINE STREET TO TERMINUS IN PINE STREET, PINE STREET ALONG
PINE STREET, FIELD STREET, COMMERCIAL ROAD, PINE STREET, BRICKHILL ROAD, SMITH STREET, SYDNEY ROAD, UMBILO ROAD, SARNIA ROAD, FINE 3 INEET, FIELD 3 I REET, COMMERCIAL ROAD, FINE 3 INEET, BRICKHILL ROAD, SWITH 3 INEET, STUNET ROAD, UMBILD ROAD, SARNINA R MAIN ROAD, BLUNDELL ROAD, SHALLCROSS ROAD, CHILTERN ROAD, HILLVIEW ROAD, RAS DASHAN STREET, WINGEN WALK TO TERMINUS KLAARWATER ROAD. ROUTE 51

PINETOWN - DURBAN

FROM HILL STREET BUS TERMINUS ALONG HILL STREET ANDERSON ROAD, OLD MAIN ROAD, STAPLETON ROAD, R613, N3, R103, JAN SMUTS HIGHWAY, BRICKFIELD ROAD, TILLS CRESCENT, N3, BEREA ROAD, OLD DUTCH ROAD, ALICE STREET, MARKET ROAD INTO VICTORIA BUS RANK.

ALTERNATIVELY
N3, WESTERN FREEWAY, OFF RAMP RAMSEY AVENUE, BEREA ROAD NORTH, CLEAVER ROAD BRIDGE, BEREA ROAD, WEST STREET, POINT ROAD,
ROCHESTER STREET, GILLESPIE STREET, PRINCE STREET TO TERMINUS IN BELL STREET.

BELL STREET, ERSKINE TERRACE, RUTHERFORD STREET, POINT ROAD, WEST STREET, FAREWELL STREET, SMITH STREET, BEREA ROAD, N3 GLIDE OFF RAMP INTO BRICKFIELD ROAD, JAN SMUTS HIGHWAY, R103, N3, R613, STAPLETON ROAD, OLD MAIN ROAD, ANDERSON ROAD, STANFIELD LANE INTO HILL STREET BUS RANK. RETURN

VICTORIA STREET RANK INTO WARWICK AVENUE, CANONGATE ROAD, WESTERN FREEWAY, N3, OFF RAMP INTO BRICKFIELD ROAD, JAN SMUTS HIGHWAY, R103, N3, R613, STANFIELD LANE INTO HILL STREET BUS RANK. **ROUTE 52**

SHALLCROSS- DURBAN

SINGLECHOUS DONDAIN

KLAARWATER ROAD, WINGEN WALK, RAS DASHAN STREET, HILLVIEW DRIVE, CHILTERN DRIVE, SHALLCROSS ROAD, BLUNDELL ROAD, MAIN ROAD, SARNIA ROAD UMBILO ROAD, BEREA ROAD, WEST STREET, BRICKHILL ROAD, PINE STREET, TO TERMINUS IN PINE STREET, PINE STREET, ALONG PINE STREET, FILLD STREET, COMMERCIAL ROAD, PINE STREET, BICKHILL ROAD, SMITH STREET, SYDDEY ROAD, UMBILO ROAD, SARNIA ROAD, MAIN ROAD, BLUNDELL ROAD, SHALLCROSS ROAD, CHILTERN ROAD, HILLVIEW ROAD, RAS DASHAN STREET, WINGEN WALK TO TERMINUS

KLARRWATER ROAD.
ROUTE 53
OUTWARD
FROM TERMINAL POINT AT INTERSECTION OF PROGRESS PLACE AND DEMAT ROAD, ALONG DEMAT MUD, RIGHT INTO THORNTREE. ALTERNATIVELY

ALLONG THORNTREE DRIVE INTO SAVANNAH DRIVE LEFT INTO MEADOW ROAD RIGHT INTO PEARL ROAD, ALONG PEARL ROAD RIGHT INTO GRASSLANDS AVENUE, ALONG GRASSLAND AVENUE RIGHT INTO MEADOW ROAD, ALONG MEADOW ROAD RIGHT INTO M1, ALONG M1 RIGHT INTO M34 ALONG M34 RIGHT INTO M106R WALK, ALONG WINGEN WALK, RIGHT INTO RAS DASHAN STREET, ALONG RAS DASHAN STREET, LEFT INTO HILLVIEW DRIVE INTO CHILTERN DRIVE RIGHT INTO SHALLCROSS ROAD, ALONG SHALLCROSS ROAD. ALTERNATIVELY

ALTERINATIVELT
LINK ROAD, HIGGINSON HIGHWAY, KLAARWATER ROAD, LEFT GRANADA STREET, LEFT CROSSMOOR DRIVE, LEFT MOORCROSS DRIVE, LINK ROAD
INTO HIGGINSON HIGHWAY, GRIMSBY ROAD LEFT INTO SOUTH COAST ROAD LEFT INTO EDWIN SWALES DRIVE, LINK ROAD TO JUNCTION WITH
SARNIA ROAD, TO JUNC TION WITH UMBILO ROAD, ALONG UMBILO ROAD TO JUNCTION WITH BEREA ROAD, ALONG BEREA ROAD TO JUNCTION WITH WARWICK AVENUE, ALONG WARWICK AVENUE INTO VICTORIA BUS RANK

WARMICK AVENUE, ALONG WARMICK AVENUE INTO VICTORIA BOS BANK.
ALTERNATIVELY
WARWICK AVENUE, ALICE STREET, GREY STREET, COMMERCIAL ROAD, SOLDIERS WAY, GARDINER STREET, WEST STREET, STANGER STREET,
PINE STREET, TO TERMINUS IN PINE STREET.
ALTERNATIVELY

WARWICK AVENUE, ALICE STREET, OLD FORT ROAD, BRICKHILL ROAD, PINE STREET INTO PINE STREET TERMINUS. RETURN

PINE STREET, FIELD STREET, QUEEN STREET, RUSSEL STREET, LEOPOLD STREET, WARWICK AVENUE, INTO VICTORIA BUS RANK, WARWICK AVENUE, SYDNEY ROAD, UMBILO ROAD, LINK ROAD INTO EDWIN SWALES DRIVE, SOUTH COAST ROAD, GRIMSBY ROAD, HIGGINSON HIGHWAY AND FOLLOW FORWARD JOURNEY IN REVERSE TO TERMINAL TO SAVANNA PARK.

HOUTE 54
FROM KWA NDENGEZI SHOPPING CENTRE (MAGISTERIAL DISTRICT OF PINETOWN) ALONG UNNAMED ROAD IN THE TOWNSHIP OF KWA NDENGEZI
RIGHT INTO MR518, 468, 85, 455 KLAARWATER ROAD, GRANADA STREET, CROSSMOOR DRIVE, MOORCROSS DRIVE, HIGGINSON HIGHWAY, GRIMSBY
ROAD, SOUTH COAST ROAD, EDWIN SWALES DRIVE, SARNIA ROAD, UMBILO ROAD, BEREA ROAD, WEST STREET, STANGER STREET TO TERMINUS IN PINE STREET.

RETURN
PINE STREET TERMINUS ALONG PINE STREET, ALBERT STREET, QUEEN STREET, RUSSEL STREET, LEOPOLD STREET, MARKET ROAD, WARWICK
AVENUE, VICTORIA BUS RANK, WARWICK AVENUE, SYDNEY ROAD, UMBILO ROAD, SARNIA ROAD, LINK ROAD INTO EDWIN SWALES DRIVE, SOUTH
COAST ROAD, GRIMSBY ROAD, HIGGINSON HIGHWAY, LINK ROAD INTO MOORCROSS DRIVE, CROSSMOOR DRIVE, GRANADA STREET, KLAARWATER
ROAD, MR 455, MR85 MR468, MR 518 INTO KWA NDENGEZI TOWNSHIP TO KWA NDENGEZI SHOPPING CENTRE, DRIVE, SOUTH COAST ROAD,
GRIMSBY ROAD, HIGGINSON HIGHWAY, LINK ROAD INTO MOORCROSS DRIVE, CROSSMOOR DRIVE, GRANADA STREET, KLAARWATER ROAD, MR455,
MR 85, MR468, MR 518 INTO KWA-NDENGEZI TOWNSHIP TO KWA NDENGEZI SHOPPING CENTRE.
ALTERNATIVELY
WEST STREET. BRICKFULL BOAD, SMITH STREET, WARWICK, AVENUE TO VICTORIA BUS RANK

WEST STREET, BRICKHILL ROAD, SMITH STREET, WARWICK AVENUE TO VICTORIA BUS RANK

KWA NDENGEZI TO DURBAN

KWA NJENGEZI 10 DUHBAN
FROM KWA NDCNGEZI SHOPPING CENTRE SITUATED WITHIN THE MAGISTERIAL DISTRICT OF PINETOWN ALONG UNNAMED ROAD-MR518, MR468,
MR85, R455, KLAARWATER ROAD, GRANADA STREET, CROSSMOOR DRIVE, MOORCROSS DRIVE, ARENA PARK DRIVE, TRISULA AVENUE,
CHATSWORTH CIRCLE, ROAD 337, HIGGINSON HIGHWAY, GRIMSBY ROAD, SOUTH COAST ROAD, EDWIN SWALES DRIVE (M7) SARNIA ROAD, UMBILO
ROAD, MOORE ROAD ALTERNATIVE GALE STREET, BEREA ROAD, WARWICK AVENUE, VICTORIA BUS RANK, WARWICK AVENUE, AL ICE STREET, OLD
FORT ROAD, BRICKHILL ROAD, PINE STREET, FIELD STREET, QUEEN STREET, RUSSELL STREET, LEOPOLD STREET (M4), MARKET ROAD, WARWICK
AVENUE, VICTORIA BUS DANK! AVENUE, VICTORIA BUS RANK. RETURN

FROM VICTORIA BUS RANK INTO WARWICK AVENUE, ACCESS ROAD, MARKET ROAD, WILLIAMS ROAD, ALTERNATIVE SYDNEY ROAD, UMBILO ROAD, SARNIA ROAD, (M7), EDWIN SWALES DRIVE, SOUTH COAST ROAD, GRIMSBY ROAD, HIGGINSON HIGHWAY, ROAD 337, CHATSWORTH CIRCLE, TRISULA AVENUE, ARENA PARK DRIVE, MOORCROSS DRIVE, CROSSMOOR DRIVE, GRANADA STREET, KLAARWATER ROAD, MR455, MR85, MR468, MB518 INTO KWA NDENGEZI TOWNSHIP TO TERMINAL POINT AT KWA NDENGEZI SHOPPING CENTRE IN KWA NDENGEZI.

ROUTE
TAFELKOP TO DURBAN
FROM TERMINUS IN TAFELKOP ALONG UNNAMED ROAD PASS MOTALA STORE IN INTAKE ALONG INTAKE ROAD, DEMAT ROAD, (PILLAY ROAD), PEARL
ROAD, THORNTREE AVENUE, SAVANNA ROAD, ACCESS ROAD, MR85, MR455, KLAARWATER ROAD, GRANADA STREET, CROSSMOOR DRIVE,
MOORCROSS DRIVE, ARENA PARK DRIVE, TRISULA AVENUE, CHATSWORTH CIRCLE, ROAD 337, HIGGINSON HIGHWAY, GRIMSBY ROAD, SOUTH
COAST ROAD, EDWIN SWALES DRIVE (M7), SARNIA ROAD, UMBILO ROAD, MOORE ROAD ALTERNATIVE GALE STREET, BEREA ROAD, WARWICK
AVENUE, VICTORIA BUS RANK. WARWICK AVENUE, ALICE STREET, OLD FORT ROAD, BRICKHILL ROAD, PINE STREET, FIELD STREET, QUEEN STREET,
RUSSELL STREET, LEOPOLD STREET (M4), MARKET ROAD. WARWICK AVENUE, VICTORIA BUS RANK.

FROM VICTORIA BUS RANK INTO WARWICK AVENUE, ACCESS ROAD, MARKET ROAD, WILLIAMS ROAD, ALTERNATIVE SYDNEY ROAD, UMBILO ROAD. SARNIA ROAD, (M7), EDWIN SWALES DRIVE, SOUTH COAST ROAD, GRIMSBY ROAD, HIGGINSON HIGHWAY, ROAD 337, CHATSWORTH CIRCLE, TRISULA AVENUE, ARENA PARK DRIVE, MOORCROSS DRIVE, CROSSMOOR DRIVE, GRANADA STREET, KLAARWATER ROAD, MR455, MR85, ACCESS ROAD, SAVANNA ROAD, THOMTREE AVENUE, PEARL ROAD (PILLAY ROAD), DEMAT ROAD, PASS MOTALA STORE IN INTAKE ALONG INTAKE ROAD, TO TAFFI KOP TERMINUS



LGKZNG18-2021-SEP **REGION: ALL**

ROUTE

FROM KWA NDENGEZI SHOPPING CENTRE IN KWA NDENGEZI ALONG UNNAMED ROAD MR518, MR468, MR85 RICHMOND ROAD, HIGGINSON HIGHWAY OFF RAMP INTO MOORCROSS DRIVE, MOORTON DRIVE, TRISULA AVENUE, CHATSWORTH CIRCLE, JOYHURST STREET, MAIN STREET, CHATSWORTH CIRCLE, ROAD 337 LINK ROAD INTO HIGGINSON HIGHWAY, GRIMSBY ROAD, SOUTH COAST ROAD, BLAYMEY ROAD, SOUTHERN FREE WAY OFF RAMP INTO MOORE ROAD, SYDNEY ROAD, WARWICK AVENUE, ALICE STREET, SOLDIERS WAY, INTO TERMINUS IN SOLDIERS WAY.

HE LUHN
FROM SOLDIERS WAY BUS TERMINUS INTO QUEEN STREET, RUSSEL STREET, LEOPOLD STREET, MARKET ROAD, ON RAMP INTO SOUTHERN
FREEWAY, OFF RAMP INTO BLARNEY ROAD, SOUTH COAST ROAD, GRIMSBY ROAD, HIGGINSON HIGHWAY OFF RAMP INTO ROAD 337, CHATSWORTH
CIRCLE, JOYHURST STREET, MAI N STREET, CHATSWORTH CIRCLE, TRISULA AVENUE, MOORTON DRIVE, ALONG MOORTON DRIVE, MOORCROSS
DRIVE ON RAMP INTO HIGGINSON HIGHWAY, HIGGINSON HIGHWAY, MR85, RICHMOND ROAD, MR468, MR518 INTO KWA NDENGEZI TOWNSHIP ALONG
UNNAMED ROAD TO KWA NDENGEZI SHOPPING CENTRE.

UNNAMED ROAD TO KWA NDENGEZI SHOPPING CENTRE.
CHARTER SERVICE
CHARTER SERVICE IN TERMS OF SECTION 1 (VI) OF ACT 22 OF 2000.
FROM PLACE OF BUSINESS AT 245 RICHMOND ROAD, MARIANNHILL, PINETOWN FROM WHERE THE VEHICLE WILL BE DISPATCHED TO A PREARRANGED PICK UP POINT WITHIN THE PROVINCE OF KWA ZULU AND FROM SUCH POINT TO POINTS WITHIN THE REPUBLIC OF SOULH AFRICA AND
RETURN TO PRE-ARRANGED PICK UP POINTS.
RENDER A "CHARTER SERVICE" AS CONTEMPLATED BY SECTION 1 (VI) OF ACT 22 OF 2000, TO A GROUP OF PERSONS WHO HIRE THE VEHICLE AND
DRIVER FOR A JOURNEY, AT A CHARGE ARRANGED BEFOREHAND, TO A COMMON DESTINATION ON A ROUTE, DATE AND TIME OF THEIR OWN
CHOICE WITHIN THE SAID PROVINCE/S, AND RETURN TO THE STARTING POINT.
SUBJECT TO THE CONDITIONS THAT.

CHOICE WITHIN THE SAID PROVINCE/S, AND RETURN TO THE STARTING POINT.

SUBJECT TO THE CONDITIONS THAT:

1. NO "COMMUTER SERVICE" AS DEFINED BY SECTION 1 (IX), "LONG DISTANCE SERVICE" AS DEFINED BY SECTION 1 (XXXIII) OR "SCHEDULED SERVICE" AS DEFINED BY SECTION 1 (LXXII) OF ACT 22 OF 2000 WILL BE OPERATED WITHIN OR FROM PIETERMARITZBURG 2. ONCE THE VEHICLE HAS BEEN ALLOCATED TO A GROUP OF PERSONS AS SPECIFIED THE PERSONS SHALL BE PICKED UP AS A GROUP AND SET DOWN AS A GROUP NOTWITHSTANDING THE FACT THAT THE PICK-UP POINT AND THE SET DOWN POINTS NEED NOT BE THE SAME POINT. 3. THE DRIVER OF THE VEHICLE WUNST BE IN POSSESSION OF A PROFESSIONAL DRIVERS PERMIT IN TERMS OF REGULATION 1 15 OF THE ROAD TRAFFIC REGULATIONS.

4. ALL PASSENGERS WILL BE PROTECTED BY VALID PASSENGER LIABILITY INSURANCE COVER OF R10 MILLION PER VEHICLE.

5. THE VEHICLE WILL BE AIR-CONDITIONED.

4. ALL PASSENGERS WILL BE PHOTECTED BY VALID PASSENGER LIABILITY INSURANCE COVER OF RIGINAL FACTORISM.

5. THE VEHICLE WILL BE AIR-CONDITIONED.

6. THE PERMIT MUST BE RENEWED BEFORE THE EXPIRY DATE.

7. THIS SERVICE MAY NOT ENCROACH ON ROUTES OR SERVICES PROVIDED BY DULY AUTHORIZED PUBLIC TRANSPORT OPERATORS.

8. THIS PERMIT SHALL BE REVIEWABLE ANNUALLY.

9. IN TERMS OF SECTION 41 (2)(A)(II) OF ACT 22 OF 2000, AND SUBJECT TO THE DEFINITION OF "APPROPRIATE REGISTRATION AUTHORITY" IN TERMS OF SECTION 41 (2)(A)(II) OF ACT 22 OF 2000, AND SUBJECT TO THE DEFINITION OF "APPROPRIATE REGISTERED IN THE DISTRICT WHERE OF REQUIATION 1 OF THE NATIONAL TRAFFIC REGULATIONS GN. R225 OF 1 7.3.2000, THE VEHICLE SHALL BE REGISTERED IN THE DISTRICT WHERE THE SERVICE COMMENCES. IF THE HOLDER IS A MEMBER OF A REGISTERED COMPANY OR CLOSE CORPORATION, HE/SHE SHALL AT ALL TIME COMPLY WITH THE STATUTES OR LEGAL PROVISIONS APPLICABLE TO THE RELEVANT BODY, WHICHEVER IS APPLICABLE.

10. THE PERMIT SHALL LAPSE UPON BREACH OF THE PROVISIONS OF SECTION 24 OF ACT 74 OF 1977.

11. NO LOUD MUSIC SHALL BE PLAYED IN THE VEHICLE.

12. THE HOLDER SHALL ENSURE THAT OBJECTS OR LITTER IS NOT THROWN FROM THE VEHICLE AND SHALL PROVIDE SUITABLE RECEPTACLES FOR THE STORAGE AND COLLECTION OF LITTER WHILE EN ROUTE SEC 20. (2)(B).

13. THE PERMIT MAY BE REVIEWED AT ANY TIME.

14. THE HOLDER OF THE PERM IT OR OPERATING LICENCE SHALL NOT PERMIT ANY OTHER PERSON TO UNDERTAKE ROAD TRANSPORTATION UNDER THIS AUTHORITY, NOR SHALL HE/SHE ALLOW ANY PERSON TO HAVE CONTROL OVER THE PERM IT/OPERATING LICENCE IN ANY WAY WHATSOEVER OTHER THAN WHILES IN THE EMPLOY OF THE HOLDER.

15. NO GOODS OR PERSONAL EFFECTS OF PASSENGERS MAY BE CONVEYED CONTRARY TO THE PROVISIONS OF REGULATION 257 OF THE ROAD

NO GOODS OR PERSONAL EFFECTS OF PASSENGERS MAY BE CONVEYED CONTRARY TO THE PROVISIONS OF REGULATION 257 OF THE ROAD

A. REGULATIONS, UNLESS SUCH GOODS ARE PLACED IN A SUITABLE GOODS COMPARTMENT, OR SO PLACED THAT IT DOES NOT OBSTRUCT ANY ENTRANCE, EXIT OR PASSAGEWAY SO AS TO CONSTITUTE A DANGER TO PASSENGERS.
16. THE PERMIT OR OPERATING LICENCE SHALL LAPSE IMMEDIATELY UPON BREACH OF ANY OF THESE CONDITIONS AND MUST BE RETURNED TO

THE BOARD WITHIN 7 DAYS.

17. THE VEHICLE MUST BE CLEARLY MARKED "CHARTER SERVICE" THE MINIMUM DIMENSIONS OF ALL LETTERS USED SHALL BE AS FOLLOWS:

HEIGHT 120MM WIDTH 60MM

LGKZNG18-2021-SEP **REGION: ALL**

Application Number: APP0132068 1)

Applicant: CZP MKHIZE 3) ID NO 7211080734086

Association: MOLWENI WYEBANK TAXI ASSOCIATION

Existing Licence Holder: CN MKHIZE 5)

ID NO. 6408265436088

Type of application: DECEASED TRANSFER AND NEW OPERATING 7) LICENCE

Vehicle Type: MINIBUS 9) Region: DURBAN WEST

11)

Gazette Number: LGKZNG18-2021-SEP 2)

Applicant Address: 4) P.O. BOX 592 LINKHILLS 3652

Existing Licence Holder Address: 6) P O BOX 592

MOLWENI HILLCREST **KWA-ZULU NATAL**

1 X 15 (SEATED) + 0 (STANDING) 10)

Operating Licence Number: LGKZN1503000043

12.1 2206O52206OY00047572 - MOLWENI TO HILLCREST.

FROM MOLWENI TAXI RANK TURN RIGHT TO INANDA ROAD AND TURN LEFT OLD MAIN ROAD (R103) PROCEED TO A TAXI STOP NEAR BUS TOYOTA AND THEN TURN BACK AT ASHLEY DRIVE TO HILLCREST TAXI RANK AND RETURN TO MOLWENI BY THE SAME ROUTE.

8)

12.2 2206O52206PE00047575 - MOLWENI TO WATERFALL.

FROM MOLWENI TAXI RANK, TURN RIGHT TO INANDA ROAD AND TURN LEFT TO LINK RD AND THEN TURN RIGHT TO ROCK ROAD AND THEN TURN RIGHT INTO INANDA ROAD AND DRIVE INTO WATERFALL TAXI RANK AND THEN BACK TO MOLWENI TAXI RANK ALONG THE SAME ROUTE.

2206O52206LS00047579 - MOLWENI TO DURBAN. 12.3

FROM MOLWENI TAXI RANK TURN RIGHT TO INANDA ROAD, LEFT OLD MAIN ROAD THEN TURN LEFT INTO M13 AND LEFT INTO N3 AT PARADISE VALLEY AND PROCEED INTO DURBAN, TURN LEFT INTO BEREA ROAD NORTH, INTO OLD DUTCH ROAD, TURN RIGHT INTO MARKET ROAD, RIGHT INTO UNIVERSITY AVENUE, RIGHT TO LANCERS ROAD, RIGHT INTO WILLS ROAD PROCEED INTO THE ALLOCATED TAXI RANK.

FROM WILLS ROAD TAXI RANK, RIGHT INTO WARWICK AVENUE / MARKET ROAD, LEFT INTO WEST STREET, LEFT INTO RUSSEL STREET AND PROCEED DIRECTLY TO THE WESTERN FREEWAY (N3) AND RETURN TO MOLWENI TAXI RANK ALONG THE SAME ROUTE IN THE OPPOSITE DIRECTION

12.4 2206OZ2206PA00047581 - WYEBANK TO NEW GERMANY - PINETOWN AND RETURN

FROM WYEBANK TAXI RANK TURN LEFT TO HILLTOP ROAD, AND TURN LEFT INTO CRESCENT THEN TURN RIGHT INTO HILLTOP ROAD, TURN RIGHT FROM WYEBANK TAXI RANK TURN LEFT TO HILLTOP ROAD, AND TURN LEFT INTO CRESCENT THEN TURN RIGHT INTO HILLTOP ROAD, TURN RIGHT INTO WYEBANK ROAD, AND TURN LEFT INTO GLAMIS ROAD, THEN CROSS INTO SANDER ROAD AND TURN LEFT INTO CONVENTRY AVENUE AND LEFT INTO SHEPSTONE ROAD, RIGHT INTO GLAMIS ROAD, THEN RIGHT INTO CHELSEA AVENUE AND LEFT INTO ESCOM ROAD, LEFT VALLEY VIEW ROAD, RIGHT INTO LENNER ROAD, THEN PROCEED ON STAPLETON ROAD, RIGHT INTO OLD MAIN ROAD, RIGHT INTO ESCOM ROAD, LEFT INTO SUFFERT STREET, RIGHT INTO MASON STREET, RIGHT INTO OPPENHEIMER STREET, LEFT INTO DEVON ROAD RIGHT INTO OPPENHEIMER STREET, LEFT INTO DEVON ROAD RIGHT INTO OPPENHEIMER STREET, LEFT TO DEVON ROAD RIGHT INTO OPPENHEIMER STREET, RIGHT INTO BEVISS ROAD, LEFT INTO CHERRY ROAD, LEFT INTO HENWOOD ROAD AND TURN AROUND ON HENWOOD ROAD TO REJOIN CHERRY ROAD, LEFT INTO CHERRY ROAD, LEFT INTO CHERRY ROAD, LEFT INTO CHERRY ROAD, LEFT INTO GROMPTON STREET, RIGHT INTO HALIFAX ROAD TO REJOIN CROMPTON STREET ALONG CROMPTON STREET, RIGHT INTO SCOTT ROAD, LEFT INTO MANORS ROAD, LEFT INTO GLENUGIE ROAD, THEN PROCEED ON MOODIE STREET, RIGHT INTO HILL STREET THEN JOIN ANDERSON ROAD AND RANK AT ANDERSON ROAD TAX! RANK AND RETURN OF WARMING ALONG THE SAME ROUTE. RETURN TO WYBANK ALONG THE SAME ROUTE

12.5 2206OZ2206RK00047582 - WYEBANK TO PINETOWN

8.1 FROM WYEBANK TAXI RANK TURN LEFT TO CIRCLE DRIVE, PROCEED AND TURN RIGHT TO ORCHID AVENUE AND TURN LEFT INTO DAISY LANE
AND TURN RIGHT INTO ALMOND AVENUE AND RIGHT INTO ALOE AVENUE AND LEFT INTO CHERRY ROAD, AND TURN RIGHT INTO CIRCLE DRIVE AND
RIGHT INTO WYEBANK ROAD AND TURN RIGHT INTO THUTHUKA DRIVE AND LEFT INTO WYEBANK ROAD, RIGHT INTO UMUNGA ROAD, LEFT UMUNGA
ROAD RIGHT MODNI CRESCENT, LEFT UMUNGA ROAD, RIGHT WYBANK ROAD THEN TURN LEFT INTO GLAMIS ROAD AND TURN RIGHT INTO GORDON
PIRRIE CRESCENT AND RIGHT INTO GLAMIS ROAD THEN TURN RIGHT INTO BOSSE STREET AND RIGHT INTO BOHMER ROAD CROSS INTO HIGH
STREET, TURN RIGHT INTO CAMPBELL ROAD WHICH BECOMES GLENUGIE ROAD AND TURN RIGHT INTO KINGS ROAD AND LEFT INTO ANDERSON
ROAD INTO ANDERSON ROAD TAXI RANK AND RETURN BY THE SAME ROUTE TO WYBANK TAXI RANK.

8.2 FROM WYBANK TAXI RANK TURN LEFT INTO UMUNGA ROAD, THEN TURN RIGHT INTO UMDONI CRESCENT AND TURN LEFT INTO UMUNGA ROAD AND LEFT INTO WYBANK ROAD AND RIGHT INTO THUTHUKA DRIVE AND LEFT INTO WYBANK ROAD, THEN LEFT INTO GLAMIS ROAD, TURN RIGHT INTO BOSSE STREET, RIGHT INTO BOHMER ROAD THEN CROSS INTO HIGH SREET AND RIGHT INTO MANORS ROAD AND RIGHT INTO DOONE ROAD, LEFT INTO BEARE DRIVE, CROSS TO JOIN FAIRVIEW CRESCENT AND RIGHT INTO FERNLEIGH ROAD LEFT INTO TYRONE SPY, RIGHT INTO PADFIELD ROAD AND LEFT INTO MANORS ROAD, TURN RIGHT INTO GLENUGIE ROAD AND TURN RIGHT INTO KINGS ROAD AND LEFT INTO ANDERSON ROAD INTO ANDERSON ROAD TAXI RANK AND RETURN BY THE SAME ROUTE TO WYBANK TAXI RANK.

8.3 FROM WYBANK TAXI RANK TURN RIGHT INTO DAHLIA DRIVE, RIGHT INTO ZAMOKUHLE ROAD AND TURN RIGHT INTO ROCK AND TURN RIGHT INTO WYBANK ROAD, RIGHT INTO MARIEVALE DRIVE AND TURN RIGHT INTO KRANTZVIEW ROAD AND TURN LEFT INTO EDWIN SWALES ROAD AND PROCEED INTO KLOOFLANDS ROAD AND LEFT INTO BUCKINGHAM ROAD AND LEFT INTO DOUGLAS ROAD AND TURN LEFT INTO CHORD AND TURN LEFT INTO KLOOF FALLS ROAD AND GIRT INTO MEDIA ROAD LURN LEFT INTO CHURCH ROAD, PROCEED TO WILLINGDON AVENUE TURN RIGHT INTO PIONEER ROAD, PROCEED INTO OLD MAIN ROAD, AND TURN LEFT INTO CHURCH ROAD LEFT INTO MAIS AND TURN LEFT INTO DELMA ROAD AND RIGHT INTO ROAD RIGHT INTO MODERSON ROAD INTO ANDERSON TAXI RANK AND RETURN BY THE SAME ROUTET ON WYBANK TAXI RANK AND RETURN BY THE SAME ROUTET ON WYBANK TAXI RANK AND RETURN BY THE SAME ROUTE TO WYBANK TAXI RANK

12.6 2206OZ2206R400049196 - WYEBANK AND WESTMEAD.

> FROM WYEBANK TAXI RANK TURN RIGHT INTO FANNIN ROAD, PROCEED TO UMGABABA ROAD AND TURN BACK BY THE SAME ROAD AND TURN RIGHT INTO WYEBANK ROAD, PROCEED TO PIONEER ROAD, TURN LEFT INTO M13 AND RIGHT INTO RICHMOND ROAD, TURN RIGHT TO TRAFFORD ROAD, HILLCLIMB ROAD INTO GOODWOOD ROAD, PROCEED TO P.M.C. GROUP AND RETURN BY THE SAME ROUTE AND TURN RIGHT INTO HILLCLIMB ROAD, TURN LEFT INTO SUKUZA ROAD, TURN RIGHT INTO KYLAMI ROAD, TURN LEFT INTO CIRCUIT ROAD AND TURN LEFT INTO MALCOLM ROAD, TURN LEFT INTO ALBERT ROAD, TURN LEFT INTO MICHMOND ROAD, CROSS INTO OLD MAIN ROAD AND TURN RIGHT INTO ANDERSON ROAD INTO ANDERSON ROAD TAXI RANK AND RETURN TO WYEBANK ALONG THE SAME ROUTE



GAZETTE LGKZNG18-2021-SEP

REGION: ALL

12.7	2206OZ21004R00049197 - WYEBANK TO DURBAN.
	FROM MOLWENI TAXI RANK PROCEED BY WYBANK ROAD, TURN LEFT INTO GLAMIS ROAD, CROSS TO SANDER ROAD, TURN LEFT INTO CONVENTRY AVENUE, TURN RIGHT INTO SHEPSTONE ROAD, TURN LEFT INTO OLD MAIN ROAD, TURN RIGHT INTO STAPLETON ROAD, LEFT INTO M13 JOIN N3 TOWARDS DURBAN, LEFT INTO BEREA ROAD NORTH, PROCEED TO JOIN OLD DUTCH ROAD, RIGHT INTO MARKET ROAD, RIGHT INTO UNIVERSITY AVENUE, RIGHT INTO LANCERS LANE, RIGHT INTO WILLS ROAD AND RANK AT WILLS ROAD TAXI RANK. RETURN ALONG WARWICK AVENUE/MARKET ROAD, LEFT INTO WEST STREET, LEFT INTO RUSSEL STREET AND PROCEED DIRECTLY INTO WESTERN FREEWAY (N3) AND RETURN TO MOLWENI TAXI RANKALONG THE SAME ROUTE IN THE OPPOSITE DIRECTION.
12.8	2206RK2206RK00047568 - MOLWENI TO PINETOWN
	FROM MOLWENI TAXI RANK TURN RIGHT TO INANDA ROAD AND PROCEED PASS WATERFALL TO HILLCREST THEN TURN LEFT TO OLD MAIN ROAD AND LEFT TO M13 PROCEED AND TURN LEFT INTO OLD MAIN ROAD AND TURN RIGHT TO ANDERSON RD. INTO ANDERSON RD. TAXI RANK AND RETURN TO MOLWENI.
12.9	2206RK2206RK00047569 - MOLWENI TO NEW GERMANY
	FROM MOLWENI TAXI RANK TURN RIGHT TO INANDA ROAD PROCEED TURN LEFT OLD MAIN RD. AND TURN LEFT TO M13 AND TURN LEFT TO OLD MAIN ROAD IN PINETOWN AND TURN LEFT TO GLENUGIE RD. AND THEN TURN RIGHT TO LAUTH ROAD AND TURN LEFT TO CROMPTON STREET AND THEN LEFT TO SHEPSTONE RD. TO NEW GERMANY AND TURN AROUND AND RETURN BY THE SAME ROUTE.
12.10	2206RK2206R400047571 - MOLWENI TO WESTMEAD.
	FROM MOLWENI TAXI RANK TURN RIGHT TO INANDA RD. TURN LEFT OLD MAIN ROAD AND TURN LEFT TO M13 TURN RIGHT TO RICHMOND ROAD LEFT TO TRAFFORD ROAD LEFT TO ALEXANDER ROAD, LEFT ALEXANDER ROAD AND RETURN BY THE SAME ROUTE.

LGKZNG18-2021-SEP **REGION: ALL**

Application Number: APP0132069 1)

Applicant: □ MARINPINE TRANSPORT(PTY) LTD 3) ID NO. 1970/014849/07 Association: NOT AVAILABLE

Existing Licence Holder: NOT APPLICABLE **ID NO.** NOT APPLICABLE 5)

Type of application: NEW OPERATING LICENCE 7)

9) Vehicle Type: BUS

Region: ETHEKWENI AND ILEMBE 11)

Gazette Number: LGKZNG18-2021-SEP

Applicant Address: 4) PO BOX 386 PINETOWN 3600

Existing Licence Holder Address: 6) NOT APPLICABLE

8) Operating Licence Number: LGKZN1601000173

1 X 36+ (SEATED) + 0 (STANDING) 10)

KZPRERC2780468 - PERSONS AND THEIR PERSONAL EFFECTS:

FROM DESAI STORE. UMLAAS TO PINETOWN HILL STREET BUS RANK AND NEW GERMANY INDUSTRIAL AREA VIA MARIANNHILL STATION. MARIANNHILL HOSPITAL, MARIANNHILL ROAD, RICHMOND ROAD, OLD MAIN ROAD, ANDERSON ROAD, HILL STREET BUS RANK, MOODIE STREET, OLD MAIN ROAD, CROMPTON STREET, SHEPSTONE ROAD, CHELSEA AVENUE, RICHMOND AVENUE, PINESIDE ROAD, ESCOM ROAD, OPPENHEIMER STREET, MASON STREET, OLD MAIN ROAD, ANDERSON ROAD TO HILL STREET BUS RANK AND RETURN VIA THE SAME ROUTE TO OUTER TERMINAL POINTS.

2)

ALTERNATIVELY

ARTERINATIVELY.

FROM DESAI STORE (UMLAAS) TO PINETOWN (HILL STREET BUS RANK) AND NEW GERMANY INDUSTRIAL AREA VIA MARIANNHILL STATION
MARIANNHILL. HOSPITAL, MARIANNHILL ROAD, WESTMEAD ROAD, CIRCUIT ROAD, CLARK ROAD, MOSS ROAD, ALEXANDER ROAD, TRAFFORD ROAD,
GILLITTS ROAD, AND THE NORMAL ROUTE TO PINETOWN/ NEW GERMANY AND RETURN TO OUTER TERMINAL POINTS.

FROM INTAKE TO PINETOWN HILL STREET BUS RANK AND NEW GERMANY INDUSTRIAL AREA VIA KLAARWATER ROAD. ROAD MR85. MARIANNHILL STATION, MARIANNHILL HOSPITAL, MARIANNHILL ROAD, RICHMOND ROAD, OLD ROAD, ANDERSON ROAD, HILL STREET BUS RANK, MODDIE STREET, OLD MAIN ROAD, CROMPTON STREET, SHEPSTONE ROAD, BLAZE ROAD. CHELSEA AVENUE, RICHMOND AVENUE. PINESIDE ROAD, ESCOM ROAD, OPPENHEIMER STREET, MASON STREET, OLD MAIN ROAD, ANDERSON ROAD TO HILL STREET BUS RANK AND RETURN TO OUTER TERMINAL

ALTERNATIVELY
FROM INTAKE TO PINETOWN (HILL STREET BUS RANK) AND NEW GERMANY INDUSTRIAL AREA, VIA KLAARWATER ROAD, ROAD MR85, MARIANNHILL
STATION, MARIANNHILL HOSPITAL, MARIANNHILL ROAD, WESTMEAD ROAD, CIRCUIT ROAD, CLARK ROAD, MOSS ROAD, ALEXANDER ROAD,
TRAFFORD ROAD, GILLITTS ROAD AND THE NORMAL ROUTE TO PINETOWN/ NEW GERMANY AND RETURN TO OUTER TERMINALS POINTS. ROUTE 3

FROM MOTALA STORE TO PINETOWN AND NEW GERMANY LNDUSTRIAL AREA VIA UNNAMED ROADS INTAKE ROAD, KLAARWATER ROAD, ROAD
MR85, MARIANNHILL STATION, MARIANNHILL HOSPITAL, MARIANNHILL ROAD, RICHMOND ROAD, 014 MAIN ROAD, ANDERSON ROAD, HILL STREET
BUS RANK, MOODIE STREET, OLD MAIN ROAD, CROMPTON STREET, SHEPSTONE ROAD, BLAZE ROAD, CHELSEA AVENUE, RICHMOND ROAD,
PINESIDE ROAD, ESCOM ROAD, OPPENHEIMER STREET, MASON ROAD, OLD MAIN ROAD, ANDERSON ROAD TO HILL STREET BUS RANK AND RETURN TO OUTER TERMINAL POINTS.

TO OUTER TERMINAL POINTS.
ALTERNATIVELY
FROM MOTALA STORE TO PINETOWN AND NEW GERMANY INDUSTRIAL AREA, VIA UNNAMED ROAD, INTAKE ROAD, KLAARWATER ROAD. ROAD MR85,
MARIANNHILL STATION, MARIANNHILL HOSPITAL, MARIANNHILL ROAD, WESTMEAD ROAD, CIRCUIT ROAD, CLARK ROAD, MOSS ROAD. ALEXANDER
ROAD, TRAFFORD ROAD, GILLITTS ROAD AND THE NORMAL ROUTE TO PINETOWN / NEW GERMANY AND RETURN TO OUTER TERMINAL POINTS.

ROUTE 4
FROM KLAARWATER STATION TO PINETOWN (HILL STREET BUS RANK), AND NEW GERRMANY INDUSTRIAL AREA VIA MARIANNHILL HOSPITAL,
MARIANNHILL ROAD, RICHMOND ROAD, OLD MAIN ROAD, ANDERSON ROAD, HILL STREET BUS RANK, MOODIE STREET, OLD MAIN ROAD, CROMPTON
STREET, SHEPSTONE ROAD, BLAZE ROAD, CHELSEA AVENUE, RICHMOND AVENUE, PINESIDE ROAD, ESCOM ROAD, OPPENHEIMER STREET, MASON ROAD, OLD MAIN ROAD, ANDERSON ROAD, HILL STREET BUS RANK AND RETURN TO OUTER TERMINAL POINTS.

ROAD, OLD MAIN ROAD, ANDERSON ROAD, HILL STREET BUS HANK AND HEIDRIN TO GOTETT TETRINITY. TO STREET. STATE OF THE TOWN TO PINETOWN (HILL STREET BUS HANK) AND NEW GERMANY INDUSTRIAL AREA, VIA MARIANNHILL HOSPITAL, MARIANNHILL ROAD, RICHMOND ROAD, OLD MAIN ROAD, ANDERSON ROAD, HILL STREET BUS RANK, STREET, OLD MAIN ROAD, CROMPTON STREET, SHEPSTONE ROAD, BLAZE ROAD, CHELSEA AVENUE, RICHMOND AVENUE, ROAD, ESCOM ROAD, OPPENHEIMER STREET, MASON ROAD, OLD MAIN ROAD, ANDERSON ROAD TO HILL STREET BUS RANK, RETURN TO OUTER TERMINAL POINTS.
ALTERNATIVELY
VIA MARIANNHILL HOSPITAL, MARIANNHILL ROAD, WESTMEAD ROAD, CIRCUIT ROAD, CLARK ROAD, MOSS ROAD, ALEXANDER ROAD, TRAFFORD ROAD, GILLITTS ROAD, AND THE NORMAL ROUTE TO PINETOWN/ NEW GERMANY AND RETURN TO OUTER TERMINAL.

BOLITE 6

FROM UMLAAS (DESAI STORE) TO LEICESTER ROAD, MOBEN I VIA MARIANNHILL, ROAD MR 85, UNNAMED ROAD, STREET, ROAD 110I, ROAD 934, ROAD 917, HIGGINSON HIGHWAY, GRIMSBY ROAD, LEICESTER ROAD, AND RETURN TO CORNER TERMINAL POINTS. MOBENI TO PINETOWN AND NEW GERMANY

FROM CORNER OF SOLITH COAST BOAD AND GRIMSBY ROAD ALONG GRIMSBY BOAD HIGGINSON HIGHWAY VIA ALL SLIPWAYS ALONG HIGGINSON FIGURE CONSTRUCTION AND GRINNEST ROAD ACTIONS GRINNEST ROAD, INTEGRISSON INGUINED INTEGRISSON ALL SLEWARTS ALLONG RIGHINOUN HIGHWAY OFF RAMP INTO ARENA PARK DRIVE, RIGHT INTO MOORCROSS DRIVE, RIGHT INTO CROSSMOOR ROAD, GRANADA STREET, KLARWATER ROAD, INTO HANS DETTMAN HIGHWAY, RIGHT ONTO (M1) HIGGINSON HIGHWAY, (M1) MARIANNHILL ROAD, RICHMOND ROAD, OLD MAIN ROAD, ANDERSON ROAD, STANFIELD LANE INTO HILL STREET BUS RANK, HILL STREET, ANDERSON ROAD, OLD MAIN ROAD, CROMPTON, SHEPSTONE ROAD, OTTO VOLÉK ROAD, OLD MAIN ROAD, ANDERSON ROAD, STANFIELD LANÉ INTO HILL STREET.

HILL STREET, ANDERSON ROAD, OLD MAIN ROAD, RICHMOND ROAD, MARIANNHILL ROAD, (M1) HIGGINSON HIGHWAY, (M1) HANS DETTMAN, KLAARWATER ROAD, GRANADA STREET, CROSSMOOR DRIVE, MOORTON DRIVE, CLINIC ROAD, HIGGINSON HIGHWAY, GRIMSBY ROAD. **ROUTE 7**

FROM ST, MARY'S HOSPITAL TO PINETOWN (HILL STREET BUS RANK) VIA MARIANNHILL ROAD, RICHMOND ROAD, OLD MAIN ROAD, ANDERSON ROAD, HILL STREET BUS RANK AND RETURN VIA MOODIE STREET TO OUTER TERMINAL POINTS.

ROOTE FROM MARIANNRIDGE TOWNSHIP TO DURBAN (VICTORIA STREET BUS RANK) VIA MARIANNHILL ROAD, ROAD MR 85, HIGGINSON HIGHWAY, GRIMSBY ROAD, SOUTH COAST ROAD, SARNIA ROAD, UMBILO ROAD, SYDNEY ROAD, WARWICK AVENUE, VICTORIA STREET BUS RANK.

RETURN VICTORIA STREET BUS RANK, WARWICK AVENUE, WILLIAMS ROAD, CANBERRA ROAD, SYDNEY ROAD, UMBILO ROAD, ROAD, SOUTH COAST ROAD, GRIMSBY ROAD, HIGGINSON HIGHWAY, ROAD MR 85, MARIANNRIDGE TOWNSHIP.

PERSONS AND THEIR PERSONAL EFFECTS.

FEROM MARIANNRIDGE TOWNSHIP TO DURBAN (WINTERTON WALK BUS RANK) VIA MARIANNHILL ROAD, ST. MARY'S HOSPITAL, MARIANNHILL ROAD, RICHMOND ROAD, OLD MAIN ROAD, KIRK ROAD, NATIONAL ROAD N3, WESTERN FREEWAY, AND RETURN VIA MANSFIELD ROAD, CENTENARY ROAD, MARKET ROAD, LEOPOLD STREET, BEREA ROAD, OFF RAMP INTO RICHMOND ROAD, SWANFIELD ROAD, DER SANGROUND ROAD, OFF RAMP INTO RICHMOND ROAD, SWANFIELD ROAD, BERS RANK, GILLITTS ROAD, RICHMOND ROAD, SWANFIELD ROAD, BERS RANK, GILLITTS ROAD, RICHMOND ROAD, SWANFIELD ROAD, BERS RANK, GILLITTS ROAD, RICHMOND ROAD, MARIANNHILL ROAD, ST. MARY'S HOSPITAL, MARIANNHILL ROAD INTO MARIANNRIDGE TOWNSHIP

MARIAMATIDGE 1970/01 : ROUTE 10 PERSONS AND THEIR PERSONAL EFFECTS 1 (A) FROM UMLAAS (DESAI STORE) TO PINETOWN AND NEW GERMANY INDUSTRIAL AREAS VIA MARIANNHILL STATION, MARIANNHILL HOSPITAL,



LGKZNG18-2021-SEP

REGION: ALL

MARIANNHILL ROAD, RICHMOND ROAD, OLD MAIN ROAD, GLENUGIE ROAD, LAUTH ROAD, CROMPTON STREET, SHEPSTONE ROAD, BLAZE ROAD,

MARIANNHILL ROAD, RICHMOND ROAD, OLD MAIN ROAD, GLENUGIE ROAD, LAUTH ROAD, CROMPTON STREET, SHEPSTONE ROAD, BLAZE ROAD, CHELSEA AVENUE, RICHMOND AVENUE, VALLEY VIEW ROAD, RICHMOND AVENUE, ESCOM ROAD, HENDERSON ROAD, OPPENHEIMER STREET, MASON ROAD, OLD MAIN ROAD AND RETURN TO OUTER TERMINAL POINTS.

1 (B) FROM UMLAAS STORE TO PINETOWN VIA MARIANNHILL STATION, MARIANNHILL HOSPITAL, MARIANNHILL ROAD, RICHMOND ROAD, OLD MAIN ROAD, GLENUGIE ROAD, KINGS ROAD, ANDERSON ROAD, OLD MAIN ROAD AND RETURN TO OUTER TERMINAL POINTS.
2 (A) FROM INTAKE TO PINETOWN AND NEW GERMANY INDUSTRIAL AREAS VIA KLAARWATER ROAD, ROAD MR 85, MARIANNHILL STATION.
MARIANNHILL HOSPITAL, MARIANNHILL ROAD, OLD MAIN ROAD, GLENUGIE ROAD, LAUTH ROAD, CROMPTON STREET, SHEPSTONE ROAD, BLAZE ROAD, CHELSEA AVENUE, RICHMOND AVENUE, VALLEY VIEW ROAD, RICHMOND AVENUE, ESCOM ROAD, HENDERSON ROAD, OPPENHEIMER STREET, MASON ROAD, OLD MAIN ROAD AND RETURN TO OUTER TERMINAL POINTS.
2 (B) FROM INTAKE TO PINETOWN VIA KLAARWATER ROAD, ROAD MR 85, MARIANNHILL STATION, MARIANNHILL HOSPITAL, MARIANNHILL ROAD, RICHMOND ROAD, OLD MAIN ROAD, GLENUGIE ROAD, KINGS ROAD, ANDERSON ROAD, OLD MAIN ROAD AND RETURN TO OUTER TERMINAL POINTS.
3 (A) FROM MOTALA STORE TO PINETOWN AND NEW GERMANY INDUSTRIA L AREAS VIA UNNAMED ROAD, LINTAKE ROAD, KLAARWATER ROAD, ROAD, MR 85, MARIANNHILL STATION, MARIANNHILL HOSPITAL, MARIANNHILL HOSPITAL, MARIANNHILL HOSPITAL, MARIANNHILL HOSPITAL, MARIANNHILL HOSPITAL, MARIANNHILL HOSPITAL, MARIANNHILL STATION, MARIANNHILL STATION, MARIANNHILL HOSPITAL, MARIANNHILL STATION, MARIANNHILL STATION, MARIANNHILL HOSPITAL, MARIANNHILL ROAD, CHOMPON STREET, SHEPSTONE ROAD, BLAZE ROAD, CHELSEA AVENUE, RICHMOND ROAD, OLD MAIN ROAD, CIEDMIGE ROAD, LAUTH ROAD, CROMPTON STREET, SHEPSTONE ROAD, BLAZE ROAD, CHELSEA AVENUE, RICHMOND ROAD, OLD MAIN ROAD, RICHMOND AVENUE, ESCOM ROAD, HENDERSON ROAD, OPPENHEIMER STREET, MASON ROAD, OLD MAIN ROAD, AND RETURN TO OUTER TERMINAL POINTS.
1 (B) FROM MOTALA STORE TO PINETOWN VIA UNNAMED ROAD, NITAKE ROAD, ROAD RA BS, MARIA

ROUTE 11

PERSONS AND THEIR PERSONAL EFFECTS

MARIANNHILL TOWNSHIP TO PINETOWN (HILL STREET BUS RANK) AND NEW GERMANY INDUSTRIAL AREA VIA UNNAMED ROAD, MARIANNHILL HOSPITAL, MARIANNHILL ROAD, RICHMOND ROAD, MAIN ROAD, CROMPTON SHEPSTONE ROAD, BLAZE ROAD, CHELSEA AVENUE, RICHMOND AVENUE, PINESIDE ROAD, ESCOM ROAD, OPPENHEIMER STREET, MASON ROAD, OLD MAIN ROAD, ANDERSON ROAD TO HILL STREET BUS RANK AND RETURN.

ROUTE 12

MARIANNRIDGE TOWNSHIP TO DURBAN (I) INWARDS

TROM TERMINAL POINT IN NEPTUNE DRIVE AT MERCURY CRESCENT, THEN LEFT ALONG MERCURY CRESCENT, RIGHT INTO NEPTUNE DRIVE, LEFT INTO MILKY WAY, RIGHT INTO CENTRAL DRIVE, LEFT INTO CARINA ROAD, RIGHT INTO GEMINI WAY, LEFT INTO MILKY WAY, CROSS OVER RICHMOND ROAD, OLD RICHMOND ROAD, CROSS OVER 455, OLD RICHMOND ROAD, SARNIA ROAD, R610, N2, N3, WESTERN FREEWAY, RAMSEY AVENUE, BEREA ROAD NORTH, OLD DUTCH ROAD, ALICE STREET, CENTENARY ROAD, MANSFIELD ROAD TO WINTERTON WALK BUS RANK. (I I) ALTERNATIVELY

(II) ALTERNATIVELY
AS PER ROUTE (I) ABOVE TO GEMINI WAY, THEN MILKY WAY, CROSS OVER RICHMOND ROAD, OLD RICHMOND ROAD, MR 455, R610, THENCE AS PER ROUTE (I) TO TERMINAL POINT AT WINTERTON WALK BUS RANK.

(III) OUTWARDS

WINTERTON WALK BUS RANK, MANSFIELD ROAD, CENTENARY ROAD, MARKET ROAD, LEOPOLD STREET, CANONGATE ROAD, BEREA ROAD SOUTH, WESTERN FREEWAY, N3, N2, R610, SARNIA ROAD, OLD RICHMOND ROAD, CROSS OVER RICHMOND ROAD, MILKY WAY, RIGHT INTO GEMINI WAY, LEFT INTO CARINA ROAD, RIGHT INTO CENTRAL DRIVE, LEFT INTO MILKY WAY, RIGHT INTO NEPTUNE DRIVE, RIGHT INTO MERCURY CRESCENT TO TERMINAL POINT IN NEPTUNE DRIVE AT MERCURY CRESCENT.

(IV) ALTERNATIVELY
AS PER ROUTE (III) ABOVE TO R610, THEN MR 455, OLD RICHMOND ROAD, CROSS OVER RICHMOND ROAD, MILKY WAY, THENCE AS PER ROUTE (III) TO TERMINAL POINT IN NEPTUNE DRIVE AT MERCURY CRESCENT.

TO TERMINAL POINT IN NEPTUNE DRIVE AT MERCURY CRESCENT.

ROUTE 13
PERSONS AND THEIR PERSONAL EFFECTS
FROM CUTSHWAYO'S KRAAL ADJOINING JOE BHANA'S FARM TO NEW GERMANY
FROM CUTSHWAYO'S KRAAL ADJOINING JOE BHANAS FARM ALONG MR 518, 468, 85 MARIANNHILL ROAD, TURN LEFT INTO MONASTERY/ ST. MARY'S
JUNCTION AND TRAVEL ALONG OLD MR 85 MARIANNHILL ROAD UNTIL WE REACH THE MONASTERY/ ST. MARY'S BUS STOP, MAKE U TURN AND
TRAVEL ALONG OLD MR 85, MARIANNHILL ROAD, AT THE T JUNCTION TURN LEFT INTO MARIANNHILL ROAD, WESTMEAD ROAD, CIRCUIT ROAD,
CLARK ROAD, ALEXNNDER ROAD, RICHMOND ROAD, SWANFIELD ROAD, AUBREY ROAD.

MARIANNRDGE TO PINETOWN AND NEW GERMANY

INWARUS
FROM TERMINAL POINT IN NEPTUNE DRIVE AT MERCURY CRESCENT THEN LEFT ALONG MERCURY CRESCENT, RIGHT INTO NEPTUNE DRIVE, LEFT
INTO MILKY WAY, RIGHT INTO CENTRAL DRIVE, LEFT INTO CARINA ROAD, RIGHT INTO GEMINI WAY, LEFT INTO MILKY WAY, LEFT INTO MARIANNHILL
ROAD, RICHMOND ROAD, OLD MAIN ROAD, ANDERSON ROAD, STANFIELD LANG, TITO HILL BUS RANK, INTO HILL STREET, ANDERSON ROAD, OLD
MAIN ROAD, GLENUGIE ROAD, LAUTH ROAD, CROMPTON STREET, SHEPSTONE ROAD, OTTO VOLEK ROAD, VALLEY VIEW ROAD, ESCOM ROAD, CHELSEA AVENUE, BLASE ROAD, TO TERMINUS AT NOTEX FACTORY.

OU WARDS
FROM NOTEX FACTORY IN BLASE ROAD, ALONG BLASE ROAD, CHELSEA AVENUE, ESCOM ROAD, VALLEY VIEW ROAD, OTTO VOLEK ROAD,
SHEPSTONE ROAD, CROMPTON STREET, LAUTH ROAD, GLENUGIE ROAD, OLD MAIN ROAD, ANDERSON ROAD, STANFORD LANE, INTO HILL STREET
BUS RANK, INTO HILL STREET, ANDERSON ROAD, OLD MAIN ROAD, RICHMOND ROAD, MARIANNHILL ROAD, MILKY WAY, LEFT INTO GEMINI WAY,
LEFT INTO CARINA WAY, RIGHT INTO CENTRAL DRIVE, LEFT INTO MILKY WAY, RIGHT INTO NEPTUNE DRIVE, RIGHT INTO MERCURY CRESCENT TO
TERMINAL POINT IN NEPTUNE DRIVE IT MERCURY CRESCENT.

ROUTE 15

MARIANNRIDGE TOWNSHIP TO DURBAN (WINTERTON ROAD BUS RANK)
FROM THE CORNER OF NEPTUNE DRIVE AND MERCURY CRESCENT ALONG MERCURY CRESCENT, NEPTUNE DRIVE, MILKY WAY, MARIANNHILL
ROAD, RICHMOND ROAD, SWANFIELD ROAD, AUBREY ROAD, GILLITTS ROAD INTO SURPRISE FARM BUS RANK (BIERS RANK) SWANFIELD,
RICHMOND ROAD, OLD MAIN ROAD, ANDERSON ROAD, STANFIELD LANE INTO PINETOWN HILL STREET BUS RANK THEN ALONG HILL STREET,
ANDERSON ROAD, OLD MAIN ROAD, STAPLETON ROAD, GLIDE ON N3, R 103, JAN SMUTS HIGHWAY, BRICKFIELD ROAD, TILLS CRESCENT, GLIDE ON
N3 (WESTERN FREEWAY) RAMSEY AVENUE, BERBEA ROAD, OLD DUTCH ROAD, CENTENAR Y ROAD, MANSFIELD ROAD, TO WINTERTON ROAD BUS
RANK, AND RETURN FROM WINTERTON ROAD BUS RANK ALONG MANSFIELD ROAD, CENTENARY ROAD, MARKET ROAD, LEOPOLD STREET,
CANONGATE ROAD, N3, (WESTERN FREEWAY), OFF RAMP INTO BRICKFIELD ROAD, JAN SMUTS HIGHWAY, R 103, GLIDE OFF INTO UNNAMED ROAD
LEADING TO STAPLETON ROAD, OLD MAIN ROAD, ANDERSON ROAD, OLD MAIN ROAD, SWANFIELD LANE, INTO PINETOWN HILL STREET BUS RANK
THEN ALONG HILL STREET, ANDERSON ROAD, SWANFIELD ROAD, AUBREY ROAD, GILLITTS ROAD, INTO SURPRISE FARM BUS RANK (BIERS RANK),
SWANFIELD ROAD, RICHMOND ROAD, MARIANNHILL ROAD, MILKY WAY, NEPTUNE DRIVE, TO THE TERMINUS AT THE COMER OF NEPTUNE DRIVE AND
MERCURY CRESCENT.
ROUTE 16

PERSONS AND THEIR PERSONAL EFFECTS

PERSONS AND THEIR PERSONAL EFFECTS
FROM TERMINAL POINT TO NEPTUNE DRIVE AT MERCURY CRESCENT THEN LEFT ALONG MERCURY CRESCENT, RIGHT INTO NEPTUNE DRIVE, LEFT
INTO MILKY WAY, RIGHT INTO CENTRA L DRIVE, LEFT INTO CARINA ROAD, RIGHT INTO GEMINI WAY, LEFT INTO MIIKY WAY, LEFT INTO MARIANNHILL
ROAD, RICHMOND ROAD, OLD MAIN ROAD, ANDERSON ROAD, STANFIELD LANE, INTO HILL STREET BUS RANK, INTO HILL STREET, ANDERSON ROAD,
OLD MAIN ROAD. STAPLETON ROAD, LINK ROAD N3, R 103, JAN SMUTS HIGHWAY, GLIDE ONTO N3, WESTERN FREEWAY, OLD DUTCH ROAD,
CENTENARY ROAD, MANSFIELD ROAD INTO WINTERTON WALK BUS RANK, FROM WINTERTON WALK BUS RANK INTO MANSFIELD ROAD, CENTENARY
ROAD, MARKET ROAD, LEOPOLD STREET, CANONGATE ROAD, N3 WESTERN FREEWAY, GLIDE ON INTO JAN SMUTS HIGHWAY, R 103, GLIDE OFF INTO
UNNAMED ROAD LEADING TO STAPLETON ROAD, STAPLETON ROAD, OLD MAIN ROAD, ANDERSON ROAD, STANFIELD LANE, INTO HILL STREET BUS
RANK, INTO HILL STREET, ANDERSON ROAD, OLD MAIN ROAD, RICHMOND ROAD, MARIANNHILL ROAD, MILKY WAY, GEMINI WAY, CARINA ROAD,
CENTRAL DRIVE, LEFT MILKY WAY, RIGHT NEPTUNE DRIVE, RIGHT MERCURY CRESCENT, TO TERMINAL POINT IN NEPTUNE DRIVE AT MERCURY CRESCENT

CRESCENT.
FROM MARIANNHILL, RICHMOND, OLD MAIN, ANDERSON ROADS, HILL AND MOODIE STREETS, OLD MAIN, STAPLETON ROAD, NATIONAL N3 ROADS, JAN SMUTS HIGHWAY, RANDLES ROAD, BRICKFIELD ROADS, TILLS CRESCENT, GLIDE ON FREEWAY, BEREA, OLD DUTCH, LEATHERN, MANSFIELD ROADS TO BUS RANK AND RETURN.



LGKZNG18-2021-SEP

REGION: ALL

FROM DEMAT (TERMINAL POINT AT E.M. MOTALA STORE) VIA DEMAT ROAD, INTAKE ROAD, KLAARWATER BOAD, MR 85, MR 455, KLAARWATER BOAD, SHALLGROSS ROAD, BLUNDELL ROAD, MAIN ROAD, SARNIA ROAD, UNNAMED ROAD, SARNIA ROAD, UMBILO ROAD, SYDNEY ROAD, WARWICK AVENUE, INTO VICTORIA BUS TERMINUS AND RETURN FROM VICTORIA BUS TERMINUS INTO WARWICK AVENUE, WILLIAMS ROAD, SYDNEY ROAD, UMBILO ROAD, SARNIA ROAD, MAIN ROAD, BLUNDELL ROAD, SHALLGROSS ROAD, KLAARWATER ROAD, MR 455, MR 85, KLAARWATER ROAD, INTAKE ROAD, DEMAT ROAD, TO TERMINUS AT E.M MOTALA STORE AT DEMAT. BOUTE 18

ROUTE 18
DEMAT TO DURBAN
PERSONS AND THEIR PERSONAL EFFECTS
DEMAT (TERMINAL POINT AT E.M. MOTALA STORE) ALONG DEMAT ROAD (PILLAY'S ROAD) RIGHT INTO PEARL ROAD, LEFT INTO THORNTREE
AVENUE, INTO SAVANNA ROAD, LEFT INTO ACCESS ROAD, RIGHT INTO MR85, LEFT INTO MR 455, RIGHT INTO KLAARWATER ROAD, RIGHT INTO
GRANADA STREET, LEFT INTO CROSSMONR DRIVE, LEFT INTO MOORCROSS DRIVE, LEFT INTO SLIPWAY INTO HIGGINSON HIGHWAY, GRIMSBY ROAD
, LEFT INTO SOUTH COAST ROAD, LEFT INTO EDWIN SWALES DRIVE (R610) ACCESS ROAD INTO SARNIA ROAD, UMBILO ROAD, SYDNEY ROAD,
WARWICK AVENUE, INTO VICTORIA STREET BUS RANK.
FROM VICTORIA STREET BUS RANK INTO WARWICK AVENUE, WILLIAMS ROAD, SYDNEY ROAD, UMBILO ROAD, SARNIA ROAD, ACCESS ROAD IN TO
EDWIN SWALES DRIVE (R610) RIGHT INTO SOUTH COAST ROAD, RIGHT INTO GRIMSBY ROAD, HIGGINSON HIGHWAY, ACCESS ROAD INTO
MOORCROSS DRIVE, RIGHT INTO CROSSMOORD RIVE, RIGHT INTO GRANADA STREET, LEFT INTO KLAARWATER ROAD, LEFT INTO MR 455, RIGHT
INTO MR 85, LEFT INTO ACCESS ROAD, INTO SAVANNA DRIVE, IN TO THORNTREE AVENUE INTO PEARL ROAD, LEFT INTO DEMAT ROAD (PILLAY
ROAD) TO TERMINUS AT E.M MOTALA STORE IN DEMAT. ROUTÉ 19

FROM INTAKE (MOTALA STORE) TO DURBAN (VICTORIA STREET BUS RANK) VIA UNNAMED ROAD, INTAKE ROAD, KLAARWATER ROAD, ROAD MR 85, UNNAMED ROAD, GRANADA STREET, ROAD 1101, ROAD 934, ROAD 917, INTO SLIPWAY AND THEN ALONG HIGGINSON HIGHWAY, GRIMSBY ROAD, SOUTH COAST ROAD, EDWIN SWALES V C DRIVE, SARNIA ROAD, UMBILD ROAD, CONGELLA ROAD, SYDNEY ROAD, WARWICK AVENUE, TO TERMINAL POINT AT VICTORIA STREET BUS RANK AND RETURN VIA WARWICK AVENUE, WILLIAMS ROAD, CANBERRA ROAD, SYDNEY ROAD, CONGELLA ROAD, UMBILO ROAD, SARNIA ROAD, EDWIN SWALES V C DRIVE, SOUTH COAST ROAD, GRIMSBY ROAD, HIGGINSON HIGHWAY, INTO SLIPWAY AND THEN ALONG ROAD 917, ROAD 934, ROAD 1101, GRANADA STREET, UNNAMED ROAD, ROAD MR 85, KLAARWATER ROAD, INTAKE ROAD, UNNAMED ROAD TO TERMINAL POINT AT MOLALA STORE ROUTE 20

FROM MARINPINE'S BUS DEPOT IN MARIANNHILL TO POINT AND RETURN

FROM MARINPINE'S BUS DEPOT IN MARIANNHILL TO POINT AND RETURN FROM THE DEPOT IN MARIANNHILL, ALONG MR 468, RIGHT INTO MR 85, LEFT I NTO M R455, RIGHT INTO KL AARWATER ROAD, RIGHT INTO GRANADA STREET, LEFT INTO ROAD 1101 (CROSSMOOR,) LEFT INTO ROAD 917 (MOORCROSS DRIVE,) LINK ROAD INTO HIGGINSON HIGHWAY, ALONG HIGGINSON HIGHWAY INTO GRIMSBY ROAD, LEFT INTO SOUTH COAST ROAD, ALONG SOUTH COAST ROAD, LEFT INTO EDWIN SWALES VC DRIVE (R610) LINK ROAD INTO SARNIA ROAD, UMBLO ROAD, HIGHT INTO SYDNEY ROAD, WARWICK AVENUE, RIGHT INTO LOCE STREET, ALONG ALICE STREET, ALONG ALICE STREET, ALONG WINDER STREET, RIGHT INTO POINT ROAD TO AUTHORIZED TERMINAL POINT AT THE END OF POINT ROAD IN VICINITY OF SIGNAL ROAD.

ROAD.

AND RETURN FROM TERMINAL POINT AT END OF POINT ROAD IN THE VICINITY OF SIGNAL ROAD, ALONG POINT ROAD, LEFT INTO AND ALONG BAY ATERRACE, LEFT INTO AND ALONG VICTORIA EMBANKMENT, RIGHT INTO AND ALONG STANGER STREET, LEFT INTO AND ALONG ORDNANCE ROAD, RIGHT INTO PRIOR ROAD, ALONG PRIOR ROAD, LEFT INTO AND ALONG OLD FORT ROAD, INTO AND ALONG LEOPOLD STREET, LEFT INTO AND ALONG MARKET ROAD, LEFT INTO WARRWICK AVENUE, RIGHT INTO WILLIAMS ROAD, INTO SYDNEY ROAD, LEFT INTO UMBILD ROAD, INTO SARNIA ROAD, LINK ROAD INTO EDWIN SWALES DRIVE 8610), RIGHT INTO SOUTH COAST ROAD, ALONG SOUTH COAST ROAD, RIGHT INTO GRIMSBY ROAD, INTO HIGGINSON HIGHWAY, ALONG HIGGINSON HIGHWAY, ALONG HIGHWAY LINK ROAD 1 INTO ROAD 601 (RENA PARK) ROAD 917 (MOORCROSS DRIVE), RIGHT INTO ROAD 101 (CROSSRNOOR DRIVE), ALONG CROSSMOOR DRIVE, RIGHT INTO GRANADA STREET, LEFT INTO KLAARWATER ROAD, LEFT INTO MR 455 RIGHT INTO MR 85, LEFT INTO MR 468 TO TERMINAL POINT AT MARINPINE'S BUS DEPOT.

ROUTE 21 - CIRCULAR SERVICE
FROM CUTSHWAYO'S KRAAL ADJOINING JOE BHANAS FARM TO MALVERN SHOPPING CENTRE
PERSONS AND THEIR PERSONAL EFFECTS

PERSONS AND THEIR PERSONAL EFFECTS
FROM CUTSHWAYO'S KRAAL ADJOINING JOE BHANA'S FARM IO MALVERN SHOPFING CENTRE
PERSONS AND THEIR PERSONAL EFFECTS
FROM CUTSHWAYO'S KRAAL ADJOINING JOE BHANA'S FARM ALONG MR 518, 468, 85, 455, RIGHT INTO KLAARWATER ROAD, RIGHT INTO GRANADA
STREET, LEFT INTO ROAD 1101, LEFT INTO 917, LEFT INTO RAMP INTO HIGHWAY, LEFT OFF RAMP INTO ASTRAL DRIVE, ALONG ASTRAL
DRIVE, ERICA AVENUE, CROSS BRIDGE (UMHLATUZANA RIVER) INTO GARRICK ROAD, (CAVENDISH RAILWAY STATION) TURN LEFT OVER RAILWAY
BRIDGE, PROCEED ALONG GARRICK ROAD, TURN LEFT INTO STELLA ROAD, ALONG STELLA ROAD, TURN RIGHT INTO STELA ROAD, TURN R

MARIANNHILL TO DURBAN (FREEWAY EXPRESS)

FROM MARINPINE BUS DEPOT IN MARIANNHILL ALONG MR 468, MR 85, HIGGINSON HIGHWAY, GRIMSBY ROAD, SOUTH COAST ROAD, BLAMEY ROAD, LINK ROAD INTO SOUTHERN FREEWAY, LINK ROAD INTO MOORE ROAD, MOORE ROAD, SYDNEY ROAD, WARWICK AVENUE INTO VICTORIA STREET

AND RETURN FROM VICTORIA STREET BUS RANK ALONG WARWICK AVENUE, WILLIAMS ROAD, LINK ROAD INTO SOUTHERN FREEWAY, LINK ROAD INTO BLAMEY ROAD, SOUTH COAST ROAD, GRIMSBY ROAD, HIGGINSON HIGHWAY, MR85, MR 468, TO TERMINUS AT MARINPINE BUS DEPOT IN MARIANNHILL.

MARIANNRIDGE TO POINT ROAD

FROM THE CORNER OF NEPTUNE DRIVE AND MERCURY CRESCENT ALONG MERCURY CRESCENT, NEPTUNE DRIVE, MILKY WAY, LEFT, RIGHT INTO FROM THE CORNER OF NEPTUNE DRIVE AND MERCURY CRESCENT ALONG MERCURY CRESCENT, NEPTUNE DRIVE, MILKY WAY, LEFT, RIGHT INTO CENTRAL DRIVE, LEFT IN TO CARINA ROAD, RIGHT INTO GEMINI WAY, LEFT INTO MILKY WAY, LEFT INTO MARIANNHILL ROAD, RICHMOND ROAD, OLD MAIN ROAD, STAPLETON ROAD, LINK ROAD N3, R 103, JAN SMUTS HIGHWAY, WESTRIDGE OVERPASS BRIDGE, RAMSEY AVENUE, BEREA ROAD NORTH, OLD DUTCH ROAD, ALICE STREET, OLD FORT ROAD, PRINCE ALFRED STREET, CATO STREET, WINDER STREET, POINT ROAD TO AUTHORISED TERMINIS AT END OF POINT ROAD NEAR SIGNAL ROAD, FROM TERMINAL POINT AT END OF POINT ROAD NEAR SIGNAL ROAD, ALONG POINT ROAD, BEYER ROAD, LEOPOLD STREET, CANONGATE ROAD, BEREA ROAD, BEREA ROAD SOUTH, JAN SMUTS HIGHWAY, R 103, GLIDE OFF INTO UNNAMED ROAD LEADING TO STAPLETON ROAD, STAPLETON ROAD, LEFT INTO OLD MAIN ROAD, RICHMOND ROAD, MARIANNHILL ROAD, RIGHT IN TO MILKY WAY, RIGHT INTO GEMINI WAY, LEFT INTO CARINA ROAD, RIGHT INTO CENTRAL DRIVE, LEFT INTO MILKY WAY, RIGHT INTO NEPTUNE DRIVE, RIGHT INTO MERCURY CRESCENT TO TERMINAL POINT IN PETUNE DRIVE, A MERCURY CRESCENT TO TERMINAL POINT IN PETUNE DRIVE AT MERCURY CRESCENT. TERMINAL POINT IN NEPTUNE DRIVE AT MERCURY CRESCENT.

CUTSHWAYO'S KRAA L TO DURBAN (VICTORIA STREET BUS RANK)

CUTSHWAYO'S KRAA L TO DURBAN (VICTORIA STREET BUS RANK)
FROM CUTSHWAYO'S KRAAL ALOONG MR 518, 488, 85, 455, RIGHT INTO KLAARWATER ROAD, RIGHT INTO GRANADA STREET, LEFT INTO ROAD 1101,
LEFT INTO ROAD 917, ON RAMP INTO HIGGINSON HIGHWAY, GRIMSBY ROAD, LEFT INTO SOUTH COAST ROAD, LEFT INTO EDWIN SWALES DRIVE (R6
10), RIGHT INTO LINK ROAD INTO SARNIA ROAD, CONGELLA ROAD, UMBILO ROAD, RIGHT INTO SYDNEY ROAD, WARWICK AVENUE, OLD DUTCH
ROAD, ALICE STREET, RIGHT INTO MARKET ROAD, INTO VICTORIA BUS RANK AND RETURN FROM VICTORIA STREET BUS RANK, WARWICK AVENUE,
WILLIAMS ROAD, CANBERRA ROAD, LEFT INTO SYDNEY ROAD, LEFT INTO UMBILO ROAD, CONGELLA ROAD, SARNIA ROAD, LINK ROAD, INTO EDWIN
SWALES DRIVE (R610), RIGHT INTO SOUTH COAST ROAD, RIGHT INTO GRIMSBY ROAD, HIGGINSON HIGHWAY, OFF RAMP INTO ROAD 601/917, RIGHT
INTO ROAD 917, RIGHT INTO ROAD 1101, RIGHT INTO GRANADA STREET, LEFT INTO KLAARWATER ROAD, LEFT INTO MR 455, MR 85, MR 468, MR 518
TO CUTSHWAYO'S KRAAL.



LGKZNG18-2021-SEP

REGION: ALL

A PARTY OF PERSONS WHO HAVE ORGANISED THEMSELVES INTO A GROUP, AND THEIR PERSONAL EFFECTS, FROM POINTS WITHIN A RADIUS OF AFAIT OF TEAGONS WIND TAVE ORDANISED THEMSELVES TO POINTS WITHIN THE REPUBLIC OF SOUTH AFRICA AND RETURN TO POINTS WITHIN A RADIUS OF 25KM (TWENTY-FIVE KILOMETRES) FROM MARIANNHILL POST OFFICE. SUTHIN A RADIUS OF 25KM (TWENTY-FIVE KILOMETRES) FROM MARIANNHILL POST OFFICE. SUBJECT: TO THE EXPLICIT CONDITION THAT THE CONVEYANCE OF SUCH A GROUP OF PERSONS MAY ONLY BE UNDERTAKEN IF SAME GROUP OF PERSONS UNDERTAKE THE FORWARD JOURNEY AND THE RETURN JOURNEY AS A PARTY FOR THE EXCLUSIVE MUTUAL PURPOSE TO ATTEND ONE

OR MORE OF THE FOLLOWING OCCASIONS:

(I) A WEDDING (II) A FUNERAL (III) A RELIGIOUS GATHERING

(IV) A SPORTS MEETING, EITHER AS COMPETITORS OR AS SPECTATORS (V) A PICNIC OF ANY OTHER SIMILAR FORM OF ORGANISED AMUSEMENT OR RECREATION

PERSONS WHO ARE IN POSSESSION OF VALID RAIL OR S.A RAILWAY ROAD TRANSPORT SERVICE TICKET AND PARCELS ON A VEHICLE HIRE BASIS ON BEHALF OF THE S.A RAILWAYS, ON ROUTES OR WITHIN AREAS COVERED BY PERMITS ISSUED TO THE S.A RAIL WAYS BY LOCAL ROAD

ROUTE 26A
FROM ST. WENDOLIN TO DURBAN VIA ESCOMBE
FROM ST. WENDOLIN ALONG ST. WENDOLIN ROAD MR 85 (M 1) MR 455 (M34), KLAARWATER ROAD, SHALLCROSS ROAD, BLUNDELL ROAD, MAIN
ROAD, SARNIA ROAD, UMBILO ROAD, SYDNEY ROAD, WARWICK AVENUE INTO VICTORIA STREET.
AND RETURN FROM VICTORIA STREET BUS RANK INTO WARWICK AVENUE, WILLIAM ROAD, SYDNEY ROAD, UMBILO ROAD, SARNIA ROAD, MAIN
ROAD, BLUNDELL ROAD, SHALLCROSS ROAD, KLAARWATER ROAD, MR 455 (M34) MR85 (M 1) ST. WENDOLIN ROAD.
ROUTE 26B
BREDASFONTEIN TO DURBAN

BREDASFONTEIN TO DURBAN

BREDASFONTEIN ALONG D 72, D561, 2M 65, EASTERLY DIRECTION KNOWN AS MNTANONTENENGAYO, PASS CLIFTON HEIGHTS STORE, ALONG 2M 65 KNOWN AS ZWELIBOMYU PASS MKHIZE STORE PASS AMADUNGE BOTTLE STORE WERE WERET UMLAAS BRIDGE RIGHT MR 518, MR 468, M1, UNNAMED ROAD, KLAARWATER ROAD, GRANADA STREET, CROSSMOOR DRIVE, MOORCROSS DRIVE, LINK ROAD, HIGGINSON HIGHWAY, GRIMSBY ROAD, SOUTH COAST ROAD, EDWIN SWALES DRIVE, UMBILO ROAD, GALE STREET, WARWICK AVENUE TO VICTORIA BUS TERMINAL AND RETURN VIA THE SAME ROUTE.

THE SAME ROUTE.

ROUTE 27

FROM ST. WENDOLIN TERMINUS ALONG ST. WENDOLIN ROAD, MR 85, MARIANNHILL ROAD, WESTMEAD ROAD, CIRCUIT ROAD, CLARK ROAD, MOSS ROAD. ALEXANDRA ROAD, TRAFFORD ROAD, GILLITTS ROAD, RICHMOND ROAD, OLD MAIN ROAD, ANDERSON ROAD, STANFIELD LANE, HILL STREET BUS TERMINUS, HILL STREET, ANDERSON ROAD, OLD MAIN ROAD, CROMPTON ROAD, SHEPSTONE ROAD, OTTO VOLEK ROAD, VALLEY VIEW ROAD, ESCOM ROAD, CHELSEA ROAD, BLASE ROAD, TO AT NOTEX FACTORY IN BLASE ROAD.

AND RETURN RHOM NOTEX FACTORY IN BLASE ROAD, ALONG BLASE ROAD, CHELSEA AVENUE, ESCOM ROAD, VALLEY VIEW ROAD, OTTO VOLEK ROAD, SHEPSTONE ROAD, CROMPTON STREET, OLD MAIN ROAD, ANDERSON ROAD, STANFIELD ROAD, HILL STREET BUS RANK, HILL STREET, ANDERSON ROAD, OLD MAIN ROAD, ALEXANDRA ROAD, MALCOLM ROAD, CIRCUIT ROAD, WESTMEAD ROAD, MARIANNHILL ROAD, MR 85, ST WENDOLIN ROAD TO TERMINUS AT ST WENDOLIN.

BROILTE 28

BOUTE 28

KLAARWATER TOWNSH IP ALONG KLAARWATER ROAD, MR 85, MARIANNHILL ROAD, WESTMEAD ROAD, CIRCUIT ROAD, CLARK ROAD, MOSS ROAD, ALEXANDRA ROAD, TRAFFORD ROAD, GILLITTS ROAD, RICHMOND ROAD, OLD MAIN ROAD, ANDERSON ROAD, STANFIELD ROAD, HILL STREET TERMINUS, HILL STREET, ANDERSON ROAD, OLD MAIN ROAD, CROMPTON ROAD, SHEPSTONE ROAD, OTTO VOLEK ROAD, VALLEY VIEW ROAD,

TERMINIONS, RILLS TREET, ANDERSON ROAD, OLD MAIN ROAD, CHOMIT TON ROAD, SHEFTSTONE ROAD, OTTO VOLER ROAD, VALLET VIEW ROAD, ESCOM ROAD, CHELSEA AVENUE, BLASE ROAD.

AND RETURN FROM NOTEX FACTORY IN BLASE ROAD, ALONG BLASE ROAD, CHELSEA AVENUE, ESCOM ROAD, VALLEY VIEW ROAD, OTTO VOLEK ROAD, SHEPSTONE ROAD, CROMPTON STREET, OLD MAIN ROAD, ANDERSON ROAD, STANFIELD ROAD, HILL STREET TERMINUS, HILL STREET, ANDERSON ROAD, OLD MAIN ROAD, RICHMOND ROAD, ALEXANDRA ROAD, ALBERT ROAD, MALCOLM ROAD, CIRCUIT ROAD, WESTMEAD ROAD, MARIANNHILL ROAD, MR 85, KLAARWATER ROAD TO TERMINUS AT KLAARWATER ROAD IN KLAARWATER TOWNSHIP. **BOUTE 29**

KWA NDENGEZI TO PINETOWN AND NEW GERMANY

KWA NDENGEZ! TO PINETOWN AND NEW GERMANY
FROM KWA NDENGEZ! SHOPPING CENTRE ALONG UNNAMED ROAD FOR APPROXIMATELY 4.0
KILOMETRES, TURN LEFT INTO ROAD 518 PROCEED ALONG ROAD 518, PASS LINDA STORE AT JUNCTION OF ROAD 559 TURN RIGHT VIA ST. XAVIER
SCHOOL ALONG ROAD 559, TURN LEFT INTO M1 VIA ST MARY'S HOSPITAL, MARIANNHILL ROAD, WESTMEAD ROAD, RIGHT INTO CIRCUIT ROAD,
RIGHT INTO CLARK ROAD, RIGHT INTO A LEXANDRA ROAD, LEFT INTO M1 ROAD, OLD MAIN ROAD, ANDERSON ROAD, STANFIELD LANE, INTO HILL
STREET BUS TERMINUS INTO HILL STREET, ANDERSON ROAD, RIGHT INTO CLOW MAIN ROAD, LEFT GLENRIDGE ROAD, LAUTH ROAD, LEFT INTO
CROMPTON LEFT SHEPSTONE ROAD, RIGHT BLASE AVENUE, RIGHT CHELSEA AVENUE, TO TERMINAL POINT IN CHELSEA AVENUE, (OPPOSITE
MOTEY BACTORY). NOTEX FACTORY).

RETURN

RETURN
FROM NOTEX FACTORY IN CHELSEA AVENUES LEFT INTO ESCOM ROAD, PINESIDE ROAD, RIGHT INTO ST JOHNS AVENUE, LEFT INTO CROMPTON
STREET, RIGHT INTO LAUTH ROAD, LEFT INTO GLENRIDGE ROAD, RIGHT INTO OLD MAIN ROAD, LEFT INTO ANDERSON ROAD, LEFT INTO STANFIELD
LANE, INTO HILL STREET BUS TERMINUS, INTO HILL STREET, ANDERSON ROAD, LEFT INTO OLD MAIN ROAD, M1, RIGHT INTO ALEXANDRA ROAD,
LEFT INTO ALBERT ROAD, RIGHT INTO MALCOLM ROAD, LEFT INTO CIRCUIT ROAD, LEFT INTO WESTMEAD ROAD, RIGHT INTO M1, PASS ST. MARY'S
HOSPITAL, MARIANNHILL ROAD, RIGHT INTO ROAD 559 VIA ST XAVIER SCHOOL LEFT INTO ROAD 518 PASS LINDA STORE RIGHT INTO KWA NDENGEZI TOWNSHIP, ALONG TOWNSHIP FOR APPROXIMATELY 4.0 KILOMETRES TO TERMINUS AT KWA NDENGEZI SHOPPING CENTRE.

PERSONS AND THEIR PERSONA L EFFECTS

KWA NDENGEZI TO PINETOWN AND RETURN FORWARD JOURNEY

FORWARD JOURNEY
FROM KWA NDENGEZI (STARTING POINT OPPOSITE KWA NDENGEZI SHOPPING CENTRE) (MAGISTERIAL DISTRICT OF PINETOWN) ALONG UNNAMED
4, 0 KILOMETRES, TURN RIGHT ONTO ROAD 518 PROCEED ALONG ROAD 518 TO ROAD 468, PROCEED ALONG ROAD 468 TO THE JUNCTION WITH
ROAD 85, TURN LEFT ONTO ROAD 85 CONTINUE ALONG ROAD 85 PAST THE JUNCTION OF ROAD 559, PROCEEDING ALONG ROAD 85, MARIANNHILL
ROAD, RICHMOND ROAD, WESTERN INTERCHANGE AND OLD MAIN ROAD, FROM OLD MAIN ROAD TURN RIGHT INTO ANDERSON STREET TURN LEFT
INTO STANFIELD LANE TO THE HILL BUS RANK.
RETURN JOURNEY
FROM HILL STREET BUS RANK TURN RIGHT INTO HILL STREET AND RIGHT INTO ANDERSON STREET, FROM ANDERSON STREET TURN LEFT INTO
OLD MAIN ROAD FOLLOW FORWARD JOURNEY IN REVERSE.
ALTERNATE ERDWARD IN DIRECT

DLD MAIN ROAD FOLLOW FORWARD JOURNEY IN REVERSE.

ALTERNATE FORWARD JOURNEY
FROM KWA NDENGEZI STARTING POINT OPPOSITE KWA NDENGEZI SHOPPING CENTRE (MAGISTERIAL DISTRICT OF PINETOWN) ALONG UNNAMED
ROAD FOR APPROXIMATELY 4.0 KILOMETRES AS DEPICTED ON ANNEXURE AS TURN RIGHT ONTO ROAD 518, PROCEED ALONG ROAD 518 TO ROAD
68, PROCEED ALONG ROAD 488 TO THE JUNCTION WITH ROAD 85, TURN LEFT ONTO ROAD 85 CONTINUE ALONG ROAD 85, PAST THE JUNCTION OF
ROAD 559, PROCEED ALONG ROAD 85, MARIANNHILL ROAD, TO WESTMEAD ROAD, TURN LEFT INTO WESTMEAD ROAD RIGHT INTO CIRCUIT ROAD,
RIGHT INTO CLARK ROAD, TO JUNCTION OR CLARK ROAD AND ALEXANDER ROAD, TURN RIGHT INTO ALEXANDER ROAD TO JUNCTION OF
ALEXANDER ROAD AND RICHMOND ROAD, TURN LEFT INTO RICHMOND ROAD PROCEED ALONG RICHMOND ROAD TO SWANSFIELD ROAD, TURN
LEFT INTO SWANSFIELD ROAD LEFT INTO AUBREY ROAD TO JUNCTION OF AUBREY ROAD AND GILLITTS ROAD, TURN LEFT INTO GURLITTS ROAD
TURN LEFT INTO SURPRISE FARM RANK. FROM SURPRISE FARM RANK TURN RIGHT INTO SWANSFIELD ROAD TO JUNCTION OF SWANSFIELD ROAD

LAND BICHMOND ROAD TURN I EFT INTO RICHMOND ROAD AND PROCEED VIA WESTERN INTER-CHANGE AND OLD MAIN ROAD TO ANDERSON AND RICHMOND ROAD, TURN LEFT INTO RICHMOND ROAD AND PROCEED VIA WESTERN INTER-CHANGE AND OLD MAIN ROAD TO ANDERSON STREET, TURN RIGHT INTO ANDERSON STREET, LEFT INTO STANFIELD LANE AND RIGHT INTO HILL BUS RANK. FROM HILL STREET BUS RANK, RIGHT INTO HILL STREET, RIGHT INTO ANDERSON STREET, RIGHT INTO ANDERSON STREET, RIGHT INTO HILL BUS RANK, FROM HILL STREET BUS RANK, RIGHT INTO HILL STREET, RIGHT INTO ANDERSON STREET, RIGHT INTO ALD MAIN ROAD, LEFT GLENDLE, LAUTH ROAD, LEFT CROMPTON STREET, LEFT SHEPSTONE ROAD, RIGHT BLASE AVENUE, RIGHT CHELSEA AVENUE, TO THE TERMINAL POINT IN CHELSEA AVENUE (OPPOSITE NOTEX FACTORY).

NOLLA FAUTONI, POINT IN CHELSEA AVENUE, LEFT ESCOM ROAD, PINESIDE AVENUE, RIGHT ST. JOHN'S AVENUE, LEFT CROMPTON STREET, RIGHT LAUTH ROAD. LEFT GLENUGIE ROAD, LEFT GLENUGIE AVENUE, RIGHT OLD MAIN ROAD, LEFT ANDERSON STREET, LEFT STANSFIELD LANE, RIGHT INTO HILL STREET BUS RANK, FROM HILL STREET BUS RANK TURN RIGHT INTO HILL STREET, RIGHT INTO ANDERSON STREET, FROM ANDERSON STREET TURN LEFT INTO OLD MAIN ROAD, VIA WESTERN INTER-CHANGE AND RICHMOND ROAD TO SWANSFIELD ROAD, TURN RIGHT



LGKZNG18-2021-SEP

REGION: ALL

INTO SWANSFIELD ROAD, LEFT INTO AUBREY ROAD TO JUNCTION OR AUBREY ROAD AND GILLITTS ROAD TURN LEFT INTO GILLITTS ROAD AND LEFT INTO SURPRISE FARM BUS RANK. FROM SURPRISE FARM BUS RANK TURN RIGHT INTO SWANSFIELD ROAD TO JUNCTION OF SWANSFIELD ROAD AND RICHMOND ROAD, TURN RIGHT INTO RICHMOND ROAD AND PROCEED ALONG RICHMOND ROAD TO JUNCTION OF RICHMOND ROAD AND RIGHT INTO ALEXANDER ROAD, TURN RIGHT INTO ALEXANDER ROAD TURN LEFT INTO ALEXANDER ROAD. TURN ROAD TO JUNCTION OF MALCOLM ROAD TO JUNCTION OF MALCOLM ROAD. TURN LEFT INTO CIRCUIT ROAD TO JUNCTION OF MALCOLM ROAD, TURN LEFT INTO CIRCUIT ROAD TO JUNCTION OF MALCOLM ROAD. TURN LEFT INTO CIRCUIT ROAD TO JUNCTION OF MALCOLM ROAD. TURN LEFT INTO CIRCUIT ROAD TO JUNCTION OF MALCOLM ROAD. TURN LEFT INTO WESTMEAD ROAD AND MARIANNHILL ROAD

MANIANMILL ROAD.
TURN RIGHT INTO ROAD 468 AND PROCEED ALONG ROAD 468 WHICH BECOMES ROAD 518 PROCEED ALONG ROAD 518 TO KWA NDENGEZI
TOWNSHIP TURN OFF, TURN LEFT INTO UNNAMED ROAD AND PROCEED ALONG APPROXIMATELY 4.0 KILOMETRES OF UNNAMED ROAD TO
STARTING POINT OPPOSITE KWA NDENGEZI SHOPPING CENTRE.

ROUTE 32

PERSONS AND THEIR PERSONAL EFFECTS

FROM KWA NDENGEZI TOWNSHIP TO MPUMALANGA COURT HOUSE AND RETURN
ROUTE DESCRIPTION
FROM KWA NDENGEZI TOWNSHIP ALONG MAIN KWA NDENGEZI ROAD VIA LINDA STORE TO INTERSECTION OF PROVINCIAL ROAD 559 THEN LEFT IN PR 559, PROCEED WITH PR 559 UNTIL INTERSECTION OF PR 559 WITH PR 454 THEN RIGHT ALONG PR 454 UNTIL INTERSECTION WITH NATIONAL ROAD N3, TURN LEFT INTO N3 AND PROCEED ALONG THIS ROAD UNTIL THE HAMMERSDALE TURN-OFF THEN LEFT INTO PR 385 TO HAMMERSDALE, PROCEED ALONG THIS ROAD UNTIL KELLY ROAD TURN-OFF, THEN LEFT INTO KELLY ROAD BUS RANK, BACK ALONG KELLY ROAD AND THEN LEFT INTO PR385, PROCEED ALONG THIS ROAD UNTIL THE MPUMALANGA TURN-OFF, THEN LEFT UNTIL MPUMALANGA MAGISTRATES COURT AND RETURN ALONG THE SAME ROUTE. ROUTE 33

FROM KRANSKLOO F FARM DURBAN (WINTERTON) VIA CLAIRMONT ROAD (WYEBANK) FIELDS HILL R613 PINETOWN, OLD MAIN ROAD, ANDERSON ROAD, HILL STREET BUS RANK, ANDERSON ROAD, OLD MAIN ROAD, STAPLETON ROAD, JAN SMUTS HIGHWAY, WESTERN FREEWAY N3, VICE VERSA. SUBJECT TO THE RESTRICTION THAT ON JOURNEYS FROM KRANSKLOOF NO PASSENGERS BE PICKED UP AT ANY POINT WITHIN HALF A MILE FROM WYEBANK RAIIWAY STATION AND ON JOURNEYS TO KRANSKLOOF NO PASSENGERS BE SET DOWN AT ANY POINT WITH IN HALF A MILE FROM WYEBANK RAILWAY STATION .

FROM CUTSHWAYO KRAAL ALONG MR518, MR 468, MR 85, MR455, KLAARWATER ROAD, GRANADA STREET, CROSSMOOR DRIVE, MOORCROSS

FROM CUTSHWAYO KRAAL ALONG MR518, MR 468, MR 85, MR455, KLAARWATER ROAD, GRANADA STREET, CROSSMOOR DRIVE, MOORCROSS DRIVE, HIGGINSON HIGHWAY, GRIMSBY ROAD, SOUTH COAST ROAD, EDWIN SWALES DRIVE (R610) LINK ROAD INTO SARNIA ROAD, UMBI LO ROAD, SYDNEY ROAD, WARWICK AVENUE, AL ICE STREET, SOLDIERS WAY BUS RANK.
AND RETURN FROM SOLDIERS WAY BUS RANK ALONG QUEEN STREET, FIELD STREET, LEOPOLD STREET, MARKET ROAD, WARWICK AVENUE, WILLIAM ROAD, SYDNEY ROAD, UMBILO ROAD, SARNIA ROAD, EDWIN SWALES DRIVE (R610) SOUTH COAST ROAD, GRIMSBY ROAD, HIGGINSON HIGHWAY, LINK ROAD INTO MOORCROSS DRIVE, CROSSMOOR DRIVE, GRANADA STREET, KLAARWATER ROAD, MR 455, MR 85, MR 468, MR 518 TO TERMINUS AT CUTSHWAYO KRAAL.
ALTERNATIVELY
SOLDIERS WAY BUS RANK, QUEEN STREET, RUSSEL STREET, LEOPOLD STREET, MARKET ROAD, WARWICK AVENUE.
OR

SOLDIERS WAY, QUEEN STREET, ALBERT STREET, LEOPOLD STREET, MARKET ROAD, WARWICK AVENUE

ROUTE 36
FROM DURBAN (VICTORIA STREET BUS RANK) TO WELBEDACHT (BHANA'S STORE) AND RETURN VIA WARWICK AVENUE, GALE STREET ALTERNATIVELY SYDNEY, UMBILO, STELLA, CARRICK, WELBEDACHT ROAD TO OUTER TERMINAL. **ROUTE 37**

FROM BHANA'S STORE (WELBEDACHT) AND ROAD 751 AND ROAD 918 AND ALTERNATIVELY ROAD 901 AND ROAD 601, AND INTO HIGGINSON HIGHWAY AND INTO A PORTION OF ERICA AVENUE, ALTERNATIVELY, FALCON STREET, SYRINGA AVENUE, FINCH STREET, AND ERICA ROAD (STOP 4) CARRICK ROAD, STELLA ROAD, UMBILO ROAD, CONGELLA ROAD, ALTERNATIVELY GALE STREET, WARWICK AVENUE AND INTO VICTORIA STREET BUS RANK EXTENSION AND RETURN VIA THE ABOVE MENTIONED ROUTES. ROUTE 38

FROM BHANA'S STORE (WELBEDACHT) TO DURBAN VIA ROAD 915, AND ROAD 918 AND 917 AND ALTERNATIVELY ROAD 901 AND 601 INTO HIGGINSON HIGHWAY, GRIMSBY ROAD, SOUTH COAST ROAD, EDWIN SWALES DRIVE, SARNIA ROAD, UMBILO, CONGELLA ROAD ALTERNATIVELY, GALE STREET, SYDNEY ROAD, WARWICK AVENUE, AND VICTORIA STREET BUS RANK EXTENSION AND RETURN VIA THE ABOVE-MENTIONED ROUTES.

ROUTE 39
FROM VICTORIA BUS RANK INTO WARWICK AVENUE, WILLIAMS ROAD, SYDNEY ROAD, UMBILO ROAD, CONGELLA ROAD, SARNIA ROAD, ACCESS
ROAD, INTO EDWIN SWALES DRIVE, SOUTH COAST ROAD, GRIMSBY ROAD, HIGGINSON HIGHWAY, ACCESS ROAD INTO MOORCROSS DRIVE,
CROSSMOOR DRIVE, GRANADA STREET, KLARWATER ROAD, MR 455,MR85, MARIANNHILL ROAD, RICHMOND ROAD, OLD MAIN ROAD, ANDERSON
ROAD, STANFIELD LANE INTO HILL STREET BUS RANK, AND RETURN FROM HILL STREET BUS RANK INTO HILL STREET, ANDERSON ROAD, OLD MAIN
ROAD, RICHMOND ROAD, MARIANNHILL ROAD, MR 85, MR 455, KLAARWATER ROAD, GRANADA STREET, CROSSMOOR DRIVE, LEFT INTO
MOORCROSS DRIVE, ACCESS ROAD, INTO HIGGINSON HIGHWAY, GRIMSBY ROAD, SOUTH COAST ROAD, EDWIN SWALES DRIVE, ACCESS ROAD INTO
SARNIA ROAD, UMBILO ROAD, SYDNEY ROAD, WARWICK AVENUE INTO VICTORIA BUS RANK.

ROUTE 40
FROM TERMINUS IN INTAKE (MOTALA STORE) ALONG INTAKE ROAD, DEMAT ROAD, (PILAY ROAD), PEARL ROAD, THORNTREE AVENUE, SAVANNA ROAD, ACCESS ROAD, MR 85, HIGGINSON HIGHWAY, GRIMSBY ROAD, SOUTH COAST ROAD, EDWIN SWALES DRIVE (R610), LINK ROAD INTO SARNIA ROAD, UMBILO ROAD, SYDNEY ROAD, WARWICK AVENUE, ALICE STREET, OLD FORT ROAD, PRINCE ALFRED STREET, CATO STREET, WINDER STREET, POINT ROAD, TO AUTHORISED TERMINUS AT THE END OF POINT ROAD NEAR SIGNAL ROAD, FROM TERMINAL AT POINT AT THE END OF SIGNAL ROAD, ALONG POINT ROAD, BAY TERRACE, VICTORIA EMBANKMENT, STANGER STREET, ORDINANCE ROAD, LEOPOLD STREET, WARWICK AVENUE, WILLIAMS ROAD, SYDNEY ROAD, UMBILO ROAD, SARNIA, LINK ROAD INTO EDWIN SWALES DRIVE. (R610), SOUTH COAST ROAD, GRIMSBY ROAD, HIGHWAY, MR 85, ACCESS ROAD, SAVANNA DRIVE, THORNTREE AVENUE, PEARL ROAD, DEMAT ROAD (PILLAY ROAD), INTAKE TO TERMINUS AT MOTALA STORE INTAKE.

ROUTE 40

ROUTE 41 ST. MARY'S HOSPITAL TO POINT ROAD

ST. MARY'S HOSPITAL TO POINT HOUR.
FROM TERMINAL POINT AT ST. MARY'S HOSPITAL ALONG UNNAMED ROAD, MR 85, MARIANNHILL ROAD, RICHMOND ROAD, OLD MAIN ROAD,
ANDERSON ROAD, STANFIELD LANE, HILL STREET BUS RANK, INTO HILL STREET BUS RANK, ANDERSON ROAD, OLD MAIN ROAD, STAPLETON ROAD,
LINK ROAD INTO NS. R103, JAN SMUTS HIGHWAY, WESTRIDGE OVERPASS BRIDGE, RAMSEY AVENUE, BEREA ROAD NORTH, OLD DUTCH ROAD,
CENTENARY ROAD, MANSFIELD ROAD, WINTERTON WALK BUS RANK, MANSFIELD ROAD, CENTENARY ROAD, ALICE STREET, OLD FORT ROAD, NMR
AVENUE, SOMTSEU ROAD, STANGER STREET, PRINCE ALFRED STREET, CATO STREET, WINDER STREET, POINT ROAD TO TERMINAL POINT AT END

OF POINT ROAD IN THE VICINITY OF SIGNAL ROAD.

AND RETURN FROM TERMINAL POINT ALONG POINT ROAD, BAY TERRACE, VICTORIA EMBANKMENT, STANGER STREET, SOMTSEU ROAD, NMR
AVENUE. WALNUT ROAD, ORDINANCE ROAD, PRIOR ROAD, OLD FORT ROAD, LEOPOLD STREET, CANONGATE ROAD, BEREA ROAD, BEREA ROAD
SOUTH, JAN SMUTS HIGHWAY. R 103, N3, GLIDE OFF INTO UNNAMED ROAD LEADING TO STAPLETON ROAD, OLD MAIN ROAD, ANDERSON ROAD, STANFIELD LANE, HILL STREET BUS RANK, HILL STREET, ANDERSON ROAD, OLD MAIN ROAD, RICHMOND ROAD, MARIANNHILL ROAD, MR85, TO TERMINUS AT ST. MARY'S HOSPITAL

TERMINUS AT ST. MARY'S HOSPITAL.

ROUTE 42

FROM CORNER OF NEPTUNE DRIVE AND MERCURY CRESCENT ALONG MERCURY CRESCENT, NEPTUNE DRIVE, MILKY WAY, RIGHT INTO CENTRAL
DRI VE, LEFT INTO CARINA ROAD, RIGHT INTO GEMINI WAY, LEFT INTO MILKY WAY, RIGHT INTO MARIANNHILL ROAD, MR 85, HIGGINSON HIGHWAY,
GRIMSBY ROAD, SOUTH COAST ROAD, EDWIN SWALES DRIVE (R610), ACCESS ROAD INTO SARNIA ROAD, UMBILO ROAD, SYDNEY ROAD, WARWICK
AVENUE, ALICE STREET, OLD FORT ROAD, NMR AVENUE, SOMTSEU ROAD, STANGER STREET, PRINCE ALFRED STREET, CATO STREET, WINDER
STREET, POINT ROAD, TO TERMINAL POINT AT THE END OF POINT ROAD IN THE VICINITY OF SIGNAL ROAD. RETURN FROM TERMINAL POINT IN
POINT ROAD IN THE VICINITY OF SIGNAL ROAD, POINT ROAD, BAY TERRACE, VICTORIA EMBANKMENT, STANGER STREET, SOMTSEU ROAD, NMR
AVENUE, WALNUT ROAD, ORDINANCE ROAD, LEOPOLD STREET, WARWICK AVENUE.
WILLIAMS ROAD, SYDNEY ROAD, UMBILO ROAD, SARNIA ROAD, ACCESS ROAD INTO EDWIN SWALES DRIVE (R610) SOUTH COAST ROAD, GRIMSBY
ROAD, HIGGINSON HIGHWAY, M R 85, MARIANNHILL ROAD, MILKY WAY, RIGHT INTO GEMINI WAY, LEFT INTO CARINA ROAD, RIGHT INTO CENTRAL
DRIVE, LEFT INTO MILKY WAY, RIGHT INTO NEPTUNE DRIVE, RIGHT INTO MERCURY CRESCENT TO TERMINAL POINT IN NEPTUNE DRI VE AT
MERCURY CRESCENT.

MERCURY CRESCENT



LGKZNG18-2021-SEP

REGION: ALL

ROUTE 43

HOUTE 43
HILLVIEW - SHALLCROSS - DURBAN
FROM THE TERMINUS AT RAS DASHAN STREET IN HILLVIEW ALONG RAS DASHAN STREET, WINGEN WALK, KLAARWATER ROAD, KILIMANJARO
STREET, HIMALAYA DRIVE, SIERRA MADRA STREET, KLAARWATER ROAD, SHALLCROSS ROAD, BLUNDELL ROAD, MAIN ROAD, STELLA ROAD, SARNIA
ROAD, UMBILO ROAD, GLASTONBURY MACE, SYDNEY ROAD, WARWICK AVENUE INTO VICTORIA STREET BUS TERMINUS.
AND RETURN FROM VICTORIA STREET BUS TERMINUS ALONG WARWICK AVENUE, WILLIAM ROAD, SYDNEY ROAD, GLASTONBURY PLACE, UMBILO RODD, SARN FROM VICTORIA STREET BOS TERMINOS ALONG WARWICK AVENUE, WILLIAM RODD, STELLA RODD, GLASTONBORT FLACE, UMBILI RODD, SARNIA RODD, STELLA RODD, MAIN ROAD, BLUNDELL ROAD, SHALLCROSS ROAD, KLAARWATER ROAD, WINGEN WALK, SPENCER STREET RAS DASHAN STREET TERMINUS. ALTERNATIVELY

WARWICK AVENUE, ALICE STREET, GREY STREET, COMMERCIAL ROAD, SOLDIERS WAY, GARDINER STREET, WEST STREET, STANGER STREET, PINE STREET TO TERMINUS IN PINE STREET.
ALTERNATIVE RETURN
FROM PINE STREET TERMINUS ALONG PINE STREET, FIELD STREET, QUEEN STREET, RUSSELL STREET, LEOPOLD STREET, WARWICK AVENUE.

BOUTF 44

BOTHA'S HILL/ HILLCREST PINETOWN - DURBAN

BOTHA'S HILL/ HILLGREST PINETOWN - DURBAN PERSONS AND THEIR PERSONS AND THEIR PERSONS AND THEIR PERSONS AND THEIR PERSONAL EFFECTS FROM BOTHA'S HILL ALONG OLD MAIN ROAD, HILLCREST OLD MAIN ROAD, GILLITTS OLD MAIN ROAD, R613, INTO OLD MAIN ROAD AT EXIT 24 PROCEEDING TO KLOOF RAILWAY STATION BUS STOP, RAILWAY STATION ROAD, PROCEED ALONG OLD MAIN ROAD TO EXTENSION 22 ONTO THE R613 OFF RAMP INTO RICHMOND ROAD, OLD MAIN ROAD, STAPLETON ROAD, R613, N3, R 103, JAN SMUTS HIGHWAY, GLIDE ON N3, WESTERN FREEWAY, OFF RAMP RAMSEY/AVENUE, BEREA ROAD NORTH, RIGHT CLEAVER ROAD BRIDGE, BEREA ROU, WEST STREET, POINT ROAD, ROCHESTER STREET, GILLESPIE STREET, PRINCE STREET TO TERMINUS AT BELL STREET. AND RETURN

FROM TERMINUS AT BELL STREET, BELL STREET ERSKINE TERRACE, RUTHERFORD STREET, POINT ROAD, WEST STREET, FAREWELL STREET, SMITH STREET, STANGER STREET, PINE STREET, RUSSELL STREET, LEOPOLD STREET, MARKET ROAD, CANONGATE ROAD, N3, WESTERN
FREEWAY, OFF RAMP MAYVILLE/ SHERWOOD, JAN SMUTS HIGHWAY, R 103, R613, OFF RAMP STAPLETON ROAD, STAPLETON ROAD, OLD MAIN ROAD,
ANDERSON ROAD, OLD MAIN ROAD, RICHMOND ROAD, ON RAMP ONTO R613 (FIELDS HILL) R613, ION RAMP 22 OVER BRIDGE TO OLD MAIN ROAD, TO
FIELDS HOTEL BUS STOP, PROCEED ALONG MAIN ROAD, LEFT INTO VILLAGE ROAD, PROCEED ON RAMP 23 ONTO 613, ON RAMP HILLCREST, OLD

MAIN ROAD, PASS HILLCREST ALONG OLD MAIN ROAD TO BOTHA'S HILL. ALTERNATIVE ROUTE: SMITH STREET, RUSSEL STREET, LEOPOLD STREET. ROUTE 45 PINETOWN TO BREDASFONTEIN

PINETOWN TO BREDASFONTEIN
FROM HILL STREET BUS TERMINUS ALONG HILL STREET ANDERSON ROAD, OLD MAIN ROAD, RICHMOND ROAD, MARIANNHILL ROAD, PAST
MARIANNHILL MONASTERY, MARIANNHILL ROAD, ALONG MR 468, MR 518, OVER UMLAAS RIVER BRIDGE, ZM 65, PAST AMADUNGE BOTTLE STORE
AND MKHIZE STORE, PROCEED ALONG SAME ROUTE INTO THE AREA KNOWN AS ZWELIBOMVU, ALONG ZM 65, INTO MAGISTERIAL DISTRICT OF
CAMPERDOWN, PAST CLIFTON HEIGHT STORE, ALONG SAME ROAD PAST THE AREA KNOWN AS MATANONTENGAYO, PROCEED ALONG ZM 65,
BECOMES D561, ALONG D561, AND D72, TURN RIGHT INTO D72, ALONG D72, TO TERMINUS AT BREDASFONTEIN.
AND RETURN FROM BREDASFONTEIN ALONG D72, LEFT AT D561, ALONG D561, BECOMES ZM65, PROCEED ALONG ZM65, IN AN EASTERLY DIRECTION
PAST THE AREA KNOWN AS MITANONTENGAYO AND PAST CLIFTON HEIGHT STORE, PROCEED ALONG ZM66, INTO THE AREA KNOWN AS
ZWELIBOMVU, PROCEED ALONG SAME ROAD PAST MKHIZE STORE AND THEN ONTO AMADUNGE BOTTLE STORE, PROCEED FURTHER ALONG ZM 65,
WERE ZM 65 MEETS THE UMLAAS RIVER BRIDGE, OVER UMLAAS RIVER BRIDGE, ALONG MR 518, MR 468, MARIANNHILL ROAD, PAST MARIANNHILL

MONASTERSY MARIANNHILL ROAD RICHMOND ROAD OLD MAIN BOAD ANDERSON BOAD. STABIELD LANG INTO HILL STEEFE HIS TERMINIS

MONASTERY, MARIANNHILL ROAD, RICHMOND ROAD. OLD MAIN ROAD, ANDERSON ROAD, STANFIELD LANE INTO HILL STREET BUS TERMINUS.

HOUTE 46
JAMAICA/ DURBAN -EXPRESS SERVICE
FROM JAMAICA MOTORS, SHALLCROSS ALONG KLAARWATER ROAD, MR 455, M34, UNDERWOOD ROAD, STAPLETON ROAD, ON RAMP N3 WESTERN
FREEWAY, AL ICE STREET, GREY STREET, COMMERCIAL ROAD, FIELD STREET, INTO SOLDIERS WAY BUS TERMINUS. RETURN

FROM SOLDIERS WAY BUS TERMINUS ALONG QUEEN STREET, RUSSELL LEOPOLD STREET, MARKET ROAD, CANONGATE ROAD, N3, WESTERN FREEWAY GLIDE OFF TO SARNIA, STAPLETON ROAD, UNDERWOOD ROAD, M34, MR455, KLAARWATER TO JAMAICA MOTORS, SHALLCROSS. ROUTE 47 HILLVIEW - SHALLCROSS -DURBAN

INWARDS

INWARDS
FROM TERMINUS AT RAS DASHAN STREET IN HILLVIEW ALONG RAS DASHAN STREET, WINGEN WALK, KLAARWATER ROAD, KILIMANJARO STREET,
HIMALAYA DRIVE, SIERRA MADRA STREET, KLAARWATER ROAD, SHALLCROSS ROAD, NEW LINK ROAD SHALLCROSS TO HIGGINSON HIGHWAY,
HIGGINSON HIGHWAY, GRIMSBY ROAD, SOUTH COAST ROAD EDWIN SWALES V.C. DRIVE (R610), UMBILO ROAD, GLASTONBURY PLACE, SYDNEY
ROAD, WARWICK AVENUE INTO VICTORIA BUS RANK.

OUI WARDS
FROM VICTORIA BUS RANK INTO WARWICK AVENUE, WILLIAMS ROAD, SYDNEY ROAD, UMBILO ROAD, EDWIN SWALES V C DRIVE, SOUTH COAST
ROAD, GRIMSBY ROAD, HIGGINSON HIGHWAY, OFF RAMP, SHALLCROSS - NEW LINK ROAD, TO SHALLCROSS, SHALLCROSS ROAD, KLAARWATER
ROAD, WINGEN WALK, SPENCER STREET, RAS DASHAN STREET, TO TERMINUS IN RAS DASHAN STREET. **BOUTF 48**

ROUTE 48
FORWARD JOURNEY
FROM KWA DABEKA BUS TERMINUS IN UNIT SUB-5, SITUATED IN UNNAMED ROAD, CLERMONT, WITHIN THE MAGISTERIAL DISTRICT OF PINETOWN VIA KWA DABEKA POLICE STATION, INTO KWA-DABEKA ROAD, VIA LKWEZI SERVICE STATION, TURN INTO NORTH ROAD, VIA CLERMONT CENTRAL TAXI RANK, INTO CLERMONT ROAD, INTO SHEPSTONE ROAD, TURN INTO CROMPTON STREET, TURN INTO OLD MAIN ROAD, TURN INTO HILL STREET BUS RANK. FROM HILL STREET BUS RANK TURN LEFT INTO OLD MAIN ROAD TURN LEFT INTO M13 TOWARDS DURBAN, TURN INTO N3, INTO OLD DUTCH ROAD, INTO MARKET ROAD, INTO WARWICK AVENUE INTO SOUTHERN FREEWAY AND PROCEED TO BORDER OF REPUBLIC OF SOUTH A FRICA AND TRANSKEI AT PORT EDWARD ON ROUTE TO WILD COAST SUN.

FROM BORDER OF REPUBLIC OF SOUTH AFRICA AND TRANSKEI AT PORT EDWARD ALONG SOUTHERN FREEWAY VIA MARGATE, PORT SHEPSTONE, HIBBERDENE, AMANZIMTOTI, LOUIS BOTHA AIRPORT INTO WARWICK AVENUE, TURN INTO N3, INTO M3, AT PINETOWN, TURN INTO OLD MAIN ROAD, INTO HILL STREET BUS TERMINUS AND PROCEED TO KWA DABEKA BUS TERMINUS AS PER FORWARD JOURNEY.

FROM TERMINAL POINT AT INTERSECTION OF PROGRESS PLACE AND DEMAT ROAD, ALONG DENRNT ROAD, RIGHT INTO THORNTREE,

ALTERNATIVELY
ALONG THORNTREE DRIVE INTO SAVANNAH DRIVE LEFT INTO MEADOW ROAD, RIGHT INTO PEARL ROAD ALONG PEARL ROAD RIGHT INTO
GRASSLAND AVENUE, ALONG GRASSLAND AVENUE RIGHT INTO MEADOW ROAD ALONG MEADOW ROAD RIGHT INTO M1, ALONG M1 RIGHT INTO M34
ALONG M34 RIGHT INTO WINGEN WALK ALONG WINGEN WALK RIGHT INTO RAS DASHAN STREET, ALONG RAS DASHAN STREET, LEFT INTO HILLVIEW

ALONG M34 HIGHT INTO WINGEN WALK ALONG WINGEN WALK HIGHT INTO HAS DASHAN STREET, ALONG HAS DASHAN STREET, LEFT INTO HILLVIE DRIVE INTO CHILTERN ALONG CHILTERN DRIVE RIGHT IN TO SHALLCROSS ROAD, ALONG SHALLCROSS ROAD.

ALTERNATIVELY
LINK HIGGINSON HIGHWAY, KLAARWATER ROAD, LEFT GRANADA STREET, LEFT CROSSMOOR DRIVE, LEFT MOORCROSS DRIVE, LINK ROAD INTO HIGGINSON HIGHWAY, GRIMSBY ROAD LEFT INTO SOUTH COAST ROAD LEFT INTO EDWIN SWALES DRIVE, LINK ROAD TO JUNCTION WITH SARINA ROAD, TO JUNCTION WITH UMBILO ROAD, ALONG UMBILO ROAD TO JUNCTION WITH BEREA ROAD, ALONG BEREA ROAD TO JUNCTION WITH WARWICK AVENUE, ALONG WARWICK AVENUE INTO VICTORIA BUS RANK. ALTERNATIVELY

WARWICK AVENUE, ALICE STREET, GREY STREET, COMMERCIAL ROAD, SOLDIERS WAY, GARDINER STREET, WEST STREET, STANGER STREET, PINE STREET TO TERMINUS IN PINE STREET.

ALTERNATIVELY

WARWICK AVENUE, ALICE STREET, OLD FORT ROAD, BRICKHILL ROAD, PINE STREET INTO PINE STREET TERMINUS.

PINE STREET, FIELD STREET, QUEEN STREET, RUSSEL STREET, LEOPOLD STREET, WARWICK AVENUE, INTO VICTORIA BUS RANK, WARWICK AVENUE. SYDNEY ROAD. UMBILO ROAD. LINK ROAD INTO EDWIN SWALES DRIVE. SOUTH COAST ROAD. GRIMSBY ROAD. HIGGINSON HIGHWAY AND



LGKZNG18-2021-SEP

REGION: ALL

FOLLOW FORWARD JOURNEY IN REVERSE TO TERMINAL TO SAVANNA PARK.

NOUTE 30
SHALLCROSS-DURBAN
KLAARWATER ROAD, WINGEN WALK, RAS DASHAN STREET, HILLVIEW DRIVE, CHILTERN DRIVE, SHALLCROSS ROAD, BLUNDELL ROAD, MAIN ROAD,
SARNIA ROAD, UMBILO ROAD, BEREA ROAD, WEST STREET, BRICKHILL ROAD, PINE STREET TO TERMINUS IN PINE STREET, PINE STREET ALONG
PINE STREET, FIELD STREET, COMMERCIAL ROAD, PINE STREET, BRICKHILL ROAD, SMITH STREET, SYDNEY ROAD, UMBILO ROAD, SARNIA ROAD, FINE 3 INEET, FIELD 3 I REET, COMMERCIAL ROAD, FINE 3 INEET, BRICKHILL ROAD, SWITH 3 INEET, STUNET ROAD, UMBILD ROAD, SARNINA R MAIN ROAD, BLUNDELL ROAD, SHALLCROSS ROAD, CHILTERN ROAD, HILLVIEW ROAD, RAS DASHAN STREET, WINGEN WALK TO TERMINUS KLAARWATER ROAD. ROUTE 51

PINETOWN - DURBAN

FROM HILL STREET BUS TERMINUS ALONG HILL STREET ANDERSON ROAD, OLD MAIN ROAD, STAPLETON ROAD, R613, N3, R103, JAN SMUTS HIGHWAY, BRICKFIELD ROAD, TILLS CRESCENT, N3, BEREA ROAD, OLD DUTCH ROAD, ALICE STREET, MARKET ROAD INTO VICTORIA BUS RANK.

ALTERNATIVELY
N3, WESTERN FREEWAY, OFF RAMP RAMSEY AVENUE, BEREA ROAD NORTH, CLEAVER ROAD BRIDGE, BEREA ROAD, WEST STREET, POINT ROAD,
ROCHESTER STREET, GILLESPIE STREET, PRINCE STREET TO TERMINUS IN BELL STREET.

BELL STREET, ERSKINE TERRACE, RUTHERFORD STREET, POINT ROAD, WEST STREET, FAREWELL STREET, SMITH STREET, BEREA ROAD, N3 GLIDE OFF RAMP INTO BRICKFIELD ROAD, JAN SMUTS HIGHWAY, R103, N3, R613, STAPLETON ROAD, OLD MAIN ROAD, ANDERSON ROAD, STANFIELD LANE INTO HILL STREET BUS RANK. RETURN

VICTORIA STREET RANK INTO WARWICK AVENUE, CANONGATE ROAD, WESTERN FREEWAY, N3, OFF RAMP INTO BRICKFIELD ROAD, JAN SMUTS HIGHWAY, R103, N3, R613, STANFIELD LANE INTO HILL STREET BUS RANK. **ROUTE 52**

SHALLCROSS- DURBAN

SINGLECHOUS DONDAIN

KLAARWATER ROAD, WINGEN WALK, RAS DASHAN STREET, HILLVIEW DRIVE, CHILTERN DRIVE, SHALLCROSS ROAD, BLUNDELL ROAD, MAIN ROAD, SARNIA ROAD UMBILO ROAD, BEREA ROAD, WEST STREET, BRICKHILL ROAD, PINE STREET, TO TERMINUS IN PINE STREET, PINE STREET, ALONG PINE STREET, FILLD STREET, COMMERCIAL ROAD, PINE STREET, BICKHILL ROAD, SMITH STREET, SYDDEY ROAD, UMBILO ROAD, SARNIA ROAD, MAIN ROAD, BLUNDELL ROAD, SHALLCROSS ROAD, CHILTERN ROAD, HILLVIEW ROAD, RAS DASHAN STREET, WINGEN WALK TO TERMINUS KLARRWATER ROAD.
ROUTE 53
OUTWARD
FROM TERMINAL POINT AT INTERSECTION OF PROGRESS PLACE AND DEMAT ROAD, ALONG DEMAT MUD, RIGHT INTO THORNTREE.

ALTERNATIVELY

ALLONG THORNTREE DRIVE INTO SAVANNAH DRIVE LEFT INTO MEADOW ROAD RIGHT INTO PEARL ROAD, ALONG PEARL ROAD RIGHT INTO GRASSLANDS AVENUE, ALONG GRASSLAND AVENUE RIGHT INTO MEADOW ROAD, ALONG MEADOW ROAD RIGHT INTO M1, ALONG M1 RIGHT INTO M34 ALONG M34 RIGHT INTO M106R WALK, ALONG WINGEN WALK, RIGHT INTO RAS DASHAN STREET, ALONG RAS DASHAN STREET, LEFT INTO HILLVIEW DRIVE INTO CHILTERN DRIVE RIGHT INTO SHALLCROSS ROAD, ALONG SHALLCROSS ROAD. ALTERNATIVELY

ALTERINATIVELT
LINK ROAD, HIGGINSON HIGHWAY, KLAARWATER ROAD, LEFT GRANADA STREET, LEFT CROSSMOOR DRIVE, LEFT MOORCROSS DRIVE, LINK ROAD
INTO HIGGINSON HIGHWAY, GRIMSBY ROAD LEFT INTO SOUTH COAST ROAD LEFT INTO EDWIN SWALES DRIVE, LINK ROAD TO JUNCTION WITH
SARNIA ROAD, TO JUNC TION WITH UMBILO ROAD, ALONG UMBILO ROAD TO JUNCTION WITH BEREA ROAD, ALONG BEREA ROAD TO JUNCTION WITH WARWICK AVENUE, ALONG WARWICK AVENUE INTO VICTORIA BUS RANK

WARMICK AVENUE, ALONG WARMICK AVENUE INTO VICTORIA BOS BANK.
ALTERNATIVELY
WARWICK AVENUE, ALICE STREET, GREY STREET, COMMERCIAL ROAD, SOLDIERS WAY, GARDINER STREET, WEST STREET, STANGER STREET,
PINE STREET, TO TERMINUS IN PINE STREET.
ALTERNATIVELY

WARWICK AVENUE, ALICE STREET, OLD FORT ROAD, BRICKHILL ROAD, PINE STREET INTO PINE STREET TERMINUS. RETURN

PINE STREET, FIELD STREET, QUEEN STREET, RUSSEL STREET, LEOPOLD STREET, WARWICK AVENUE, INTO VICTORIA BUS RANK, WARWICK AVENUE, SYDNEY ROAD, UMBILO ROAD, LINK ROAD INTO EDWIN SWALES DRIVE, SOUTH COAST ROAD, GRIMSBY ROAD, HIGGINSON HIGHWAY AND FOLLOW FORWARD JOURNEY IN REVERSE TO TERMINAL TO SAVANNA PARK.

HOUTE 54
FROM KWA NDENGEZI SHOPPING CENTRE (MAGISTERIAL DISTRICT OF PINETOWN) ALONG UNNAMED ROAD IN THE TOWNSHIP OF KWA NDENGEZI
RIGHT INTO MR518, 468, 85, 455 KLAARWATER ROAD, GRANADA STREET, CROSSMOOR DRIVE, MOORCROSS DRIVE, HIGGINSON HIGHWAY, GRIMSBY
ROAD, SOUTH COAST ROAD, EDWIN SWALES DRIVE, SARNIA ROAD, UMBILO ROAD, BEREA ROAD, WEST STREET, STANGER STREET TO TERMINUS IN PINE STREET.

RETURN
PINE STREET TERMINUS ALONG PINE STREET, ALBERT STREET, QUEEN STREET, RUSSEL STREET, LEOPOLD STREET, MARKET ROAD, WARWICK
AVENUE, VICTORIA BUS RANK, WARWICK AVENUE, SYDNEY ROAD, UMBILO ROAD, SARNIA ROAD, LINK ROAD INTO EDWIN SWALES DRIVE, SOUTH
COAST ROAD, GRIMSBY ROAD, HIGGINSON HIGHWAY, LINK ROAD INTO MOORCROSS DRIVE, CROSSMOOR DRIVE, GRANADA STREET, KLAARWATER
ROAD, MR 455, MR85 MR468, MR 518 INTO KWA NDENGEZI TOWNSHIP TO KWA NDENGEZI SHOPPING CENTRE, DRIVE, SOUTH COAST ROAD,
GRIMSBY ROAD, HIGGINSON HIGHWAY, LINK ROAD INTO MOORCROSS DRIVE, CROSSMOOR DRIVE, GRANADA STREET, KLAARWATER ROAD, MR455,
MR 85, MR468, MR 518 INTO KWA-NDENGEZI TOWNSHIP TO KWA NDENGEZI SHOPPING CENTRE.
ALTERNATIVELY
WEST STREET. BRICKFULL BOAD, SMITH STREET, WARWICK, AVENUE TO VICTORIA BUS RANK

WEST STREET, BRICKHILL ROAD, SMITH STREET, WARWICK AVENUE TO VICTORIA BUS RANK

KWA NDENGEZI TO DURBAN

KWA NJENGEZI 10 DUHBAN
FROM KWA NDCNGEZI SHOPPING CENTRE SITUATED WITHIN THE MAGISTERIAL DISTRICT OF PINETOWN ALONG UNNAMED ROAD-MR518, MR468,
MR85, R455, KLAARWATER ROAD, GRANADA STREET, CROSSMOOR DRIVE, MOORCROSS DRIVE, ARENA PARK DRIVE, TRISULA AVENUE,
CHATSWORTH CIRCLE, ROAD 337, HIGGINSON HIGHWAY, GRIMSBY ROAD, SOUTH COAST ROAD, EDWIN SWALES DRIVE (M7) SARNIA ROAD, UMBILO
ROAD, MOORE ROAD ALTERNATIVE GALE STREET, BEREA ROAD, WARWICK AVENUE, VICTORIA BUS RANK, WARWICK AVENUE, AL ICE STREET, OLD
FORT ROAD, BRICKHILL ROAD, PINE STREET, FIELD STREET, QUEEN STREET, RUSSELL STREET, LEOPOLD STREET (M4), MARKET ROAD, WARWICK
AVENUE, VICTORIA BUS DANK! AVENUE, VICTORIA BUS RANK. RETURN

FROM VICTORIA BUS RANK INTO WARWICK AVENUE, ACCESS ROAD, MARKET ROAD, WILLIAMS ROAD, ALTERNATIVE SYDNEY ROAD, UMBILO ROAD, SARNIA ROAD, (M7), EDWIN SWALES DRIVE, SOUTH COAST ROAD, GRIMSBY ROAD, HIGGINSON HIGHWAY, ROAD 337, CHATSWORTH CIRCLE, TRISULA AVENUE, ARENA PARK DRIVE, MOORCROSS DRIVE, CROSSMOOR DRIVE, GRANADA STREET, KLAARWATER ROAD, MR455, MR85, MR468, MB518 INTO KWA NDENGEZI TOWNSHIP TO TERMINAL POINT AT KWA NDENGEZI SHOPPING CENTRE IN KWA NDENGEZI.

ROUTE
TAFELKOP TO DURBAN
FROM TERMINUS IN TAFELKOP ALONG UNNAMED ROAD PASS MOTALA STORE IN INTAKE ALONG INTAKE ROAD, DEMAT ROAD, (PILLAY ROAD), PEARL
ROAD, THORNTREE AVENUE, SAVANNA ROAD, ACCESS ROAD, MR85, MR455, KLAARWATER ROAD, GRANADA STREET, CROSSMOOR DRIVE,
MOORCROSS DRIVE, ARENA PARK DRIVE, TRISULA AVENUE, CHATSWORTH CIRCLE, ROAD 337, HIGGINSON HIGHWAY, GRIMSBY ROAD, SOUTH
COAST ROAD, EDWIN SWALES DRIVE (M7), SARNIA ROAD, UMBILO ROAD, MOORE ROAD ALTERNATIVE GALE STREET, BEREA ROAD, WARWICK
AVENUE, VICTORIA BUS RANK. WARWICK AVENUE, ALICE STREET, OLD FORT ROAD, BRICKHILL ROAD, PINE STREET, FIELD STREET, QUEEN STREET,
RUSSELL STREET, LEOPOLD STREET (M4), MARKET ROAD. WARWICK AVENUE, VICTORIA BUS RANK.

FROM VICTORIA BUS RANK INTO WARWICK AVENUE, ACCESS ROAD, MARKET ROAD, WILLIAMS ROAD, ALTERNATIVE SYDNEY ROAD, UMBILO ROAD. SARNIA ROAD, (M7), EDWIN SWALES DRIVE, SOUTH COAST ROAD, GRIMSBY ROAD, HIGGINSON HIGHWAY, ROAD 337, CHATSWORTH CIRCLE, TRISULA AVENUE, ARENA PARK DRIVE, MOORCROSS DRIVE, CROSSMOOR DRIVE, GRANADA STREET, KLAARWATER ROAD, MR455, MR85, ACCESS ROAD, SAVANNA ROAD, THOMTREE AVENUE, PEARL ROAD (PILLAY ROAD), DEMAT ROAD, PASS MOTALA STORE IN INTAKE ALONG INTAKE ROAD, TO TAFFI KOP TERMINUS



LGKZNG18-2021-SEP

REGION: ALL

ROUTE

FROM KWA NDENGEZI SHOPPING CENTRE IN KWA NDENGEZI ALONG UNNAMED ROAD MR518, MR468, MR85 RICHMOND ROAD, HIGGINSON HIGHWAY OFF RAMP INTO MOORCROSS DRIVE, MOORTON DRIVE, TRISULA AVENUE, CHATSWORTH CIRCLE, JOYHURST STREET, MAIN STREET, CHATSWORTH CIRCLE, ROAD 337 LINK ROAD INTO HIGGINSON HIGHWAY, GRIMSBY ROAD, SOUTH COAST ROAD, BLAYMEY ROAD, SOUTHERN FREE WAY OFF RAMP INTO MOORE ROAD, SYDNEY ROAD, WARWICK AVENUE, ALICE STREET, SOLDIERS WAY, INTO TERMINUS IN SOLDIERS WAY.

HE LUHN
FROM SOLDIERS WAY BUS TERMINUS INTO QUEEN STREET, RUSSEL STREET, LEOPOLD STREET, MARKET ROAD, ON RAMP INTO SOUTHERN
FREEWAY, OFF RAMP INTO BLARNEY ROAD, SOUTH COAST ROAD, GRIMSBY ROAD, HIGGINSON HIGHWAY OFF RAMP INTO ROAD 337, CHATSWORTH
CIRCLE, JOYHURST STREET, MAI N STREET, CHATSWORTH CIRCLE, TRISULA AVENUE, MOORTON DRIVE, ALONG MOORTON DRIVE, MOORCROSS
DRIVE ON RAMP INTO HIGGINSON HIGHWAY, HIGGINSON HIGHWAY, MR85, RICHMOND ROAD, MR468, MR518 INTO KWA NDENGEZI TOWNSHIP ALONG
UNNAMED ROAD TO KWA NDENGEZI SHOPPING CENTRE.

UNNAMED ROAD TO KWA NDENGEZI SHOPPING CENTRE.
CHARTER SERVICE
CHARTER SERVICE IN TERMS OF SECTION 1 (VI) OF ACT 22 OF 2000.
FROM PLACE OF BUSINESS AT 245 RICHMOND ROAD, MARIANNHILL, PINETOWN FROM WHERE THE VEHICLE WILL BE DISPATCHED TO A PREARRANGED PICK UP POINT WITHIN THE PROVINCE OF KWA ZULU AND FROM SUCH POINT TO POINTS WITHIN THE REPUBLIC OF SOULH AFRICA AND
RETURN TO PRE-ARRANGED PICK UP POINTS.
RENDER A "CHARTER SERVICE" AS CONTEMPLATED BY SECTION 1 (VI) OF ACT 22 OF 2000, TO A GROUP OF PERSONS WHO HIRE THE VEHICLE AND
DRIVER FOR A JOURNEY, AT A CHARGE ARRANGED BEFOREHAND, TO A COMMON DESTINATION ON A ROUTE, DATE AND TIME OF THEIR OWN
CHOICE WITHIN THE SAID PROVINCE/S, AND RETURN TO THE STARTING POINT.
SUBJECT TO THE CONDITIONS THAT.

CHOICE WITHIN THE SAID PROVINCE/S, AND RETURN TO THE STARTING POINT.

SUBJECT TO THE CONDITIONS THAT:

1. NO "COMMUTER SERVICE" AS DEFINED BY SECTION 1 (IX), "LONG DISTANCE SERVICE" AS DEFINED BY SECTION 1 (XXXIII) OR "SCHEDULED SERVICE" AS DEFINED BY SECTION 1 (LXXII) OF ACT 22 OF 2000 WILL BE OPERATED WITHIN OR FROM PIETERMARITZBURG 2. ONCE THE VEHICLE HAS BEEN ALLOCATED TO A GROUP OF PERSONS AS SPECIFIED THE PERSONS SHALL BE PICKED UP AS A GROUP AND SET DOWN AS A GROUP NOTWITHSTANDING THE FACT THAT THE PICK-UP POINT AND THE SET DOWN POINTS NEED NOT BE THE SAME POINT. 3. THE DRIVER OF THE VEHICLE WUNST BE IN POSSESSION OF A PROFESSIONAL DRIVERS PERMIT IN TERMS OF REGULATION 1 15 OF THE ROAD TRAFFIC REGULATIONS.

4. ALL PASSENGERS WILL BE PROTECTED BY VALID PASSENGER LIABILITY INSURANCE COVER OF R10 MILLION PER VEHICLE.

5. THE VEHICLE WILL BE AIR-CONDITIONED.

- 4. ALL PASSENGERS WILL BE PHOTECTED BY VALID PASSENGER LIABILITY INSURANCE COVER OF RIGINAL FACTORISM.

 5. THE VEHICLE WILL BE AIR-CONDITIONED.

 6. THE PERMIT MUST BE RENEWED BEFORE THE EXPIRY DATE.

 7. THIS SERVICE MAY NOT ENCROACH ON ROUTES OR SERVICES PROVIDED BY DULY AUTHORIZED PUBLIC TRANSPORT OPERATORS.

 8. THIS PERMIT SHALL BE REVIEWABLE ANNUALLY.

 9. IN TERMS OF SECTION 41 (2)(A)(II) OF ACT 22 OF 2000, AND SUBJECT TO THE DEFINITION OF "APPROPRIATE REGISTRATION AUTHORITY" IN TERMS OF SECTION 41 (2)(A)(II) OF ACT 22 OF 2000, AND SUBJECT TO THE DEFINITION OF "APPROPRIATE REGISTERED IN THE DISTRICT WHERE OF REQUIATION 1 OF THE NATIONAL TRAFFIC REGULATIONS GN. R225 OF 1 7.3.2000, THE VEHICLE SHALL BE REGISTERED IN THE DISTRICT WHERE THE SERVICE COMMENCES. IF THE HOLDER IS A MEMBER OF A REGISTERED COMPANY OR CLOSE CORPORATION, HE/SHE SHALL AT ALL TIME COMPLY WITH THE STATUTES OR LEGAL PROVISIONS APPLICABLE TO THE RELEVANT BODY, WHICHEVER IS APPLICABLE.

 10. THE PERMIT SHALL LAPSE UPON BREACH OF THE PROVISIONS OF SECTION 24 OF ACT 74 OF 1977.

 11. NO LOUD MUSIC SHALL BE PLAYED IN THE VEHICLE.

 12. THE HOLDER SHALL ENSURE THAT OBJECTS OR LITTER IS NOT THROWN FROM THE VEHICLE AND SHALL PROVIDE SUITABLE RECEPTACLES FOR THE STORAGE AND COLLECTION OF LITTER WHILE EN ROUTE SEC 20. (2)(B).

 13. THE PERMIT MAY BE REVIEWED AT ANY TIME.

 14. THE HOLDER OF THE PERM IT OR OPERATING LICENCE SHALL NOT PERMIT ANY OTHER PERSON TO UNDERTAKE ROAD TRANSPORTATION UNDER THIS AUTHORITY, NOR SHALL HE/SHE ALLOW ANY PERSON TO HAVE CONTROL OVER THE PERM IT/OPERATING LICENCE IN ANY WAY WHATSOEVER OTHER THAN WHILES IN THE EMPLOY OF THE HOLDER.

 15. NO GOODS OR PERSONAL EFFECTS OF PASSENGERS MAY BE CONVEYED CONTRARY TO THE PROVISIONS OF REGULATION 257 OF THE ROAD

- NO GOODS OR PERSONAL EFFECTS OF PASSENGERS MAY BE CONVEYED CONTRARY TO THE PROVISIONS OF REGULATION 257 OF THE ROAD
- A. REGULATIONS, UNLESS SUCH GOODS ARE PLACED IN A SUITABLE GOODS COMPARTMENT, OR SO PLACED THAT IT DOES NOT OBSTRUCT ANY ENTRANCE, EXIT OR PASSAGEWAY SO AS TO CONSTITUTE A DANGER TO PASSENGERS.
 16. THE PERMIT OR OPERATING LICENCE SHALL LAPSE IMMEDIATELY UPON BREACH OF ANY OF THESE CONDITIONS AND MUST BE RETURNED TO
- THE BOARD WITHIN 7 DAYS.

 17. THE VEHICLE MUST BE CLEARLY MARKED "CHARTER SERVICE" THE MINIMUM DIMENSIONS OF ALL LETTERS USED SHALL BE AS FOLLOWS:
- HEIGHT 120MM WIDTH 60MM



LGKZNG18-2021-SEP **REGION: ALL**

Application Number: APP0132070 1)

Applicant: NE MDLALOSE ID NO. 7107115428084
Association: NOT AVAILABLE 3)

Existing Licence Holder: NOT APPLICABLE **ID NO.** NOT APPLICABLE 5)

Type of application: NEW OPERATING LICENCE

Vehicle Type: MINIBUS 9)

11) Region: UTHUKELA

Gazette Number: LGKZNG18-2021-SEP 2)

Applicant Address: P.O BOX 19 4) EMONDLO 3105

Existing Licence Holder Address: NOT APPLICABLE 6)

Operating Licence Number: NOTAVAILABLE 8)

1 X 15 (SEATED) + 0 (STANDING) 10)

KZPRERC2841522 - SCHOLARS AND THEIR PERSONAL EFFECTS:
KWAMDLALOSE, BLOCK D, EMADRESINI TO IMPUCUKO PRIMARY SCHOOL
FROM KWAMDLALOSE, BLOCK D, EMADRESINI TURN LEFT ONTO THE GRAVEL THEN TO PICK UP 3 CHILDREN FROM MCHUNU HOME ON THE SAME
ROAD PICK UP 2 CHILDREN FROM KWADLAMINI, PROCEED ON THE SAME ROAD PICK UP 3 CHILDREN KWAKHUZWAYO TURN RIGHT PROCEED TO
KWABUTHELEZI AND PICK UP THREE CHILDREN, THEN PROCEED TO TURN RIGHT ON THE NEXT ROAD AND PICK UP 3 CHILDREN KWAXABA
PROCEED ON THE SAME ROAD TURN LEFT AND PROCEED TO TURN RIGHT ONTO THE MAIN ROAD D1360 AND PROCEED ON THAT SAME ROAD TO
IMPUCUKO PRIMARY SCHOOL AND DROP OFF CHILDREN.
IN THE AFTERNOON USE THE SAME ROUTE TO PICK UP CHILDREN FROM SCHOOL AND DROP THEM OFF AT THEIR HOMES.



LGKZNG18-2021-SEP **REGION: ALL**

Application Number: APP0132075 1)

Applicant: DG KUNENE ID NO. 6503120826083 3) Association: NOT AVAILABLE

Existing Licence Holder: NOT APPLICABLE **ID NO.** NOT APPLICABLE 5)

Type of application: NEW OPERATING LICENCE

Vehicle Type: MINIBUS 9)

11) Region: UTHUKELA

Gazette Number: LGKZNG18-2021-SEP 2)

Applicant Address: 4) P.O BOX 2354 EMONDLO 3105

Existing Licence Holder Address: NOT APPLICABLE 6)

Operating Licence Number: NOTAVAILABLE 8)

1 X 15 (SEATED) + 0 (STANDING) 10)

KZPRERC2841571 - SCHOLARS AND THEIR PERSONAL EFFECTS:
NO.270536 ENGILANDI AREA TO LINDAKAHLE PRIMARY SCHOOL
START AT HOME HOUSE NO.270536 ENGILANDI AREA I DRIVE STRAIGHT TO KWAMBATHA AND PICK 1 CHILD AND CONTINUE TO DRIVE STRAIGHT TO
JOIN NGILANDI MAIN ROAD THEN TURN RIGHT TO PICK 2 CHILDREN IN KWASANGWENI AND 2 KWA KUNEENE I THEN TURN LEFT AND GO STRAIGHT
TO PICK 3 CHILDREN KWA MHLUNGU AND 2 KWA BUTHELEZI I CONTINUE TO DRIVE AND PASS ENGILANDI CRECHE I THEN TURN RIGHT AND PICK 1
CHILD KWA ZWANE, I CONTINUE TO DRIVE PASS NAZARETH TEMPEL I THEN TURN RIGHT AND PICK 1 CHILD KWA PHAKATHI AND I KWA NDLOVU I
THEN CONTINUE TO DRIVE STRAIGHT TO PICK ANOTHER 1 CHILD KWA SITHOLE AND 1 KWA SIBIYA THEN TURN LEFT TO JOIN P258 GRAVELL ROAD
AND DRIVE STRAIGHT TO JOIN TAR ROAD IN EMONDLO THEN TURN RIGHT ON MGOZI STREET TO VELINKOSI FULL SERVICE SCHOOL AND DROP 6 I
THEN DRIVE AND MAKE RIGHT TURN ON MGOZI STREET TO JOIN MAIN ROAD THAT WILL LEAD TO GOBINSIMBI STREET FROM GOBINSIMBI TO
LINDAKAHLE PRIMARY SCHOOL TO DROP 9 CHILDREN.

IN THE AFTERNOON I RETURN THE SAME ROUTE IN REVERSE.



LGKZNG18-2021-SEP REGION: ALL

1)	Application Number: APP0132078	2)	Gazette Number: LGKZNG18-2021-SEP		
3)	Applicant: NM ZONDI ID NO. 7412045591088 Association: HIGHFLATS TAXI ASSOCIATION	4)	Applicant Address: P O BOX 477 HIGHFLATS KWAZULU NATAL		
5)	Existing Licence Holder: NOT APPLICABLE ID NO. NOT APPLICABLE	6)	3306 Existing Licence Holder Address: NOT APPLICABLE		
7)	Type of application: NEW OPERATING LICENCE	8)	Operating Licence Number: LGKZN0503000270		
9)	Vehicle Type: MINIBUS	10)	1 X 15 (SEATED) + 0 (STANDING)		
11)	Region: SISONKE				
12.1	2100HE22066O10048952 - HIGHFLATS TO HLOKOZI FROM HIGHFLATS TAXI RANK INTO R612, TURN INTO AND ALONG P73 TO HLOKOZI TAXI RANK AND RETURN ALONG THE SAME ROUTE.				
12.2	2100HE21004R10048948 - HIGHFLATS TO DURBAN FROM HIGHFLATS TO DURBAN EROM HIGHFLATS TAXI RANK, TURN LEFT INTO R612 AND PROCEED TO PARK RYNIE, LEFT INTO N2 AND PROCEED TO DURBAN, ENTERING DURBAN ALONG THE (M4) SOUTHERN FREEWAY, TURN LEFT INTO MOORE ROAD AND PROCEED TO RANK 100A IN SYDNEY ROAD AND RETURN TO HIGHFLATS TAXI RANK AS FOLLOWS: FROM SYDNEY ROAD TAXI RANK, RIGHT INTO CANBERRA ROAD OR MC DONALD ROAD, RIGHT INTO GALE STREET AND PROCEED AS PER ROUTE 1 IN THE OPPOSITE DIRECTION TO HIGHFLATS TAXI RANK. INBOUND ROUTE SAME AS ROUTE 1 UP TO M4 THEN: LEFT INTO SMITH STREET OR LEFT INTO MOORE ROAD, RIGHT INTO WARWICK AVENUE, LEFT INTO ETNA LANE AND PROCEED TO ETNA ROAD TAXI RANK, AND RETURN SUBSTANTIALLY ALONG THE SAME ROUTES TO HIGHFLATS.				
12.3	2100HE2100H310048949 - HIGHFLATS TO PIETERMARITZBURG FROM HIGH FLAT'S TAXI RANK, RIGHT INTO AND ALONG R612, TURN RIGHT INTO R56 AND PROCEED TO PORT SHEPSTONE ROAD TAXI RANK IN RICHMOND AND RETURN TO R56 AND PROCEED TO PIETERMARITZBURG, ENTERING PIETERMARITZBURG ALONG RICHMOND ROAD, ALEXANDRA ROAD, LEFT INTO COMMERCIAL ROAD, RIGHT INTO LONGMARKET STREET, LEFT INTO OLD MARKET TAXI RANK AND RETURN ALONG LONGMARKET STREET, RIGHT INTO BOSCHOFF STREET, RIGHT INTO LOOP STREET, LEFT INTO COMMERCIAL ROAD AND RETURN TO HIGHFLATS ALONG THE SAME ROUTE IN THE OPPOSITE DIRECTION.				
12.4	2100HE22069U10048950 - HIGHFLATS TO IXOPO FROM HIGHFLATS TAXI RANK INTO ALONG R612 TO IXOPO, LEFT INTO MAIN STREET TO THE IXOPO TAXI RANK IN MAIN STREET AND RETURN TO HIGHFLATS TAXI RANK ALONG THE SAME ROUTE.				
12.5	2100HE22066O10048951 - HIGHFLATS TO UMZINTO				
	FROM HIGHFLATS TAXI RANK, TURNS LEFT INTO R612 AND PROCEED TO	UMZINTO	TAXI RANK AND RETURN ALONG THE SAME ROUTE.		
12.6	2100HE22066V10048953 - HIGHFLATS TO ST FAITHS.				

FROM HIGHFLATS TAXI RANK TO ST FAITHS TAXI RANK ALONG P68 AND RETURN.



LGKZNG18-2021-SEP

REGION: ALL

Application Number: APP0132080 1)

Applicant: M ZWANE ID NO. 9703036432086 3) Association: NOT AVAILABLE

Existing Licence Holder: NOT APPLICABLE **ID NO.** NOT APPLICABLE 5)

Type of application: NEW OPERATING LICENCE 7)

Vehicle Type: OTHER 9)

11) Region: UTHUKELA

Gazette Number: LGKZNG18-2021-SEP 2)

Applicant Address: P.O BOX 14 4) EMOMDLO 3105

Existing Licence Holder Address: NOT APPLICABLE 6)

Operating Licence Number: NOTAVAILABLE 8)

1 X 0 (SEATED) 10)

KZPRERC2841620 - SCHOLARS AND THEIR PERSONAL EFFECTS:
NO.A1132 NGWANE STREET TO KHETHELIHLE PRIMARY SCHOOL
STARTING FROM HOUSE NO.A1132 NGWANE STREET THEN TURN LEFT ONTO SHANDU STREET HOUSE NO.A124 AND PICK UP 3 CHILDREN THEN
PROCEED TO HOUSE NO.A126 AND PICK UP 3 CHILDREN THEN TURN LEFT TO EMABDESSINI ROAD TO KWAZULU HOME PICK UP 3 CHILDREN AND
THEN ON THE ROAD PICK UP FOUR CHILDREN KWAKHUMALO THEN ALONG THE SAME ROAD KWAZWANE THEN PICK UP 3 CHILDREN TURN RIGHT ON
THE NEXT ROAD THEN RIGHT AGAIN ON THE NEXT ROAD THEN TURN LEFT TO DROP OFF CHILDREN AT VELANKOSI PRIMARY SCHOOL.
IN THE AFTERNOON USE THE SAME ROUTE TO PICK UP CHILDREN FROM SCHOOL AND DROP THEM OFF AT THEIR HOMES.



LGKZNG18-2021-SEP

REGION: ALL

Applicant: D PILLAY 3) ID NO. 7910225203085

Association: PHOENIX TAXI ASSOCIATION

Existing Licence Holder: G GEORGE 5)

ID NO. 6911195105087

Type of application: NORMAL TRANSFER

Vehicle Type: MINIBUS 9) Region: GREATER NORTH

11)

Gazette Number: LGKZNG18-2021-SEP 2)

Applicant Address 4) 78 TRIPLEN CIRCLE NORTHCROFT **PHOENIX** 4068

Existing Licence Holder Address: 68 ACROPOLIS STREET 6)

STAWOOD

Operating Licence Number: LGKZN1403002769 8)

1 X 14 (SEATED) + 0 (STANDING) 10)

KZPRERC2759398 - PHOENIX INNER CIRCLE ROUTE UNIT 1 - UNIT 13

NZPHERUZ/39398 - PHOEMIX INNER CHICLE HOU IE ONIT I - UNIT I 3
FROM PHOEMIX TAXI RANK NO.86 INTO PANDORA ROAD, PICK UP PASSENGERS, LEFT TO LONGCROFT ROAD, PICK UP PASSENGERS, RIGHT TO
PHOEMIX HIGHWAY, PICK UP PASSENGERS, RIGHT TO LONG BURY, PICK UP PASSENGERS, CROSS PHOEMIX HIGHWAY TO LENHAM DRIVE PICK UP
PASSENGERS, LEFT TO FERNHAM DRIE, PICK UP PASSENGERS INTO INDUSTRIAL PARK DRIVE PICK UP PASSENGERS LEFT TO HUNSLET DRIVE PICK
UP PASSENGERS, RIGHT TO ABERDARE DRIVE PICK UP PASSENGERS RIGHT TO PHOENIX HIGHWAY, PICK UP PASSENGERS TO HILLHEAD DRIVE RIGHT TO WHITE HOUSE AND RETURN TO PHOENIX ON THE SAME ROUTE.

12.2

KZPRERC2759447 - INNER CIRCLE UNIT 1, 2, 3, 4, 7 AND 8
FROM PHOEMIX TAXI RANK NO.86, LEFT TO LONGCROFT PICK UP PASSENGERS, RIGHT TO PHOENIX HIGHWAY PICK UP PASSENGERS, RIGHT TO
RIDGECRORT DRIVE PICK UP PASSENGERS, RIGHT TO LONGBURRY DRIVE PICK UP PASSENGERS, LEFT TO CROFTBURY DRIVE PICK UP
PASSENGERS, LEFT TO EASTBURY DRIVE PICK UP PASSENGERS, RIGHT TO WHITE HOUSE SHOPPING CENTRE. FROM WHITE HOUSE SHOPPING
CENTRE INTO R103 LEFT INTO PHOENIX HIGHWAY, LEFT TO GREENBURY DRIVE, LEFT TO DALEVIEW DRIVE, LEFT TO STONEBRIDGE DRIVE, LEFT TO
RISEGATE DRIVE, LEFT TO ACARA STREET, LEFT TO STONEBRIDGE DRIVE, LEFT TO PHOENIX HIGHWAY, LEFT TO STONEBRIDGE DRIVE, LEFT TO PHOENIX HIGHWAY, RIGHT TO PANDORA INTO PHOENIX
PLAZA TAXI PANK NO. 96 PLAZA TAXI RANK NO.86

12.3

KZPRERC2759496 - INNER CIRCLE UNIT 1, 2, 3, 4, 5, 6, 7, 8, 9, 10, 11, 12 AND 13
FROM PHOENIX TAXI RANK NO. 86 TO PANDORA ROAD, RIGHT TO LONGCROFT PICK UP PASSENGERS, RIGHT TO LONGBURY DRIVE PICK UP PASSENGERS, INTO LENHAM DRIVE PICK UP PASSENGERS, LEFT TO WHETSTONE DRIVE, PICK UP PASSENGERS, LEFT TO BROOKSTONE DRIVE PICK UP PASSENGERS AND RETURN AT THE CLINIC, PICK UP PASSENGERS, LEFT TO FERNHAM DRIVE PICK UP PASSENGERS, LEFT TO PHOENIX INIGHWAY PICK UP PASSENGERS LEFT TO CLAYFIELD DRIVE PICK UP PASSENGERS, LEFT TO CRANBROOK DRIVE PICK UP PASSENGERS, RIGHT TO BOCKFORD DRIVE, LEFT TO REDBURY DRIVE, LEFT TO RUSTON PLACE PICK UP PASSENGERS, RIGHT TO ROCKFORD DRIVE, LEFT TO REDBURY DRIVE, LEFT TO RUSTON PLACE PICK UP PASSENGERS, RIGHT TO ROCKFORD DRIVE, LEFT TO REDBURY DRIVE, LEFT TO RUSTON PLACE PICK UP PASSENGERS, RIGHT TO ROCKFORD DRIVE, LEFT TO REDBURY DRIVE, LEFT TO RUSTON PLACE PICK UP PASSENGERS, RIGHT TO ROCKFORD DRIVE, LEFT TO REDBURY DRIVE, LEFT TO RUSTON PLACE PICK UP PASSENGERS, RIGHT TO ROCKFORD DRIVE, LEFT TO REDBURY DRIVE, LEFT TO RUSTON PLACE PICK UP PASSENGERS, RIGHT TO ROCKFORD DRIVE, LEFT TO REDBURY DRIVE, LEFT TO RUSTON PLACE PICK UP PASSENGERS, RIGHT TO ROCKFORD DRIVE, LEFT TO REDBURY DRIVE, LEFT TO RUSTON PLACE PICK UP PASSENGERS, RIGHT TO ROCKFORD DRIVE, LEFT TO REDBURY DRIVE, LEFT TO RUSTON PLACE PICK UP PASSENGERS, RIGHT TO ROUS AND RETURN ON THE SAME ROUTE.

12.4

PASSENGERS, LEFT TO PHOENIX HIGHWAY PICK UP PASSENGERS, RIGHT TO HT03 INTO WHITE HOUSE AND HE TOHN ON THE SAME HOUTE.

KZPRERC2759545 - INNER CIRCLE UNTI 13, 14, 15 AND 16
FROM PHOENIX PLAZA TAXI RANK NO.86, RIGHT TO PANDORA STREET PICK UP PASSENGERS, RIGHT TO PHATHEON STREET PICK UP PASSENGERS, RIGHT TO JECK UP PASSENGERS INTO TATFORD AVENUE PICK UP PASSENGERS, RIGHT TO RUEFORD AVENUE PICK UP PASSENGERS, RIGHT TO LENHAM DRIVE PICK UP PASSENGERS, LEFT TO SUPPORD AVENUE PICK UP PASSENGERS, RIGHT TO LENHAM DRIVE PICK UP PASSENGERS, LEFT TO AVELEN CRESCENT PICK UP PASSENGERS RIGHT TO NEDLEN ROAD PICK UP PASSENGERS, RIGHT TO LENHAM DRIVE PICK UP PASSENGERS RIGHT TO RESCENT PICK UP PASSENGERS, RIGHT TO RESCENT PICK UP PASSENGERS, RIGHT TO RUFFLEEN ROAD PICK UP PASSENGERS RIGHT TO LENHAM DRIVE PICK UP PASSENGERS, LEFT TO WESTHAM DRIVE, PICK UP PASSENGERS, RIGHT TO RUFFLEEN ROAD PICK UP PASSENGERS RIGHT TO LENHAM DRIVE PICK UP PASSENGERS, LEFT TO WESTHAM DRIVE PICK UP PASSENGERS, RIGHT TO HEXHAM ROAD, PICK UP PASSENGERS, LEFT TO VIERHAM ROAD, PICK UP PASSENGERS RIGHT TO CHIPPENHAM ROAD, PICK UP PASSENGERS RIGHT TO WESTHAM ROAD PICK UP PASSENGERS RIGHT TO HEXHAM ROAD PICK UP PASSENGERS RIGHT TO TO WESTHAM ROAD PICK UP PASSENGERS RIGHT TO TO WESTHAM ROAD PICK UP PASSENGERS RIGHT TO HEXHAM ROAD, PICK UP PASSENGERS RIGHT TO TO TOTTENHAM PLACE, PICK UP PASSENGERS LEFT TO HEXHAM ROAD, PICK UP PASSENGERS RIGHT TO TOTTENHAM PLACE, PICK UP PASSENGERS LEFT TO HEXHAM LEFT TO TOWICKENHAM PLACE PICK UP PASSENGERS LEFT TO HEXHAM LEFT TO TOWICKENHAM PLACE PICK UP PASSENGERS LEFT TO HEXHAM ROAD, PICK UP PASSENGERS RIGHT TO TOWICKENHAM PLACE PICK UP PASSENGERS RIGHT TO PHOENIX PLACE PICK UP PASSENGERS RIGHT TO PHOENIX PLACE RIGHT TO PHOENIX PLACE AND RESENGERS RIGHT TO PHOENIX PLACE PICK UP PASSENGERS RIGHT TO PHOENIX PLACE RIGHT TO PHOENIX PLACE PICK UP PASSENGERS RIGHT TO PHOENIX PLACE AND RESENGERS RIGHT TO PHOENIX PLA

12.5 KZPREBC2759594 - PALM VIEW BOUTE INNER CIRCLE LINIT 20, 21, 23 AND 25

KZPRERC2759594 - PALM VIEW ROUTE INNER CIRCLE UNIT 20, 21, 23 AND 25
FROM PHOENIX PLAZA TAXI RANK NO.86 LEFT TO PERGUSUS ROAD PICK UP PASSENGERS, RIGHT TO PHOENIX HIGHWAY PICK UP PASSENGERS,
LEFT TO HANNAFORD DRIVE PICK UP PASSENGERS, RIGHT TO CANEHAVEN DRIVE PICK UP PASSENGERS, RIGHT TO JG CHAMPION DRIVE PICK UP
PASSENGERS, LEFT TO PALMVIEW DRIVE PICK UP PASSENGERS, RIGHT TO TRENANCE PARK DRIVE PICK UP PASSENGERS, LEFT TO CENTRAL PARK
DRIVE PICK UP PASSENGERS LEFT TO PALMVIEW DRIVE PICK UP PASSENGERS RIGHT TO JG CHAMPION DRIVE PICK UP PASSENGERS, LEFT TO
CANEHAVEN DRIVE PICK UP PASSENGERS, LEFT TO HANNAFORD DRIVE PICK UP PASSENGERS RIGHT TO TO PHOENIX HIGHWAY PICK UP PASSENGERS, LEFT TO LONGCROFT, RIGHT TO PANDORA ROAD TO PHOENIX TAXI RANK NO.86 IN PHOENIX PLAZA

KZPRERC2759643 - TERRANCE MANOR ROUTE UNTI 15, 19, 20, 23 AND 24
FROM PHOENIX PLAZA RANK NO 86 PICK UP PASSENGERS, RIGHT TO PANDORA ROAD PICK UP PASSENGERS RIGHT TO PHARTHENON STREET PICK
UP PASSENGERS RIGHT TO CHARTFORD DRIVE PCICK UP PASSENGERS, RIGHT TO CHARTFORD DRIVE PICK UP PASSENGERS, LEFT TO SUNFORD
DRIVE PICK UP PASSENGERS, RIGHT TO ALLENFORD DRIVE PICK UP PASSENGERS, LEFT TO DIPSIDE ROAD PICK UP PASSENGERS, LEFT TO
HANNAFORD DRIVE PICK UP PASSENGERS, LEFT TO CANEHAVEN DRIVE PICK UP PASSENGERS, INTO BROOKDALE DRIVE PICKUP PASSENGERS,
LEFT TO CARDHAM DRIVE AND RETURN ON CARDHAM DRIVE TO JOIN CRESTBROOK DRIVE, LEFT TO PALMVIEW DRIVE PICK UP PASSENGERS
TO TENANCE PARK DRIVE PICK UP PASSENGERS, RIGHT TO CENTRAL PARK DRIVE PICKUP PASSENGERS, RIGHT TOPALMVIEW DRIVE PICK UP
PASSENGERS, RIGHT TO CRESTBROOK DRIVE PICK UP PASSENGERS, LEFT TO BROOKDALE DRIVE PICK UP PASSENGERS, DRIVE
PICK UP PASSENGERS, RIGHT TO CANEHAVEN DRIVE
PICK UP PASSENGERS, RIGHT TO HANNAFORD DRIVE PICK UP PASSENGERS, RIGHT TO PHOENIX HIGHWAY, PICK UP PASSENGERS, LEFT TO
LONGCROFT, RIGHT TO PANDORA STREET TO PHOENIX TAXI RANK NO.86 IN PHOENIX PLAZA.

12.7 KZPRERC2759692 - UNIT 17 18 19 20 21 AND 22

NZPHENUZ/39092 - UNIT 17, 16, 19, 20, 21 AND 22. FROM PHOENIX PLAZA, PICK UP PASSENGERS, LEFT TO PARTHENON PICK UP PASSENGERS, RIGHT TO PHOENIX HIGHWAY PICK UP PASSENGERS, LEFT TO STANMORE DRIVE PICK UP PASSENGERS, LEFT TO GROVE END DRIVE PICK UP PASSENGERS, LEFT TO RUDMORE DRIVE PICK UP PASSENGERS, LEFT TO FORESTHAVEN DRIVE PICK UP PASSENGERS, RIGHT TO VIEWHAVEN DRIVE PICK UP PASSENGERS, LEFT TO JG CHAMPION PICK UP PASSENGERS, LEFT TO CANEHAVEN DRIVE PICK UP PASSENGERS, LEFT TO FOREST HAVEN DRIVE PICK UP PASSENGERS, LEFT TO CANEHAVEN DRIVE PICK UP PASSENGERS, LEFT TO FOREST HAVEN DRIVE PICK UP PASSENGERS, RIGHT TO HANNAFORD DRIVE PICK UP PASSENGERS, RIGHT TO PHOENIX HIGHWAY, PICK UP PASSENGERS, LEFT TO LONGCROFT, RIGHT TO PANDORA ROAD TO PHOENIX TAXI RANK IN PHOENIX PLAZA.



GAZETTE LGKZNG18-2021-SEP

REGION: ALL

KZPRERC2759741 - PHOENIX TO VERULAM FROM PHOENIX HIGHWAY PCIK UP PASSENGER, TO RANK NO.103 PICK UP PASSENGERS, RIGHT TO WHITEHOUSE PICK UP POINT, PICK UP PASSENGERS CONTINUE TO MT EDGECOMBE PICK UP POINT PICK UP PASSENGERS CONTINUE ON R103, LEFT TO M27 (JABU NGCOBO DRIVE) INTO IRELAND STREET VERULAM AND RETURN ON THE SAME ROUTE.

PHOENIX TO VERULAM (ALTERNATIVE ROUTE)
FROM PHOENIX TAXI RANK NO.86 PICK UP PASSENGERS LEFT TO PEGASUS STREET PICK UP PASSENGERS LEFT TO PHOENIX HIGHWAY PCIK UP
PASSENGERS RIGHT TO INDUSTRIAL PARK PICK UP PASSENGERS, RIGHT TO FERNHAM DRIVE PICK UP PASSENGERS, LEFT TO LENHAM DRIVE PICK
UP PASSENGERS, LEFT TO JG CHAMPION DRIVE PICK UP PASSENGERS, LEFT TO R102 (GOPALAL HURBANS) RIGHT TO M27, LEFT RO IRELNAD STREET TAXI RANK IN VERULAM.

RETURN ROUTE

FROM IRELAND STREET TAXI RANK IN VERULAM, INTO M27 (JABU NGCOBO) RIGHT TO OLD MAIN ROAD, RIGHT TO PHOENIX PLAZA TAXI RANK IN PHOENIX PLAZA.

KZPRERC2759790 - PHOENIX TO MT EDGECOMBE

FROM PHOENIX TAXI RANK NO.86 IN PHOENIX PLAZA PICK UP PASSENGERS LEFT TO PANDORA STREET PICK UP PASSENGERS LEFT TO PARTHENON PICK UP PASSENGERS RIGHT TO PHOENIX HIGHWAY PICK UP PASSENGERS RIGHT TO R102, LEFT TO SIPHOSETHU ROAD, LEFT TO FLANDERS DRIVE TO FLANDERS MALL IN MT. EDGECOMBE AND RETURN TO PHOENIX PLAZA TAXI RANK NO.86 IN PHOENIX PLAZA ON THE SAME

KZPRERC2759839 - PHOENIX TO DURBAN 12.10

KZPHERCZ/59839 - PHOENIX TO DUBBAN
FROM PHOENIX TAXI RANK NO.86 IN PHOENIX PLAZA PICK UP PASSENGERS, LEFT TO PANDORA STREET PICK UP PASSENGERS, LEFT TO
PARTHENON PICK UP PASSENGERS, RIGHT TOPHOENIX HIGHWAY PICK UP PASSENGERS, RIGHT TO R102, LEFT TO SIPHOSETHU ROAD, LEFT TO
FLANDERS DRIVE, INTO M41, RIGHT INTO BRAMFISHER ROAD, LEFT TO SOLDIERS WAY LEFT TO DENNIS HURLEY STREET, LEFT TO INGCUCE
STREET, LEFT TO A B XUMA STREET INTO RANK NO.79 IN DURBAN.
RANK 39 IN DURBAN

FROM BRAMFISHER ROAD LEFT TO GREY STREET LEFT TO PRINCE EDWARD STREET TO RANK NO.39 IN DURBAN AND RETURN TO PHOENIX.

FROM JULIUS NYERERE AVENUE RIGHT TO MARKET ROAD RIGHT TO JOHANNES NKOSI STREET TO RANK 57 IN DURBAN AND RETURN TO PHOENIX. RANK 250 IN DURBAN

FROM BRAMFISHER ROAD INTO DAVID WEBSTER STREET RIGHT TO JULIUS NYERERE AVENUE, RIGHT TO MARKET ROAD TAXI RANKNO.250 AND



LGKZNG18-2021-SEP

REGION: ALL

Application Number: APP0132102 1)

Applicant: KB SHEZI 3) ID NO. 6106140498089

Association: UMZINTO TAXI OWNERS ASSOCIATION

Existing Licence Holder: BV SHEZI 5) ID NO. 4902035466088

Type of application: DECEASED TRANSFER 7)

Vehicle Type: MINIBUS 9)

11) Region: UGU-OGWINI

Gazette Number: LGKZNG18-2021-SEP 2)

Applicant Address: 4) PO BOX 11233 UMZINTO 4200

Existing Licence Holder Address: P O BOX 11233 6) **UMZINTO** 4200

Operating Licence Number: LGKZN1003001105 8)

1 X 15 (SEATED) + 0 (STANDING) 10)

2209WC2206LS00053657 - UMZINTO TO SCOTTBURGH & RETURN

DEPART FROM UMZINTO TAXI RANK, TURN LEFT INTO UMZINTO OLD MAIN ROAD, TURN LEFT INTO UMZINTO PARK RYNIE ROAD, DROP OFF AND PICK UP AT UMZINTO SECONDARY SCHOOL POINT, TURN LEFT INTO COURT ROAD DROP OFF AND PICK UP AT OK FOOD MARKET PROCEED AND TURN LEFT INTO ROI2 DROP OFF AND PICK UP AND DROP OFF AT ROAD TO THE SAME PROCEED PICK UP AND DROP OFF AT KWAMBLHLOENTOMBI POINT, PROCEED PICK UP AND DROP OFF AT THE SAME ROAD PICK UP AND DROP OFF AT TENNY ROAD (PARK HILL GARAGE) PROCEED ALONG THE SAME ROAD PICK UP AND DROP OFF AT FENNY ROAD (PARK HILL GARAGE) PROCEED ALONG THE SAME ROAD PICK UP AND DROP OFF AT HOME AFFAIRS TURN OFF, ROPO OFF AND PICK UP AT CAFÉ ERICA AND TOTAL GARAGE POINT, DROP OFF AND PICK UP AT TAILWAY STATION, DROP OFF AND PICK UP AT CONVENT ROAD TURN OFF, PROCEED ALONG FIRST STREET PARK RYNIE TURN LEFT INTO MAIN STREET, BEACH ROAD, DROP OFF AND PICK AT THE PILLAY MARKET, PROCEED ALONG MAIN STREET AT THE INTERSECTION TURN RIGHT INTO RIO2 DROP OFF AND PICK UP AT MONTANA POINT, PROCEED ALONG RIO2 DROP OFF AND STATE OFF, DROP OFF AND PICK UP AT GJ CROOKES HOSPITAL, PROCEED ON THE SAME ROAD INTO SCOTTBURGH TAXI RANK.

12.2 2209WC2209WC00053649 - UMZINTO TO GHANDINAGER

FROM UMZINTO TAXI RANK, TURN RIGHT INTO UMZINTO OLD MAIN ROAD (P197/1), TURN LEFT INTO UNNAMED ROAD TO RIVERSIDE PARK. DROP OF AND PICK UP AT THE PARKING AREA ALONG THE UNNAMED ROAD AT RIVERSIDE PARK. TURN RIGHT BACK INTO UNNAMED ROAD AND TURN LEFT INTO OLD MAIN ROAD P197/1, DROP OFF AND PICK UP AT TEMPLE ROAD TURN OFF ALONG THE SAME OLD MAIN ROAD, DROP OFF AND PICK UP AT HAZELWOOD STORE PROCEED ALONG OLD MAIN ROAD, TURN RIGHT INTO FLAMINGO ROAD LEADING TO GHANDINAGER TOWNSHIP, DROP OFF AND PICK UP AT THE INTERSECTION OF NIGHTINGALE ROAD, DROP OFF AND PICK UP AT INTERSECTION OF NIGHTINGALE AND PELICAN ROAD, TURN RIGHT INTO FALCON ROAD ROAD DROP OFF AND PICK UP AT INTERSECTION OF FALCON ROAD, DROP OFF AND PICK UP AT THE INTERSECTION OF NIGHTINGALE AND FALCON ROAD, TURN LEFT INTO NIGHTINGALE ROAD, TURN RIGHT INTO FLAMINGO ROAD, DROP OFF AND PICK UP AT THE INTERSECTION OF FALCON ROAD, DROP OFF AND PICK UP AT HAZELWOOD STORE, DROP OFF AND PICK TEMPLE ROAD PROCEED ALONG OLD MAIN ROAD P197/1 DROP OFF AND PICK UP AT TURN OFF TO RIVERSIDE PARK PROCEED ALONG THE SAME ROAD AND TURN LEFT INTO UMZINTO TAXI RANK AND DROP PASSENGERS.

12.3 2209WC2209WC00053651 - 4 LIMZINTO TO MALANGENLAREA

(FORWARD JOURNEY)

DEPART FROM THE UMZINTO TAXI RANK, TURN LEFT INTO THE UMZINTO OLD MAIN ROAD, DROP OFF AND PICK UP PASSENGERS AT STANDARD AND FIRST NATIONAL BANKS, TURN LEFT INTO ESPERANZA SEZELA ROAD, DROP AND PICK UP PASSENGERS AT UMZINTO STATION, PROCEED ALONG THE SAME ROAD, DROP AND PICK UP PASSENGERS AT UMZINTO STATION, PROCEED ALONG THE SAME ROAD, DROP AND PICK UP PASSENGERS AT DRIFT STORE, PROCEED ALONG THE SAME ROAD, DROP AND PICK UP PASSENGERS AT DRIFT STORE, PROCEED ALONG THE SAME ROAD, DROP AND PICK UP PASSENGERS AT DRIFT STORE, PROCEED ALONG THE SAME ROAD, DROP AND PICK UP PASSENGERS AT BRIEVA INTERSECTION, DROP AND PICK UP PASSENGERS AT AMAHLURI STORE (KWAHLANTI), DROP OFF AND PICK UP PASSENGERS AT BENEVA INTERSECTION, DROP AND PICK UP PASSENGERS AT MAHALURI STORE (KWAHLANTI), DROP OFF AND PICK UP PASSENGERS AT KWAJJII INTERSECTION, DROP AND PICK UP PASSENGERS AT MAHALURI STORE (KWAHLANTI), DROP OFF AND PICK UP PASSENGERS AT SHABALUA POINT, PROCEED ALONG THE SAME ROAD, DROP AND PICK UP PASSENGERS AT GLIBEN INTERSECTION, DROP OFF AND PICK UP PASSENGERS AT GLIBEN INTERSECTION, DROP OFF AND PICK UP PASSENGERS AT OLD SEZELA ROAD INTERSECTION, DROP OFF AND PICK UP PASSENGERS AT OLD SEZELA ROAD INTERSECTION, DROP OFF AND PICK UP AT INZ ON RAMP, PROCEED INTO R102 ROAD, DROP OFF AND PICK UP AT KWASHANGE LOADING ZONE, PROCEED ALONG THE SAME ROAD, DROP OFF AND PICK UP AT KWASHANGE LOADING ZONE, PROCEED ALONG THE SAME ROAD, DROP OFF AND PICK UP AT KWASHANGE LOADING ZONE, PROCEED ALONG THE SAME ROAD, DROP OFF AND PICK UP AT KWASHANGE ROAD, DROP OFF AND PICK UP AT KWASHANGEMA TURN RIGHT INTO D 13 ROAD. PROCEED ALONG THE SAME ROAD, PROCEED ALONG THE SAME ROAD, DROP OFF AND PICK UP AT KWASHANGEMA TURN RIGHT INTO D BAD ROAD. DROP OFF AND PICK UP AT KWASHANGEMA TURN RIGHT INTO D BAD ROAD. PROCEED ALONG THE SAME ROAD, PROCEED ALONG THE UNNAMED ROAD. DROP OFF AND PICK UP AT KWASHANGA PARCHARDA PAR

12.4 2209WC2209WC00053658 - UMZINTO TO DUMISA

FORWARD JOURNEY.

FROM UMZINTO TAXI RANK, TURN RIGHT INTO UMZINTO OLD MAIN, TURN LEFT INTO RIVERSIDE PARK, DROP OFF AND PICK UP PASSENGERS AT THE PARKING AREA, PROCEED TO THE UMZINTO OLD MAIN ROAD AND TURN LEFT, ALONG THE MAIN ROAD, DROP OFF AND PICK UP PASSENGERS AT TEMPLE ROAD, DROP OFF AND PICK UP PASSENGERS AT TEMPLE ROAD, DROP OFF AND PICK UP PASSENGERS AT HAZELWOOD STORE, PROCEED ALONG THE OLD MAIN ROAD, TURN LEFT INTO D153 ROAD, PROCEED ALONG THE D153 ROAD, THEN DROP OFF AND PICK UP AT KARIMS, PROCEED ALONG D153 ROAD, DROP OFF AND PICK UP AT OQALWENI, PROCEED ALONG THE D153 ROAD THEN DROP OFF AND PICK UP PASSENGERS AT MALUNGISA, DROP OFF AND PICK UP PASSENGERS AT MALUNGISA, DROP OFF AND PICK UP PASSENGERS AT MALUNGISA, DROP OFF AND PICK UP PASSENGERS AT WANTOBELA STORE, DROP OFF AND PICK UP AND WANTOBELA STORE, DROP OFF AND PICK UP AND PICK UP AT KWANTOBELA STORE, DROP OFF AND PICK UP PASSENGERS AT KWANTUBU ESIQIWINI, PROCEED ALONG THE SAME POAD. DROP AND PICK UP BASSENGERS AT WANTOBELA STORE, DROP OFF AND PICK UP DASSENGERS AT KWANTUBU ESIQIWINI, PROCEED ALONG THE SAME POAD. DROPA DROP AND PICK UP BASSENGERS AT WANDINGS. ALONG THE SAME ROAD, DROP AND PICK UP PASSENGERS AT KWADUMISA ERINGINI.

PICK UP AND DROP OFF PASSENGERS AT KWADUMISA ERINGINI, PROCEED ALONG D153 ROAD, PICK UP AND DROP AT KWAMBULU ESIQIWINI, PROCEED ALONG THE SAME ROAD, PICK UP AND DROP OFF PASSENGERS AT KWANTOBELA STORE PROCEED, PICK UP AND DROP OFF PASSENGERS AT EDIPHWINI RANK, PROCEED ALONG THE SAME ROAD, PICK UP AND DROP OFF PASSENGERS AT EDIPHWINI RANK, PROCEED ALONG THE SAME ROAD, PICK UP AND DROP OFF PASSENGERS AT KWAMAKHANYA, PROCEED PICK UP AND DROP OFF PASSENGERS AT KWAMAKHANYA, PROCEED PICK UP AND DROP OFF PASSENGERS AT KWAMAKHANYA, PROCEED PICK UP AND DROP OFF PASSENGERS AT KARIMS, PROCEED ALONG THE SAME ROAD (D153), TURN RIGHT INTO UMZINTO OLD MAIN ROAD, PICK UP AND DROP OFF PASSENGERS AT HAZELWOOD STORE, PROCEED ALONG THE SAME ROAD, PICK UP AND DROP OFF PASSENGERS AT TEMPLE ROAD, PROCEED ALONG THE OLD MAIN ROAD, TURN RIGHT INTO RIVERSIDE PARK PARKING AREA, DROP OFF AND PICK UP PASSENGERS AND RETURN INTO UMZINTO OLD MAIN ROAD, TURN LEFT INTO UMZINTO TAXI RANK.



LGKZNG18-2021-SEP **REGION: ALL**

2209WC22067A10053656 - 9. UMZINTO TO PORT SHEPSTONE

FROM UMZINTO TAXI RANK, TURN LEFT INTO OLD MAIN ROAD, TURN LEFT INTO ESPERANZA TO SEZELA ROAD, TURN RIGHT TO (N2) SOUTH BOUNDARY, TURN LEFT INTO R102, DROP OFF ONLY AT HIBBERDENE ALONG R102, DROP OFF ONLY, AT THE INTERSECTION OF R102 PAIRVIEW MISSION UMZUMBE ROAD, DROP OFF ONLY AT THE INTERSECTION OF R102 AND UMZUMBE STATION ROAD, DROP OFF MELVILLE ROAD INTERSECTION AND R102, DROP OFF ONLY AT SOUTH PORT, TURN OFF ALONG R102, DROP OFF ONLY AT THE SEA PARK ALONG R102, TURN RIGHT INTO AKIEN STREET, TURN LEFT INTO NELSON MANDELA DRIVE, TURN RIGHT INTO RYDER ROAD, PROCEED INTO THE RANK, OFFLOAD AND PICK UP.

FROM PORT SHEPSTONE TAXI RANK, INTO RYDER ROAD, TURN LEFT INTO SHEPSTONE STREET, TURN RIGHT INTO REYNOLD STREET, TURN RIGHT INTO COLLEY STREET, TURN LEFT INTO BAZLEY STREET, LEFT AGAIN INTO RIO2, TURN RIGHT AGAIN IN N2 FREEWAY NORTH BOUNDARY, TURN LEFT INTO ESPERANZA SEZELA RAOD, DROP OF AT BURTON INTERSECTION OF ESPERANZA SEZELA AND R102, DROP OFF AT KWA NYUSWA AT SHABALALA, DROP OFF AT GLIBHENI DROP OFF AT KWAJIJI JUNCTION, TURN RIGHT INTO UMZINTO OLD MAIN ROAD, TURN RIGHT INTO UMZINTO OLD MAIN ROAD, TURN RIGHT INTO UMZINTO TAXI RANK AND OFF LOAD PASSENGERS.

12.6

2209WC2209WC00053652 - UMZINTO TO KELSO
DEPART FROM UMZINTO TAXI RANK, TURN LEFT UMZINTO OLD MAIN ROAD, TURN LEFT INTO ESPERANZA SEZELA ROAD PROCEED, TURN LEFT INTO
D13 ROAD, PROCEED, TURN LEFT INTO R102, PROP OFF AND PICK UP AT SELBOURNE HOTEL GOLF CLUB, DROP AND PICK UP AT UMDONI PARK
ENTRANCE, PROCEED AT TEA GARDEN, DROP OFF AND PICK UP AT AIRES NURSERY TURN OFF, PROCEED ALONG R102, DROP OFF AND PICK UP AT
KELSO CLINIC SHELTER, PROCEED AND TURN RIGHT INTO KELSO STATION ROAD, DROP OFF AND PICK UP AT THE STATION, PROCEED ALONG THE
SAME ROAD AT HAPPY WANDERERS CARAVAN PARK CIRCLE, DROP OFF AND PICK UP PASSENGERS, TURN BACK ALONG STATION ROAD, TURN
RIGHT INTO R102, DROP OFF AND PICK UP AT ABRAMS FARM, TURN OFF, PROCEED ALONG R102, DROP OFF AND PICK UP AT ELLINGHAM ESTATE
HOLIDAY RESORT, PROCEED, DROP OFF AND PICK UP AT HALFWAY SERVICE STATION, PROCEED RIGHT INTO R612, PROCEED STRAIGHT TO PARK RYNIE STATION, DROP OFF AND PICK UP PASSENGERS

RETURN JOURNEY)

RETURN JOURNEY)
DEPART FROM PARK RYNIE STATION, TURN LEFT INTO R612, DROP OFF AND PICK UP PASSENGERS, AT PARK RYNIE SERVICE STATION, TURN LEFT
INTO R102, DROP OFF AND PICK UP PASSENGERS AT ABRAMS FARMS, PROCEED ALONG R102, DROP OFF AND PICK UP PASSENGERS AT KELSO
STATION ROAD, TURN OFF PROCEED ALONG R102, DROP OFF AND PICK UP PASSENGERS AT THE CLINIC SHELTER, DROP OFF AND PICK UP
PASSENGERS AT PENNINGTON TEA GARDENS, TURN OFF, PROCEED, TURN RIGHT INTO D13 ROAD, DROP OFF AND PICK UP PASSENGERS AT
NKOMBO POINT, PROCEED ALONG D13 ROAD, AT INTERSECTION, TURN RIGHT INTO SEZELA ESPERANZA ROAD, TURN RIGHT AGAIN INTO OLD MAIN
ROAD UMZINTO AND TURN RIGHT INTO UMZINTO TAXI RANK

12.7 2209WC2209WC00053653 - UMZINTO TO SHAYAMOYA

DEPART FROM THE UMZINTO TAXI RANK, TURN LEFT AT THE UMZINTO MAIN ROAD, TURN LEFT INTO TOWN BOARD, PROCEED TO SHAYAMOYA ALONG UMZINTO ROAD, OFF LOAD AT THE TOWNSHIP AND RETURN.

(RETURN JOURNEY)

DEPART FROM SHAYAMOYA TOWNSHIP, PICK UP AT PASSENGERS, TURN LEFT TO TOWN BOARD, OFF LOAD PASSENGERS, TURN RIGHT AND OFF LOAD AT KWIK FIT, OFF LOAD AT KISMET, OFF LOAD AT ADAMS STORE, PROCEED TO UMZINTO AND OFF LOAD AT UMZINTO TAXI RANK AND OFF LOAD PASSENGERS.

12.8 2209WC2206LS00053659 - UMZINTO TO IFAFA BEACH

FROM UMZINTO TAXI RANK TURN LEFT INTO OLD MAIN ROAD UMZINTO. FROM INTERSECTION TURN LEFT ESPERANZA SEZELA ROAD TURN RIGHT TO R102. DROP OFF OR PICK UP BURTON INTERSECTION, DROP OFF / PICK UP / DROP OFF ON PICK UP KWA MAGWAZA JUI INTERSECTION AND R102 PROCEED ALONG R102 DROP OFF OR PICK UP KWA MAHLOKOHLOKO COMPOUND, PICK UP OR DROP OFF AT INTERSECTION OF R102 AND P560 ROAD) DROP OFF OR PICK UP AT INTERSECTION P560 AND LAGOON DRIVE. TURN RIGHT INTO LAGOON DRIVE DROP OFF OR PICK UP AT INTERSECTION OF WATERWOOD HOLD AT INTERSECTION OF WATERWOOD HOLD ROP OFF OR PICK UP AT INTE

RETURN

RETURN
RETURN ALONG LAGOON DRIVE DROP OFF AND PICK UP WATERWOOD COTTAGES, DROP OFF OR PICK UP P560 LAGOON DRIVE TURN LEFT INTO P560 DROP OFF OR PICK UP AT THE INTERSECTION OF P560 AND R102 (KINGSDALE) TURN LEFT INTO R102 DROP OFF OR PICK UP AT THE BANANA FARM ENTRANCE. RETURN ALONG R102 DROP OFF AND PICK UP AT KWA MAHLOKOHLOKO COMPOUND PROCEED ALONG R102, DROP OFF OR PICK UP KWA BURTON INTERSECTION TURN LEFT TO ESPERANZA SEZELA ROAD DROP OFF AND PICK UP KWA NYUSWA, DROP OFF AND PICK UP AT DILCVINI, DROP OFF PICK UP KWA JIJ JUNCTION, DROP OFF AND PICK UP KWAHLANTI, DROP OFF AND PICK UP AT BENEVA INTERSECTION, DROP OFF AND PICK UP EXPERANZA DRIFT STORE TURN OFF DROP OFF AND PICK UP UMZINTO RAILWAY STATION, DROP OFF AT UMZINTO MOTOR GARAGE AND PICK UP TURN RIGHT TO UMZINTO OLD MAIN ROAD AT FNB DROP OFF AND PICK UP PROCEED ALONG MAIN ROAD PICK UP AND DROP OFF OR PICK UP OR DROP OFF AND PICK UP AT KISMET TRADING STORE PICK UP OR DROP OFF AT ADAMS DROP OFF, OR PICK UP AT CURRY BAR, DROP OFF OR PICK UP AT CHECKOUT PROCEED ALONG MAIN ROAD LONG MAIN ROAD TURN RIGHT INTO THE TAXI RANK. (PICK UP ARE SUBJECT TO CONDITION 3 BELOW) (PICK UP ARE SUBJECT TO CONDITION 3 BELOW)



LGKZNG18-2021-SEP

REGION: ALL

- 1) Application Number: APP0132128
- 3) Applicant: MM SHEZI ID NO. 9105205968082 Association: NOT AVAILABLE
- 5) Existing Licence Holder: NOT APPLICABLE ID NO. NOT APPLICABLE
- 7) Type of application: NEW OPERATING LICENCE
- 9) Vehicle Type: METERED TAXI
- 11) Region: UTHUKELA

- 2) Gazette Number: LGKZNG18-2021-SEP
- 4) Applicant Address: 65 AMATIKULU AVENUE NCANDU PARK NEWCASTLE 2940
- 6) Existing Licence Holder Address: NOT APPLICABLE
- 8) Operating Licence Number: NOTAVAILABLE
- 10) 1 X 0-8 (SEATED) + 0 (STANDING)
- 12.1 KZPRERC2834368 FROM 80 SCOTT STREET MALL, NEWCASTLE PARKING BAYS TO ARRANGED PICKUP POINTS WITHIN 50 KM RADIUS DIRECT AND RETURN.



LGKZNG18-2021-SEP REGION: ALL

3) Applicant: NH MTHETHWA ID NO. 8407275755089

Association: THUTHUKANI TAXI OWNERS ASSOCIATION

5) Existing Licence Holder: BP BULOSE

ID NO. 4612225489085

2) Gazette Number: LGKZNG18-2021-SEP

4) Applicant Address: P.O. BOX 33179 WATERLOO 4339

6) Existing Licence Holder Address:

PO BOX 22801 OSINDISWEBI VERULAM

4340

') Type of application: NORMAL TRANSFER

Vehicle Type: MINIBUS

8) Operating Licence Number: LGKZN1403000288

10) 1 X 15 (SEATED) + 0 (STANDING)

11) Region: GREATER NORTH

12.1

2206LS2206LS200053203 - VERULAM TO NDWEDWE COURT:
FROM POINT A IRELAND STREET TAXI RANK IN VERULAM TURNING RIGHT AT THE ROBOT TO TODD STREET, LOADING AND OFF-LOADING, PROCEED TO P98 LOADING AND OFF-LOADING TURN RIGHT TO P713 LOADING AND OFF-LOADING TURNING RIGHT TO D1515 LOADING AND OFF-LOADING, PROCEED TO NTAPHUKA PRIMARY SCHOOL POINT B, FROM NTAPHUKA PRIMARY, TURN RIGHT TO D1691, TURN RIGHT TO D1694 LOADING AND OFF-LOADING, PROCEED TO REACH NDODEMBI PRIMARY SCHOOL AND RETURN TO POINT B NTAPHUKA PRIMARY SCHOOL LOADING, AND OFF-LOADING, FROM POINT B NTAPHUKA, TURN LEFT TO D1515 LOADING AND OFF-LOADING, PROCEED TO REACH P713, TURN RIGHT LOADING AND OFF-LOADING, PROCEED THROUGH P713 TO REACH P100 NAD TURN LEFT ON P100 LOADING AND OFF-LOADING, PROCEED TO REACH POINT C NDWEDWE MAGISTRATE COURT AND RETURN ON THE SAME ROUTE LOADING AND OFF-LOADING TO REACH POINT A IRELAND STREET TAXI RANK IN VERULAM.

12.2 2206LS2206LS00053204 - VERULAM TO BUFFELSDRAAI:
FROM IRELAND STREET TAXI RANK TURN RIGHT AT THE ROBOT TO TODD STREET, LOADING AND OFF-LOADING, TURN LEFT TO OAKLANDS DRIVE
LOADING, TURN RIGHT TO WESTBROOK DRIVE, LOADING AND OFF-LOADING, PROCEED TO FIREWOOD ROAD LOADING AND OFF-LOADING, TURN
RIGHT TO REDCLIFFE DRIVE LOADING AND OFF-LOADING, TURN LEFT SPORTS WAY, RIGHT OAK DRIVE, RIGHT REDCLIFFE DRIVE LEFT TO P521
LOADING AND OFF-LOADING, PROCEED STRAIGHT TO REACH P93 AND RETURN ON THE SAME ROUTE LOADING AND OFF-LOADING TO REACH POINT

A IRELAND STREET TAXI RANK IN VERULAM.

12.3

2206LS2206LS2006LS00053206 - NGONWENI/THUBALETHU TO VERULAM:
FROM IRELAND STREET TAXI RANK IN VERULAM TURN RIGHT AT THE ROBOT TO TODD STREET, LOADING AND OFF-LOADING, PROCEED TO P98
LOADING AN OFF-LOADING PASS OSINDISWENI HOSPITAL, PROCEED PASS THUMBELA PRIMARY SCHOOL WITH P98 TURN RIGHT D33 PROCEED TO
REACH P100 AND TURN RIGHT P100 LOADING AND OFF-LOADING, PROCEED WITH P100 TO REACH THUBALETHU HIGH SCHOOL, TURN AROUND AT
THUBELETHU ON THE SAME ROUTE LOADING AND OFF-LOADING TO IRELAND STREET TAXI RANK IN VERULAM.

12.4 2206LS2206LS00053207 - VERULAM TO HAZELMERE DAM:
FROM IRELAND STREET TAXI RANK TURN LEFT AT THE ROBOT TO MOSS STREET, LOADING AND OFF-LOADING, TURN RIGHT TO SHALMAR ROAD/P79
PROCEED TO P100 LOADING AND OFF-LOADING TURN LEFT TO P530 AND PROCEED TO P239 LOADING AND OFF-LOADING UNTIL YOU REACH THE
DAMS GATE AND RETURN BACK ON THE SAME ROUTE LOADING AND OFF-LOADING TO REACH IRELAND STREET TAXI RANK.



LGKZNG18-2021-SEP

REGION: ALL

- Application Number: APP0132132
- Applicant: NL BUTHELEZI ID NO. 8110095330089
 Association: NOT AVAILABLE 3)
- Existing Licence Holder: NOT APPLICABLE ID NO. NOT APPLICABLE 5)
- Type of application: NEW OPERATING LICENCE
- 9) Vehicle Type: MOTORCAR
- 11) Region: UTHUKELA

12.1

- Gazette Number: LGKZNG18-2021-SEP 2)
- Applicant Address: P.O BOX 10186 NCANDU PARK 4) NEWCASTLE 2940
- Existing Licence Holder Address: NOT APPLICABLE 6)
- 8) Operating Licence Number: NOTAVAILABLE
- 10) 1 X 4 (SEATED) + 0 (STANDING)
- KZPRERC2834368 FROM 80 SCOTT STREET MALL, NEWCASTLE PARKING BAYS TO ARRANGED PICKUP POINTS WITHIN 50 KM RADIUS DIRECT AND RETURN.



LGKZNG18-2021-SEP

REGION: ALL Gazette Number: LGKZNG18-2021-SEP

- Application Number: APP0132134
- Applicant: NL BUTHELEZI ID NO. 8110095330089
 Association: NOT AVAILABLE 3)
- Type of application: NEW OPERATING LICENCE
- 9) Vehicle Type: MOTORCAR
- 11) Region: UTHUKELA
- Existing Licence Holder: NOT APPLICABLE ID NO. NOT APPLICABLE 5)

Operating Licence Number: NOTAVAILABLE

Existing Licence Holder Address: NOT APPLICABLE

- 10) 1 X 3 (SEATED) + 0 (STANDING)

Applicant Address: P.O BOX 10186 NCANDU PARK

NEWCASTLE 2940

KZPRERC2834368 - FROM 80 SCOTT STREET MALL, NEWCASTLE PARKING BAYS TO ARRANGED PICKUP POINTS WITHIN 50 KM RADIUS DIRECT AND RETURN. 12.1

2)

4)

6)

8)



LGKZNG18-2021-SEP

REGION: ALL

Gazette Number: LGKZNG18-2021-SEP

- Application Number: APP0132135
- Applicant: NL BUTHELEZI ID NO. 8110095330089
 Association: NOT AVAILABLE 3)
- Existing Licence Holder: NOT APPLICABLE ID NO. NOT APPLICABLE 5)
- Type of application: NEW OPERATING LICENCE
- 9) Vehicle Type: METERED TAXI
- 11) Region: UTHUKELA
- 10) 1 X 0-8 (SEATED) + 0 (STANDING)

Existing Licence Holder Address: NOT APPLICABLE

Operating Licence Number: NOTAVAILABLE

Applicant Address: P.O BOX 10186 NCANDU PARK

NEWCASTLE 2940

- KZPRERC2834368 FROM 80 SCOTT STREET MALL, NEWCASTLE PARKING BAYS TO ARRANGED PICKUP POINTS WITHIN 50 KM RADIUS DIRECT AND RETURN. 12.1

2)

4)

6)

8)



LGKZNG19-2021-SEP **REGION: ALL**

- Application Number: APP0110984
- Applicant: TT MLUNGWANA ID NO. 7301015441087 Association: RICHARDS BAY TAXI ASSOCIATION 3)

- **Existing Licence Holder:** NOT APPLICABLE **ID NO.** NOT APPLICABLE 5)
- Type of application: ADD AUTHORISATIONS/ROUTES 7)
- Vehicle Type: MINIBUS 9)

- 11) Region: UTHUNGULU

- 2) Gazette Number: LGKZNG19-2021-SEP
- **Applicant Address:** P O BOX 70991 RICHARDS BAY 4) 3900
- **Existing Licence Holder Address:** NOT APPLICABLE 6)
- Operating Licence Number: LGKZN0703001358 8)
- 1 X 15 (SEATED) + 0 (STANDING) 10)
- KZPRERC2798451 RICHARDS BAY TO JOHANNESBURG CBD FROM RICHARDS BAY TAXI RANK ENTER KRUGER RAND AND ON THE ROBOT TURN LEFT JOINING BULLION BOULEVARD AND TURN LEFT JOINING NORTH CENTRAL ARTERIAL AND PROCEED OVER THE BRIDGE TURN RIGHT ENTER N2 PROCEED PASS PONGOLA PROCEED ON N2 PASS PIET RETIEF TO ERMELO ON VOORTREKKER STREET ON THE ROBOT SPRINGS N17 TURN RIGHT VYFDELAAN R29 TURN RIGHT R51 PAUL KRUGER HOOFWEGM TURN LEFT TO BENONI R29 TURN LEFT TO VOORTREKKER STRAIGHT BENONI TAXI RANK, TO PLANTATION STREET M2, TURN LEFT TO RISSIK TURN RIGHT DEVILLERS TO PARK CITY IN JOHANNESBURG OR TURN LEFT JOEXLOVO, TURN LEFT WOLMME AND TURN LEFT HARRISSON TO DEVILLERS TO PARK CITY TAXI RANK IN JOHANNESBURG AND RETURN. 12.1



LGKZNG19-2021-SEP REGION: ALL

1)	Application Number: APP0118414	2)	Gazette Number: LGKZNG19-2021-SEP		
3)	Applicant: MJ VILAKAZI ID NO. 641225487085 Association: THUTHUKANIMATHULI TAXI ASSOCIATION	4)	Applicant Address: 24430 ISIPINGO 4110		
5)	Existing Licence Holder: NOT APPLICABLE ID NO. NOT APPLICABLE	6)	Existing Licence Holder Address: NOT APPLICABLE		
7)	Type of application: ADD AUTHORISATIONS/ROUTES	8)	Operating Licence Number: LGKZN1103000031		
9)	Vehicle Type: MINIBUS	10)	1 X 15 (SEATED) + 0 (STANDING)		
11)	Region: NINGIZMU 1				
12.1	KZPRERC2842159 - MAGABHENI TO ISIPINGO (AMENDED ROUTE) FROM MAGABHENI SIDIYA TAXI RANK TURN RIGHT TO NYONIKAYIPHUMULI ROAD PICK UP PASSENGERS TO D1072 PICK UP PASSENGERS, TURN LEFT TO A727 PICK UP PASSENGERS, TO D981 NEW ROAD P728 TURN RIGHT TO ETSHENI, TO UMNINI PICK UP PASSENGERS, TURN LEFT TO P197 PICK AND DROP PASSENGERS, TURN RIGHT TO 578, TURN LEFT TO N2 NORTHBOUND TO JOINER ROAD BECOMING JEFFELS ROAD, RIGHT TO OLD MAIN ROAD, LEFT TO INWABI ROAD, LEFT TO THOMAS LANE TO ISIPINGO TAXI RANK, AND RETURN ON THE SAME ROUTE.				
12.2	KZPRERC2842208 - MAGABHENI TO DURBAN (ALTERNATIVE ROUTE) FROM MAGABHENI TAXI RANK, RIGHT TO SIDIYA HIGHWAY, PICK AND PASSENGERS, IN THE TOWNSHIP, LEFT TO P197, PICK UP PASSENGERS, RIGHT TO P197 PICK UP PASSENGERS, LEFT TO R102, AT EMAKETHE EBOMVU DROP OFF ONLY, LEFT TO P578 DROP OFF ONLY, RIGHT TO N2, LEFT TO M4 INKOSI ALBERT LUTHULI HIGHWAY TO BROOKE STREET RANK 68A, AND RETURN ON THE SAME ROUTE.				
12.3	KZPRERC2842257 - MAGABHENI TO UMKOMAAS (AMENDED ROUTE) FOM MAGABHENI TAXI RANK RIGHT TO SIDIYA HIGHWAY, PICK PASSENGERS ALONG TOWNSHIP, RIGHT TO P197, PICK UP PASSENGERS, LEFT TO P541, LEFT TO P78 SHEPSTONE ROAD, TO MCLEAN ROAD, STRAIGHT TO UMKOMAAS RAILWAY STATION TAXI RANK, AND RETURN ON THE SAME ROUTE.				
12.4	KZPRERC2842306 - MAGABHENI TO WINKELSPRUIT FROM MAGABHENI TAXI RANK RIGHT TO SIDIYA HIGHWAY PICK AND DROP ALONG THE TOWNSHIP TURN RIGHT TO P197, PICK UP PASSENGERS LEFT TO D300, PICK AND DROP PASSENGERS, LEFT TO A468 PICK UP PASSENGERS, LEFT TO A465, PICK UP PASSENGERS, RIGHT TO P197, PICK UP PASSENGERS, RIGHT TO P578 LEFT TO R102, TO WINKELSPRUIT TAXI RANK AND RETURN ON THE SAME ROUTE.				
12.5	KZPRERC2842355 - MAGABHENI TO AMANZIMTOTI FROM MAGABHENI TAXI RANK TURN RIGHT TO SIDIYA HIGHWAY PICK AND DROP ALONG THE TOWNSHIP, TURN RIGHT TO P197, PICK UP PASSENGERS, TURN LEFT TO D300 TO ELLEN, EMAPAYIPINI TO IFRACOM RAILWAY STATION, TURN LEFT TO R102, DROP OFF ONLY, TURN TO P97 TURN RIGHT TO P197 RIGHT TO P578, DROP OFF ONLY LEFT TO N2 FREEWAY, TURN RIGHT TO ADAMS ROAD TO AMANZIMTOTI TAXI RANK. AND RETURN ON THE SAME ROUTE.				
12.6	KZPRERC2842404 - MAGABHENI TO ROSENEATH FROM MAGABHENI SIDIYA HIGHWAY TAXI RANK TURN RIGHT TO NYONIKAYIPHUMULI PICK PASSENGERS ALONG THE TOWNSHIP, TURN RIGHT TO P197 PICK AND DROP PASSENGERS, LEFT TO CALENDULA DRIVE STRAIGHT TO SPAR TAXI RANK, AND RETURN ON THE SAME ROUTE.				
12.7	KZPRERC2842453 - MAGABHENI TO SCOTTBURGH FROM MAGABHENI SIDIYA HIGHWAY TAXI RANK PICK UP PASSENGERS ALONG THE TOWNSHIP TURN LEFT TO D300 PICK AND DROP PASSENGERS ELLEN, MAPAYIPINI TO IFRACOM RAILWAY STATION RIGHT TO R102, LEFT TO SCOTT STREET, RIGHT TO AIRTH STREET, LEFT TO ERSKIEN STREET RIGHT TO ELLEN STREET TO GJ CROOKS HOSPITAL DROP OFF PASSENGERS AND STRAIGHT TO SCOTTBURGH TAXI RANK, AND RETURN ON THE SAME ROUTE.				
12.8	KZPRERC2842502 - MAGABHENI TO GALLERIA FROM MAGABHENI TAXI RANK TURN LEFT TO SIDIYA HIGHWAY TURN LEFT LO L723 PICK UP PASSENGERS TO P728 PICK UP PASSENGERS TURN LEFT TO P197 PICK UP PASSENGERS, RIGHT TO P578 TURN LEFT TO N2 AND PROCEED ALONG FREEWAY AND OFF RAMP TO ADAMS ROAD AND TURN RIGHT TO GALLERIA TAXI RANK AND RETURN ALONG THE SAME ROUTE.				



LGKZNG19-2021-SEP REGION: ALL

1) Application Number: APP0122441

3) Applicant: MP KHANYILE ID NO. 6005145863083

Association: NTUZUMA A&B TAXI OWNERS ASSOCIATION

5) Existing Licence Holder: NOT APPLICABLE ID NO. NOT APPLICABLE

7) Type of application: ADD AUTHORISATIONS/ROUTES

9) Vehicle Type: MINIBUS

11) Region: GREATER NORTH

2) Gazette Number: LGKZNG19-2021-SEP

4) Applicant Address: P.O. BOX156 NKANDLA 3855

6) Existing Licence Holder Address: NOT APPLICABLE

8) Operating Licence Number: LGKZN1403001618

10) 1 X 15 (SEATED) + 0 (STANDING)

12.1 KZPRERC2756213 - NTUZUMA TO KWAMASHU

FROM NTINI TAXI STOP PROCEED TO NTUZUMA BUS DEPOT AND RETURN AT THE DEPORT TURN LEFT TO INKASA ROAD, PICK UP PASSENGERS, TURN LEFT TOIMPANGELE ROAD, RIGHT TO BHEJANE ROAD, RIGHT TO MPISI ROAD, RIGHT TO ROAD 106341, RIGHT TO ROAD 106291, PICK UP PASSENGERS, RIGHT TO ROAD 1064291, PICK UP PASSENGERS, RIGHT TO ROAD 106541, LEFT TO TO MPIS ROAD, PROCEED ALONG MPISI ROAD, LEFT TO NTUZUMA MAIN, LEFT TO DUMISANI MAKHAYE DRIVE (MR577), LEFT TO INANDA ROAD, INTO MALANDELA ROAD AND PROCEED TO KWAMASHU TAXI RANK. AND RETURN ON THE SAME ROUTE.

12.2 KZPRERC2756066 - NTUZUMA TO PINETOWN

FROM NTINI TAXI STOP ALONG INGCEBO DRIVE, PICK UP PASSENGERS, UNTIL ODAKENI STORE PICK UP PASSENGERS, RIGHT TO KHANGELA STREET, PICK UP PASSENGERTS, PASS PHIKISWAYO SCHOL, PICK UP PASSENGERS, INTO MNYAMATHI DRIVE, PICK UP PASSENGERS, INTO ROAD 106453, PICKING UP PASSENGERS, LEFT TO ROAD 11004, PICK UP PASSENGERS, LEFT TO NODWENGU STREET, PICK UP PASSENGERS, INTO NTUZUMA MAIN ROAD, RIGHT TO BEHARIES, PICK UP PASSENGERS INTO KHANGELA STREET AT PHOLANI STOP RETURN BACK TO NODWENGU STREET PICK UP PASSENGERS, LEFT TO KHANGELA STREET, RIGHT TO NTUZUMA MAIN ROAD, LEFT TO ROAD 108296 RETURN ALONG ROAD 108296, RIGHT TO NTUZUMA MAIN ROAD, RIGHT TO ADAUMISANE MAKHAYE DRIVE, (MR577)PROCEED DUMISANI MAKHAYE DRIVE INTODINKELMAN ROAD INTO OTTO VOLEK, RIGHT TO SHEPSTONE ROAD, RIGHT TO CROMPTON STREET, RIGHT TO OLD MAIN ROAD, LEFT TO MOODIE STREET, RIGHT TO HILL STREET TAXI RANK AND RETURN ON THE SAME ROUTE.

12.3 KZPRERC2756164 - NTUZUMA TO UMHLANGA ROCKS
FROM NTINI TAXI STOP ALONG INGCEBO DRIVE, PICK UP PASSENGERS, UNTIL ODAKENI STORE PICK UP PASSENGERS, RIGHT TO KHANGELA
STREET, PICK UP PASSENGERTS, PASS PHIKISWAYO SCHOL, PICK UP PASSENGERS, INTO MNYAMATHI DRIVE, PICK UP PASSENGERS, INTO ROAD
106453, PICKING UP PASSENGERS, LEFT TO ROAD110009, PICK UP PASSENGERS, LEFT TO ROAD 11004, PICK UP PASSENGERS, LEFT TO NODWENGU
STREET, PICK UP PASSENGERS, LEFT TO ROAD110009, PICK UP PASSENGERS, LEFT TO ROAD 11004, PICK UP PASSENGERS, LEFT TO NODWENGU
STREET, PICK UP PASSENGERS, INTO MAIN ROAD, RIGHT TO BEHARIES, PICK UP PASSENGERS INTO KHANGELA STREET AT PHOLANI
STOPRETURN BSCK TO NODWENGU STREET PICK UP PASSENGERS, LEFT TO KHANGELA STREET, RIGHT TO NTUZUMA MAIN ROAD, LEFT TO DUMISANI MAKHAYE DRIVE, RIGHT TO M21, INTO NORTH COAST
ROAD, RIGHT NTO RIGHT TO BLACKBURN ROAD, LEFT TO UMHLANGA ROCKS DRIVE, PROCEED ALONG UMHLANGA ROCKS DRIVE, PROCEED AND TURN LEFT TO UMHLANGA TAXI RANK. AND RETURN ON THE SAME ROUTE.

12.4 KZPRERC2756115 - NTUZUMA TO PHOENIX INDUSTRIAL PARK

FROM NTINI TAXI STOP PROCEED TO NTUZUMA BUS DEPOT AND RETURN AT THE DEPORT TURN RIGHT TO ROAD 106487 PICK UP PASSENGERS, LEFT TO ROAD106585 PICK UP PASSENGERS LEFT TO INGCEBO DRIVE PICK UP PASSENGERS, RIGHT TO MQHAWE ROAD, PICK UP PASSENGERS, RIGHT TO IMPANGELE ROAD, LEFT TO INKASA ROAD, PICK UP PASSENGERS, LEFT TO IMPANGELE ROAD, LEFT TO MALANDELA ROAD, INTO HUSLETT ROAD, RIGHT TO ABARDARE DRIVE, LEFT TO PHOENIX HIGHWAY, RIGHT TO PHATHERNON STREET, LEFT TO PANDORA STREET AND RETURN TO NTUZUMA ON THE SAME ROUTE.



LGKZNG19-2021-SEP REGION: ALL

1) Application Number: APP0122538

3) Applicant: SP SITHOLE ID NO. 5603140857083

Association: KWAMNYANDU TAXI OWNERS ASSOCIATION

5) Existing Licence Holder: NOT APPLICABLE ID NO. NOT APPLICABLE

7) Type of application: NEW OPERATING LICENCE

9) Vehicle Type: MINIBUS

11) Region: NINGIZMU 2

2) Gazette Number: LGKZNG19-2021-SEP

4) Applicant Address: B480 B480 UMLAZI 4031

6) Existing Licence Holder Address: NOT APPLICABLE

8) Operating Licence Number: NOTAVAILABLE

10) 1 X 15 (SEATED) + 0 (STANDING)

12.1 2206QB21004R00049765 - UMLAZI SECTION Z TO DURBAN METRO
FROM Z RANK, JOIN SPINAL ROAD, TURN RIGHT INTO SIMELNANE ROAD, TURN RIGHT INTO DINIZULU GROVE, TURN RIGHT INTO BHUBESI PLACE AA,
TURN RIGHT INTO NGWENYA GROVE, TURN RIGHT INTO BOYI SIMELANE AVENUE, LEFT INTO MUGABE ROAD, LEFT INTO SOUTH SPINAL ROAD AND
PROCEED AS PER ROUTE 5.

12.2 2206QB21004R00049766 - UMLAZI SECTION Z TO DURBAN METRO

FROM Z RANK, JOIN SOUTH SPINAL ROAD, TURN RIGHT INTO CHICAGO CRESCENT AA AND RETURN RIGHT INTO SOUTH SPINAL ROAD TO CC SECTION, SOUTH SPINAL ROAD, TURN INTO BHAMBATHA STREET, TURN INTO SHAKA CIRCLE (BB). TURN RIGHT INTO BHAMBATHA STREET, TURN LEFT INTO JEQE LN, TURN RIGHT INTO MAFUKUZELA STREET, TURN LEFT INTO MSQHOBOZA CRESCENT, TURN LEFT INTO MNYANDU ROAD, TURN RIGHT INTO NANDI ROAD, LEFT INTO MAFUKUZELA STREET, RIGHT INTO JEQE LN, LEFT INTO SOUTH SPINAL ROAD AND PROCEED AND PROCEED AS PER ROUTE 5.

12.3 2206QB21004R00049767 - UMLAZI SECTION Z TO DURBAN METRO

FROM Z RANK JOIN ROAD 2403 TO PHASE 4.5.6.7.8, LEFT INTO ROAD 2456 INTO ROAD 2474 AND RETURN ALONG ROAD 2456, RIGHT INTO ROAD 2403, RIGHT INTO 107159, RIGHT INTO SOUTH SPINAL ROAD, TURN INTO (MR60), UMBUMBULU ROAD TO Y SECTION PHILANI AREA AND RETURN, TURN LEFT INTO MR60, RIGHT INTO ROAD 2103 U SECTION, TURN LEFT INTO ROAD 2108, RIGHT INTO MAYIBUYE DRIVE, TURN LEFT INTO GUM TREE CRESCENT, JOIN MAYIBUYE DRIVE AND PROCEED AS PER ROUTE 5.

12.4 2206QB21004R00049768 - UMLAZI SECTION Z TO DURBAN METRO

FROM Z RANK JOIN MKHIWANE STREET, LEFT INTO MAYIBUYE DRIVE, TURN RIGHT INTO ROAD 1603, TURN RIGHT INTO UMDLEBE ROAD, RIGHT INTO BANANA ROAD, LEFT JOIN UMDLEBE ROAD, RIGHT INTO ROAD 1603 INTO ROAD 1703, 1702, UNIT 17, TURN RIGHT, JOIN MANGOSUTHU HIGHWAY AND PROCEED AS PER ROUTE 5.

12.5 2206QB21004R00049769 - UMLAZI SECTION Z TO DURBAN METRO

5.1. FROM Z RANK, JOIN SOUTH SPINAL ROAD, LEFT INTO ROAD 2631 INTO KING SENZANGAKHONA CLOSE AND RETURN RIGHT INTO SOUTH SPINAL ROAD, TURN RIGHT INTO ROAD 2403, INTO MAYIBUYE STREET, TURN LEFT INTO PHAMBILI ROAD, P SECTION, TURN RIGHT INTO MAYIBUYE DRIVE, TURN LEFT INTO ROAD 421 AND JOIN MANGOSUTHU HIGHWAY, V ROBOT, PASS EZIMBUZINI, PASS MSHIYENI HOSPITAL, PASS REUNION, JOIN M30, JOIN M4 FREEWAY TO DURBAN INTO WEST STREET TO POINT ROAD, TURN LEFT INTO FIELD STREET, TURN LEFT INTO PINE STREET, ALONG KINGSGATE TO MARKET, TO RANK 101/50 AND RETURN ALONG THE SAME ROUTE IN REVERSE.

5.2. FROM Z RANK JOIN MKHIWANE STREET, LEFT INTOMAYIBUYE DRIVE, TURN RIGHT INTO ROAD 1603, INTOEPHRAIM MDALA INTO MAPHUMULO ROAD, RIGHT INTOMANGOSUTHU HIGHWAY TO SOUTH COAST ROAD PASS WEMA, MOBENI, CLAIRWOOD, LEFT INTO EDWIN SWALES VCDRIVE RIGHT INTO SARNIA ROAD, INTO UMBILO ROAD, RIGHTINTO BEREA ROAD, LEFT INTO WARWICK AVENUE, RIGHT INTO ALICE STREET, RIGHT INTO MARKET ROAD AND PROCEED TO MARKET RANK 101/50, AND RETURN.

5.3. FROM MANGOSUTHU HIGHWAY, RIGHT INTO ROAD NO.12 AND PROCEED TURNING LEFT INTO EZIMBUZINI TAXI RANK OR PROCEED JOINING OLD SOUTH COAST ROAD, RIGHT INTO SOUTH COAST ROAD, PROCEED TO JOIN M4 INKOSI ALBERTLUTHULI FREEWAY AND PROCEED TO RANK 101/50.

5.4. FROM MANGOSUTHU HIGHWAY TURN LEFT INTO OFF RAMP "TO MSHIYENI HOSPITAL AND TURNING LEFT INTO AN ONRAMP TO MANGOSUTHU HIGHWAY INTO SOUTH COAST ROAD AND PROCEED TO THE M4 (INKOSI ALBERT LUTHULI FREEWAY). LEFT INTO MOORE ROAD OFF RAMP INTO WARWICK AVENUE, RIGHT INTO ALICE STREET, RIGHT INTO MARKET ROAD AND PROCEED TO RANK 101/50 ON MARKET ROAD.

ALTERNATIVE

5.5. FROM M4 RIGHT INTO WEST STREET INTO POINT ROAD, RIGHT "INTO BAY TERRACE, RIGHT INTO STANGER STREET, LEFT INTO ORDNANCE ROAD, INTO LEOPARD STREET, INTO WARWICK AVENUE, RIGHT INTO ALICE STREET, RIGHT INTO MARKET ROAD AND PROCEED TO RANK 101/50 ON MARKET ROAD AND RETURN SUBSTANTIALLY ALONG THE SAME ROUTE IN REVERSE.

5.6. FROM M4 LEFT INTO MOORE ROAD OFF RAMP INTO WARWICK "AVENUE, RIGHT INTO ALICE STREET, RIGHT INTO GREYSTREET, RIGHT INTO QUEEN STREET AND PROCEED TO RANK ON QUEEN OUTSIDE THE CATHEDRAL, RANK 101 AND RETURN SUBSTANTIALLY ALONG THE SAME ROUTE IN REVERSE.



LGKZNG19-2021-SEP REGION: ALL

1)	Application Number: APP0123733	2)	Gazette Number: LGKZNG19-2021-SEP
3)	Applicant: ME SHABALALA ID NO. 5408045676087 Association: CLERMONT AND KWADABEKA TAXI OWNERS ASS.	4)	Applicant Address: P O BOX 573 CLERNAVILLE
5)	Existing Licence Holder: NOT APPLICABLE ID NO. NOT APPLICABLE	6)	3602 Existing Licence Holder Address: NOT APPLICABLE
7)	Type of application: ADD AUTHORISATIONS/ROUTES	8)	Operating Licence Number: LGKZN1503001696
9)	Vehicle Type: MINIBUS	10)	1 X 15 (SEATED) + 0 (STANDING)
11)	Region: DURBAN WEST		
12.1	KZPRERC2841816 - KWADABEKA F AND SUB 16 TO PINETOWN FROM SUB 16 TAXI RANK INTO LWANDLE DRIVE TURN RIGHT INTO KHULUL TURN RIGHT INTO QASHAN KHUZWAYO ROAD, TURN RIGHT INTO CROPMT JOIN MOODIE STREET, TURN RIGHT INTO DINKELMAN ROAD TURN LEFT IN USING KHULULEKA DRIVE AND TURN LEFT TO LWANDLE DRIVE AND PROC LWANDLE DRIVE AND PROCEED TO KWADABEKA SUB 16 AND SUB 5 DROP	ON STRE TO 1ST A EED TO I	EET, TURN RIGHT INTO UNION LANE, TURN INTO GLENUGIE ROÁD AVENUE LEFT INTO ZAZI ROAD AND PROCEED TO KWADABEKA KWADABEKA USING KHULULEKA DRIVE AND TURN LEFT TO
12.2	KZPRERC2841865 - KWADABEKA SUB 5 TO PINETOWN FROM MZIWAMANDLA STREET INTO 200780 STREET TURN LEFT INTO WYB. KHULULEKA DRIVE AND RIGHT INTO ZAZI ROAD, TURN RIGHT INTO 3RD AV ROAD, TURN RIGHT INTO CROMPTON STREET, TURN RIGHT INTO UNION LIPASSENGERS USING THE SAME ROUTE.	ENUE JC	DIN DINKELMAN ROAD, TURN RIGHT INTO QASHANA KHUZWAYO
12.3	KZPRERC2841914 - CLERMONT TO DURBAN FROM CLERMONT TAXI RANK TURN RIGHT ZAZI ROAD, TURN RIGHT INTO C ALONG THE ROUTE, LEFT TURN INTO KING CETSHWAYO HIGHWAY (M13) L PASSING AND DROPPING OFF PROCEED TO JOHANEES NKOSI STREET PR ALONG NS FREEWAY TURN LEFT INTO BERNARD CLOSE AND TURN RIGHT TERACE AND RIGHT INTO ROGER SISHI PROCEED TO POSSELT STREET AI INTO CLERMONT TAXI RANK DROP OFF AND PICK UP PASSENGERS AND R	EFT JOIN OCEED T INTO KIN ND RIGH	IT DÙRBÁN WEST BOUND, PROCEED KING DINIZULU ROAD TO DAVID WEDSTER STEER INTO CANNOGATE RANK AND RETURN IG CETSHWAYO HIGHWAY AND TURN LEFT INTO BUCKINGHAM T INTO CLERMONT ROAD TURN LEFT TO ZAZI ROAD AND LEFT



LGKZNG19-2021-SEP

REGION: ALL

Application Number: APP0125621 1)

Applicant: M ZUNGU ID NO. 6211205431080 3)

Association: SINAMUVA TAXI ASSOCIATION

Existing Licence Holder: NOT APPLICABLE **ID NO.** NOT APPLICABLE 5)

Type of application: ADD AUTHORISATIONS/ROUTES 7)

Vehicle Type: MINIBUS 9)

11) Region: GREATER NORTH

Gazette Number: LGKZNG19-2021-SEP 2)

Applicant Address: 4) D1934 KWAMASHU KWAMASHU 4360

Existing Licence Holder Address: NOT APPLICABLE 6)

8) Operating Licence Number: LGKZN1403001849

1 X 15 (SEATED) + 0 (STANDING) 10)

12.1

KZPRERC2741758 - FORWARD JOURNEY
FROM KWAMASHU HOSTEL TO MUSA ROAD RIGHT TO NTOKOZO ROAD, PICK UP PASSENGERS, RIGHT TO JABULA ROAD, PICK UP PASSENGERS,
RIGHT TO BANTUBANHLE ROAD, PICK UP PASSENGERS, LEFT TO SIVUMELWANO ROAD, PICK UP PASSENGER INTO XOLANI ROAD, PICK UP
PASSENGERS, INTO MUSA ROAD, PICK UP PASSENGERS, RIGHT TO MALANDELA ROAD, PICK UP PASSENGERS, INTO M25, PICK UP PASSENGERS,
OFF-RAMP TO BHEJANE ROAD, RIGHT TO NKUNZANA ROAD, TO BRIDGE CITY TAXI RANK.

RETURN JOURNEY

FROM BRIDGE CITY TAXI RANK TO NKUNZANA ROAD, LEFT TO BHEJANE, INTO BRIDGE CITY BOULEVARD, RIGHT TO TORVALLE, RIGHT TO MALANDELA ROAD, LEFT TO MUSA ROAD, TO KWAMASHU TAXI RANK.

ALTERNATIVE ROUTE

ACLEMANTAL HOUTE
FROM KWAMASHU TAXI RANK TO MUSA ROAD, PICK UP PASSENGERS, INTO MALANDELA ROAD, PICK PASSENGERS, RIGHT TO HUNSLETT, PICK UP
PASSENGERS, LEFT TO MARUBI NOGANGA WAY, PICK UP PASSENGERS, LEFT TO NOMASWAZI, PICK UP PASSENGERS, RIGHT TO HEIRESSES, PICK
UP PASSENGERS, LEFT TO MALANDELA ROAD, PICK UP PASSENGERS, RIGHT TO MOZE, OFF-RAMP TO NTUZUMA ACCESS, RIGHT TO BOULEVARD,
RIGHT TO NKUNZANA ROAD, LEFT TO BRIDGE CITY TAXI RANK AND RETURN ON THE SAME ROUTE.



LGKZNG19-2021-SEP

REGION: ALL

Application Number: APP0127232 1)

Applicant: MP KHANYILE 3) ID NO. 5008135294088

Association: MAPHUMULO TAXI OWNERS ASSOCAITION

Existing Licence Holder: NOT APPLICABLE **ID NO.** NOT APPLICABLE 5)

Type of application: NEW OPERATING LICENCE 7)

Vehicle Type: MINIBUS TAXI 9)

Region: ILEMBE 11)

Gazette Number: LGKZNG19-2021-SEP 2)

Applicant Address: 4) P O BOX 627 KWADUKUZA 4450

Existing Licence Holder Address: 6) NOT APPLICABLE

Operating Licence Number: 1351726 8) 1 X 9-16 (SEATED) + 0 (STANDING) 10)

REGION: ILEMBE

KZPRERC2804478 - MAPHUMULO TO STANGER
FROM MAPHUMULO TAXI RANK ALONG D893 AND PROCEED WITH D893 TURN LEFT TO JOIN R74 TO GREYTOWN, TURN LEFT TO D379, PROCEED TO THULIMI PRIMARY TO LOAD AND OFFLOAD PASSENGERS, PROCEED TO NYONEBOVU AND TURN BACK USING D379 PICK AND DROP AT THULIMI STORE, PROCEED AND TURN RIGHT TO JOIN R74, TURN RIGHT TO SILVERSTREAM STORE TO PICK AND DROP PASSENGERS AND TURN BACK TO R74, PROCEED AND TURN RIGHT D1541 (KWAMKHOSA) PICK AND DROP AT PHEZUKOMKHONO SCHOOL AND BACK WITH D1541 CROSS R74 AND JOIN D1527, PROCEED AND PICK AND DROP AT MENYEZWAYO SCHOOL, PROCEED TO PICK AND DROP AT IMPANGELE SCHOOL AND TURN BACK USING D1527 THEN TURN RIGHT AT KWA MXHOSA TO JOIN R74, PROCEED AND TURN LEFT TO D1540, PROCEED AND PICK AND DROP AT EMTHOMBENI SCHOOL, PROCEED TO TO NHLOKOZI HIGH SCHOOL TO PICK AND DROP AND RETURN WITH D1540 AND TURN LEFT TO R74, PROCEED TURN RIGHT TO TO TS28, PROCEED AND TURN BACK ATO CHENI PRIMARY SCHOOL PICK AND DROP AND RETURN BACK USING D1528 AND TURN RIGHT TO D1528, PROCEED AND TURN BACK ATO CHENI PRIMARY SCHOOL PICK AND DROP AND RETURN BACK USING D1528 AND TURN RIGHT TO PICK AND DROP AT UMA SCHOOL AND RETURN BACK TO JOIN D1528 AND TURN RIGHT TO PICK AND DROP AT UMA SCHOOL AND RETURN BACK TO JOIN D1528 AND TURN RIGHT TO PICK AND DROP AT UMA SCHOOL AND RETURN BACK TO JOIN D1528 AND TURN RIGHT TO PICK AND DROP AT UMA SCHOOL PROCEED AND TURN LEFT TO D1540 AND TURN BACK AND TURN LEFT TO PICK AND DROP AT UMA SCHOOL AND RETURN BACK TO JOIN D1528 AND TURN RIGHT TO JOIN D1528 AND TURN LEFT TO D1528 AND TURN LEFT TO D1528 AND TURN LEFT TO PICK AND DROP AT SIKLUSHWANENI STORE, PICK UP A TWANDAM SCHOOL AND TURN LEFT TO JOIN D1528, PROCEED AND TURN RIGHT TO JOIN R74, PROCEED AND TURN AND TURN TO JOIN KING SHAKA, TURN LEFT TO GLEDOW MILL ROAD AND RIGHT TO BALCOMB STREET AND TURN RIGHT TO STANGER TAXI RANK TO DROP AND PICK PASSENGERS AND RETURN TO MAPHUMULO.

12.2

KZPRERC2804527 - MAPHUMULO TO STANGER
MAPHUMULO TAXI RANK ALONG TURN LEFT TO D983, THEN TURN RIGHT TO P711, PROCEED AND TURN RIGHT TO D1527, PROCEED PICK AND DROP
AT SIPHAMANDLA SCHOOL, PROCEED TO PICK AND DROP AT HLIMBITHWA SCHOOL AND TURN BACK USING D1527, PROCEED AND TURN LEFT TO
JOIN P711, PROCEED AND TURN LEFT TO JOIN D893, TURN RIGHT TO PICK AND DROP AT MAPHUMULO TAXI RANK, TURN BACK AND TURN LEFT OR
RIGHT WITH D893, PROCEED AND TURN RIGHT TO JOIN R74, PROCEED AND TURN TO JOIN KING SHAKA TURN LEFT TO GLEDOW MILL ROAD AND
RIGHT TO BALCOMB STREET AND TURN RIGHT TO STANGER TAXI RANK TO DROP AND PICK PASSENGERS AND RETURN TO MAPHUMULO.

12.3

KZPRERC2804576 - MAPHUMULO TO STANGER
MAPHUMULO TAXI RANK TURN LEFT, PROCEED WITH D893 AND TURN RIGHT TO JOIN P711, PROCEED AND TURN RIGHT TO JOIN P549, PROCEED TO SITHUNDU SCHOOL TO PICK AND DROP AND TURN BACK USING THE SAME ROAD AND TURN LEFT D1632, PROCEED AND PICK AND DROP PASSENGERS AND TURN BACK USING THE SAME ROAD, TURN LEFT TO JOIN P711, PROCEED TO PICK PASSENGERS AT DLAKATHI ALONG P711, TURN BACK AND PROCEED THEN TURN LEFT TO D893, PROCEED AND TURN LEFT TO R74, PROCEED AND TURN TO JOIN TO KING SHAKA, TURN LEFT TO GLEDOW MILL ROAD AND RIGHT TO BALCOMB STREET AND TURN RIGHT TO STANGER TAXI RANK TO DROP AND PICK PASSENGERS AND RETURN TO MAPHUMULO.

12.4 KZPRERC2804625 - MAPHUMULO TO STANGER

KZPRERC2804825 - MAPHUMULO TO STANGER
FROM MAPHUMULO TO STANGER
FROM MAPHUMULO TAXI RANK ALONG D893 AND PROCEED WITH D893, TURN LEFT TO JOIN R74 TO GREYTOWN PASS KRANSKOP INTERSECTION,
PROCEED AND TURN LEFT AND TURN RIGHT, PROCEED TO MATIMATOLO AND PICK UP AT BUSANE HIGH SCHOOL, PROCEED PASS MATIMATOLO
PRIMARY, PROCEED WITH P549 (MATIMATOLO ROAD) VIKINDLALA VILLAGE PICK UP AT SITHUNDU, PROCEED AND TURN RIGHT THE P711, TURN
RIGHT CROSS MVOTI RIVER, PICK UP ON D980 ZAMANTUNGWA TRADING STORE, HLALAKAHLE SCHOOL ZAKHELE, TURN LEFT TO ESIDUMBINI
SCHOOL PICK AND DROP AND TURN BACK PROCEED AND TURN RIGHT TO JOIN D890, PROCEED AND TURN RIGHT AND PICK UP AT MVOZANE
SCHOOL THEN BACK AND PROCEED ON THE ROAD AND TURN RIGHT JOIN D1530, PROCEED AND TURN RIGHT TO JOIN D1531, PROCEED AND TURN
RIGHT USING D1531 TO PICK AND DROP AT MUSHANE, PROCEED AND TURN LEFT TO JOIN P711, PICK AND DROP AT MTHANDENI, PROCEED AND
PICK UP AT KWA GANI, PROCEED WITH P711 PASS GLENDALE DISTILLERY AND TURN LEFT TO JOIN P104, PROCEED AND PICK AND DROP AT
MKHAMBENI AND PROCEED AND TURN RIGHT TO R74 AND PROCEED AND TURN TO JOIN KING SHAKA, TURN LEFT TO GLEDOW MILL ROAD AND
RIGHT TO BALCOMB STREET AND TURN RIGHT TO STANGER TAXI RANK TO DROP AND PICK PASSENGERS AND RETURN TO MAPHUMULO.

KZPRERC2804674 - MAPHUMULO TO STANGER
MAPHUMULO TAXI RANK TURN LEFT TO D983, THEN TURN RIGHT TO JOIN P711, TURN RIGHT BEFORE WOZA PRIMARY, PICK AND DROP AT
SIPHAMANDLA PRIMARY SCHOOL, TURN BACK ON THE SAME ROUTE TO MAPHUMULO TAXI RANK ALONG D893 PICK AND DROP AND PROCEED WITH
D893 AND TURN RIGHT TO R74 PROCEED AND TURN TO JOIN KING SHAKA, TURN LEFT TO GLEDOW MILL ROAD AND RIGHT TO BALCOMB STREET
AND TURN RIGHT TO STANGER TAXI RANK TO DROP AND PICK PASSENGERS AND RETURN TO MAPHUMULO.

12.6 KZPRERC2804723 - MAPHUMULO TO STANGER

MAPHUMULO TAXI RANK TURN LEFT TO JOIN D893, TURN RIGHT TO SABUYAZE SECONDARY SCHOOL TO PICK AND DROP AND TURN BACK TO MAPHUMULO TAXI RANK USING THE SAME ROUTE ALONG D893, PICK AND DROP AND PROCEED WITH D893 AND TURN RIGHT TO R74 PROCEED AND TURN TO JOIN KING SHAKA, TURN LEFT TO GLEDOW MILL ROAD AND RIGHT TO BALCOMB STREET AND TURN RIGHT TO STANGER TAXI RANK TO DROP AND PICK PASSENGERS AND RETURN TO MAPHUMULO.

12.7 KZPRERC2804772 - MAPHUMULO TO STANGER

KZPRERC2804772 - MAPHUMULO TO STANGER
MAPHUMULO TAXI RANK TURN LEFT TO JOIN D893, PROCEED AND TURN RIGHT TO R74, TURN LEFT TO D1533 PROCEED AND TURN LEFT TO D1534
PICK AND DROP, PROCEED AND JOIN D1537 PICK UP AND DROP, PROCEED AND TURN RIGHT TO JOIN D1533, PROCEED TO PICK AND DROP AT
MABHOBHANE STORE, PROCEED AND TURN RIGHT TO JOIN D1537, PROCEED AND TURN RIGHT, THEN PICK AND DROP AT NSUNGWINI SCHOOL AND
TURN BACK USING THE SAME ROAD PICK AND DROP AT MAQUMBI PRIMARY SCHOOL, PROCEED AND TURN RIGHT TO JOIN R74, PROCEED TURN
RIGHT TO JOIN D1531, PROCEED AND PICK AND DROP AT SAKHUMUZI PRIRNARY AND TURN BACK USING D1531 AND TURN LEFT TO RT2, PROCEED
AND TURN TO JOIN KING SHAKA, TURN LEFT TO GLEDOW MILL ROAD AND RIGHT TO BALCOMB STREET AND TURN RIGHT TO STANGER TAXI RANK
TO DROP AND PICK PASSENGERS AND RETURN TO MAPHUMULO.

CONTINUES ON PAGE 130 OF BOOK 2

Printed by and obtainable from the Government Printer, Bosman Street, Private Bag X85, Pretoria, 0001. Contact Centre Tel: 012-748 6200. eMail: info.egazette@gpw.gov.za Publications: Tel: (012) 748 6053, 748 6061, 748 6065



Vol: 15

KwaZulu-Natal Province KwaZulu-Natal Province Isifundazwe saKwaZulu-Natali

Provincial Gazette • Provinsiale Koerant • Igazethi Yesifundazwe

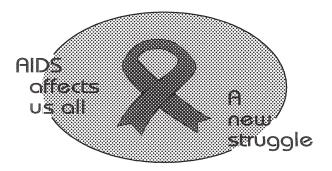
(Registered at the post office as a newspaper) • (As 'n nuusblad by die poskantoor geregistreer) (Irejistiwee njengephephandaba eposihhovisi)

PIETERMARITZBURG

7 OCTOBER 2021 7 OKTOBER 2021

Part 2 of 2

We all have the power to prevent AIDS



Prevention is the cure

AIDS HEWUNE

No: 2327

0800 012 322

DEPARTMENT OF HEALTH

N.B. The Government Printing Works will not be held responsible for the quality of "Hard Copies" or "Electronic Files" submitted for publication purposes







LGKZNG19-2021-SEP **REGION: ALL**

Application Number: APP0128939 1)

Applicant: EEZ BLANKET ID NO. 5804090265083 3)

Association: NEWLANDS-WEST TAXI ASSOCIATION

Existing Licence Holder: NOT APPLICABLE **ID NO.** NOT APPLICABLE 5)

Type of application: ADD AUTHORISATIONS/ROUTES 7)

Vehicle Type: MINIBUS 9)

11) Region: GREATER NORTH

Gazette Number: LGKZNG19-2021-SEP 2)

Applicant Address: 4) 21 EVEREIEI D DR NEWLANDS EAST 4037

Existing Licence Holder Address: 6) NOT APPLICABLE

8) Operating Licence Number: LGKZN1403000758

1 X 15 (SEATED) + 0 (STANDING) 10)

12.1 2206LA21004R00049136 - DURBAN TO NEWLANDS.

FROM RANK NO.69 ALICE STREET, RIGHT INTO SOLDIERS WAY, RIGHT INTO LEOPOLD STREET, INTO CANONGATE ROAD, INTO THE N3,INTO THE N2,LEFT INTO THE M19 OFF RAMP, LEFT INTO INANDA ROAD, LEFT INTO NEWLANDS WEST DRIVE OR BRIARDALE DRIVE AND CONTINUE ALONG ANY OF THE NEWLANDS WEST ROUTE TO NEWLANDS/WESTRIDGE.

FROM THE TAXI STOP ON FIELD SREET, ALONG FIELD STREET, LEFT INTO LEOPOND STREET, INTO CANONGATE ROAD, INTO THE N3INTO THE N2LEFT INTO THE M19 OFF RAMP LEFT INTO INANDA ROAD, LEFT INTO NEWLANDS WEST DRIVE OR BRIARDALE DRIVE AND CONTINUE ALONG ANY OF THE NEWLANDS WEST ROUTES TO NEWLANDS/WESTRIDGE.

ALTERNATIVELY.

FROM THE TAXI STOP ON FIELD STREET, ALONG FIELD STREET LEFT INTO LEOPOLD STREET, INTO CANONGATE ROAD, INTO N3, INTO N2, LEFT INTO THE M19 OFF – RAMP, LEFT INTO INANDA ROAD, LEFT INTO NEWLANDS WEST DRIVE.

BRIARDALE DRIVE AND CONTINUE ALONG ANY OF THE NEWLANDS WEST ROUTES TO NEWLANDS WEST /WESTRIDGE.

ALTERNATIVELY

FROM THE TAXI STOP ON FIELD STREET, ALONG FIELD STREET INTO ALBERT STREET, INTO UMGENI ROAD INTO NORTH COAST ROAD [INTO UMGENI ROAD (M19), RIGHT INTO THE N2 OFF – RAMP

OH INTO NORTH COAST ROAD, RIGHT INTO SEA COW_LAKE ROAD, INTO INANDA ROAD AND PROCEED AS IN (1.3).

12.2 2206LA21004B00049137 - NEWLANDS WEST TO DURBAN METRO. 2200LA2 1004H00049137 - NEWLANDS WEST TO DORDAIN METRO
FROM NEWLANDS WEST (CASTLEHILL AREA/MILARINA DRIVE, VIA NEWLANDS WEST PARK REHABILITATION CENTRE(KHULULA HOUSING
PROJECT),INTO BRIARDALE DRIVE, ALONG BRIARDALE DRIVE, RIGHT INTO INANDA ROAD, RIGHT INTO THE N2,INTO N3,INTO BEREA ROAD NORTH,
INTO OLD DUTCH ROAD, INTO ALICE STREET AND PROCEED TO RANK NO.69 ON ALICE STREET.

12.3 KZPRERC2715935 - NEWLANDS WEST TO UMHLANGA ROCKS

> FROM NEWLANDS WEST TAXI RANK IN NEWLANDS WEST DRIVE LEFT TO CASTLE HILL DRIVE PICK UP PASSENGERS, RIGHT TO 1022507 PICK UP PASSENGERS, LEFT TO 108296 LEFT TO BRIARDALE DRIVE PICK UP PASSENGERS, RIGHT TO INANDA ROAD, INTO N2 OFF-RAMP AND TURN RIGHT TO M41 OFF-RAMP TO GATEWAY MALL SET DOWN PASSENGERS BACK TO THE MAIN ROAD INTO PALM BOULEVARD, LEFT TO M12, LEFT TO LAGOON DRIVE, INTO TANAGER WAY TAXI RANK AND RETURN ON THE SAME ROUTE.

12.4 KZPRERC2715984 - NEWLANDS WEST TO BESTER

> FROM NEWLANDS WEST TAXI RANK IN NEWLANDS WEST DRIVE TO CASTLE HILL DRIVE PICK UP PASSENGERS, RIGHT TO 1022507 PICK UP PASSENGERS, LEFT TO 108296 LEFT TO BRIARDALE DRIVE PICK UP PASSENGERS, RIGHT TO INANADA ROAD TO M25 (CURNICK NDLOVU HIGHWAY), OFF-RAMP AND TURN LEFT TO BRIDGE CITY BOULEVARD, RIGHT TO TOLQOLA ROAD, LEFT TO BRIDGE CITY TAXI RANK AND RETURN ON THE SAME ROUTE.

12.5 KZPRERC2716033 - NEWLANDS WEST TO KWA MASHU

FROM NEWLANDS WEST TAXI RANK IN NEWLANDS WEST DRIVE LEFT TO CASTLE HILL DRIVE PICK UP PASSENGERS, RIGHT TO 1022507 PICK UP PASSENGERS, LEFT TO 108296 LEFT TO BRIARDALE DRIVE, LEFT TO INANDA ROAD, INTO MALANDELA ROAD, RIGHT TO KWA MASHU TAXI RANK AND RETURN THE SAME ROUTE.



LGKZNG19-2021-SEP REGION: ALL

3) Applicant: PT NGWENYA

5)

Association: KWA-MASHU TAXI OWNERS ASSOCIATION

2) Gazette Number: LGKZNG19-2021-SEP

4) Applicant Address: P459 IMBIZA ROAD KWA-MASHU DURBAN

4360

Existing Licence Holder: NOT APPLICABLE

1D NO. NOT APPLICABLE

6) Existing Licence Holder Address:
NOT APPLICABLE

Type of application: ADD AUTHORISATIONS/ROUTES

8) Operating Licence Number: LGKZN1403002312

Vehicle Type: MINIBUS 10) 1 X 14 (SEATED) + 0 (STANDING)

9) Vehicle Type: MINIBUS11) Region: GREATER NORTH

12.1 KZPRERC2751607 - KWAMASHU TAXI RANK TO CORNUBIA

FROM KWAMASHU TAXI RANK, RIGHT TO MALANDELA ROAD, PICK AND SET DOWN PASSENGERS, RIGHT TO QUEEN NANDI DRIVE, PICK AND SET DOWN PASSENGERS, LEFT TO DUMISANI MAKHAYE DRIVE, DUMISANI MAKHAYE BECOMES R102 (CHRIS HANI ROAD), RIGHT TO SIPHOSETHU ROAD, LEFT TO FLANDERS DRIVE INTO CORNUBIA TAXI RANK AND RETURN TO KWAMASHU TAXI RANK ON THE SAME ROUTE.

12.2 KZPRERC2751705 - KWAMASHU TAXI RANK TO UMHLANGA (TANAGER WAY TAXI RANK)

FROM KWAMASHU TAXI RANK, RIGHT TO MALANDELA ROAD, PICK AND SET DOWN PASSENGERS, RIGHT TO QUEEN NANDI DRIVE, PICK AND SET DOWN PASSENGERS, LEFT TO DUMISANI MAKHAYE DRIVE, RIGHT TO OLD NORTH COAST ROAD, LEFT TO SNEEZE WOOD LANE, RIGHT TO GLEN ANIL STREET, LEFT TO SAGE WOOD LANE, LEFT TO UMHLANGA ROCKS DRIVE, LEFT TO LAGOON DRIVE, INTO TANAGER WAY TAXI RANK (UMHLANGA) AND RETURN TO KWAMASHU TAXI RANK ON THE SAME ROUTE.

12.3 KZPRERC2751754 - KWAMASHU TAXI RANK TO NEWLANDS

FROM KWAMASHU TAXI RANK, LEFT TO MALANDELA ROAD, PICK AND SET DOWN PASSENGERS, MALANDELA ROAD BECOMES INANDA ROAD, NO PICKING OF PASSENGERS, RIGHT TO BRIARDALE ROAD, LEFT TO HILLDALE DRIVE, RIGHT TO NEWLANDS WEST DRIVE, PICK AND SET DOWN PASSENGERS, RETURN ON NEWLANDS WEST DRIVE, RIGHT TO HILLGROVE DRIVE, PICK AND SET DOWN PASSNEGERS AND RETURN ON HILLGROVE DRIVE, RIGHT TO NEWLANDS WEST DRIVE, LEFT TO INAND ROAD, INANDA ROAD BECOMES MALANDELA ROAD, RIGHT TO KWAMASHU TAXI RANK.

12.4 KZPRERC2751656 - KWAMASHU TAXI RANK TO GATEWAY

FROM KWAMASHU TAXI RANK, RIGHT TO MALANDELA ROAD, PICK AND SET DOWN PASSENGERS, RIGHT TO QUEEN NANDI DRIVE, PICK AND SET DOWN PASSENGERS, LEFT TO DUMISANI MAKHAYE DRIVE, RIGHT TO OLD NORTH COAST ROAD, LEFT TO SNEEZE WOOD LANE, RIGHT TO GLEN ANIL STREET, LEFT TO SAGE WOOD LANE, LEFT TO UMHLANGA ROCKS DRIVE, INTO GATEWAY MALL TAXI RANK AND RETURN TO KWAMASHU TAXI RANK ON THE SAME ROUTE.

12.5 KZPRERC2751460 - KWAMASHU TAXI RANK TO LA LUCIA MALL

FROM KWAMASHU TAXI RANK, RIGHT TO MALANDELA ROAD, PICK AND SET DOWN PASSENGERS, RIGHT TO QUEEN NANDI DRIVE, PICK AND SET DOWN PASSENGERS, LEFT TO DUMISANI MAKHAYE DRIVE, RIGHT TO OLD NORTH COAST ROAD, LEFT TO SNEEZE WOOD LANE, RIGHT TO GLEN ANIL STREET, LEFT TO SAGE WOOD WAY, RIGHT TO UMHLANGA ROCKS DRIVE, LEFT TO ADDISON DRIVE, LEFT TO WILLIAM CAMPBELL DRIVE, INTO LA LUCIA MALL TAXI RANK AND RETURN TO KWAMASHU TAXI RANK ON THE SAME ROUTE.

12.6 KZPRERC2751558 - KWAMASHU TAXI RANK TO ETHEKWINI HOSPITAL

FROM KWAMASHU TAXI RANK RIGHT TO MALANDELA ROAD PICK AND SET DOWN PASSENGERS, RIGHT TO QUEEN NANDI DRIVE PICK AND SET DOWN PASSENGERS, RIGHT TO MUSA DLADLA ROAD, NO PICKING OF PASSENGERS, LEFT TO ETHEKWINI HOSPITAL PICK AND SET DOWN PASSENGERS AND RETURN TO KWAMASHU TAXI RANK ON THE SAME ROUTE.

NOTE: PASSENGERS ARE SET DOWN AND RETURN ON THE SAME ROUTE

12.7 KZPRERC2751509 - KWAMASHU TAXI RANK TO EFFINGHAM INDUSTRIAL

FROM KWAMASHU TAXI RANK, RIGHT TO MALANDELA ROAD, PICK UP AND SET DOWN PASSENGERS, RIGHT TO QUEEN NANDI DRIVE, PICK AND SET DOWN PASSENGERS, LEFT TO KUBU AVENUE, RIGHT TO HIPPO PARK AVENUE, PICK AND SET DOWN PASSENGERS, LEFT TO PRINCE MHLANGANA ROAD, RETURN ON PINICE MHLANGANA ROAD, PICK AND SET DOWN PASSENGERS, LEFT TO PRINCE MHLANGANA ROAD, PICK AND SET DOWN PASSENGERS INTO COROBRICK ROAD, LEFT TO QUEEN NANDI DRIVE, LEFT TO QUARRY PARK, RETURN ON QUARRY PARK INTO IMVUBU PARK, PICK AND SET DOWN PASSENGERS, RETURN ON IMVUBU PARK, LEFT TO QUEEN NANDI DRIVE AND RETURN TO KWAMASHU TAXI RANK ON THE SAME ROUTE. NOTE: PASSENGERS ARE SET DOWN ON THEIR RESPECTIVE WORK PLACES AND RETURN TO KWAMASHU TAXI RANK.



LGKZNG19-2021-SEP

REGION: ALL

1) Application Number: APP0130277

3) Applicant: TS GETSEMANE ID NO. 6806115452082

Association: INANDA TAXI OWNERS ASSOCIATION

5) Existing Licence Holder: NOT APPLICABLE ID NO. NOT APPLICABLE

7) Type of application: ADD AUTHORISATIONS/ROUTES

9) Vehicle Type: MINIBUS

11) Region: GREATER NORTH

2) Gazette Number: LGKZNG19-2021-SEP

4) Applicant Address: 34 KARANTEEN GARDENS NEWLANDS EAST 4037

6) Existing Licence Holder Address: NOT APPLICABLE

8) Operating Licence Number: LGKZN1403002527

10) 1 X 15 (SEATED) + 0 (STANDING)

12.1 KZPRERC2716866 - EMTSHEBHENI/BHAMBAYI TO PINETOWN

FROM EMTSHEBENI TAXI RANK LEFT TO M25, PICK UP PASSENGERS, LEFT TO ANATORIA, PICK UP PASSENGERS, RIGHT TO XOLANI MNGADI, PICK UP PASSENGERS, RIGHT TO JABU BLOSE, RIGHT TO PAT MARSHALL, AND RETURN BACK ON PAT MARSHALL, LEFT TO MACHWANE MZIMELA ROAD, RIGHT TO MITTE CITY, PASS RAMA TUCK SHOP, LEFT TO MACHWANE MZIMELA ROAD, RIGHT TO UNNAMED ROAD, RIGHT TO UNNAMED ROAD, RIGHT TO UNNAMED ROAD, LEFT TO BEN MGOBHOZI CLOSE, LEFT TO MACHWANE MZIMELA ROAD, RIGHT TO SIPHO DUBE ROAD, LEFT TO MBUSO SHANGASE ROAD, RIGHT TO GUGU NGUBANE STREET, LEFT TO UNNAMED ROAD, LEFT TO UNNAMED ROAD, LEFT TO UNNAMED ROAD, RIGHT TO CROMPTON ROAD, RIGHT TO MSUSSEN ROAD, RIGHT TO CROMPTON ROAD, RIGHT TO JOSIAH GUMEDE, INTO HENRY PENNINGTON ROAD, BECOMES RICHMOND ROAD, LEFT TO ANDERSON, RIGHT TO KINGS ROAD, INTO RANK NO. 149 IN PINETOWN NEXT TO CHICKEN LICKEN AND RETURN ON THE SAME ROUTE.

ALTERNATIVE ROUTE TO PINETOWN

FROM EMTSHEBENI TAXI RANK LEFT TO M25, PICK UP PASSENGERS, LEFT TO ANATORIA, PICK UP PASSENGERS, RIGHT TO XOLANI MNGADI, PICK UP PASSENGERS, RIGHT TO JABU BLOSE, RIGHT TO PAT MARSHALL, AND RETURN BACK ON PAT MARSHALL, LEFT TO MACHWANE MZIMELA ROAD, RIGHT TO WHITE CITY, PASS RAMA TUCK SHOP, LEFT TO MACHWANE MZIMELA ROAD, RIGHT TO UNNAMED ROAD RIGHT TO UNNAMED ROAD AGAIN, RETURN BACK ON UNNAMED ROAD IN WHITE CITY, LEFT TO UNNAMED ROAD, LEFT TO BEN MGOBHOZI CLOSE, LEFT TO MACHWANE MZIMELA ROAD, RIGHT TO SIPHO DUBE ROAD, LEFT TO MBUSO SHANGASE ROAD, RIGHT TO GUGU NGUBANE STREET, LEFT TO UNNAMED ROAD, LEFT TO UNNAMED ROAD, LEFT TO UNNAMED ROAD, LEFT TO UNNAMED ROAD, RIGHT TO SIPHO DUBE ROAD, LEFT TO MBUSO SHANGASE ROAD, RIGHT TO GUGU NGUBANE STREET, LEFT TO UNNAMED ROAD, LEFT TO UNNAMED ROAD, LEFT TO MED AGAIN, LEFT TO ST. JOHNS AVENUE, RIGHT TO JOSIAH GUMEDE, RIGHT TO ALEXANDRA ROAD, SET DOWN PASSENGERS, RIGHT TO TRAFFORD ROAD, INTO HENRY PENNINGTON ROAD, BECOMES RICHMOND ROAD, LEFT TO ANDERSON, RIGHT TO KINGS ROAD, INTO RANK NO. 149 IN PINETOWN NEXT TO CHICKEN LICKEN AND RETURN ON THE SAME ROUTE.

NOTE: ON RETURN TRIP THE VEHICLE SETS DOWN PASSENGERS FROM M25 AND AROUND INANDA AREA.



LGKZNG19-2021-SEP REGION: ALL

1) Application Number: APP0130649

3) Applicant: JT MDADANE ID NO. 5806145936089

Association: NTUZUMA A&B TAXI OWNERS ASSOCIATION

5) Existing Licence Holder: NOT APPLICABLE ID NO. NOT APPLICABLE

7) Type of application: NEW OPERATING LICENCE

9) Vehicle Type: MINIBUS

11) Region: GREATER NORTH

2) Gazette Number: LGKZNG19-2021-SEP

4) Applicant Address: P.O BOX11355 ASHWOOD 3605

6) Existing Licence Holder Address: NOT APPLICABLE

8) Operating Licence Number: NOTAVAILABLE

10) 1 X 15 (SEATED) + 0 (STANDING)

12.1 21004R2206MY00050293 - DURBAN TO NTUZUMA A & B: RETURN ROUTE:

2.1. FROM RANK 251 B INTO AND ALONG FIELD STREET, INTO ALBERT STREET INTO UMGENI ROAD (R102), INTO NORTH COAST ROAD, LEFT INTO SEACOW LAKE ROAD, INTO INANDA ROAD (M21).

2.2. INTO ALBERT STREET, INTO UMGENI ROAD, INTO NEW UMGENI ROAD (M19), TURN RIGHT INTO OFF-RAMP FROM THE N2 TO M21, LEFT INTO INANDA ROAD (M21) ALONG M21 INTO INANDA HIGHWAY, LEFT INTO NEWLANDS WEST DRIVE, RIGHT INTO CASTLEHILL DRIVE, LEFT INTO NEWLANDS EXPRESSWAY (NTUZUMA MAIN), RIGHT INTO MPISI ROAD, LEFT INTO BHEJANE ROAD, LEFT INTO MPANGELE ROAD, RIGHT INTO NKASA ROAD, LEFT INTO INTO INGCEBO DRIVE AND PROCEED TO KWANTINI AND RETURN ALONG INGCEBO DRIVE TO THE BUS DEPOT AND RETURN ALONG INGCEBO DRIVE TO ANY OF THE ROUTES ON THE ABOVE ANNEXURE IN REVERSE.

2.3. FROM RANK 251 IN WARWICK AVENUE, RIGHT INTO ALICE STREET, LEFT INTO ALBERT STREET AND PROCEED AS PER 2.2 OR 2.1 TO NTUZUMA. NB: ALL RESTRICTION IMPOSED DURING PROVISIONAL REGISTRATION STILL APPLY.

12.2 2206MY21004R00050292 - NTUZUMA A&B TO DURBAN

1.1. FROM NTINI TAXI STOP ON INGCEBO DRIVE, ALONG INGCEBO DRIVE TO INTUZUMA BUS DEPORT AND RETURN, TURNING LEFT INTO MOHAWE ROAD, LEFT INTO EGUGWINI STREET, RIGHT INTO MPALA ROAD, LEFT INTO MOHAWE ROAD, RIGHT INTO MNCAKA ROAD, LEFT INTO MPANGELE ROAD, RIGHT INTO MALANDELA ROAD, INTO INANDA ROAD (M21).

1.2. FROM NTINI TAXI STOP ON INGCEBO DRIVE, ALONG INGCEBO DRIVE TO NTUZUMA BUS DEPOT AND RETURN, TURNING LEFT INTO MQHAWE ROAD, LEFT INTO EGUGWINI STREET, RIGHT INTO MPALA ROAD, RIGHT INTO MOHAWE ROAD, LEFT INTO INGCEBO DRIVE LEFT INTO NKASA ROAD, LEFT INTO MPANGELE ROAD, RIGHT INTO BHEJANE ROAD, RIGHT MPISI ROAD, LEFT INTO NTUZUMA MAIN, LEFT INTO CASTLEHILL DRIVE, LEFT INTO HILLDALE DRIVE, RIGHT INTO BRIARDALE DRIVE, RIGHT INTO INANDA ROAD (M21).

1.3. FROM NTINI TAXI STOP ON INGCEBO DRIVE TO NTUZUMA BUS DEPOT AND RETURN, TURNING LEFT INTO MOHAWE ROAD, LEFT INTO EGUGWINI STREET, RIGHT INTO MPALA ROAD, RIGHT INTO MOHAWE ROAD, LEFT INTO INGCEBO DRIVE, LEFT INTO NKASA ROAD, RIGHT INTO KHWEZI ROAD, RIGHT INTO ZAZI ROAD, INTO PHEPHENS ROAD, LEFT INTO SIGODI ROAD, LEFT INTO ZAZI ROAD, LEFT INTO KHWEZI ROAD, RIGHT INTO NKASA ROAD, RIGHT INTO WALANDELA ROAD, LEFT INTO MPANGELE ROAD, RIGHT INTO MALANDELA ROAD, INTO INANDA ROAD (M21).

ALTERNATIVE ROUTE.

1.4. FROM ANY OF THE ABOVE ROUTES WITHIN NTUZUMA A & B, INTO INANDA ROAD (M21) ALONG M21 INTO INANDA HIGHWAY, INTO INANDA ROAD (M21), INTO UMGENI ROAD (R102), INTO SOLDIERS WAY, RIGHT INTO QUEEN STREET, RIGHT INTO FIELD STREET AND PROCEED TO RANK 251 ON FIELD STREET.

OR

OI.

1.5. RIGHT INTO LEOPOLD STREET, RIGHT INTO WARWICK AVENUE AND PROCEED TO RANK 251 IN WARWICK AVENUE (WARWICK AVENUE/OLD DUTCH ROAD TAXI RANK.

DUTCH ROAD TAXI RANK.



LGKZNG19-2021-SEP REGION: ALL

12.3 | 2206MY2206MY00050294 - CONDITIONS / RESTRICTIONS:

- 1.PASSENGERS MAY BE PICKED UP AND/OR SET DOWN ONLY AT DESIGNATED TAXI RANK OR TAXI STOP, WHICH SHALL EXCLUDE BUS STOPS.
- 2.RESTRICTION AND CONDITIONS IMPOSED BY THE TAXI APPEAL TRADITIONAL ON 04/02/2000 TO REMAIN IN FORCE.
- 3.THE HOLDER IS RESTRICTED FROM PICKING UP OR SETTING DOWN SHELENE AND THE SCHOOL, EITHER WAY.
- 4.ON THE FORWARD LEG TO DURBAN THE HOLDER IS RESTRICTED FROM PICKING UP PASSENGERS FROM LEAVING MALANDELA ROAD OR NTUZUMA MAIN ROAD UNTIL REACHING THE DURBAN TAXI RANK.
- 5.ON THE RETURN JOURNEY TO NTUZUMA THE HOLDER IS RESTRICTED FROM SETTING DOWN PASSENGERS UNTIL REACHING MALANDELA ROAD OR NTUZUMA MAIN ROAD, REPECTIVELY.
- 6.ENTRY OR RANKING ON PRIVATE PROPERTY IS NOT PERMITTED WITHOUT WRITTEN PERMISSION OF THE LANDLORD, A COPY OF WHICH MUST BE SUPPLIED TO THE BOARD.
- 7. WITHOUT HAVING ENTERED INTO AN AGREEMENT WITH OTHER OPERATORS ON A COMMON ROUTE, AS CONTEMPLATED BY SECTION 88(2)(B) OF ACT 22 OF 2000, THE PICKING UP OR SETTING DOWN OF PASSENGERS ON SUCH ROUTE IS NOT PERMITTED. A COPY OF SUCH AGREEMENT MUST BE SUPPLIED TO THE BOARD.
- 8.AT RANKS, WHETHER ON STREET OR OFF STREET, ONLY THE TAXIS THAT CAN BE ACCOMODATED IN THE DEMARCATED AREA MAY OCCUPY THE RANK, EXCESS VEHICLES MUST HOLD ELSEWHERE AT DESIGNATED HOLDING AREAS.
- 9.RANK PERMITS OR LETTERS OF AUTHORITY MUST BE PRODUCED IN RESPECT OF ALL RANKS IN MUNICIPAL AREAS, IN PARTICULAR MAJOR TOWNS AND CITIES AND IN PARTICULAR INTER-PROVINCIAL DESTINATIONS.
- 10. THE ALLOCATION OF ANY ROUTE OR PORTION OF A ROUTE IS SUBJECT TO THE CONDITION THAT II HAS BEEN APPROVED AND ALLOCATED IN GOOD FAITH AND THAT SUCH ROUTE WILL BE INVALID SHOULD IT TRANSPIRE THAT THE ROUTE OR PORTION THEREOF WILL, OR HAS CAUSED CONFLICT DUE TO IT HAVING BEEN APPROVED BASED ON INCORRECT OR FALSE INFORMATION SUPPLIED TO THE BOARD OR AS A RESULT OF AN ERROR. IN SUCH INSTANCE THE OPERATING LICENCE MUST BE RETURNED TO THE BOARD FOR CORRECTION.
- 11.THE VEHICLE MUST BE COVERED BY MOTOR VEHICLE INSURANCE AS

12.4 2206MY220B8S00217196 - NTUZUMA A & B TO BRIDGE CITY: FORWARD ROUTE

FROM NTINI STOP TO NTUZUMA BUS DEPOT AND RETURN, RIGHT TO ROAD 106487 (LOADING AND OFFLOADING) OF PASSENGERS) LEFT INTO ROAD 106585 (LOADING AND OFFLOADING), LEFT INTO LIGCEBO DRIVE (LOADING AND OFFLOADING), ALONG INTO LINEBO DRIVE TURN RIGHT INTO MQHAWE ROAD (LOADING AND OFFLOADING), LEFT TO LINKASA ROAD (LOADING AND OFFLOADING), TURN LEFT TO MPANGELA ROAD (LOADING AND OFFLOADING), LEFT TO MPANGELA ROAD (LOADING AND OFFLOADING), LEFT TO MPANGELA ROAD (LOADING AND OFFLOADING), LEFT TO M25, LEFT INTO NTUZUMA ACCESS LEFT INTO BRIDGE CITY BOULEVARD, RIGHT TO IQOLA ROAD INTO BRIDGE CITY INTEMODAL RANK AND RETURN ALONG THE SAME ROUTE.

ALTERNATE

FROM NTINI TAXI STOP (INGCEBO DRIVE) PROCEED TO BUS DEPOT AND RETURN WITH LNGCEBO DRIVE, LEFT TO LNKASA ROAD (PICK UP AND DROP OFF PASSENGERS), TIGHT TO MBHEJANE (PICK UP AND DROP PASSENGERS), LEFT ITO LMPANGELE ROAD (PICK UP AND DROP OFF PASSENGERS), RIGHT TO ROAD 106341 (PICK UP AND DROP OFF PASSENGERS), RIGHT TO ROAD 106341 (PICK UP AND DROP OFF PASSENGERS), RIGHT TO ROAD 106341 (PICK UP AND DROP OFF PASSENGERS), LEFT TO ROAD 106341 (PICK UP AND DROP OFF PASSENGERS), LEFT TO ROAD (PICK UP AND DROP OFF PASSENGERS), LEFT TO ROAD (PICK UP AND DROP OFF PASSENGERS), LEFT TO MPISI ROAD (PICK UP AND DROP OFF PASSENGERS), LEFT TO MPISI ROAD (PICK UP AND BORD OFF PASSENGERS), PROCEED ALONG MPISI ROAD, LEFT TO NTUZUMA MAIN(PICK UP AND DROP OFF PASSENGERS), LEFT TO DUMISANE MAKHAYE DRIVE, LEFT TO M25, LEFT INTO NTUZUMA MAIN ROAD, LEFT TO NTUZUMA ACCESS. LEFT TO BRIDGE CITY BOULEVARD, RIGHT TO IQOLA ROAD, INTO BRIDGE CITY INTERMODAL. AND RETURN ON THE SAME ROUTE.

ALTERNATE

FROM NTINI TAXI STOP (INGCEBO DRIVE) PROCEED TO NTUZUMA BUS STOP AND RETURN WITH LNGCBO DRIVE, TUM RIGHT INTO 106487 (PICK UP AND DROP PASSENGERS), LEFT TO TURN 1065859 (PICK UP AND DROP OFF PASSENGERS), LEFT INTO LNGEBO DRIVE (PICK UP AND DROP OFF PASSENGERS), RIGHT TO UMOHAWE ROAD (PICK UP AND DROP OFF PASSENGERS), RIGHT TO MPUNGUSHE ROAD (PICK UP AND DROP OFF PASSENGERS), LEFT TO MPANGELA ROAD(LOADING AND OFFLOADING OF PASSENGERS), LEFT TO MPANGELA ROAD(LOADING AND OFFLOADING OF PASSENGERS) LEFT TO MPANGELA ROAD(LOADING OF LOADING OF LO

ALTERNATE

FROM NTINI TAXI STOP (INGCEBO DRIVE) RIGHT TO NKASA ROAD (PICK UP AND DROP OFF PASSENGERS) RIHT TO PHINDANGENE ROAD (PICK UP AND DROP OFF PASSENGERS), RIGHT TO MPANGELE ROAD AND RETURN WITH MPANGELE ROAD WHILE REACHING ODAKENI STORE (MPANGELE ROAD) PICK AND DROP OFF PASSENGERS), RIGHT TO IMPISI ROAD (PICK UP AND DROP OFF PASSENGERS), RIGHT TO IMPISI ROAD (PICK UP AND DROP OFF PASSENGERS), RIGHT TO NODWENGU AND RETURN WITH NODWENGU BEFORE REACHING SCHOOL (PICK UP AND DROP OFF PASSENGERS), RIGHT TO MYAMATHE ROAD (PICK UP AND DROP OFF PASSENGERS), RIGHT TO MYAMATHE ROAD (PICK UP AND DROP OFF PASSENGERS), LEFT TO 110004 (PICK UP AND DROP OFF PASSENGERS), RIGHT TO NTUZUMA MAIN ROAD (PICK UP AND DROP OFF PASSENGERS), RIGHT TO 108296 (PICK UP AND DROP OFF PASSENGERS),



LGKZNG19-2021-SEP **REGION: ALL**

Application Number: APP0130650 1)

Applicant: JT MDADANE ID NO. 5806145936089 3)

Association: NTUZUMA A&B TAXI OWNERS ASSOCIATION

Existing Licence Holder: NOT APPLICABLE **ID NO.** NOT APPLICABLE 5)

Type of application: NEW OPERATING LICENCE 7)

Vehicle Type: MINIBUS 9)

11) Region: GREATER NORTH

Gazette Number: LGKZNG19-2021-SEP 2)

Applicant Address: 4) P.O BOX11355 ASHWOOD 3605

Existing Licence Holder Address: 6) NOT APPLICABLE

8) Operating Licence Number: NOTAVAILABLE

1 X 15 (SEATED) + 0 (STANDING) 10)

12.1 21004R2206MY00050293 - DURBAN TO NTUZUMA A & B: RETURN ROUTE:

2.1. FROM RANK 251 B INTO AND ALONG FIELD STREET, INTO ALBERT STREET INTO UMGENI ROAD (R102), INTO NORTH COAST ROAD, LEFT INTO SEACOW LAKE ROAD, INTO INANDA ROAD (M21).

2.2. INTO ALBERT STREET, INTO UMGENI ROAD, INTO NEW UMGENI ROAD (M19), TURN RIGHT INTO OFF-RAMP FROM THE N2 TO M21, LEFT INTO INANDA ROAD (M21) ALONG M21 INTO INANDA HIGHWAY, LEFT INTO NEWLANDS WEST DRIVE, RIGHT INTO CASTLEHILL DRIVE, LEFT INTO NEWLANDS EXPRESSWAY (NTUZUMA MAIN), RIGHT INTO MPISI ROAD, LEFT INTO BHEJANE ROAD, LEFT INTO MPANGELE ROAD, RIGHT INTO NKASA ROAD, LEFT INTO INTO INGCEBO DRIVE AND PROCEED TO KWANTINI AND RETURN ALONG INGCEBO DRIVE TO THE BUS DEPOT AND RETURN ALONG INGCEBO DRIVE TO ANY OF THE ROUTES ON THE ABOVE ANNEXURE IN REVERSE.

2.3. FROM RANK 251 IN WARWICK AVENUE, RIGHT INTO ALICE STREET, LEFT INTO ALBERT STREET AND PROCEED AS PER 2.2 OR 2.1 TO NTUZUMA. NB: ALL RESTRICTION IMPOSED DURING PROVISIONAL REGISTRATION STILL APPLY.

2206MY21004R00050292 - NTUZUMA A&B TO DURBAN

1.1. FROM NTINI TAXI STOP ON INGCEBO DRIVE. ALONG INGCEBO DRIVE TO INTUZUMA BUS DEPORT AND RETURN. TURNING LEFT INTO MQHAWE ROAD, LEFT INTO EGUGWINI STREET, RIGHT INTO MPALA ROAD, LEFT INTO MQHAWE ROAD, RIGHT INTO MNCAKA ROAD, LEFT INTO MPANGELE ROAD, RIGHT INTO MALANDELA ROAD, INTO INANDA ROAD (M21).

1.2. FROM NTINI TAXI STOP ON INGCEBO DRIVE, ALONG INGCEBO DRIVE TO NTUZUMA BUS DEPOT AND RETURN, TURNING LEFT INTO MGHAWE ROAD, LEFT INTO EGUGWINI STREET, RIGHT INTO MPALA ROAD, RIGHT INTO MGHAWE ROAD, LEFT INTO INGCEBO DRIVE LEFT INTO NKASA ROAD, LEFT INTO MANGELE ROAD, RIGHT INTO BELJANE ROAD, RIGHT MPISI ROAD, LEFT INTO NTUZUMA MAIN, LEFT INTO CASTLEHILL DRIVE, LEFT INTO HILLDALE DRIVE, RIGHT INTO BRIARDALE DRIVE, RIGHT INTO INANDA ROAD (M21).

1.3. FROM NTINI TAXI STOP ON INGCEBO DRIVE TO NTUZUMA BUS DEPOT AND RETURN, TURNING LEFT INTO MOHAWE ROAD, LEFT INTO EGUGWINI STREET, RIGHT INTO MPALA ROAD, RIGHT INTO MOHAWE ROAD, LEFT INTO INGCEBO DRIVE, LEFT INTO NKASA ROAD, RIGHT INTO KHWEZI ROAD, RIGHT INTO ZAZI ROAD, INTO PHEPHENS ROAD, LEFT INTO SIGODI ROAD, LEFT INTO ZAZI ROAD, LEFT INTO KHWEZI ROAD, RIGHT INTO NKASA ROAD, RIGHT INTO WALANDELA ROAD, LEFT INTO MPANGELE ROAD, RIGHT INTO MALANDELA ROAD, INTO INANDA ROAD (M21).

ALTERNATIVE ROUTE.

1.4. FROM ANY OF THE ABOVE ROUTES WITHIN NTUZUMA A & B, INTO INANDA ROAD (M21) ALONG M21 INTO INANDA HIGHWAY, INTO INANDA ROAD (M21), INTO UMGENI ROAD (R102), INTO SOLDIERS WAY, RIGHT INTO QUEEN STREET, RIGHT INTO FIELD STREET AND PROCEED TO RANK 251 ON FIELD STREET.

OIT 1.5. RIGHT INTO LEOPOLD STREET, RIGHT INTO WARWICK AVENUE AND PROCEED TO RANK 251 IN WARWICK AVENUE (WARWICK AVENUE/OLD DUTCH ROAD TAXI RANK.

GAZETTE LGKZNG19-2021-SEP

REGION: ALL

12.3 | 2206MY2206MY00050294 - CONDITIONS / RESTRICTIONS:

- 1.PASSENGERS MAY BE PICKED UP AND/OR SET DOWN ONLY AT DESIGNATED TAXI RANK OR TAXI STOP, WHICH SHALL EXCLUDE BUS STOPS.
- 2.RESTRICTION AND CONDITIONS IMPOSED BY THE TAXI APPEAL TRADITIONAL ON 04/02/2000 TO REMAIN IN FORCE.
- 3.THE HOLDER IS RESTRICTED FROM PICKING UP OR SETTING DOWN SHELENE AND THE SCHOOL, EITHER WAY.
- 4.ON THE FORWARD LEG TO DURBAN THE HOLDER IS RESTRICTED FROM PICKING UP PASSENGERS FROM LEAVING MALANDELA ROAD OR NTUZUMA MAIN ROAD UNTIL REACHING THE DURBAN TAXI RANK.
- 5.ON THE RETURN JOURNEY TO NTUZUMA THE HOLDER IS RESTRICTED FROM SETTING DOWN PASSENGERS UNTIL REACHING MALANDELA ROAD OR NTUZUMA MAIN ROAD, REPECTIVELY.
- 6.ENTRY OR RANKING ON PRIVATE PROPERTY IS NOT PERMITTED WITHOUT WRITTEN PERMISSION OF THE LANDLORD, A COPY OF WHICH MUST BE SUPPLIED TO THE BOARD.
- 7. WITHOUT HAVING ENTERED INTO AN AGREEMENT WITH OTHER OPERATORS ON A COMMON ROUTE, AS CONTEMPLATED BY SECTION 88(2)(B) OF ACT 22 OF 2000, THE PICKING UP OR SETTING DOWN OF PASSENGERS ON SUCH ROUTE IS NOT PERMITTED. A COPY OF SUCH AGREEMENT MUST BE SUPPLIED TO THE BOARD.
- 8.AT RANKS, WHETHER ON STREET OR OFF STREET, ONLY THE TAXIS THAT CAN BE ACCOMODATED IN THE DEMARCATED AREA MAY OCCUPY THE RANK, EXCESS VEHICLES MUST HOLD ELSEWHERE AT DESIGNATED HOLDING AREAS.
- 9.RANK PERMITS OR LETTERS OF AUTHORITY MUST BE PRODUCED IN RESPECT OF ALL RANKS IN MUNICIPAL AREAS, IN PARTICULAR MAJOR TOWNS AND CITIES AND IN PARTICULAR INTER-PROVINCIAL DESTINATIONS.
- 10. THE ALLOCATION OF ANY ROUTE OR PORTION OF A ROUTE IS SUBJECT TO THE CONDITION THAT II HAS BEEN APPROVED AND ALLOCATED IN GOOD FAITH AND THAT SUCH ROUTE WILL BE INVALID SHOULD IT TRANSPIRE THAT THE ROUTE OR PORTION THEREOF WILL, OR HAS CAUSED CONFLICT DUE TO IT HAVING BEEN APPROVED BASED ON INCORRECT OR FALSE INFORMATION SUPPLIED TO THE BOARD OR AS A RESULT OF AN ERROR. IN SUCH INSTANCE THE OPERATING LICENCE MUST BE RETURNED TO THE BOARD FOR CORRECTION.
- 11.THE VEHICLE MUST BE COVERED BY MOTOR VEHICLE INSURANCE AS

12.4 2206MY220B8S00217196 - NTUZUMA A & B TO BRIDGE CITY: FORWARD ROUTE

FROM NTINI STOP TO NTUZUMA BUS DEPOT AND RETURN, RIGHT TO ROAD 106487 (LOADING AND OFFLOADING) OF PASSENGERS) LEFT INTO ROAD 106585 (LOADING AND OFFLOADING), LEFT INTO LIGCEBO DRIVE (LOADING AND OFFLOADING), ALONG INTO LINEBO DRIVE TURN RIGHT INTO MQHAWE ROAD (LOADING AND OFFLOADING), LEFT TO LINKASA ROAD (LOADING AND OFFLOADING), TURN LEFT TO MPANGELA ROAD (LOADING AND OFFLOADING), LEFT TO MPANGELA ROAD (LOADING AND OFFLOADING), LEFT TO MPANGELA ROAD (LOADING AND OFFLOADING), LEFT TO M25, LEFT INTO NTUZUMA ACCESS LEFT INTO BRIDGE CITY BOULEVARD, RIGHT TO IQOLA ROAD INTO BRIDGE CITY INTEMODAL RANK AND RETURN ALONG THE SAME ROUTE.

ALTERNATE

FROM NTINI TAXI STOP (INGCEBO DRIVE) PROCEED TO BUS DEPOT AND RETURN WITH LNGCEBO DRIVE, LEFT TO LNKASA ROAD (PICK UP AND DROP OFF PASSENGERS), TIGHT TO MBHEJANE (PICK UP AND DROP PASSENGERS), LEFT ITO LMPANGELE ROAD (PICK UP AND DROP OFF PASSENGERS), RIGHT TO ROAD 106341 (PICK UP AND DROP OFF PASSENGERS), RIGHT TO ROAD 106341 (PICK UP AND DROP OFF PASSENGERS), RIGHT TO ROAD 106341 (PICK UP AND DROP OFF PASSENGERS), LEFT TO ROAD 106341 (PICK UP AND DROP OFF PASSENGERS), LEFT TO ROAD (PICK UP AND DROP OFF PASSENGERS), LEFT TO ROAD (PICK UP AND DROP OFF PASSENGERS), LEFT TO MPISI ROAD (PICK UP AND DROP OFF PASSENGERS), LEFT TO MPISI ROAD (PICK UP AND BORD OFF PASSENGERS), PROCEED ALONG MPISI ROAD, LEFT TO NTUZUMA MAIN(PICK UP AND DROP OFF PASSENGERS), LEFT TO DUMISANE MAKHAYE DRIVE, LEFT TO M25, LEFT INTO NTUZUMA MAIN ROAD, LEFT TO NTUZUMA ACCESS. LEFT TO BRIDGE CITY BOULEVARD, RIGHT TO IQOLA ROAD, INTO BRIDGE CITY INTERMODAL. AND RETURN ON THE SAME ROUTE.

ALTERNATE

FROM NTINI TAXI STOP (INGCEBO DRIVE) PROCEED TO NTUZUMA BUS STOP AND RETURN WITH LNGCBO DRIVE, TUM RIGHT INTO 106487 (PICK UP AND DROP PASSENGERS), LEFT TO TURN 1065859 (PICK UP AND DROP OFF PASSENGERS), LEFT INTO LNGEBO DRIVE (PICK UP AND DROP OFF PASSENGERS), RIGHT TO UMOHAWE ROAD (PICK UP AND DROP OFF PASSENGERS), RIGHT TO MPUNGUSHE ROAD (PICK UP AND DROP OFF PASSENGERS), LEFT TO MPANGELA ROAD(LOADING AND OFFLOADING OF PASSENGERS), LEFT TO MPANGELA ROAD(LOADING AND OFFLOADING OF PASSENGERS) LEFT TO MPANGELA ROAD(LOADING OF LOADING OF LO

ALTERNATE

FROM NTINI TAXI STOP (INGCEBO DRIVE) RIGHT TO NKASA ROAD (PICK UP AND DROP OFF PASSENGERS) RIHT TO PHINDANGENE ROAD (PICK UP AND DROP OFF PASSENGERS), RIGHT TO MPANGELE ROAD AND RETURN WITH MPANGELE ROAD WHILE REACHING ODAKENI STORE (MPANGELE ROAD) PICK AND DROP OFF PASSENGERS), RIGHT TO IMPISI ROAD (PICK UP AND DROP OFF PASSENGERS), RIGHT TO IMPISI ROAD (PICK UP AND DROP OFF PASSENGERS), RIGHT TO NODWENGU AND RETURN WITH NODWENGU BEFORE REACHING SCHOOL (PICK UP AND DROP OFF PASSENGERS), RIGHT TO MYAMATHE ROAD (PICK UP AND DROP OFF PASSENGERS), RIGHT TO MYAMATHE ROAD (PICK UP AND DROP OFF PASSENGERS), LEFT TO 110004 (PICK UP AND DROP OFF PASSENGERS), RIGHT TO NTUZUMA MAIN ROAD (PICK UP AND DROP OFF PASSENGERS), RIGHT TO 108296 (PICK UP AND DROP OFF PASSENGERS),



LGKZNG19-2021-SEP REGION: ALL

1) Application Number: APP0130787

3) Applicant: NS MPONTSHANE ID NO. 6305115355080 Association: NOT AVAILABLE

5) Existing Licence Holder: NOT APPLICABLE ID NO. NOT APPLICABLE

7) Type of application: NEW OPERATING LICENCE

9) Vehicle Type: BUS

11) Region: UMKHANYAKUDE

2) Gazette Number: LGKZNG19-2021-SEP

4) Applicant Address: PO BOX 536 JOZINI 3969

6) Existing Licence Holder Address: NOT APPLICABLE

8) Operating Licence Number: NOTAVAILABLE

10) 1 X 36+ (SEATED) + 0 (STANDING)

12.1 KZPRERC2842012 - DEPART FROM NKOSINGIPHILE TRANSPORT CC DEPOT AT NKOSINGIPHILE TRANSPORT OFFICES, NDONSA AREA JOZINI MALL MAIN STREET TO PRE- ARRANGED PICK-UP POINTS WITHIN THE PROVINCE OF KWAZULU NATAL.



LGKZNG19-2021-SEP **REGION: ALL**

1) Application Number: APP0130789

Applicant: NS MPONTSHANE ID NO. 6305115355080
Association: NOT AVAILABLE 3)

Existing Licence Holder: NOT APPLICABLE ID NO. NOT APPLICABLE 5)

Type of application: NEW OPERATING LICENCE 7)

Vehicle Type: BUS 9)

11) Region: UMKHANYAKUDE

Gazette Number: LGKZNG19-2021-SEP 2)

Applicant Address: PO BOX 536 JOZINI 4) 3969

Existing Licence Holder Address: NOT APPLICABLE 6)

Operating Licence Number: NOTAVAILABLE 8)

1 X 36+ (SEATED) + 0 (STANDING) 10)

KZPRERC2842012 - DEPART FROM NKOSINGIPHILE TRANSPORT CC DEPOT AT NKOSINGIPHILE TRANSPORT OFFICES, NDONSA AREA JOZINI MALL MAIN STREET TO PRE- ARRANGED PICK-UP POINTS WITHIN THE PROVINCE OF KWAZULU NATAL. 12.1



LGKZNG19-2021-SEP

REGION: ALL

Application Number: APP0131565 1)

Applicant: NN MKHIZE 3) ID NO 8505200718088

Association: KWAMAKHUTHA UTD TAXI OWNERS ASSOCIATION

Existing Licence Holder: NG MKHIZE ID NO. 4707270564087 5)

Type of application: DECEASED TRANSFER AND NEW OPERATING 7) LICENCE

Vehicle Type: MINIBUS

Region: NINGIZMU 1 11)

Gazette Number: LGKZNG19-2021-SEP 2)

Applicant Address: 4) 1878 KWA-MAKHUTHA P O AMANZIMTOTI DURBAN

4126

Existing Licence Holder Address: 1878 KWAMAKHUTHA 6) P O AMANZIMTOTI

KWA-ZULU NATAL Operating Licence Number: LGKZN1103000198

1 X 15 (SEATED) + 0 (STANDING)

2206QQ2209WC00050300 - KWAMAKHUTHA TO ISIPINGQ 12.1

220GO2229WC00050300 - KWAMAKHUTHA TO ISPINIGO
FROM KWAMAKHUTHA TAXI RANK MTHAMBO ROAD PASSING KWAMAKHUTHA WASTE WATER TURN RIGHT TO SECTION 9,10,11 TURN LEFT TO
KWAMAKHUTHA COMPREHENSIVE HIGH SCHOOL PASSING SIFISO SUPERMARKET TO KWAMAKHUTHA COMPREHENSIVE HIGH SCHOOL PASSING
KWAMAKHUTHA SPORTS GROUND PROCEED TO SECTION 19,20,21,22,23 PASSING GOSPEL CHURCH TURN RIGHT USING SOMPUKANE ROAD TO
TIOXIDE, EZIMBOKODWENI PASSING KUSAKUSA PRIMARY SCHOOL, ZUZUMCHUELE HIGH SCHOOL, PASSING EKUHLENGI HOSPITAL, ORIENT
PRIMARY SCHOOL LEFT INTO OLD MAIN ROAD, LEFT INTO PARDY ROAD AND PROCEED TO THE TAXI RANK IN PARDY ROAD, ISIPINGO, AND RETURN ALONG THE SAME ROUTE IN REVERSE.

8)

2209WC2206LS00148155 - FROM KWAMAKHUTHA TO DURBAN VIA ABOURTOWN

FROM A REGISTERED TAXI RANK IN KWAMAKHUTHA TURN RIGHT INTO M14N, PASS COASTAL COLLEGE ON THE LEFT, PASS KWAMAKHUTHA FROM A REGISTERED TAXI RANK IN KWAMAKHUTHA TURN RIGHT INTO M14N, PASS COASTAL COLLEGE ON THE LEFT, PASS KWAMAKHUTHA CLINICON THE RIGHT, PASS KWASHABALALA ON THE RIGHT, PASS KWAMAKHUTHA SERVICE STATION ON THE LEFT, TURN RIGHT INTO MASON ROADTURN LEFT TO JOIN M37 PASS SOUTHGATE INDUSTRIAL AREA, PROCEED TO CROSS THE FREEWAY OVER THE BRIDGE PASS MOSSKOLNIK ON RAMP, TURN LEFT TO JOIN KINGSWAY ROAD, (PROCEED TO PASS KINGSWAY HOSPITAL) TURN LEFT IN TO OPPENHEIMER ROAD AND PROCEED STRAIGHT INTO THE TAXI RANK IN ABOURTOWN. FROM ABOURTOWN MALL TURN LEFT INTO ABOUR ROAD, TURN RIGHT INTO DICKENS ROAD, TURN LEFT INTO M4 FREEWAYNORTH BOUND, PROCEED AND TURN LEFT INTO JACOBS OFF RAMP (DROP ONLY) BACK TO FREEWAY, TURN LEFT INTO MOORE ROAD, RIGHT INTO WARWICK AVENUE, RIGHT INTO ALICE STREET, RIGHT INTO GREY STREET, RIGHT INTO SMITH STREET, RIGHT INTO RUSSEL STREET, LEFT INTO ALEXANDRA STREET, AND PROCEED TO THE TAXI RANK IN NO: 108 AND RETURN USING THE SAME APPROVED ROUTE.

12.3 2209WC2209WC00148158 - FROM KWAMAKHUTHA TO ISIPINGO VIA ARBOURTOWN

FROM AN APPROVED TAXI RANK IN KWAMAKHUTHA TURN RIGHT INTO M14N PASS COASTAL COLLEGE ON THE LEFT PASS KWAMAKHUTHA CLINIC ON THE RIGHT, PASS KWASHABALALA, TURN LEFT INTO SOMPUKANE ROAD, PASS KWAMAKHUTHA SERVICE STATION ON THE RIGHT, TURN RIGHT NEXT TO THE FULL GOSPEL CHURCH (KWAMAKHUTHA CEMETERY ON THE RIGHT), PROCEED STRAIGHT IILL PASSING ZUZUMOHELE HIGH SCHOOL ON THE LEFT JOIN M37, TURN RIGHT INTO APRIS BRIDGE INTO KYNOCHROAD, PASS SIYADUMA DEPOT ON THE RIGHT, TURN LEFT INTO DICKEN ROAD, TURN RIGHT INTO OPPENHEIMER, PASS EZIMBOKODWENI RAILWAY STATION, TURN RIGHT INTO ARBOUR ROAD, AND PROCEED TO TAXI RANK IN ARBOUR TOWN. FROM ARBOUR TOWN TAXI RANK CROSS ARBOUR ROAD TO JOIN OPPENHEIMER ROAD, PASS CHICKEN LICKEN ON THE RIGHT, PASS SHELL GARAGE (GRANTS), ON THE LEFT, CROSS OVER THE FREEWAY, TURN LEFT INTO KINGS WAY ROAD, PROCEED TO PROSPECTOON ROAD, PASS DEPT OF HOME AFFAIRS ON THE LEFT, PASS TRADE CENTRE ON THE LEFT, TURN INTO ISIPINGO OLD MAIN ROAD, TURN RIGHT TO ARBOUR PROAD TO THE PROSPECTOON ROAD, PASS DEPT OF HOME AFFAIRS ON THE LEFT, PASS TRADE CENTRE ON THE LEFT, TURN INTO ISIPINGO OLD MAIN ROAD, TURN RIGHT TO ARBOUR PROAD TO CHICKEN DICKED TO PROSPECTOON ROAD, PASS DEPT OF HOME AFFAIRS ON THE LEFT, PASS TRADE CENTRE ON THE LEFT, TURN INTO ISIPINGO OLD MAIN ROAD, THE RIBNE BURN TO ARBOUR PROAD TO CHICKEN DICKING UP OR PASSENGERS. TURN RIGHT TO PARDY ROAD INTO KWAMAKHUTHA TAXI RANK NO:610. AND RETURN USING THE SAME ROUTE. NO PICKING UP OF PASSENGERS BETWEEN PROSPECTON ROAD AND PARDY ROAD ON THE ROUTE TO ISIPINGO.APPROVED.

12.4 2209WC2206ME00148160 - KWAMAKHUTHA TO ATHLONE PARK VIA ARBOURTOWN

FROM A REGISTERED TAXI RANK IN KWAMAKHUTHA TURN LEFT INTO M14S, TURN LEFT INTO M37E, PROCEED STRAIGHT PASS WOODHOUSE GARAGE, PASS THE SOUTH GATE INDUSTRIAL AREA ON THE RIGHT HAND SIDE, TURN LEFT TO CROSS OVER THE FREEWAY AND TURN LEFT INTO KINGSWAY ROAD, PASSKINGSWAY HOSPITAL ON THE LEFT. TURN LEFT INTO KING ROAD TURN LEFT INTO WARNER ROAD, TO ATHLONE PARK CENTRE IN RANK 66, TURN LEFT INTO LINXOUT ROAD, TURN RIGHT INTO DICKING ROAD, CROSS OVER THE FREEWAY, TURN RIGHT INTO ABOUR ROAD AND PROCEED TO TAXI RANK IN ARBOUTOWN, TURN TO KWAMAKHUTHA USING THE SAME ROUTEAPPROVEDCONDITIONS:THE APPLICANTS ARE ALLOWED TO RANK/PARK VEHICLES ACCORDING TO THE NUMBER OF BAYS ALLOCATED BY ARROUND MAIL

12.5 2206QO2209WC00050301 - MAKHUTHA TO ISIPINGO

FROM WADE ROAD EZIMANGWENI TURN RIGHT TO ADAMS ROAD STRAIGHT TO WOODHOUSE SUPERMARKET THEN TURN RIGHT M35, PASSING KWAMAKHUTHA CEMETERY, KWAMBONWA, TIOXIDE, EKHLENGENI HOSPITAL, ORIENT PRIMARY SCHOOL IN LOTUS PARK STRAIGHT TO ISIPINGO PARDY ROAD TAXI RANK DIRECT AND RETURN.

2206QO2209WC00050303 - KWAMAKHUTHA TO ISIPINGO 12.6



LGKZNG19-2021-SEP

REGION: ALL

Gazette Number: LGKZNG19-2021-SEP

Application Number: APP0131613 1)

Applicant: TR NKOSI 3) ID NO 7407305308082

Association: KWAMNYANDU TAXI OWNERS ASSOCIATION

Existing Licence Holder: TE NKOSI 5)

ID NO. 4708280611082

P 912 UMLAZI T/SHIP P O UMLAZI 4031

Applicant Address

Existing Licence Holder Address: P 912 UMLAZI T/SHIP 6)

P O UMLAZI

4031

Type of application: DECEASED TRANSFER AND NEW OPERATING LICENCE AND CONVERSION Operating Licence Number: 1276003 7) 8)

Vehicle Type: MINIBUS TAXI 9)

10)

2)

4)

1 X 9-16 (SEATED) + 0 (STANDING)

Region: NINGIZMU 2 11)

12.1

2206OB21004R00049765 - UMLAZI SECTION Z TO DURBAN METRO
FROM Z RANK, JOIN SPINAL ROAD, TURN RIGHT INTO SIMELNANE ROAD, TURN RIGHT INTO DINIZULU GROVE, TURN RIGHT INTO BHUBESI PLACE AA,
TURN RIGHT INTO NGWENYA GROVE, TURN RIGHT INTO BOYI SIMELANE AVENUE, LEFT INTO MUGABE ROAD, LEFT INTO SOUTH SPINAL ROAD AND PROCEED AS PER BOUTE 5

12.2 2206QB21004R00049766 - UMLAZI SECTION Z TO DURBAN METRO

FROM Z RANK, JOIN SOUTH SPINAL ROAD, TURN RIGHT INTO CHICAGO CRESCENT AA AND RETURN RIGHT INTO SOUTH SPINAL ROAD TO CC SECTION, SOUTH SPINAL ROAD, TURN INTO BHAMBATHA STREET, TURN INTO SHAKA CIRCLE (BB). TURN RIGHT INTO BHAMBATHA STREET, TURN LEFT INTO JECE LN, TURN RIGHT INTO MAFUKUZELA STREET, TURN LEFT INTO MANGHOBOZA CRESCENT, TURN LEFT INTO MYANDU ROAD, TURN RIGHT INTO NANDI ROAD, LEFT INTO MAFUKUZELA STREET, RIGHT INTO JEQE LN, LEFT INTO SOUTH SPINAL ROAD AND PROCEED AND PROCEED AS

2206QB21004R00049767 - UMLAZI SECTION Z TO DURBAN METRO 12.3

> FROM Z RANK JOIN ROAD 2403 TO PHASE 4.5.6.7.8, LEFT INTO ROAD 2456 INTO ROAD 2474 AND RETURN ALONG ROAD 2456, RIGHT INTO ROAD 2403, RIGHT INTO 107159, RIGHT INTO SOUTH SPINAL ROAD, TURN INTO (MR60), UMBUMBULU ROAD TO Y SECTION PHILANI AREA AND RETURN, TURN LEFT INTO MR60, RIGHT INTO ROAD 2103 U SECTION, TURN LEFT INTO ROAD 2108, RIGHT INTO MAYIBUYE DRIVE, TURN LEFT INTO GUM TREE CRESCENT, JOIN MAYIBUYE DRIVE AND PROCEED AS PER ROUTE 5.

2206QB21004R00049768 - UMLAZI SECTION Z TO DURBAN METRO 12.4

> FROM Z RANK JOIN MKHIWANE STREET, LEFT INTO MAYIBUYE DRIVE, TURN RIGHT INTO ROAD 1603, TURN RIGHT INTO UMDLEBE ROAD, RIGHT INTO BANANA ROAD, LEFT JOIN UMDLEBE ROAD, RIGHT INTO ROAD 1603 INTO ROAD 1703, 1702, UNIT 17, TURN RIGHT, JOIN MANGOSUTHU HIGHWAY AND PROCEED AS PER ROUTE 5.

12.5 2206QB21004R00049769 - UMLAZI SECTION Z TO DURBAN METRO

> 5.1 FROM Z RANK JOIN SOUTH SPINAL BOAD LEET INTO BOAD 2631 INTO KING SENZANGAKHONA CLOSE AND RETURN RIGHT INTO SOUTH SPINAL

> 5.2. FROM Z RANK JOIN MKHIWANE STREET, LEFT INTOMAYIBUYE DRIVE, TURN RIGHT INTO ROAD 1603, INTOEPHRAIM MDALA INTO MAPHUMULO ROAD, RIGHT INTOMANGOSUTHU HIGHWAY TO SOUTH COAST ROAD PASS WEMA, MOBENI, CLAIRWOOD, LEFT INTO EDWIN SWALES VCDRIVE RIGHT INTO SARNIA ROAD, INTO UMBILO ROAD, RIGHTINTO BEREA ROAD, LEFT INTO WARWICK AVENUE, RIGHT INTO ALICE STREET, RIGHT INTO MARKET ROAD AND PROCEED TO MARKET RANK 101/50, AND RETURN.

> 5.3. FROM MANGOSUTHU HIGHWAY, RIGHT INTO ROAD NO.12 AND PROCEED TURNING LEFT INTO EZIMBUZINI TAXI RANK OR PROCEED JOINING OLD SOUTH COAST ROAD, RIGHT INTO SOUTH COAST ROAD, PROCEED TO JOIN M4 INKOSI ALBERTLUTHULI FREEWAY AND PROCEED TO RANK 101/50.

5.4. FROM MANGOSUTHU HIGHWAY TURN LEFT INTO OFF RAMP "TO MSHIYENI HOSPITAL AND TURNING LEFT INTO AN ONRAMP TO MANGOSUTHU HIGHWAY INTO SOUTH COAST ROAD AND PROCEED TO THE M4 (INKOSI ALBERT LUTHULI FREEWAY). LEFT INTO MOORE ROAD OFF RAMP INTO WARWICK AVENUE, RIGHT INTO ALICE STREET, RIGHT INTO MARKET ROAD AND PROCEED TO RANK 101/50 ON MARKET ROAD.

5.5. FROM M4 RIGHT INTO WEST STREET INTO POINT ROAD, RIGHT "INTO BAY TERRACE, RIGHT INTO STANGER STREET, LEFT INTO ORDNANCE ROAD, INTO LEOPARD STREET, INTO WARWICK AVENUE, RIGHT INTO ALICE STREET, RIGHT INTO MARKET ROAD AND PROCEED TO RANK 101/50 ON MARKET ROAD AND RETURN SUBSTANTIALLY ALONG THE SAME ROUTE IN REVERSE.

5.6. FROM M4 LEFT INTO MOORE ROAD OFF RAMP INTO WARWICK "AVENUE, RIGHT INTO ALICE STREET, RIGHT INTO GREYSTREET, RIGHT INTO QUEEN STREET AND PROCEED TO RANK ON QUEEN OUTSIDE THE CATHEDRAL, RANK 101 AND RETURN SUBSTANTIALLY ALONG THE SAME ROUTE IN REVERSE



LGKZNG19-2021-SEP

REGION: ALL

Application Number: APP0131744 1)

Applicant: PF SHEZI 3) ID NO. 6911135634089

Association: PINETOWN TAXI OWNERS ASSOC.(HILL STREET)

Existing Licence Holder: MN MKHIZE 5)

ID NO. 6301230552081

Type of application: NORMAL TRANSFER 7)

Vehicle Type: MINIBUS 9)

Region: DURBAN WEST 11)

Gazette Number: LGKZNG19-2021-SEP

Applicant Address: 4) 770 ORANGE LANE LANGERFONTEIN MOLWENI 3652

Existing Licence Holder Address: 6) 1050 MAIN AVENUE

CLERMONT 3610

Operating Licence Number: LGKZN1503002540 8)

1 X 15 (SEATED) + 0 (STANDING) 10)

12.1 2206RK2209WC00049689 - PINETOWN TO ISIPINGO

> FROM PINETOWN HILL STREET TAXI RANK SAME AS UMLAZI NMR UP TO N2, LEFT EXIT 154 LEFT INTO GRIMSBY ROAD, PASS CLAIRWOOD HOSPITAL TAXI STOP, DROPPING PASSENGERS-TAKE RIGHT INTO M30/SOUTH COAST ROAD, LEFT INTO PRINCE MCWAYIZENI DRIVE, LEFT INTO OLD SOUTH COAST ROAD, LEFT INTO RIG DROPPING PASSENGERS, BECOMING JEFFELS ROAD, LEFT ALONG JEFFELS ROAD, RIGHT INTO OLD MAIN ROAD AND RANK AT THE INTERSECTION OF OLD MAIN ROAD AND PARDY ROAD. RETURN TRIP: RETURN TO M35/OLD MAIN ROAD, TURN RIGHT INTO R102 AND LEFT INTO N2 AND TAKE LEFT TO N3 TAKE LEFT INTO M13, TAKE LEFT EDEN ROAD, RIGHT M5/ STAPLETON ROAD, LEFT M31/OLD MAIN ROAD, TURN RIGHT INTO M35/OLD MAIN ROAD, TURN RIGHT M5/ STAPLETON ROAD, LEFT M31/OLD MAIN ROAD, TURN RIGHT M5/ STAPLETON ROAD, LEFT M31/OLD MAIN ROAD, TURN RIGHT M5/ STAPLETON ROAD, TURN RIGHT INTO CROMPTON STREET DROPPING PASSENGERS —TURN RIGHT INTO OLD MAIN ROAD, LEFT ANDERSON ROAD, LEFT STANFIELD LANE, RIGHT HILL STREET TAXI RANK.

2)

12.2 2206RK21004R00049691 - PINETOWN TO DURBAN.

> 5.1. FROM HILL STREET TAXI RANK, INTO HILL STREET, INTO ANDERSON ROAD, LEFT INTO OLD MAIN ROAD (M31) AN PROCEED TO JOIN INTO M13 AND PROCEED TO JOIN N3 TO DURBAN. UPON ENTERING DURBAN PROCEED LEFT TO BRICK FIELD ROAD TO DROP OFF ONLY AND RETURN INTO N3 AND TURN LEFT OFF THE N3 AT TOLLGATE TO DROP OFF ONLY. RETURN ONTO N3 AND PROCEED TO OLD DUTCH ROAD, TURN RIGHT INTO MARKET ROAD AND PROCEED TO RANK 122 TO DROP OFF AND PICK UP PASSENGERS. RETURN TO N3 AND PROCEED ALONG M13 INTO OLD MAIN ROAD (M31)AND TURN LEFT INTO ANDERSON STREET OR MOODIE STREET TO THE RANK IN HILL STREET.

5.2. FROM PINETOWN TAXI RANK, INTO HILL STREET, INTO ANDERSON ROAD, RIGHT INTO OLD MAIN ROAD (M31) AND PROCEED ALONG (M31 TO M13 BECOMING JAN SMUTS HIGHWAY, LEFT INTO BEREA ROAD NORTH AND PROCEED TO OLD DUTCH ROAD, RIGHT INTO MARKET ROAD TO RANK 122 AND RETURN ALONG THE SAME ROUTE IN REVERSE.

1.1. FROM PINETOWN HILL STREET TAXI RANK TURN RIGHT HILL STREET THEN JOINING ANDERSON ROAD - TURN LEFT AT THE ROBOT INTO OLD 1.1. FROM PINETOWN HILL STREET TAXI RANK TURN RIGHT HILL STREET THEN JOINING ANDERSON ROAD - TURN LEFT AT THE ROBOT INTO OLD MAIN RD, RIGHT INTO M13 PROCEED TO KLOOF TAXI STOP-DROPPING -TO GILLITS TAXI STOP DROPPING AND PICKING UP PASSENGERS. TO EMBERTON TAXI STOP DROPPING AND PICKING UP PASSENGERS JOIN N3-TO CLIFFDALE TAXI STOP DROPPING AND PICKING UP PASSENGERS -TO POLO PONY TAXI STOP DROPPING AND PICKING UP PASSENGERS -ON THE HAMMARSDALE INTERCHANGE TURN LEFT INTO P385 PASS WALLERS GARAGE TAXI STOP DROPPING AND PICKING UP PASSENGERS-HAMMARSDALE (WEBBER) TAXI STOP DROPPING AND PICKING UP PASSENGERS-HAMMARSDALE (WEBBER) TAXI STOP DROPPING AND PICKING UP PASSENGERS-TO UNIT (10) TAXI STOP DROPPING AND PICKING UP PASSENGERS-TO UNIT (10) TAXI STOP DROPPING AND PICKING UP PASSENGERS-UNIT 4(0) TAXI STOP DROPPING AND PICKING UP PASSENGERS-UNIT 4(0) TAXI STOP DROPPING AND PICKING UP PASSENGERS UNIT 4(0) TAXI STOP DROPPING AND PICKING UP PASSENGERS-UNIT 4(0) TAXI STOP DROPPING AND PICKING UP PASSENGERS UNIT 4(0) TAXI STOP DROPPING AND PICKING UP PASSENGERS UNIT 4(0) TAXI STOP DROPPING AND PICKING UP PA

NB : BOLITE TO BE OPERATED STRICTLY IN ACCORDANCE WITH AGREEMENT WITH MPLIMALANGA TAXLASSOCIATION - LIMITED TO 37 VEHICLES PER DAY

1.2 PINETOWN TAXI RANK TO HAMMARSDALE INDUSTRIAL AREA.

FROM PINETOWN HILL STREET TAXI RANK, RIGHT HILL STREET THEN JOINING ANDERSON ROAD TURN LEFT INTO OLD MAIN RD PROCEED AND TURN FROM PINETOWN HILL STREET TAXI RANK, RIGHT HILL STREET THEN JOINING ANDERSON ROAD TURN LEFT INTO OLD MAIN RD PROCEED AND TURN RIGHT INTO MIS PASS KLOOF, DROOPING AND PICKING UP PASSENGERS, TO GUITTS DROPPING AND PICKING UP PASSENGERS, TO EMBERTON DROPPING AND PICKING UP PASSENGERS, TO POLO PONY DROPPING AND PICKING UP PASSENGERS, TO POLO PONY DROPPING AND PICKING UP PASSENGERS, AND RETURN TO N3 AND PROCEED TO HAMMARSDALE INTERCHANGE, LEFT INTO P385 DROPPING AND PICKING UP PASSENGERS, TO WALLERS GARAGE, DROPPING AND PICKING UP PASSENGERS, TURN LEFT TOWARDS HAMMARSDALE INDUSTRIAL AREA, DROPPING AND PICKING UP PASSENGERS, TURN PASSENGERS, TURN LEFT TOWARDS HAMMARSDALE SHOPPING CENTRE DROPPING AND PICKING UP PASSENGERS, RETURN BACK TO PINETOWN ALONG THE SAME ROUTE DROPPING AND PICKING UP PASSENGERS, RETURN BACK TO PINETOWN ALONG THE SAME ROUTE IN REVERSE.

NB: ROUTE TO BE OPERATED STRICTLY IN ACCORDANCE WITH AGREEMENT WITH MPUMALANGA TAXI ASSOCIATION - LIMITED TO 37 VEHICLES

12.4 2206RK2206SA00049693 - PINETOWN TO PHOENIX

FROM PINETOWN HILL STREET TAXI RANK TURN RIGHT INTO HILL STREET, JOINING ANDERSON ROAD, RIGHT INTO OLD MAIN ROAD PICKING UP PASSENGERS, TURN LEFT AT ST. JOHNS AVENUE (M19), TURN LEFT INTO N2, INTO THE M41 OFF-RAMP INTO PHOENIX HIGHWAY AND PROCEED TO HILL STREET TAXI RANK IN REVERSE.

12.5 2206RK2206L700049690 - 4. PINETOWN TO SPRINGFIELD PARK.

FROM HILL STREET TAXI RANK INTO HILL STREET, INTO ANDERSON ROAD, RIGHT INTO OLD MAIN ROAD (M31) LEFT INTO ST. JOHNS AVENUE (M19), PROCEED ALONG M19 TO THE INTERSECTION WITH N2. TURNS LEFT SERVICE ROAD, RIGHT INANDA ROAD (M21) AND PROCEED TO SPRINGFIELD INDUSTRIAL PARK ALONG PALMFIELD ROAD (PICK UP AND DROP OFF) AND RETURN ALONG THE SAME ROUTE TO PINETOWN IN REVERSE.

NB: NO RANKING IS PERMITTED IN SPRINGFIELD AND PASSENGERS MAY ONLY BE PICKED UP AND OR SET AT DESIGNATED TAXI STOPS.



LGKZNG19-2021-SEP

REGION: ALL

Application Number: APP0131777 1)

Applicant: DX NXUMALO ID NO. 7706135622087 3)

Association: KWANDENGEZI TAXI OWNERS ASSOCIATION

Existing Licence Holder: NOT APPLICABLE **ID NO.** NOT APPLICABLE 5)

Type of application: NEW OPERATING LICENCE 7)

Vehicle Type: MINIBUS 9)

11) Region: DURBAN WEST Gazette Number: LGKZNG19-2021-SEP

Applicant Address: 4) PO BOX 1 ST WENDOLINS 3609

2)

Existing Licence Holder Address: NOT APPLICABLE 6)

8) Operating Licence Number: NOTAVAILABLE

1 X 15 (SEATED) + 0 (STANDING) 10)

2206RK21004R00048106 - KWANDENGEZI TO DURBAN METRO

FROM KWANDENGEZI TAXI RANK IN TOM-TOM ROAD, RIGHT INTO AND ALONG OLD MAIN ROAD, INTO THE M1 WHICH BEBOMCES HIGGINSON HIGHWAY IN AN EASTERLY DIRECTION AND PROCEED INTO GRIMSBY ROAD, INTO SOUTH COAST ROAD, INTO M7, INTO UMBILO ROAD, INTO WARWICK AVENUE, INTO ALICE STREET, LEFT INTO LEOPOLD STREET AND PROCEED TO CANNONGATE TAXI RANK, AND RETURN TO KWANDENGEZI TAXI RANK GENERALLY ALONG THE SAME ROOUTE IN THE OPPOSITE DIRECTION.

2.2 FROM KWANDENGEZI TAXI RANK IN TOM-TOM ROAD, RIGHT INTO AND ALONG OLD RICHMOND ROAD (MR518 WHICH BECOMES MR468), TURN LEFT INTO M1, PROCEED INTO AND ALONG RICHMOND ROAD TO THE ON-RAMP TO THE N3, TURN RIGHT ONTO THE N3 AND PROCEED ALONG THE WESTERN FREEWAY (EAST) INTO OLD DUTCH ROAD, INTO ALICE STREET, INTO SOLDIERS' WAY, RIGHT INTO QUEEN STREET, INTO PINE STREET, INTO RUSSEL STREET, LEFT INTO LEOPOLD STREET AND PROCEED TO CANNONGATE TAXI RANK, AND RETURN TO KWANDE-NGEZI TAXI RANK (SENERAL VALONG THE SAME ROUTE) IN THE OPPOSITE DIRECTION. GENERALLY ALONG THE SAME ROUTE IN THE OPPOSITE DIRECTION.

12.2 2206RK2206RK00048105 - KWANDENGEZI TO PINETOWN

FROM KWANDENGEZI TAXI RANK IN TOM-TOM ROAD, RIGHT INTO AND ALONG OLD RICHMOND ROAD (MR518 WHICH BECOMES MR468), TURN LEFT INTO THE M1, PROCEED INTO AND ALONG RICHMOND ROAD, INTO WESTMEAD AND BACK INTO RICHMOND ROAD, INTO AND ALONG OLD MAIN ROAD, TURN RIGHT INTO ANDERSON STREET TAXI RANK IN PINETOWN, AND RETURN TO KWANDENGEZI TAXI RANK AND RETURN USING THE SAME ROUTE.

KWANDENGEZI TO NEW GERMANY AND RETURN: FROM KWANDENGEZI TAXI RANK IN TOM-TOM ROAD, RIGHT INTO AND ALONG OLD RICHMOND ROAD, TURN LEFT INTO THE M1, PROCEED INTO AND ALONG RICHMOND ROAD, INTO AND ALONG OLD MAIN ROAD, INTO GROMPTON STREET, INTO SHEPSTONE ROAD (M32), INTO ESTON ROAD AND PROCEED TO ANDERSON STREET TAXI RANK ALONG CROMPTON STREET, LAUTH ROAD, GLENUGIE ROAD, OLD MAIN ROAD INTO ANDERSON STREET AND RETURN TO KWANDENGEZI TAXI RANK USING THE SAME ROUTE.



LGKZNG19-2021-SEP **REGION: ALL**

Application Number: APP0131778 1)

Applicant: DX NXUMALO ID NO. 7706135622087 3)

Association: KWANDENGEZI TAXI OWNERS ASSOCIATION

Existing Licence Holder: NOT APPLICABLE **ID NO.** NOT APPLICABLE 5)

Type of application: NEW OPERATING LICENCE 7)

Vehicle Type: MINIBUS 9)

11) Region: DURBAN WEST

Gazette Number: LGKZNG19-2021-SEP 2)

Applicant Address: 4) PO BOX 1 ST WENDOLINS 3609

Existing Licence Holder Address: NOT APPLICABLE 6)

8) Operating Licence Number: NOTAVAILABLE

1 X 15 (SEATED) + 0 (STANDING) 10)

12.1 2206RK21004R00048106 - KWANDENGEZI TO DURBAN METRO

FROM KWANDENGEZI TAXI RANK IN TOM-TOM ROAD, RIGHT INTO AND ALONG OLD MAIN ROAD, INTO THE M1 WHICH BEBOMCES HIGGINSON HIGHWAY IN AN EASTERLY DIRECTION AND PROCEED INTO GRIMSBY ROAD, INTO SOUTH COAST ROAD, INTO M7, INTO UMBILO ROAD, INTO WARWICK AVENUE, INTO ALICE STREET, LEFT INTO LEOPOLD STREET AND PROCEED TO CANNONGATE TAXI RANK, AND RETURN TO KWANDENGEZI TAXI RANK GENERALLY ALONG THE SAME ROOUTE IN THE OPPOSITE DIRECTION.

2.2 FROM KWANDENGEZI TAXI RANK IN TOM-TOM ROAD, RIGHT INTO AND ALONG OLD RICHMOND ROAD (MR518 WHICH BECOMES MR468), TURN LEFT INTO M1, PROCEED INTO AND ALONG RICHMOND ROAD TO THE ON-RAMP TO THE N3, TURN RIGHT ONTO THE N3 AND PROCEED ALONG THE WESTERN FREEWAY (EAST) INTO OLD DUTCH ROAD, INTO ALICE STREET, INTO SOLDIERS' WAY, RIGHT INTO QUEEN STREET, INTO PINE STREET, INTO RUSSEL STREET, LEFT INTO LEOPOLD STREET AND PROCEED TO CANNONGATE TAXI RANK, AND RETURN TO KWANDE-NGEZI TAXI RANK (SENERAL VALONG THE SAME ROUTE) IN THE OPPOSITE DIRECTION. GENERALLY ALONG THE SAME ROUTE IN THE OPPOSITE DIRECTION.

12.2 2206RK2206RK00048105 - KWANDENGEZI TO PINETOWN

FROM KWANDENGEZI TAXI RANK IN TOM-TOM ROAD, RIGHT INTO AND ALONG OLD RICHMOND ROAD (MR518 WHICH BECOMES MR468), TURN LEFT INTO THE M1, PROCEED INTO AND ALONG RICHMOND ROAD, INTO WESTMEAD AND BACK INTO RICHMOND ROAD, INTO AND ALONG OLD MAIN ROAD, TURN RIGHT INTO ANDERSON STREET TAXI RANK IN PINETOWN, AND RETURN TO KWANDENGEZI TAXI RANK AND RETURN USING THE SAME ROUTE.

KWANDENGEZI TO NEW GERMANY AND RETURN: FROM KWANDENGEZI TAXI RANK IN TOM-TOM ROAD, RIGHT INTO AND ALONG OLD RICHMOND ROAD, TURN LEFT INTO THE M1, PROCEED INTO AND ALONG RICHMOND ROAD, INTO AND ALONG OLD MAIN ROAD, INTO GROMPTON STREET, INTO SHEPSTONE ROAD (M32), INTO ESTON ROAD AND PROCEED TO ANDERSON STREET TAXI RANK ALONG CROMPTON STREET, LAUTH ROAD, GLENUGIE ROAD, OLD MAIN ROAD INTO ANDERSON STREET AND RETURN TO KWANDENGEZI TAXI RANK USING THE SAME ROUTE.



LGKZNG19-2021-SEP **REGION: ALL**

Application Number: APP0131779 1)

Applicant: DX NXUMALO ID NO. 7706135622087 3)

Association: KWANDENGEZI TAXI OWNERS ASSOCIATION

Existing Licence Holder: NOT APPLICABLE **ID NO.** NOT APPLICABLE 5)

Type of application: NEW OPERATING LICENCE 7)

Vehicle Type: MINIBUS 9)

11) Region: DURBAN WEST Gazette Number: LGKZNG19-2021-SEP

Applicant Address: 4) PO BOX 1 ST WENDOLINS 3609

2)

Existing Licence Holder Address: NOT APPLICABLE 6)

8) Operating Licence Number: NOTAVAILABLE

1 X 15 (SEATED) + 0 (STANDING) 10)

2206RK21004R00048106 - KWANDENGEZI TO DURBAN METRO

FROM KWANDENGEZI TAXI RANK IN TOM-TOM ROAD, RIGHT INTO AND ALONG OLD MAIN ROAD, INTO THE M1 WHICH BEBOMCES HIGGINSON HIGHWAY IN AN EASTERLY DIRECTION AND PROCEED INTO GRIMSBY ROAD, INTO SOUTH COAST ROAD, INTO M7, INTO UMBILO ROAD, INTO WARWICK AVENUE, INTO ALICE STREET, LEFT INTO LEOPOLD STREET AND PROCEED TO CANNONGATE TAXI RANK, AND RETURN TO KWANDENGEZI TAXI RANK GENERALLY ALONG THE SAME ROOUTE IN THE OPPOSITE DIRECTION.

2.2 FROM KWANDENGEZI TAXI RANK IN TOM-TOM ROAD, RIGHT INTO AND ALONG OLD RICHMOND ROAD (MR518 WHICH BECOMES MR468), TURN LEFT INTO M1, PROCEED INTO AND ALONG RICHMOND ROAD TO THE ON-RAMP TO THE N3, TURN RIGHT ONTO THE N3 AND PROCEED ALONG THE WESTERN FREEWAY (EAST) INTO OLD DUTCH ROAD, INTO ALICE STREET, INTO SOLDIERS' WAY, RIGHT INTO QUEEN STREET, INTO PINE STREET, INTO RUSSEL STREET, LEFT INTO LEOPOLD STREET AND PROCEED TO CANNONGATE TAXI RANK, AND RETURN TO KWANDE-NGEZI TAXI RANK (SENERAL VALONG THE SAME ROUTE) IN THE OPPOSITE DIRECTION. GENERALLY ALONG THE SAME ROUTE IN THE OPPOSITE DIRECTION.

12.2 2206RK2206RK00048105 - KWANDENGEZI TO PINETOWN

FROM KWANDENGEZI TAXI RANK IN TOM-TOM ROAD, RIGHT INTO AND ALONG OLD RICHMOND ROAD (MR518 WHICH BECOMES MR468), TURN LEFT INTO THE M1, PROCEED INTO AND ALONG RICHMOND ROAD, INTO WESTMEAD AND BACK INTO RICHMOND ROAD, INTO AND ALONG OLD MAIN ROAD, TURN RIGHT INTO ANDERSON STREET TAXI RANK IN PINETOWN, AND RETURN TO KWANDENGEZI TAXI RANK AND RETURN USING THE SAME ROUTE.

KWANDENGEZI TO NEW GERMANY AND RETURN: FROM KWANDENGEZI TAXI RANK IN TOM-TOM ROAD, RIGHT INTO AND ALONG OLD RICHMOND ROAD, TURN LEFT INTO THE M1, PROCEED INTO AND ALONG RICHMOND ROAD, INTO AND ALONG OLD MAIN ROAD, INTO GROMPTON STREET, INTO SHEPSTONE ROAD (M32), INTO ESTON ROAD AND PROCEED TO ANDERSON STREET TAXI RANK ALONG CROMPTON STREET, LAUTH ROAD, GLENUGIE ROAD, OLD MAIN ROAD INTO ANDERSON STREET AND RETURN TO KWANDENGEZI TAXI RANK USING THE SAME ROUTE.



LGKZNG19-2021-SEP

REGION: ALL

Gazette Number: LGKZNG19-2021-SEP

Application Number: APP0131781 1)

Applicant: NS KHANYILE ID NO. 8211155611085 3)

5)

Association: KWANDENGEZI TAXI OWNERS ASSOCIATION

Applicant Address 4) A 4711 MZWILILI ROAD KWA-NDENGEZI DURBAN

KWA-ZULU NATAL 3601

Existing Licence Holder: NOT APPLICABLE ID NO. NOT APPLICABLE

Existing Licence Holder Address: NOT APPLICABLE 6)

Type of application: NEW OPERATING LICENCE Vehicle Type: MINIBUS 9)

8) Operating Licence Number: NOTAVAILABLE

11) Region: DURBAN WEST

1 X 15 (SEATED) + 0 (STANDING) 10)

2206RK21004R00048106 - KWANDENGEZI TO DURBAN METRO

2)

FROM KWANDENGEZI TAXI RANK IN TOM-TOM ROAD, RIGHT INTO AND ALONG OLD MAIN ROAD, INTO THE M1 WHICH BEBOMCES HIGGINSON HIGHWAY IN AN EASTERLY DIRECTION AND PROCEED INTO GRIMSBY ROAD, INTO SOUTH COAST ROAD, INTO M7, INTO UMBILO ROAD, INTO WARWICK AVENUE, INTO ALICE STREET, LEFT INTO LEOPOLD STREET AND PROCEED TO CANNONGATE TAXI RANK, AND RETURN TO KWANDENGEZI TAXI RANK GENERALLY ALONG THE SAME ROOUTE IN THE OPPOSITE DIRECTION.

2.2 FROM KWANDENGEZI TAXI RANK IN TOM-TOM ROAD, RIGHT INTO AND ALONG OLD RICHMOND ROAD (MR518 WHICH BECOMES MR468), TURN LEFT INTO M1, PROCEED INTO AND ALONG RICHMOND ROAD TO THE ON-RAMP TO THE N3, TURN RIGHT ONTO THE N3 AND PROCEED ALONG THE WESTERN FREEWAY (EAST) INTO OLD DUTCH ROAD, INTO ALICE STREET, INTO SOLDIERS' WAY, RIGHT INTO QUEEN STREET, INTO PINE STREET, INTO RUSSEL STREET, LEFT INTO LEOPOLD STREET AND PROCEED TO CANNONGATE TAXI RANK, AND RETURN TO KWANDE-NGEZI TAXI RANK GENERALLY ALONG THE SAME ROUTE IN THE OPPOSITE DIRECTION.

12.2 2206RK2206RK00048105 - KWANDENGEZI TO PINETOWN

FROM KWANDENGEZI TAXI RANK IN TOM-TOM ROAD, RIGHT INTO AND ALONG OLD RICHMOND ROAD (MR518 WHICH BECOMES MR468), TURN LEFT INTO THE M1, PROCEED INTO AND ALONG RICHMOND ROAD, INTO WESTMEAD AND BACK INTO RICHMOND ROAD, INTO AND ALONG OLD MAIN ROAD, TURN RIGHT INTO ANDERSON STREET TAXI RANK IN PINETOWN, AND RETURN TO KWANDENGEZI TAXI RANK AND RETURN USING THE SAME ROUTE.

KWANDENGEZI TO NEW GERMANY AND RETURN: FROM KWANDENGEZI TAXI RANK IN TOM-TOM ROAD, RIGHT INTO AND ALONG OLD RICHMOND ROAD, TURN LEFT INTO THE M1, PROCEED INTO AND ALONG RICHMOND ROAD, INTO AND ALONG OLD MAIN ROAD, INTO CROMPTON STREET, INTO SHEPSTONE ROAD (M32), INTO ESTON ROAD AND PROCEED TO ANDERSON STREET TAXI RANK ALONG CROMPTON STREET, LAUTH ROAD, GLENUGIE ROAD, OLD MAIN ROAD INTO ANDERSON STREET AND RETURN TO KWANDENGEZI TAXI RANK USING THE SAME ROUTE.

5)



GAZETTE

LGKZNG19-2021-SEP

REGION: ALL

Application Number: APP0131783 1)

Applicant: NS KHANYILE ID NO. 8211155611085 3)

Association: KWANDENGEZI TAXI OWNERS ASSOCIATION

Gazette Number: LGKZNG19-2021-SEP **Applicant Address** 4)

A 4711 MZWILILI ROAD KWA-NDENGEZI DURBAN KWA-ZULU NATAL 3601

Existing Licence Holder Address: NOT APPLICABLE 6)

Type of application: NEW OPERATING LICENCE

Existing Licence Holder: NOT APPLICABLE ID NO. NOT APPLICABLE

Vehicle Type: MINIBUS 9) 11) Region: DURBAN WEST 8) Operating Licence Number: NOTAVAILABLE

1 X 14 (SEATED) + 0 (STANDING) 10)

2206RK21004R00048106 - KWANDENGEZI TO DURBAN METRO

2)

FROM KWANDENGEZI TAXI RANK IN TOM-TOM ROAD, RIGHT INTO AND ALONG OLD MAIN ROAD, INTO THE M1 WHICH BEBOMCES HIGGINSON HIGHWAY IN AN EASTERLY DIRECTION AND PROCEED INTO GRIMSBY ROAD, INTO SOUTH COAST ROAD, INTO M7, INTO UMBILO ROAD, INTO WARWICK AVENUE, INTO ALICE STREET, LEFT INTO LEOPOLD STREET AND PROCEED TO CANNONGATE TAXI RANK, AND RETURN TO KWANDENGEZI TAXI RANK GENERALLY ALONG THE SAME ROOUTE IN THE OPPOSITE DIRECTION.

2.2 FROM KWANDENGEZI TAXI RANK IN TOM-TOM ROAD, RIGHT INTO AND ALONG OLD RICHMOND ROAD (MR518 WHICH BECOMES MR468), TURN LEFT INTO M1, PROCEED INTO AND ALONG RICHMOND ROAD TO THE ON-RAMP TO THE N3, TURN RIGHT ONTO THE N3 AND PROCEED ALONG THE WESTERN FREEWAY (EAST) INTO OLD DUTCH ROAD, INTO ALICE STREET, INTO SOLDIERS' WAY, RIGHT INTO QUEEN STREET, INTO PINE STREET, INTO RUSSEL STREET, LEFT INTO LEOPOLD STREET AND PROCEED TO CANNONGATE TAXI RANK, AND RETURN TO KWANDE-NGEZI TAXI RANK GENERALLY ALONG THE SAME ROUTE IN THE OPPOSITE DIRECTION.

12.2 2206RK2206RK00048105 - KWANDENGEZI TO PINETOWN

FROM KWANDENGEZI TAXI RANK IN TOM-TOM ROAD, RIGHT INTO AND ALONG OLD RICHMOND ROAD (MR518 WHICH BECOMES MR468), TURN LEFT INTO THE M1, PROCEED INTO AND ALONG RICHMOND ROAD, INTO WESTMEAD AND BACK INTO RICHMOND ROAD, INTO AND ALONG OLD MAIN ROAD, TURN RIGHT INTO ANDERSON STREET TAXI RANK IN PINETOWN, AND RETURN TO KWANDENGEZI TAXI RANK AND RETURN USING THE SAME ROUTE.

KWANDENGEZI TO NEW GERMANY AND RETURN: FROM KWANDENGEZI TAXI RANK IN TOM-TOM ROAD, RIGHT INTO AND ALONG OLD RICHMOND ROAD, TURN LEFT INTO THE M1, PROCEED INTO AND ALONG RICHMOND ROAD, INTO AND ALONG OLD MAIN ROAD, INTO CROMPTON STREET, INTO SHEPSTONE ROAD (M32), INTO ESTON ROAD AND PROCEED TO ANDERSON STREET TAXI RANK ALONG CROMPTON STREET, LAUTH ROAD, GLENUGIE ROAD, OLD MAIN ROAD INTO ANDERSON STREET AND RETURN TO KWANDENGEZI TAXI RANK USING THE SAME ROUTE.



LGKZNG19-2021-SEP

REGION: ALL

Gazette Number: LGKZNG19-2021-SEP

Application Number: APP0131785 1)

Applicant: NS KHANYILE ID NO. 8211155611085 3)

5)

Association: KWANDENGEZI TAXI OWNERS ASSOCIATION

Applicant Address 4) A 4711 MZWILILI ROAD KWA-NDENGEZI DURBAN

KWA-ZULU NATAL 3607

Existing Licence Holder: NOT APPLICABLE ID NO. NOT APPLICABLE

Existing Licence Holder Address: NOT APPLICABLE 6)

Type of application: NEW OPERATING LICENCE

8) Operating Licence Number: NOTAVAILABLE

Vehicle Type: MINIBUS 9)

1 X 15 (SEATED) + 0 (STANDING)

11) Region: DURBAN WEST

10)

2206RK21004R00048106 - KWANDENGEZI TO DURBAN METRO

2)

FROM KWANDENGEZI TAXI RANK IN TOM-TOM ROAD, RIGHT INTO AND ALONG OLD MAIN ROAD, INTO THE M1 WHICH BEBOMCES HIGGINSON HIGHWAY IN AN EASTERLY DIRECTION AND PROCEED INTO GRIMSBY ROAD, INTO SOUTH COAST ROAD, INTO M7, INTO UMBILO ROAD, INTO WARWICK AVENUE, INTO ALICE STREET, LEFT INTO LEOPOLD STREET AND PROCEED TO CANNONGATE TAXI RANK, AND RETURN TO KWANDENGEZI TAXI RANK GENERALLY ALONG THE SAME ROOUTE IN THE OPPOSITE DIRECTION.

2.2 FROM KWANDENGEZI TAXI RANK IN TOM-TOM ROAD, RIGHT INTO AND ALONG OLD RICHMOND ROAD (MR518 WHICH BECOMES MR468), TURN LEFT INTO M1, PROCEED INTO AND ALONG RICHMOND ROAD TO THE ON-RAMP TO THE N3, TURN RIGHT ONTO THE N3 AND PROCEED ALONG THE WESTERN FREEWAY (EAST) INTO OLD DUTCH ROAD, INTO ALICE STREET, INTO SOLDIERS' WAY, RIGHT INTO QUEEN STREET, INTO PINE STREET, INTO RUSSEL STREET, LEFT INTO LEOPOLD STREET AND PROCEED TO CANNONGATE TAXI RANK, AND RETURN TO KWANDE-NGEZI TAXI RANK GENERALLY ALONG THE SAME ROUTE IN THE OPPOSITE DIRECTION.

12.2 2206RK2206RK00048105 - KWANDENGEZI TO PINETOWN

FROM KWANDENGEZI TAXI RANK IN TOM-TOM ROAD, RIGHT INTO AND ALONG OLD RICHMOND ROAD (MR518 WHICH BECOMES MR468), TURN LEFT INTO THE M1, PROCEED INTO AND ALONG RICHMOND ROAD, INTO WESTMEAD AND BACK INTO RICHMOND ROAD, INTO AND ALONG OLD MAIN ROAD, TURN RIGHT INTO ANDERSON STREET TAXI RANK IN PINETOWN, AND RETURN TO KWANDENGEZI TAXI RANK AND RETURN USING THE SAME ROUTE.

KWANDENGEZI TO NEW GERMANY AND RETURN: FROM KWANDENGEZI TAXI RANK IN TOM-TOM ROAD, RIGHT INTO AND ALONG OLD RICHMOND ROAD, TURN LEFT INTO THE M1, PROCEED INTO AND ALONG RICHMOND ROAD, INTO AND ALONG OLD MAIN ROAD, INTO CROMPTON STREET, INTO SHEPSTONE ROAD (M32), INTO ESTON ROAD AND PROCEED TO ANDERSON STREET TAXI RANK ALONG CROMPTON STREET, LAUTH ROAD, GLENUGIE ROAD, OLD MAIN ROAD INTO ANDERSON STREET AND RETURN TO KWANDENGEZI TAXI RANK USING THE SAME ROUTE.



LGKZNG19-2021-SEP

REGION: ALL

Application Number: APP0131802 1)

Applicant: MS NDLOVU ID NO. 7605075301084 3)

Association: KWANDENGEZI TAXI OWNERS ASSOCIATION

Existing Licence Holder: NOT APPLICABLE **ID NO.** NOT APPLICABLE 5)

Type of application: NEW OPERATING LICENCE 7)

Vehicle Type: MINIBUS 9)

11) Region: DURBAN WEST

Gazette Number: LGKZNG19-2021-SEP 2)

Applicant Address 4) 3334 38TH AVENUE CLERMONT 3610

Existing Licence Holder Address: 6) NOT APPLICABLE

8) Operating Licence Number: NOTAVAILABLE

1 X 15 (SEATED) + 0 (STANDING) 10)

12.1 2206RK21004R00048106 - KWANDENGEZI TO DURBAN METRO

FROM KWANDENGEZI TAXI RANK IN TOM-TOM ROAD, RIGHT INTO AND ALONG OLD MAIN ROAD, INTO THE M1 WHICH BEBOMCES HIGGINSON HIGHWAY IN AN EASTERLY DIRECTION AND PROCEED INTO GRIMSBY ROAD, INTO SOUTH COAST ROAD, INTO M7, INTO UMBILO ROAD, INTO WARWICK AVENUE, INTO ALICE STREET, LEFT INTO LEOPOLD STREET AND PROCEED TO CANNONGATE TAXI RANK, AND RETURN TO KWANDENGEZI TAXI RANK GENERALLY ALONG THE SAME ROOUTE IN THE OPPOSITE DIRECTION.

2.2 FROM KWANDENGEZI TAXI RANK IN TOM-TOM ROAD, RIGHT INTO AND ALONG OLD RICHMOND ROAD (MR518 WHICH BECOMES MR468), TURN LEFT INTO M1, PROCEED INTO AND ALONG RICHMOND ROAD TO THE ON-RAMP TO THE N3, TURN RIGHT ONTO THE N3 AND PROCEED ALONG THE WESTERN FREEWAY (EAST) INTO OLD DUTCH ROAD, INTO ALICE STREET, INTO SOLDIERS' WAY, RIGHT INTO QUEEN STREET, INTO PINE STREET, INTO RUSSEL STREET, LEFT INTO LEOPOLD STREET AND PROCEED TO CANNONGATE TAXI RANK, AND RETURN TO KWANDE-NGEZI TAXI RANK (SENERAL VALONG THE SAME ROUTE) IN THE OPPOSITE DIRECTION. GENERALLY ALONG THE SAME ROUTE IN THE OPPOSITE DIRECTION.

12.2 2206RK2206RK00048105 - KWANDENGEZI TO PINETOWN

FROM KWANDENGEZI TAXI RANK IN TOM-TOM ROAD, RIGHT INTO AND ALONG OLD RICHMOND ROAD (MR518 WHICH BECOMES MR468), TURN LEFT INTO THE M1, PROCEED INTO AND ALONG RICHMOND ROAD, INTO WESTMEAD AND BACK INTO RICHMOND ROAD, INTO AND ALONG OLD MAIN ROAD, TURN RIGHT INTO ANDERSON STREET TAXI RANK IN PINETOWN, AND RETURN TO KWANDENGEZI TAXI RANK AND RETURN USING THE SAME ROUTE.

KWANDENGEZI TO NEW GERMANY AND RETURN: FROM KWANDENGEZI TAXI RANK IN TOM-TOM ROAD, RIGHT INTO AND ALONG OLD RICHMOND ROAD, TURN LEFT INTO THE M1, PROCEED INTO AND ALONG RICHMOND ROAD, INTO AND ALONG OLD MAIN ROAD, INTO GROMPTON STREET, INTO SHEPSTONE ROAD (M32), INTO ESTON ROAD AND PROCEED TO ANDERSON STREET TAXI RANK ALONG CROMPTON STREET, LAUTH ROAD, GLENUGIE ROAD, OLD MAIN ROAD INTO ANDERSON STREET AND RETURN TO KWANDENGEZI TAXI RANK USING THE SAME ROUTE.



LGKZNG19-2021-SEP

REGION: ALL

Application Number: APP0131805 1)

Applicant: TM DLAMINI ID NO. 6506205251085 3)

Association: KWANDENGEZI TAXI OWNERS ASSOCIATION

Existing Licence Holder: NOT APPLICABLE 5) **ID NO.** NOT APPLICABLE

Type of application: NEW OPERATING LICENCE

Vehicle Type: MINIBUS 9)

Region: DURBAN WEST 11)

Gazette Number: LGKZNG19-2021-SEP 2)

Applicant Address: 4) 6510 THEMBENI KWA-NDENGEZI KWA-ZULU NATAL 3610

Existing Licence Holder Address: NOT APPLICABLE 6)

Operating Licence Number: NOTAVAILABLE 8)

10) 1 X 15 (SEATED) + 0 (STANDING)

2206RK21004R00048106 - KWANDENGEZI TO DURBAN METRO

FROM KWANDENGEZI TAXI RANK IN TOM-TOM ROAD, RIGHT INTO AND ALONG OLD MAIN ROAD, INTO THE M1 WHICH BEBOMCES HIGGINSON HIGHWAY IN AN EASTERLY DIRECTION AND PROCEED INTO GRIMSBY ROAD, INTO SOUTH COAST ROAD, INTO M7, INTO UMBILO ROAD, INTO WARWICK AVENUE, INTO ALICE STREET, LEFT INTO LEOPOLD STREET AND PROCEED TO CANNONGATE TAXI RANK, AND RETURN TO KWANDENGEZI TAXI RANK GENERALLY ALONG THE SAME ROOUTE IN THE OPPOSITE DIRECTION.

2.2 FROM KWANDENGEZI TAXI RANK IN TOM-TOM ROAD, RIGHT INTO AND ALONG OLD RICHMOND ROAD (MR518 WHICH BECOMES MR468), TURN LEFT INTO M1, PROCEED INTO AND ALONG RICHMOND ROAD TO THE N3, TURN RIGHT ONTO THE N3 AND PROCEED ALONG THE WESTERN FREEWAY (EAST) INTO OLD DUTCH ROAD, INTO ALICE STREET, INTO SOLDIERS' WAY, RIGHT INTO QUEEN STREET, INTO PINE STREET, INTO RUSSEL STREET, LEFT INTO LEOPOLD STREET AND PROCEED TO CANNONGATE TAXI RANK, AND RETURN TO KWANDE-NGEZI TAXI RANK (GENERALLY ALONG THE SAME ROUTE IN THE OPPOSITE DIRECTION. GENERALLY ALONG THE SAME ROUTE IN THE OPPOSITE DIRECTION

12.2 2206RK2206RK00048105 - KWANDENGEZI TO PINETOWN

> FROM KWANDENGEZI TAXI RANK IN TOM-TOM ROAD, RIGHT INTO AND ALONG OLD RICHMOND ROAD (MR518 WHICH BECOMES MR468), TURN LEFT INTO THE M1, PROCEED INTO AND ALONG RICHMOND ROAD, INTO WESTMEAD AND BACK INTO RICHMOND ROAD, INTO AND ALONG OLD MAIN ROAD TURN RIGHT INTO ANDERSON STREET TAXI RANK IN PINETOWN, AND RETURN TO KWANDENGEZI TAXI RANK AND RETURN USING THE SAME ROUTE

> KWANDENGEZI TO NEW GERMANY AND RETURN: FROM KWANDENGEZI TAXI RANK IN TOM-TOM ROAD, RIGHT INTO AND ALONG OLD RICHMOND ROAD, TURN LEFT INTO THE MI, PROCEED INTO AND ALONG RICHMOND ROAD, INTO AND ALONG OLD MAIN ROAD, INTO CROMPTON STREET, INTO SHEPSTONE ROAD (M32), INTO ESTON ROAD AND PROCEED TO ANDERSON STREET TAXI RANK ALONG CROMPTON STREET, LAUTH ROAD, GLENUGIE ROAD, OLD MAIN ROAD INTO ANDERSON STREET AND RETURN TO KWANDENGEZI TAXI RANK USING THE SAME ROUTE.



LGKZNG19-2021-SEP **REGION: ALL**

Application Number: APP0131806 1)

Applicant: LJ NXELE ID NO. 6304035646082 3)

Association: KWANDENGEZI TAXI OWNERS ASSOCIATION

Existing Licence Holder: NOT APPLICABLE 5) **ID NO.** NOT APPLICABLE

Type of application: NEW OPERATING LICENCE

Vehicle Type: MINIBUS 9)

Region: DURBAN WEST 11)

Gazette Number: LGKZNG19-2021-SEP 2)

Applicant Address: 4) 1633 9TH STREET CLERNAVILLE **PINETOWN** 3610

Existing Licence Holder Address: NOT APPLICABLE 6)

Operating Licence Number: NOTAVAILABLE 8)

10) 1 X 15 (SEATED) + 0 (STANDING)

12.1 2206RK21004R00048106 - KWANDENGEZI TO DURBAN METRO

FROM KWANDENGEZI TAXI RANK IN TOM-TOM ROAD, RIGHT INTO AND ALONG OLD MAIN ROAD, INTO THE M1 WHICH BEBOMCES HIGGINSON HIGHWAY IN AN EASTERLY DIRECTION AND PROCEED INTO GRIMSBY ROAD, INTO SOUTH COAST ROAD, INTO M7, INTO UMBILO ROAD, INTO WARWICK AVENUE, INTO ALICE STREET, LEFT INTO LEOPOLD STREET AND PROCEED TO CANNONGATE TAXI RANK, AND RETURN TO KWANDENGEZI TAXI RANK GENERALLY ALONG THE SAME ROOUTE IN THE OPPOSITE DIRECTION.

2.2 FROM KWANDENGEZI TAXI RANK IN TOM-TOM ROAD, RIGHT INTO AND ALONG OLD RICHMOND ROAD (MR518 WHICH BECOMES MR468), TURN LEFT INTO M1, PROCEED INTO AND ALONG RICHMOND ROAD TO THE N3, TURN RIGHT ONTO THE N3 AND PROCEED ALONG THE WESTERN FREEWAY (EAST) INTO OLD DUTCH ROAD, INTO ALICE STREET, INTO SOLDIERS' WAY, RIGHT INTO QUEEN STREET, INTO PINE STREET, INTO RUSSEL STREET, LEFT INTO LEOPOLD STREET AND PROCEED TO CANNONGATE TAXI RANK, AND RETURN TO KWANDE-NGEZI TAXI RANK (GENERALLY ALONG THE SAME ROUTE IN THE OPPOSITE DIRECTION. GENERALLY ALONG THE SAME ROUTE IN THE OPPOSITE DIRECTION

12.2 2206RK2206RK00048105 - KWANDENGEZI TO PINETOWN

> FROM KWANDENGEZI TAXI RANK IN TOM-TOM ROAD, RIGHT INTO AND ALONG OLD RICHMOND ROAD (MR518 WHICH BECOMES MR468), TURN LEFT INTO THE M1, PROCEED INTO AND ALONG RICHMOND ROAD, INTO WESTMEAD AND BACK INTO RICHMOND ROAD, INTO AND ALONG OLD MAIN ROAD TURN RIGHT INTO ANDERSON STREET TAXI RANK IN PINETOWN, AND RETURN TO KWANDENGEZI TAXI RANK AND RETURN USING THE SAME ROUTE

> KWANDENGEZI TO NEW GERMANY AND RETURN: FROM KWANDENGEZI TAXI RANK IN TOM-TOM ROAD, RIGHT INTO AND ALONG OLD RICHMOND ROAD, TURN LEFT INTO THE MI, PROCEED INTO AND ALONG RICHMOND ROAD, INTO AND ALONG OLD MAIN ROAD, INTO CROMPTON STREET, INTO SHEPSTONE ROAD (M32), INTO ESTON ROAD AND PROCEED TO ANDERSON STREET TAXI RANK ALONG CROMPTON STREET, LAUTH ROAD, GLENUGIE ROAD, OLD MAIN ROAD INTO ANDERSON STREET AND RETURN TO KWANDENGEZI TAXI RANK USING THE SAME ROUTE.



LGKZNG19-2021-SEP **REGION: ALL**

Application Number: APP0131810 1)

Applicant: TM NXELE ID NO. 6505125259087 3)

Association: KWANDENGEZI TAXI OWNERS ASSOCIATION

Existing Licence Holder: NOT APPLICABLE 5) **ID NO. NOT APPLICABLE**

Type of application: NEW OPERATING LICENCE

Vehicle Type: MIDIBUS

Region: DURBAN WEST 11)

Gazette Number: LGKZNG19-2021-SEP

Applicant Address: 4) SAME AS BELOW 3610

Existing Licence Holder Address: 6) NOT APPLICABLE

Operating Licence Number: NOTAVAILABLE 8)

1 X 22 (SEATED) + 0 (STANDING) 10)

2206BK21004B00048106 - KWANDENGEZI TO DURBAN METRO 12.1

2)

FROM KWANDENGEZI TAXI RANK IN TOM-TOM ROAD, RIGHT INTO AND ALONG OLD MAIN ROAD, INTO THE M1 WHICH BEBOMCES HIGGINSON HIGHWAY IN AN EASTERLY DIRECTION AND PROCEED INTO GRIMSBY ROAD, INTO SOUTH COAST ROAD, INTO M7, INTO UMBILO ROAD, INTO WARWICK AVENUE, INTO ALICE STREET, LEFT INTO LEOPOLD STREET AND PROCEED TO CANNONGATE TAXI RANK, AND RETURN TO KWANDENGEZI TAXI RANK GENERALLY ALONG THE SAME ROOUTE IN THE OPPOSITE DIRECTION.

2.2 FROM KWANDENGEZI TAXI RANK IN TOM-TOM ROAD, RIGHT INTO AND ALONG OLD RICHMOND ROAD (MR518 WHICH BECOMES MR468), TURN LEFT INTO M1, PROCEED INTO AND ALONG RICHMOND ROAD TO THE ON-RAMP TO THE N3, TURN RIGHT ONTO THE N3 AND PROCEED ALONG THE WESTERN FREEWAY (EAST) INTO OLD DUTCH ROAD, INTO ALICE STREET, INTO RUSSEL STREET, LEFT INTO LEOPOLD STREET, AND PROCEED TO CANNONGATE TAXI RANK, AND RETURN TO KWANDE-NGEZI TAXI RANK GENERALLY ALONG THE SAME ROUTE IN THE OPPOSITE DIRECTION.

2206RK2206RK00048105 - KWANDENGEZI TO PINETOWN

FROM KWANDENGEZI TAXI RANK IN TOM-TOM ROAD, RIGHT INTO AND ALONG OLD RICHMOND ROAD (MR518 WHICH BECOMES MR468), TURN LEFT INTO THE M1, PROCEED INTO AND ALONG RICHMOND ROAD, INTO WESTMEAD AND BACK INTO RICHMOND ROAD, INTO AND ALONG OLD MAIN ROAD, TURN RIGHT INTO ANDERSON STREET TAXI RANK IN PINETOWN, AND RETURN TO KWANDENGEZI TAXI RANK AND RETURN USING THE SAME ROUTE.

KWANDENGEZI TO NEW GERMANY AND RETURN: FROM KWANDENGEZI TAXI RANK IN TOM-TOM ROAD, RIGHT INTO AND ALONG OLD RICHMOND ROAD, TURN LEFT INTO THE MI, PROCEED INTO AND ALONG RICHMOND ROAD, INTO AND ALONG OLD MAIN ROAD, INTO CROMPTON STREET, INTO SHEPSTONE ROAD (M32), INTO ESTON ROAD AND PROCEED TO ANDERSON STREET TAXI RANK ALONG CROMPTON STREET, LAUTH ROAD, GLENUGIE ROAD, OLD MAIN ROAD INTO ANDERSON STREET AND RETURN TO KWANDENGEZI TAXI RANK USING THE SAME ROUTE.



LGKZNG19-2021-SEP

REGION: ALL

1) Application Number: APP0131844

3) Applicant: NA CELE ID NO. 6312251481084

Association: MTWALUME TAXI ASSOCIATION

5) Existing Licence Holder: NOT APPLICABLE ID NO. NOT APPLICABLE

7) Type of application: NEW OPERATING LICENCE

9) Vehicle Type: MINIBUS TAXI

11) Region: UGU-OGWINI

Gazette Number: LGKZNG19-2021-SEP

4) Applicant Address: P.O BOX 1012 HIBBERDENE 4220

6) Existing Licence Holder Address: NOT APPLICABLE

8) Operating Licence Number: 125719410) 1 X 9-16 (SEATED) + 0 (STANDING)

12.1 22064C21004R10049099 - MTWALUME TO DURBAN METRO

FROM MTWALUME TAXI RANK, TURTON, ALONG ISIPOFU ROAD UP TO THE N2 ALONG THE N2, INTO M4 (ALBERT LUTHULI FREEWAY), LEFT INTO MOORE ROAD OFF-RAMP, RIGHT INTO WARWICK AVENUE, LEFT INTO ETNA LANE AND PROCEED TO AN APPROVED TAXI RANK AT THE CORNER OF CANONGATE ROAD AND WARWICK AVENUE AND RETURN AS PER 1.1.

2)

FROM AN APPROVED TAXI RANK AT THE CORNER OF WARWICK AVENUE AND CAONGATE ROAD, LEFT INTO WARWICK AVENUE, RIGHT INTO ALICE STREET, RIGHT INTO MARKET ROAD, LEFT INTO MOORE ROAD, INTO M4 (ALBERT LUTHULI FREEWAY) ALONG THE M4, INTO THE M2 AND PROCEED AS DESCRIBED IN 1, TO THE MTWALUME TAXI RANK.

12.2 | 22064C2100HE00049100 - MTWALUME TO PORT SHEPSTONE

FROM MTWALUME TAXI RANK, ALONG ISIPOFU ROAD TO OLD MAIN ROAD (PORT SHEPSTONE AND HIBBERDENE) LEFT INTO HIBBERDENE SPAR TAXI RANK (DROP AND PICK UP) LEFT INTO PORT SHEPSTONE OLD MAIN ROAD, TURN RIGHT INTO BAISLY STREET, RIGHT INTO CONNOR STREET, LEFT INTO REYNOLD STREET, LEFT INTO NELSON MANDELA AVENUE, RIGHT INTO PORT SHEPSTONE TAXI RANK.

ALONG MAIN ROAD, RIGHT INTO ANGLICAN CHURCH ROAD, LEFT INTO NELSON MANDELA AVENUE, RIGHT INTO PORT SHEPSTONE TAXI RANK.

OLLONG MARBURGH ROAD INTO INDUSTRIAL AREA, DROP AND PICK AND RETURN INTO PORT SHEPSTONE TAXI RANK ALONG THE SAME ROUTE.

RETURN JOURNEY

ALONG NELSON MANDELA AVENUE RIGHT INTO REYNOLD STREET, LEFT INTO ACKEN STREET LEFT INTO DURBAN OLD MAIN ROAD TO HIBBERDENE AND INTO ISIPOFU OLD MAIN ROAD TO UMZUMBE MAGESTERIAL DISTRICT COURT AT TURTON INTO MTWALUME TAXI RANK.

SEFT INTO ISIPOFU ROAD TO MABHELENI SHAYA MOYA TAXI RANK, DROP AND PICK UP, AND RETURN TO MTWALUME TAXI RANK.

FROM MTWALUME TAXI RANK ALONG KWAHLONGWA TRIBAL AUTHORITY ROAD, RIGHT INTO PORT SHEPSTONE OLD MAIN ROAD, RIGHT INTO BAISLY STREET, LEFT INTO CONNOR STREET ALONG RIGHT INTO REYNOLD STREET INTO PORT SHEPSTONE TAXI RANK AND RETURN ALONG SAME ROUTE INTO REVERSE.

12.3 22064C22063U00047688 - 1.7 FROM MTWALUME TAXI RANK TO UMZUMBE

ALONG ISIPOFU ROAD P73 ALONG LEFT TURN INTO PEAKSTONE D895, ALONG LEFT TURN MSWILILI D946, ALONG RETURN FROM KWAHLONGWA STORE PICK AND DROP BACK TO MORRISONS CLINIC TAXI RANK D949 LEFT TURN INTO ETSHENI D950 PICK AND DROP ALONG KWAHLONGWA TRIBAL AUTHORITY TO HIBBERDENE.

ALONG KWAHLONGWA TRIBAL AUTHORITY ROAD RIGHT TURN INTO PORT SHEPSTONE OLD MAIN ROAD RIGHT TURN INTO BAISLY STREET ALONG LEFT TURN INTO CONNOR STREET ALONG RIGHT TURN TO REYNOLD STREET ALONG LEFT TURN TO PORT SHEPSTONE TAXI RANK.

RETURN JOURNEY

USE THE SAME ROUTES AS ABOVE. ALL LOCAL ROUTES DROP AND PICK UPS

12.4 22064C22063V00047687 - MTWALUME TO HIBBERDENE

ALONG MTWALUME TAXI RANK TO HIBBERDENE LEFT TURN INTO UMZINTO OLD MAIN ROAD, RIGHT TURN INTO MTWALUME STATION 79 RIGHT TURN INTO N2 FREEWAY ALONG LEFT TURN INTO HIBBERDENE SPAR TAXI RANK.

12.5 22064C22066V10049101 - MTWALUME TO UMZINTO

FROM MTWALUME TAXI RANK ALONG ISIPOFU OLD MAIN ROAD TO UMZINTO, RIGHT INTO MTWALUME STATION, NO 79, LEFT INTO N2 FREEWAY, LEFT INTO IFAFA BEACH, NO R84 (DROP AND PICK UP) AND RETURN TO N2 FREEWAY, ALONG N2, LEFT INTO PARK RYNIE AND PROCEED TO UMZINTO ALONG R104 WEST, RIGHT INTO UMZINTO AND PROCEED TO UMZINTO TAXI RANK.

FROM MTWALUME TAXI RANK LEFT INTO AND ALONG UMZINTO OLD MAIN ROAD, LEFT INTO ESPERANZA MAIN ROAD TO UMZINTO, RIGHT INTO UMZINTO MAIN ROAD AND PROCEED RIGHT INTO UMZINTO TAXI RANK.

OIT RIGHT INTO PARK RYNIE OLD MAIN ROAD AND PROCEED TO SCOTTBURGH HOSPITAL, RIGHT TURN INTO SCOTTBURGH TAXI RANK, DROP OFF, AND PROCEED ALONG THE SAME ROUTE TO UMZINTO.

RETURN JOURNEY

ALONG MAIN ROAD, R104 FROM UMZINTO, LEFT INTO PARK RYNIE ROAD RIGHT INTO N2 FREEWAY, LEFT INTO IFAFA BEACH, R84 DROP AND RETURN INTO N2 FREEWAY, LEFT INTO UMZUMBE RIGHT TURN ALONG MTWALUME WEST SIDE OF MTWALUME R79 LEFT INTO PORT SHESPTONE OLD MAIN ROAD ALONG ISIPOFU ROAD, RIGHT INTO MTWALUME TAXI RANK.

OR

ON FROM UMZINTO TAXI RANK ALONG MAIN ROAD RIGHT TURN INTO HIBBERDENE OLD MAIN RIGHT INTO MTWALUME TAXI RANK.



LGKZNG19-2021-SEP **REGION: ALL**

2206LS22066V10047685 - MTWALUME TO UMZINTO

FROM MTWALUME ALONG OLD MAIN ROAD UMZINTO RIGHT TURN INTO MTWALUME STATION NO.79,LEFT TURN INTO N2 FREEWAY LEFT TURN INTO IFAFA BEACH NO.84 DROP AND PICK UP BACK TO N2 FREEWAY ALONG LEFT TURN INTO PARK RYNIE UMZINTO 104 ALONG WEST OF PARK RYNIE TO UMZINTO, RIGHT TURN INTO UMZINTO ALONG LEFT TURN INTO UMZINTO TAXI RANK.

FROM MTWALUME TAXI RANK LEFT TURN INTO UMZINTO OLD MAIN ROAD ALONG LEFT TURN INTO ESPERANZA MAIN ROAD TO UMZINTO ALONG RIGHT INTO UMZINTO MAIN ROAD ALONG RIGHT TURN INTO UMZINTO TAXI RANK OR RIGHT TURN INTO PARK RYNIE OLD MAIN ROAD ALONG SCOTTBURGH HOSPITAL RIGHT TURN INTO SCOTTBURGH HOSPITAL RIGHT TURN INTO SCOTTBURGH TAXI RANK DROP OFF OR ALONG PENNINGTON DROP OFF RENISHAW STATION BACK TO UMZINTO TAXI RANK.

RETURN JOURNEY ALONG MAIN ROAD UMZINTO LEFT TURN INTO PARK RYNIE ROAD RIGHT TURN INTO N2 FREEWAY ALONG LEFT TURN INTO IFAFA BEACH 84 DROP BACK INTO N2 FREEWAY LEFT TURN INTO UMZUMBE RIGHT TURN ALONG MTWALUME 79 LEFT TURN INTO PORT SHEPSTONE OLD MAIN ROAD ALONG RIGHT TURN INTO MTWALUME TAXI RANK.

RETURN FROM UMZINTO TAXI RANK ALONG MAIN ROAD RIGHT TURN INTO HIBBERDENE OLD MAIN ROAD ALONG RIGHT TURNS MTWALUME TAXI

12.7 2206LS22067A10047684 - MTWALUME TO PORT SHEPSTONE

1.2 FROM MTWALUME TAXI RANK, ALONG OLD MAIN ROAD PORT SHEPSTONE AND HIBBERDENE TURN LEFT INTO HIBBERDENE SPAR TAXI RANK DROP AND PICK UP THEN TURN LEFT INTO PORT SHEPSTONE OLD MAIN ROAD ALONG RIGHT TURN INTO BAISLY STREET RIGHT TURN INTO CONNOR STREET ALONG LEFT TURN INTO REYNOLD STREET ALONG LEFT TURN INTO NELSON MANDELA AVENUE ALONG RIGHT TURN INTO PORT SHEPSTONE TAXI RANK.

ALONG OLD MAIN ROAD, RIGHT TURN INTO ANGLICAN CHURCH ROAD ALONG LEFT TURN INTO NELSON MANDELA AVENUE ALONG RIGHT TURN INTO PORT SHEPSTONE TAXI RANK OR ALONG MARBURGH ROAD INTO FACTORIES DROP AND PICK BACK INTO PORT SHEPSTONETAXI RANK.

1)

3)



GAZETTE

LGKZNG19-2021-SEP **REGION: ALL**

Application Number: APP0131845 Gazette Number: LGKZNG19-2021-SEP 2)

Applicant: NA CELE **Applicant Address:** 4) ID NO. 6312251481084 O BOX 1012 Association: MTWALUME TAXI ASSOCIATION HIBBERDENE

Existing Licence Holder: NOT APPLICABLE

5) **ID NO.** NOT APPLICABLE

Existing Licence Holder Address: 6)

NOT APPLICABLE

Type of application: NEW OPERATING LICENCE Operating Licence Number: 1260931 7) 8)

Vehicle Type: MINIBUS TAXI 1 X 9-16 (SEATED) + 0 (STANDING) 9) 10)

Region: UGU-OGWINI 11)

12.1 22064C21004B10049099 - MTWALUME TO DURBAN METRO

FROM MTWALUME TAXI RANK, TURTON, ALONG ISIPOFU ROAD UP TO THE N2 ALONG THE N2, INTO M4 (ALBERT LUTHULI FREEWAY), LEFT INTO MOORE ROAD OFF-RAMP, RIGHT INTO WARWICK AVENUE, LEFT INTO ETNA LANE AND PROCEED TO AN APPROVED TAXI RANK AT THE CORNER OF CANONGATE ROAD AND WARWICK AVENUE AND RETURN AS PER 1.1.

FROM AN APPROVED TAXI RANK AT THE CORNER OF WARWICK AVENUE AND CAONGATE ROAD, LEFT INTO WARWICK AVENUE, RIGHT INTO ALICE STREET, RIGHT INTO MARKET ROAD, LEFT INTO MOORE ROAD, INTO M4 (ALBERT LUTHULI FREEWAY) ALONG THE M4, INTO THE M2 AND PROCEED AS DESCRIBED IN 1, TO THE MTWALUME TAXI RANK.

12.2 22064C2100HE00049100 - MTWALUME TO PORT SHEPSTONE

FROM MTWALUME TAXI RANK, ALONG ISIPOFU ROAD TO OLD MAIN ROAD (PORT SHEPSTONE AND HIBBERDENE) LEFT INTO HIBBERDENE SPAR TAXI RANK (DROP AND PICK UP) LEFT INTO PORT SHEPSTONE OLD MAIN ROAD, TURN RIGHT INTO BAISLY STREET, RIGHT INTO CONNOR STREET, LEFT INTO REYNOLD STREET, LEFT INTO NELSON MANDELA AVENUE, RIGHT INTO PORT SHEPSTONE TAXI RANK.

ON ALONG MAIN ROAD, RIGHT INTO ANGLICAN CHURCH ROAD, LEFT INTO NELSON MANDELA AVENUE, RIGHT INTO PORT SHEPSTONE TAXI RANK.

ALONG MARBURGH ROAD INTO INDUSTRIAL AREA. DROP AND PICK AND RETURN INTO PORT SHEPSTONE TAXI RANK ALONG THE SAME ROUTE.

RETURN JOURNEY
ALONG NELSON MANDELA AVENUE RIGHT INTO REYNOLD STREET, LEFT INTO ACKEN STREET LEFT INTO DURBAN OLD MAIN ROAD TO HIBBERDENE
AND INTO ISIPOFU OLD MAIN ROAD TO UMZUMBE MAGESTERIAL DISTRICT COURT AT TURTON INTO MTWALUME TAXI RANK.

LEFT INTO ISIPOFU ROAD TO MABHELENI SHAYA MOYA TAXI RANK, DROP AND PICK UP, AND RETURN TO MTWALUME TAXI RANK

ON FROM MTWALUME TAXI RANK ALONG KWAHLONGWA TRIBAL AUTHORITY ROAD, RIGHT INTO PORT SHEPSTONE OLD MAIN ROAD, RIGHT INTO BAISLY STREET, LEFT INTO CONNOR STREET ALONG RIGHT INTO REYNOLD STREET INTO PORT SHEPSTONE TAXI RANK AND RETURN ALONG SAME ROUTE INTO REVERSE.

22064C22063U00047688 - 1.7 FROM MTWALUME TAXI RANK TO UMZUMBE 12.3

> ALONG ISIPOFU ROAD P73 ALONG LEFT TURN INTO PEAKSTONE D895. ALONG LEFT TURN MSWILLI D946. ALONG RETURN FROM KWAHLONGWA STORE PICK AND DROP BACK TO MORRISONS CLINIC TAXI RANK D949 LEFT TURN INTO ETSHENI D950 PICK AND DROP ALONG KWAHLONGWA TRIBAL AUTHORITY TO HIBBERDENE.

ALONG KWAHLONGWA TRIBAL AUTHORITY ROAD RIGHT TURN INTO PORT SHEPSTONE OLD MAIN ROAD RIGHT TURN INTO BAISLY STREET ALONG LEFT TURN INTO CONNOR STREET ALONG RIGHT TURN TO REYNOLD STREET ALONG LEFT TURN TO PORT SHEPSTONE TAXI RANK.

USE THE SAME ROUTES AS ABOVE. ALL LOCAL ROUTES DROP AND PICK UPS.

12.4 22064C22063V00047687 - MTWALUME TO HIBBERDENE

ALONG MTWALUME TAXI RANK TO HIBBERDENE LEFT TURN INTO UMZINTO OLD MAIN ROAD, RIGHT TURN INTO MTWALUME STATION 79 RIGHT TURN INTO N2 FREEWAY ALONG LEFT TURN INTO HIBBERDENE SPAR TAXI RANK.

12.5 22064C22066V10049101 - MTWALUME TO UMZINTO

FROM MTWALUME TAXI RANK ALONG ISIPOFU OLD MAIN ROAD TO UMZINTO, RIGHT INTO MTWALUME STATION, NO 79, LEFT INTO N2 FREEWAY, LEFT INTO IFAFA BEACH, NO R84 (DROP AND PICK UP) AND RETURN TO N2 FREEWAY, ALONG N2, LEFT INTO PARK RYNIE AND PROCEED TO UMZINTO ALONG R104 WEST, RIGHT INTO UMZINTO AND PROCEED TO UMZINTO TAXI RANK.

ON FROM MTWALUME TAXI RANK LEFT INTO AND ALONG UMZINTO OLD MAIN ROAD, LEFT INTO ESPERANZA MAIN ROAD TO UMZINTO, RIGHT INTO UMZINTO MAIN ROAD AND PROCEED RIGHT INTO UMZINTO TAXI RANK.

ON RIGHT INTO PARK RYNIE OLD MAIN ROAD AND PROCEED TO SCOTTBURGH HOSPITAL, RIGHT TURN INTO SCOTTBURGH TAXI RANK, DROP OFF, AND PROCEED ALONG THE SAME ROUTE TO UMZINTO

ALONG MAIN ROAD. R104 FROM UMZINTO. LEFT INTO PARK RYNIE ROAD RIGHT INTO N2 FREEWAY. LEFT INTO IFAFA BEACH. R84 DROP AND RETURN INTO N2 FREEWAY, LEFT INTO UMZUMBE RIGHT TURN ALONG MTWALUME WEST SIDE OF MTWALUME R79 LEFT INTO PORT SHESPTONE OLD MAIN ROAD ALONG ISIPOFU ROAD, RIGHT INTO MTWALUME TAXI RANK.

OR FROM UMZINTO TAXI RANK ALONG MAIN ROAD RIGHT TURN INTO HIBBERDENE OLD MAIN RIGHT INTO MTWALUME TAXI RANK.



LGKZNG19-2021-SEP **REGION: ALL**

2206LS22066V10047685 - MTWALUME TO UMZINTO

FROM MTWALUME ALONG OLD MAIN ROAD UMZINTO RIGHT TURN INTO MTWALUME STATION NO.79,LEFT TURN INTO N2 FREEWAY LEFT TURN INTO IFAFA BEACH NO.84 DROP AND PICK UP BACK TO N2 FREEWAY ALONG LEFT TURN INTO PARK RYNIE UMZINTO 104 ALONG WEST OF PARK RYNIE TO UMZINTO, RIGHT TURN INTO UMZINTO ALONG LEFT TURN INTO UMZINTO TAXI RANK.

FROM MTWALUME TAXI RANK LEFT TURN INTO UMZINTO OLD MAIN ROAD ALONG LEFT TURN INTO ESPERANZA MAIN ROAD TO UMZINTO ALONG RIGHT INTO UMZINTO MAIN ROAD ALONG RIGHT TURN INTO UMZINTO TAXI RANK OR RIGHT TURN INTO PARK RYNIE OLD MAIN ROAD ALONG SCOTTBURGH HOSPITAL RIGHT TURN INTO SCOTTBURGH HOSPITAL RIGHT TURN INTO SCOTTBURGH TAXI RANK DROP OFF OR ALONG PENNINGTON DROP OFF RENISHAW STATION BACK TO UMZINTO TAXI RANK.

RETURN JOURNEY ALONG MAIN ROAD UMZINTO LEFT TURN INTO PARK RYNIE ROAD RIGHT TURN INTO N2 FREEWAY ALONG LEFT TURN INTO IFAFA BEACH 84 DROP BACK INTO N2 FREEWAY LEFT TURN INTO UMZUMBE RIGHT TURN ALONG MTWALUME 79 LEFT TURN INTO PORT SHEPSTONE OLD MAIN ROAD ALONG RIGHT TURN INTO MTWALUME TAXI RANK.

RETURN FROM UMZINTO TAXI RANK ALONG MAIN ROAD RIGHT TURN INTO HIBBERDENE OLD MAIN ROAD ALONG RIGHT TURNS MTWALUME TAXI

12.7 2206LS22067A10047684 - MTWALUME TO PORT SHEPSTONE

1.2 FROM MTWALUME TAXI RANK, ALONG OLD MAIN ROAD PORT SHEPSTONE AND HIBBERDENE TURN LEFT INTO HIBBERDENE SPAR TAXI RANK DROP AND PICK UP THEN TURN LEFT INTO PORT SHEPSTONE OLD MAIN ROAD ALONG RIGHT TURN INTO BAISLY STREET RIGHT TURN INTO CONNOR STREET ALONG LEFT TURN INTO REYNOLD STREET ALONG LEFT TURN INTO NELSON MANDELA AVENUE ALONG RIGHT TURN INTO PORT SHEPSTONE TAXI RANK.

ALONG OLD MAIN ROAD, RIGHT TURN INTO ANGLICAN CHURCH ROAD ALONG LEFT TURN INTO NELSON MANDELA AVENUE ALONG RIGHT TURN INTO PORT SHEPSTONE TAXI RANK OR ALONG MARBURGH ROAD INTO FACTORIES DROP AND PICK BACK INTO PORT SHEPSTONETAXI RANK.



LGKZNG19-2021-SEP

REGION: ALL

Gazette Number: LGKZNG19-2021-SEP

Application Number: APP0131876 1)

Applicant: B PREMNAND 3) ID NO. 6709135250082

Association: TRENANCE PARK MINIBUS TAXI ASSOCIATION

Existing Licence Holder: NOT APPLICABLE 5)

Type of application: NEW OPERATING LICENCE

Region: GREATER NORTH 11)

ID NO. NOT APPLICABLE

Operating Licence Number: LGKZN1403000395 8)

Existing Licence Holder Address:

10) 1 X 9-16 (SEATED) + 0 (STANDING)

Applicant Address:

NOT APPLICABLE

PHOENIX KWA-ZULU NATAL

4068

10 PORTBRIDGE PLACE

Vehicle Type: MINIBUS TAXI 9)

2206U22206TX00142101 - VERULAM TO TRENANCE PARK

FROM RANK NO 126 MOSS STREET TURN RIGHT INTO WICK STREET PROCEED STRAIGHT INTO INANDA ROAD, PICK AND DROP TURN LEFT INTO COTTONWOOD DRIVE PICK AND DROP AT CIRCLE TURN LEFT ONTO MADRONA DRIVE, PICK AND DROP TURN LEFT INTO SOFTWOOD DRIVE, PICK AND DROP TURN RIGHT INTO TEAKWOOD DRIVE, PICK AND DROP TURN RIGHT INTO TANGERINE STREET, PICK LAND DROP TURN LEFT INTO MADRONA DRIVE, PICK AND DROP LEFT INTO COTTONWOOD DRIVE, PICK AND DROP TURN RIGHT INTO CEDAR STREET, PICK UP AND DROP, TURN RIGHT INTO TASMAN STREET, PICK LAND DROP, TURN LEFT INTO COTTONWOOD DRIVE PICK AND DROP, TURN RIGHT INTO TRENANCE DRIVE, PICK AND DROP ACROSS INANDA ROAD[PICK AND DROP) INTO CCEANWAVE ROAD (PICK AND DROP) TURN LEFT INTO OCEAN OYSTER ROAD (PICK AND DROP) TURN LEFT INTO OCEAN OYSTER ROAD (PICK AND DROP) TURN LEFT INTO OCEANWAVE (PICK AND DROP) TURN ROAD BECOMING WICK STREET TURN LEFT INTO MOSS STREET TAXI RANK.

2)

4)

6)

12.2 2206U22206U300142103 - VERULAM TO MOUNTVIEW TOWNSHIPS VIA GLENHAVEN SCHOOL, MOUNTVIEW SECONDARY & VERULAM INDUSTRIAL SITES

FROM TAXI RANK NO.126 MOSS STREET TURN RIGHT INTO WICK STREET PROCEED STRAIGHT INTO INANDA ROAD (PICK AND DROP) LEFT INTO AMORA DRIVE (PICK AND DROP) TURN LEFT INTO BRIDGEFORD DRIVE (PICK AND DRIVE) TURN AROUND ON BRIDGEFORD DRIVE (PICK AND DROP) TURN AROUND DRIDGEFORD DRIVE (PICK AND DROP) TURN LEFT INTO MOUNTVIEW DRIVE (PICK AND DROP) TURN LEFT INTO JACARANDA AVENUE, ACROSS INTO INANDA ROAD (PICK AND DROP) TURN LEFT INTO ROSEMARY DRIVE (PICK AND DROP) TURN RIGHT INTO CANNA PLACE (PICK AND DROP) TURN RIGHT DIANTHUS (PICK AND DROP) TURN LEFT INTO LARKSPUR DRIVE (PICK AND DROP) TURN RIGHT INTO GLENHAVEN DRIVE (PICK AND DROP) TURN LEFT INTO GLENKEN PROVED TO STAND RICK AND DROP) TURN RIGHT INTO GLENKEN PROVED TO STAND RICK AND DROP) TURN RIGHT INTO BLUEBERRY ROAD (PICK AND DROP) TURN RIGHT INTO DIANTHUS ROAD (PICK AND DROP) TURN LEFT INTO RICK AND DROP) TURN RIGHT INTO ROSEMARY DRIVE (PICK AND DROP) TURN RIGHT INTO FAIRVIEW DRIVE (PICK AND DROP) TURN RIGHT INTO TODD STREET (PICK AND DROP) TURN LEFT INTO RUSSOM STREET TO INDUSTRIAL SITES (PICK AND DROP) TURN RIGHT INTO POLLO STREET (PICK AND DROP) TURN LEFT INTO EAGLE ROAD (PICK AND DROP) TURN LEFT INTO DISSOM STREET (PICK AND DROP) TURN LEFT INTO BLOED TO THE RIGHT INTO DROP) TURN LEFT INTO RUSSOM STREET (PICK AND DROP) TURN RIGHT INTO COLOMBUS ROAD (PICK AND DROP) TURN RIGHT INTO RUSSOM STREET (PICK AND DROP) TURN LEFT INTO MOSS STREET RANK NO. 126.

12.3 2206U22206U000142104 - VERULAM TO REDCLIFFE

220002220000142104 VEIDEAM 10 112011112 FROM MOSS STREET (PICK AND DROP) TURN RIGHT INTO TODD STREET (PICK AND DROP). TURN LEFT INTO OAKLANDS DRIVE (PICK AND DROP), TURN LEFT INTO WESTBROOK DRIVE (PICK AND DROP) BECOMING FIRWOOD ROAD (PICK AND DROP), TURN LEFT SPORTWAY (PICK AND DROP), TURN LEFT SPORTWAY (PICK AND DROP), TURN LEFT SPORTWAY (PICK AND DROP), TURN LEFT INTO OAKDRIVE (PICK AND DROP), TURN LEFT INTO ORCHID DRIVE (PICK AND DROP), TURN LEFT INTO ORCHID DRIVE (PICK AND DROP), TURN LIEFT INTO DRIVE SERAL ROAD (PICK AND DROP), TURN RIGHT INTO DRIFFELS BRAAI ROAD (PICK AND DROP), TURN RIGHT INTO DRIFFELS BRAAI ROAD (PICK AND DROP), TURN RIGHT INTO DRIFFELS BRAAI ROAD (PICK AND DROP), TURN RIGHT INTO DRIFFELS BRAAI ROAD (PICK AND DROP), TURN RIGHT INTO BREAD (PICK AND DROP), TURN LEFT INTO IRELAND STREET (PICK AND DROP), TURN RIGHT INTO MOSS STREET TAXI RANK NO.126

2206U22206U20142109 - VERULAM TO EVEREST HEIGHTS
FROM MOSS STREET TAXI RANK NO.126 TURN LEFT INTO IRELAND STREET (PICK AND DROP), TURN RIGHT INTO TODD STREET (PICK AND DROP),
TURN RIGHT INTO HIMALAYA DRIVE (PICK AND DROP) CROSS THE FOUR WAD INTO INZA DRIVE (PICK AND DROP), TURN AROUND ON INCA DRIVE
(PICK AND DROP), TURN LEFT INTO HIMALAYA DRIVE (PICK AND DROP) PROCEED TO INFORMAL SETTLEMENTS ON HIMALAYA DRIVE (PICK AND
DROP), TURN LEFT INTO TODD STREET (PICK AND DROP) TURN RIGHT INTO MOSS STREET TO RANK NO.126. 12.4



LGKZNG19-2021-SEP

REGION: ALL

Application Number: APP0131880 1)

Applicant: B PREMNAND 3) ID NO. 6709135250082

Association: TRENANCE PARK MINIBUS TAXI ASSOCIATION

Existing Licence Holder: NOT APPLICABLE 5) **ID NO.** NOT APPLICABLE

Type of application: NEW OPERATING LICENCE

Vehicle Type: MINIBUS TAXI 9)

Region: GREATER NORTH 11)

Gazette Number: LGKZNG19-2021-SEP 2)

Applicant Address: 4) 10 PORTBRIDGE PLACE PHOENIX KWA-ZULU NATAL 4068

Existing Licence Holder Address: 6) NOT APPLICABLE

Operating Licence Number: LGKZN1403000268 8)

10) 1 X 9-16 (SEATED) + 0 (STANDING)

12.1 2206U22206TX00142101 - VERULAM TO TRENANCE PARK

FROM RANK NO 126 MOSS STREET TURN RIGHT INTO WICK STREET PROCEED STRAIGHT INTO INANDA ROAD, PICK AND DROP TURN LEFT INTO COTTONWOOD DRIVE PICK AND DROP AT CIRCLE TURN LEFT ONTO MADRONA DRIVE, PICK AND DROP TURN LEFT INTO SOFTWOOD DRIVE, PICK AND DROP TURN RIGHT INTO TEAKWOOD DRIVE, PICK AND DROP TURN RIGHT INTO TANGERINE STREET, PICK LAND DROP TURN LEFT INTO MADRONA DRIVE, PICK AND DROP LEFT INTO COTTONWOOD DRIVE, PICK AND DROP TURN LIGHT INTO CEDAR STREET, PICK UP AND DROP, TURN RIGHT INTO TASMAN STREET, PICK LAND DROP, TURN LEFT INTO COTTONWOOD DRIVE PICK AND DROP, TURN RIGHT INTO INANDA ROAD PICK AND DROP, TURN RIGHT INTO TRENANCE DRIVE, PICK AND DROP ACROSS INANDA ROAD[PICK AND DROP) INTO COEANWAVE ROAD (PICK AND DROP) TURN LEFT INTO OCEAN OYSTER ROAD (PICK AND DROP) TURN LEFT INTO OCEAN OYSTER ROAD (PICK AND DROP) TURN LEFT INTO OCEANWAVE (PICK AND DROP) TURN LEFT INTO OCEANWAVE ROAD (PICK AND DROP) TURN LEFT INTO OCEANWAVE (PICK AND DROP) TURN LEFT INTO OCEANWAVE (PICK AND DROP) TURN LEFT INTO SUNLARK DRIVE (PICK AND DROP) TURN RIGHT INTO OAKLANDS DRIVE (PICK AND DROP) TURN LEFT INTO MADA ROAD (PICK AND DROP) INANDA ROAD BECOMING WICK STREET TURN LEFT INTO MOSS STREET TAXI RANK.

12.2 2206U22206U300142103 - VERULAM TO MOUNTVIEW TOWNSHIPS VIA GLENHAVEN SCHOOL, MOUNTVIEW SECONDARY & VERULAM INDUSTRIAL SITES

FROM TAXI RANK NO.126 MOSS STREET TURN RIGHT INTO WICK STREET PROCEED STRAIGHT INTO INANDA ROAD (PICK AND DROP) LEFT INTO AMORA DRIVE (PICK AND DROP) TURN LEFT INTO BRIDGEFORD DRIVE (PICK AND DRIVE) TURN AROUND ON BRIDGEFORD DRIVE (PICK AND DROP) TURN AROUND DRIDGEFORD DRIVE (PICK AND DROP) TURN LEFT INTO MOUNTVIEW DRIVE (PICK AND DROP) TURN LEFT INTO JACARANDA AVENUE, ACROSS INTO INANDA ROAD (PICK AND DROP) TURN LEFT INTO ROSEMARY DRIVE (PICK AND DROP) TURN RIGHT INTO CANNA PLACE (PICK AND DROP) TURN RIGHT DIANTHUS (PICK AND DROP) TURN LEFT INTO LARKSPUR DRIVE (PICK AND DROP) TURN RIGHT INTO GLENHAVEN DRIVE (PICK AND DROP) TURN LEFT INTO GLENKEN PROVED TO STAND RICK AND DROP) TURN RIGHT INTO GLENKEN PROVED TO STAND RICK AND DROP) TURN RIGHT INTO BLUEBERRY ROAD (PICK AND DROP) TURN RIGHT INTO DIANTHUS ROAD (PICK AND DROP) TURN LEFT INTO RICK AND DROP) TURN RIGHT INTO ROSEMARY DRIVE (PICK AND DROP) TURN RIGHT INTO FAIRVIEW DRIVE (PICK AND DROP) TURN RIGHT INTO TODD STREET (PICK AND DROP) TURN LEFT INTO RUSSOM STREET TO INDUSTRIAL SITES (PICK AND DROP) TURN RIGHT INTO POLLO STREET (PICK AND DROP) TURN LEFT INTO EAGLE ROAD (PICK AND DROP) TURN LEFT INTO DISSOM STREET (PICK AND DROP) TURN LEFT INTO BLOED TO THE RIGHT INTO DEAGLE ROAD (PICK AND DROP) TURN RIGHT INTO FAIRVIEW DRIVE (PICK AND DROP) TURN RIGHT INTO TODD STREET (PICK AND DROP) TURN LEFT INTO RIGHT INTO DEAGLE ROAD (PICK AND DROP) TURN LEFT INTO RUSSOM STREET (PICK AND DROP) TURN RIGHT INTO DEAGLE ROAD (PICK AND DROP) TURN RIGHT INTO RUSSOM STREET (PICK AND DROP) TURN LEFT INTO MOSS STREET RANK NO. 126.

12.3 2206U22206U000142104 - VERULAM TO REDCLIFFE

220002220000142104 VEIDEAM 10 112011112 FROM MOSS STREET (PICK AND DROP) TURN RIGHT INTO TODD STREET (PICK AND DROP). TURN LEFT INTO OAKLANDS DRIVE (PICK AND DROP), TURN LEFT INTO WESTBROOK DRIVE (PICK AND DROP) BECOMING FIRWOOD ROAD (PICK AND DROP), TURN LEFT SPORTWAY (PICK AND DROP), TURN LEFT SPORTWAY (PICK AND DROP), TURN LEFT SPORTWAY (PICK AND DROP), TURN LEFT INTO OAKDRIVE (PICK AND DROP), TURN LEFT INTO OAKLEYVIEW (PICK AND DROP), TURN LEFT INTO OAKDRIVE (PICK AND DROP), TURN LIGHT INTO DEFFELSDRAJI ROAD (PICK AND DROP), TURN RIGHT INTO OAKFORD PRIORY STREET (PICK AND DROP) BECOMING TODD STREET (PICK AND DROP), TURN LEFT INTO IRELAND STREET (PICK AND DROP), TURN RIGHT INTO MOSS STREET TAXI RANK NO.126

12.4

2206U22206U20142109 - VERULAM TO EVEREST HEIGHTS
FROM MOSS STREET TAXI RANK NO.126 TURN LEFT INTO IRELAND STREET (PICK AND DROP), TURN RIGHT INTO TODD STREET (PICK AND DROP),
TURN RIGHT INTO HIMALAYA DRIVE (PICK AND DROP) CROSS THE FOUR WAD INTO INZA DRIVE (PICK AND DROP), TURN AROUND ON INCA DRIVE
(PICK AND DROP), TURN LEFT INTO HIMALAYA DRIVE (PICK AND DROP) PROCEED TO INFORMAL SETTLEMENTS ON HIMALAYA DRIVE (PICK AND
DROP), TURN LEFT INTO TODD STREET (PICK AND DROP) TURN RIGHT INTO MOSS STREET TO RANK NO.126.

5)



GAZETTE

LGKZNG19-2021-SEP

REGION: ALL

Application Number: APP0131945 1)

Applicant: SW NGUBANE ID NO. 6102225533080 3)

Association: AVOCA-HILLS DUFFS ROAD TAXI ASSOCIATION

Gazette Number: LGKZNG19-2021-SEP 2)

Applicant Address 4) 138 HULLET STREET FLAT NO 16 **KWADUKUZA**

4450

Existing Licence Holder Address: NOT APPLICABLE 6)

Type of application: NEW OPERATING LICENCE 7)

Existing Licence Holder: NOT APPLICABLE ID NO. NOT APPLICABLE

Vehicle Type: MINIBUS 9)

8) Operating Licence Number: NOTAVAILABLE

1 X 15 (SEATED) + 0 (STANDING) 10)

11) Region: GREATER NORTH

2206LS2206LS00054138 - AVOCA HILLS TO PHOENIX

FROM AVOCA HILLS QUARRY HEIGHTS DR. LEFT QUEEN NANDI DRIVE, RIGHT AVOCA HILLS DRIVE, TURN RIGHT TO P577 BECOMING R102, TURN LEFT INTO PHOENIX HIGHWAY, RIGHT INTO PARTHETON STREET, LEFT INTO PANDORA STREET, AND PROCEED TO THE PHOENIX TAXI RANK AND

12.2 2206LS2206LS00054140 - AVOCA HILLS TO POINT ROAD

> FROM AVOCA HILLS DR LEFT QUEEN NANDI DRIVE RIGHT QUARRY HEIGHTS DR TURN AROUND QUARRY HEIGHTS TURN RIGHT TO QUEEN NANDI DR. TURN RIGHT TO NORTH COAST ROAD, JOIN UMGENI ROAD TURN LEFT TO ARGYLE ROAD TURN RIGHT TO BRICKHILL ROAD JOIN POINT ROAD TURN RIGHT INTO FISHER STREET, INTO ALBERT STREET LEFT INTO CARLISTE STREET, LEFT INTO GREY STREET AND PROCEED TO THE RANK AND RETURN.

12.3 2206LS2206LS00054141 - AVOCA HILLS - CITY MARKET VIA DUFFS ROAD/QUARRY HEIGHT.

FROM AVOCA HILLS DR LEFT QUEEN NANDI DRIVE RIGHT QUARRY HEIGHTS DR TURN AROUND ON QUARRY HEIGHTS DRIVE TURN RIGHT TO QUEEN NANDI DR. TURN RIGHT TO NORTH COAST ROAD, JOIN UMGENI ROAD JOIN SOLDIERS WAY, RIGHT INTO QUEEN STREET INTO ALBERT STREET, RIGHT INTO VICTORIA STREET, LEFT INTO FIELD STREET, INTO ALBERT STREET, LEFT INTO CARLISE STREET, LEFT INTO GREY STREET AND PROCEED TO THE RANK AND RETURN.

12.4 2206LS2206LS00054142 - AVOCA HILLS TO CITY MARKET VIA DUFFS / QUARRY ROAD

FROM QUARRY HEIGHTS DR LEFT QUEEN NANDI DRIVE RIGHT JOIN AVOCA HILLS DR
TURN RIGHT P577 RIGHT M25/ KWAMASHU HIGHWAY JOIN NORTH COAST ROAD JOIN UMGENI ROAD JOIN SOLDIERS WAY TURN RIGHT TO LEOPOLD
STREET TURN RIGHT TO WARWICK AVENUE, CENTENARY ROAD, RIGHT CARLISE STREET, RIGHT INTO GREY STREET AND PROCEED TO THE TAXI RANK.

RETURN ROUTE: FROM GREY STREET TAXI RANK INTO LEPOLD STREET AND PROCEED AS PER THE DESCRIBED ABOVE



LGKZNG19-2021-SEP **REGION: ALL**

Application Number: APP0131988 1)

Applicant: N CHILIZA ID NO. 8003145414088 3)

Association: ZAMUKUTHULA TAXI ASSOCIATION

Existing Licence Holder: NOT APPLICABLE 5) **ID NO.** NOT APPLICABLE

Type of application: NEW OPERATING LICENCE

Region: UGU-OGWINI 11)

Vehicle Type: MINIBUS 9)

Gazette Number: LGKZNG19-2021-SEP 2)

Applicant Address: 4) PO BOX 62828 PORT SHEPSTONE KWAZULU-NATAL 4240

Existing Licence Holder Address: NOT APPLICABLE 6)

Operating Licence Number: LGKZN1003000201 8)

10) 1 X 15 (SEATED) + 0 (STANDING)

12.1 2100HE2100HE00142971 - ASSISI TO PORT SHEPSTONE

FROM ASSISI TAXI RANK, TURN LEFT ONTO ST FAITHS ROAD PROCEED ALONG ST FAITHS ROAD TOWARDS PORT SHEPSTONE, TURN RIGHT ONTO BOSTON DRIFT ROAD CROSS UMZIMKHULU RIVER, TURN LEFT TO KOIN UMZIMKHULU SUGAR MILL ROAD TOWARDS PORT SHEPSTONE TAXI AN BACK. STOPPING POINTS:FROM ASSISI TAXI RANK MGOLOMI TURN LEFT ONTO ST FAITHS ROAD, PICKING UP AND DROPPING OF PASSENGERS IN THE FOLLOWING AREAS: ASSISI, MANGQUZUKA SCHOOL, KWAMAYUNGUZA, CHIEF ROAD, MPAKAMENI, KWA MCHUNU, VUSHABA, GREENSIDE ESILENGENI, MPONGWANE ZULU, STINI, SHESHIGSA MAKHOWENI, TURN LEFT MASIDAWANE, LOUISIANA, THANELA, EBRIIDGINI, ESIBHANANENI, EZIMBALINI, PORT SHEPSTONE, AN BACK ALTERNATIVE: ASSISI TAXI RANK TO PORT SHEPSTONE VIA MARBURGFROM ASSISI TAXI RANK, TURN LEFT ONTO ST FAITHS ROAD PROCEED ALONG WITH ST FAITHS ROAD TOWARDS PORT SHEPSTONE, TUN RIGHT ONTO BOSTON DRIFT ACROSS UMZIMKHULU RIVER TURN RIGHT TO JOIN UMZIMKHULU SUGAR MILL ROAD TOWARDS MARBURG, TURN LEFT ONTO N2 MAIN HARING ROAD, PROCEED TOWARDS PORT SHEPSTONE, TURN LEFT PASS BYTE GARAGE, TAJ HOTEL, TURN LEFT ONTO PORT SHEPSTONE TAXI RANK AND BACK.STOPPING POINTS:FROM ASSISI TAXI RANK MGOLOMI TURN LEFT ONTO ST FAITHS ROAD, PICKING UP AND DROPPING OF PASSENGERS IN THE FOLLOWING AREAS: ASSISI, MANGQUZUKA SCHOOL, KWAMAYUNGUZA, CHIEF ROAD, MPAKAMENI, KWA MCHUNU, VUSHABA, GREENSIDE ESILENGENI, MPONGWANE ZULU, STINI, SHESHISA, MAKHOWENI, TURN LEFT MASIDAWANE, LOUISIANA, THANELA, EBRIIDGINI, EMSHININI, EMTHINI, PROTEA PARK, MARBURG (TAXI RANK), BYTE GARAGE, MBANGO VALLEY, TAJ HOTEL, PORT SHEPSTONE TAXI RANK AND BACK.



LGKZNG19-2021-SEP **REGION: ALL**

Application Number: APP0131993 1)

Applicant: MV NTULI 3) ID NO. 7304125862085

Association: BHEKISIZWE TAXI ASSOCIATION

Existing Licence Holder: NOT APPLICABLE 5) **ID NO. NOT APPLICABLE**

Type of application: NEW OPERATING LICENCE 7)

9) Vehicle Type: MINIBUS

Region: UTHUNGULU 11)

Gazette Number: LGKZNG19-2021-SEP

Applicant Address: 4) PO BOX 298 NKANDLA 3855

2)

Existing Licence Holder Address: 6) NOT APPLICABLE

Operating Licence Number: NOTAVAILABLE 8)

1 X 13 (SEATED) + 0 (STANDING) 10)

2207EP1205GJ10121271 - NKANDLA TO JOHANNESBURG CBD
FROM DOLWANE (NKANDLA) TAXI RANK TAKE P16/2 & P16/3 ROAD, TO R55, TURN LEFT TO R48, THEN LEFT TO R68 IN NQUTHU TO BLOOD RIVER
STREET, INTO R34, UTRECHT CONTINUE TO STOP STREET, TURN RIGHT INTO R23 VOLKSRUST ROAD, INTO LAINGNEK STREET, TURN LEFT INTO
JOUBERT STREET, RIGHT AGAIN INTO PIENAAR STREET IN VOLKSRUST, CONTINUE ALONG R23, INTO BOTHA STREET, RIGHT ON LOMBARD STREET,
LEFT TO R23, PASS ON KROGH STREET, IN STANDERTON, CONTINUE ON R23, PASS GREYLINGSTAD, BALFOUR, TURNING RIGHT INTO N3, CONTINUE
LEFT INTO M2 WEST, SET DOWN PASSENGERS, RIGHT INTO MAIN REEF ROAD, TURNING LEFT ON THE SAME STREET, JOIN JOHN PAGE ROAD, INTO
JEPPE STATION, TURN LEFT INTO COMMISSIONER STREET SET DOWN PASSENGERS, CONTINUE TURN RIGHT INTO VON WIELLIGH, SET DOWN
PASSENGERS, CONTINUE TURN LEFT INTO PLEIN STREET, SET DOWN PASSENGERS, CONTINUE TURN RIGHT INTO RISSIK STREET, SET DOWN
PASSENGERS, CONTINUE TURN RIGHT INTO DE VILIERS STREET, SET DOWN PASSENGERS, CONTINUE INTO PARK CITY IN THE MUNICIPALITY OF
JOHANNESBURG 12.1

FROM PARK CITY ON THE DE VILLIERS. TURN LEFT INTO HARRISON STREET, CONTINUE TURN LEFT INTO MARKET STREET, CONTINUE TURN RIGHT INTO JOHN PAGE INTO MAIN REEF TURN INTO M2, CONTINUE LEFT INTO FREEWAY, CONTINUE SAME ROUTE AS ON THE FORWARD JOURNEY

2207EP22068T10121256 - DOLWANE TO PIETERMARITZBURG

2207EP22088110121256 - DOLWANE 10 PIETEMMAHITZBURG
FROM (INKANDLA) DOLWANE TAXI RANK, TURN RIGHT ON P16/2, PICK UP AND SET DOWN, TO JOHNSON'S DRIFT UP TO KRANSKOP, PICK UP ON THE
STOP SIGN , TURN RIGHT SET DOWN TO JOIN R74, GO (RESTRICTED FROM PICKING UP AND SETTING DOWN) PASS KRANSKOP, BEFORE
GREYTOWN, TURN LEFT TO JOIN R33, GO AHEAD TO PASS MISAPH, AT THE STOP SIGN TURN LEFT TO JOIN R33 AND GREYTOWN ROAD, BHAMBATHA
ROAD, JUST BEFORE ENTERING THE TOWN (PIETERMARITZBURG), TURN RIGHT TO MASUKWANE TAXI RANK AND NOT RETURN TRIP.

12.3 2207EP2206LS10121257 - DOLWANE TO DURBAN FROM (NKANDLA) DOLWANE TAXI RANK, TURN RIGHT O JOIN R16/2, DOWN TO JOHNSON'S DRIFT UP TO KRANSKOP, ON THE STOP SIGN TURN RIGHT TO JOIN R74, PASS KRANSKOP, DOWN TO STANGER, PASS STANGER AND KEEP LEFT TO JOIN N2 TO DURBAN, TURN LEFT TO JOIN VICTORY STREET, TURN LEFT TO JOIN MARKET STREET, TURN LEFT TO MARKET TAXI RANK AND RETURN

2207EP2206Y410121267 - DOLWANE TO MELMOTH 12.4 FROM DOLWANE TAXI RANK, TURN LEFT TO JOIN P16/2. PICK UP AND SET DOWN PASSENGERS, GO AHEAD TILL Y-JUNCTION, WRITTEN QUDENI AND

FROM DOLLWAME TAX HAM, TURN LET TO JOIN FIDE, FICK OF AND SET DOWN PASSENGERS, GO AREAD THE TSJUNCTON, WHIT TEN UDDEN AND NOUTU, PICK UP AND SET DOWN PASSENGERS, GO AND PASSENGERS, TAKE THE RIGHT HAND TO JOIN P90, GO DOWN AND CROSS NSUZE BRIDGE, PICK UP AND SET DOWN PASSENGERS, GO AND PASS VULEKA, GO AHEAD AGAIN TILL STOP SIGN, TURN LEFT TO JOIN R68, GO ON AND CROSS MHLATHUZE BRIDGE, SET DOWN PASSENGERS, GO PASS KTAZA, STRAIGHT ON TILL STOP SIGN, TURN LIEFT TO JOIN R34, FROM ULUNDI, SET DOWN PASSENGERS, GO STRAIGHT TILL PASS GARAGE, TURN LEFT ON VICTORIA STREET, TURN LEFT AGAIN INTO MELMOTH TAXI RANK.

12.5 2207EP2206YH10121270 - 8.DOLWANE TO ULUNDI.

FROM (NKANDLA) DOLWANE TAXI RANK, TURN LEFT TO JOIN P16/2, PICK UP AND SET DOWN PASSENGERS, GO ON TILL Y-JUNCTION WRITTEN QUDENI AND NQUTU, PICK UP AND SET DOWN PASSENGERS, TAKE THE RIGHT HAND TO JOIN P90, PICK UP AND SET DOWN PASSENGERS, GO DOWN TILL NSUZE BRIDGE, GO ON AND PASS VULEKA TILL STOP SIGN, SET DOWN PASSENGERS ONLY, TURN LEFT TO JOIN P50/3, DRIVE 1KM, TURN RIGHT TO JOIN R66, ON AND CROSS MHLATHUZE BRIDGE, SET DOWN PASS KATAZA, JUST AFTER KATAZA, TURN LEFT, GO STRAIGHT PASS MTHONJANENI LODGE TILL STOP SIGN, TURN LEFT TO JOIN R66, GO DOWN TURN RIGHT TILL UNDER RAILWAY BRIDGE, TURN RIGHT TO ULUNDI TAXI RANK AND NO RETURN TRIPS.

12.6

2207EP22071T10121260 - DOLWANE TO ESHOWE
FROM (NKANDLA) DOLWANE TAXI RANK, TURN RIGHT TO JOIN P16/3, SET DOWN, PICK UP PASSENGERS, JUST BEFORE JOHNSONS DRIFT BRIDGE,
TURN LEFT TO JOIN P15, PICK UP AND SET DOWN PASSENGERS, GO AHEAD TILL NSUZE BRIDGE, PICK AND SET DOWN PASSENGERS, CROSS IT UP
TO LINDELA, AT THE STOP SIGN, SET DOWN PASSENGERS ONLY, RIGHT ON P15, GO AHEAD TILL STOP SIGN P50/2, TURN RIGHT, GO STRAIGHT AND
PASS GEORGE HOTEL AT ESHOWE, TAKE LEFT TO ESHOWE TAXI RANK AND RETURN.

12.7

2207EP2207EP00121259 - DOLWANE TO NKANDLA
FROM (NKANDLA) DOLWANE TAXI RANK, TURN LEFT TO JOIN PICK UP AND SET DOWN PASSENGERS P16/2, GO AHEAD TILL Y-JUNCTION, WRITTEN
QUDENI AND NQUTU, TAKE THE RIGHT HAND, JOIN P90, PICK UP AND SET DOWN PASSENGERS, GO ON TILL NSUZE BRIDGE, NO PICK UP AND SET
DOWN, CROSS IT GO ON AND PASS VULEKA ON THE TARRED ROAD TILL STOP SIGN, TURN RIGHT TO JOIN P50/3, GO STRAIGHT TO TOWN PASS
POLICE STATION, TURN RIGHT TO NKANDLA TAXI RANK AND RETURN

FROM (NKANDLA) DOLWANE TAXI RANK, TURN LEFT TO JOIN P16/2, PICK UP SET DOWN GO ON THE Y-JUNCTION, WRITTEN QUDENI AND NQUTU, TAKE THE LEFT HAND TO JOIN P16/3, PICK UP AND SET DOWN PASSENGERS, DIVE ON TO PASS EKOMBE POLICE STATION AND HOSPITAL, PASS QUDENI TAXI RANK, PASS MACHUWNINI CLINIC, UP TO SLUTSHANA PICK UP AND SET DOWN PASSENGERS, ON THE STOP SIGN TURN LEFT TO JOIN R68, SET DOWN PASSENGERS AND GO STRAIGHT TO NQUTU, AT THE 4 WAY STOP, TURN RIGHT TO SET DOWN PASSENGERS, TURN LEFT TO NQUTU TAXI RANK AND RETURN THE SAME AS ABOVE.

2207EP2207KA10121258 - DOLWANE TO KRANSKOP 12.9

FROM (NKANDLA) DOLWANE TAXI RANK, TURN RIGHT TO JOIN R16/2, PICK UP AND SET DOWN PASSENGERS TO JOHNSONS DRIFT, PICK UP AND SET DOWN PASSENGERS, CROSS THE TUGELA BRIDGE, GO UP AND PASS GCOTHOYI, PICK UP AND SET DOWN PASSENGERS, TILL TO KRANSKOP, AT THE STOP SIGN TURN RIGHT TO KRANSKOP TAXI RANK AND RETURN



LGKZNG19-2021-SEP **REGION: ALL**

Application Number: APP0131998 1)

Applicant: KD NGQULUNGA 3) ID NO. 6905056308087

Association: BHEKISIZWE TAXI ASSOCIATION

Existing Licence Holder: NOT APPLICABLE 5) **ID NO. NOT APPLICABLE**

Type of application: NEW OPERATING LICENCE 7)

Vehicle Type: MINIBUS 9)

Region: UTHUNGULU 11)

Gazette Number: LGKZNG19-2021-SEP 2)

Applicant Address: 4) PO BOX 605 NKANDLA 3855

Existing Licence Holder Address: 6)

NOT APPLICABLE

Operating Licence Number: NOTAVAILABLE 8)

1 X 13 (SEATED) + 0 (STANDING) 10)

2207EP1205GJ10121271 - NKANDLA TO JOHANNESBURG CBD
FROM DOLWANE (NKANDLA) TAXI RANK TAKE P16/2 & P16/3 ROAD, TO R55, TURN LEFT TO R48, THEN LEFT TO R68 IN NQUTHU TO BLOOD RIVER
STREET, INTO R34, UTRECHT CONTINUE TO STOP STREET, TURN RIGHT INTO R23 VOLKSRUST ROAD, INTO LAINGNEK STREET, TURN LEFT INTO
JOUBERT STREET, RIGHT AGAIN INTO PIENAAR STREET IN VOLKSRUST, CONTINUE ALONG R23, INTO BOTHA STREET, RIGHT ON LOMBARD STREET,
LEFT TO R23, PASS ON KROGH STREET, IN STANDERTON, CONTINUE ON R23, PASS GREYLINGSTAD, BALFOUR, TURNING RIGHT INTO N3, CONTINUE
LEFT INTO M2 WEST, SET DOWN PASSENGERS, RIGHT INTO MAIN REEF ROAD, TURNING LEFT ON THE SAME STREET, JOIN JOHN PAGE ROAD, INTO
JEPPE STATION, TURN LEFT INTO COMMISSIONER STREET SET DOWN PASSENGERS, CONTINUE TURN RIGHT INTO VON WIELLIGH, SET DOWN
PASSENGERS, CONTINUE TURN LEFT INTO PLEIN STREET, SET DOWN PASSENGERS, CONTINUE TURN RIGHT INTO RISSIK STREET, SET DOWN
PASSENGERS, CONTINUE TURN RIGHT INTO DE VILIERS STREET, SET DOWN PASSENGERS, CONTINUE INTO PARK CITY IN THE MUNICIPALITY OF
JOHANNESBURG 12.1

FROM PARK CITY ON THE DE VILLIERS. TURN LEFT INTO HARRISON STREET, CONTINUE TURN LEFT INTO MARKET STREET, CONTINUE TURN RIGHT INTO JOHN PAGE INTO MAIN REEF TURN INTO M2, CONTINUE LEFT INTO FREEWAY, CONTINUE SAME ROUTE AS ON THE FORWARD JOURNEY

2207EP22068T10121256 - DOLWANE TO PIETERMARITZBURG

2207EP22088110121256 - DOLWANE 10 PIETEMMAHITZBURG
FROM (INKANDLA) DOLWANE TAXI RANK, TURN RIGHT ON P16/2, PICK UP AND SET DOWN, TO JOHNSON'S DRIFT UP TO KRANSKOP, PICK UP ON THE
STOP SIGN , TURN RIGHT SET DOWN TO JOIN R74, GO (RESTRICTED FROM PICKING UP AND SETTING DOWN) PASS KRANSKOP, BEFORE
GREYTOWN, TURN LEFT TO JOIN R33, GO AHEAD TO PASS MISAPH, AT THE STOP SIGN TURN LEFT TO JOIN R33 AND GREYTOWN ROAD, BHAMBATHA
ROAD, JUST BEFORE ENTERING THE TOWN (PIETERMARITZBURG), TURN RIGHT TO MASUKWANE TAXI RANK AND NOT RETURN TRIP.

12.3 2207EP2206LS10121257 - DOLWANE TO DURBAN

FROM (NKANDLA) DOLWANE TAXI RANK, TURN RIGHT O JOIN R16/2, DOWN TO JOHNSON'S DRIFT UP TO KRANSKOP, ON THE STOP SIGN TURN RIGHT TO JOIN R74, PASS KRANSKOP, DOWN TO STANGER, PASS STANGER AND KEEP LEFT TO JOIN N2 TO DURBAN, TURN LEFT TO JOIN VICTORY STREET, TURN LEFT TO JOIN MARKET STREET, TURN LEFT TO MARKET TAXI RANK AND RETURN

2207EP2206Y410121267 - DOLWANE TO MELMOTH 12.4

FROM DOLWANE TAXI RANK, TURN LEFT TO JOIN P16/2. PICK UP AND SET DOWN PASSENGERS, GO AHEAD TILL Y-JUNCTION, WRITTEN QUDENI AND FROM DOLLWAME TAX HAM, TURN LET TO JOIN FIDE, FICK OF AND SET DOWN PASSENGERS, GO AREAD THE TSJUNCTON, WHIT TEN UDDEN AND NOUTU, PICK UP AND SET DOWN PASSENGERS, GO AND PASSENGERS, TAKE THE RIGHT HAND TO JOIN P90, GO DOWN AND CROSS NSUZE BRIDGE, PICK UP AND SET DOWN PASSENGERS, GO AND PASS VULEKA, GO AHEAD AGAIN TILL STOP SIGN, TURN LEFT TO JOIN R68, GO ON AND CROSS MHLATHUZE BRIDGE, SET DOWN PASSENGERS, GO PASS KTAZA, STRAIGHT ON TILL STOP SIGN, TURN LIEFT TO JOIN R34, FROM ULUNDI, SET DOWN PASSENGERS, GO STRAIGHT TILL PASS GARAGE, TURN LEFT ON VICTORIA STREET, TURN LEFT AGAIN INTO MELMOTH TAXI RANK.

12.5 2207EP2206YH10121270 - 8.DOLWANE TO ULUNDI.

FROM (NKANDLA) DOLWANE TAXI RANK, TURN LEFT TO JOIN P16/2, PICK UP AND SET DOWN PASSENGERS, GO ON TILL Y-JUNCTION WRITTEN QUDENI AND NQUTU, PICK UP AND SET DOWN PASSENGERS, TAKE THE RIGHT HAND TO JOIN P90, PICK UP AND SET DOWN PASSENGERS, GO DOWN TILL NSUZE BRIDGE, GO ON AND PASS VULEKA TILL STOP SIGN, SET DOWN PASSENGERS ONLY, TURN LEFT TO JOIN P50/3, DRIVE 1KM, TURN RIGHT TO JOIN R66, ON AND CROSS MHLATHUZE BRIDGE, SET DOWN PASS KATAZA, JUST AFTER KATAZA, TURN LEFT, GO STRAIGHT PASS MTHONJANENI LODGE TILL STOP SIGN, TURN LEFT TO JOIN R66, GO DOWN TURN RIGHT TILL UNDER RAILWAY BRIDGE, TURN RIGHT TO ULUNDI TAXI RANK AND NO RETURN TRIPS.

12.6

2207EP22071T10121260 - DOLWANE TO ESHOWE
FROM (NKANDLA) DOLWANE TAXI RANK, TURN RIGHT TO JOIN P16/3, SET DOWN, PICK UP PASSENGERS, JUST BEFORE JOHNSONS DRIFT BRIDGE,
TURN LEFT TO JOIN P15, PICK UP AND SET DOWN PASSENGERS, GO AHEAD TILL NSUZE BRIDGE, PICK AND SET DOWN PASSENGERS, CROSS IT UP
TO LINDELA, AT THE STOP SIGN, SET DOWN PASSENGERS ONLY, RIGHT ON P15, GO AHEAD TILL STOP SIGN P50/2, TURN RIGHT, GO STRAIGHT AND
PASS GEORGE HOTEL AT ESHOWE, TAKE LEFT TO ESHOWE TAXI RANK AND RETURN.

12.7

2207EP2207EP00121259 - DOLWANE TO NKANDLA
FROM (NKANDLA) DOLWANE TAXI RANK, TURN LEFT TO JOIN PICK UP AND SET DOWN PASSENGERS P16/2, GO AHEAD TILL Y-JUNCTION, WRITTEN
QUDENI AND NQUTU, TAKE THE RIGHT HAND, JOIN P90, PICK UP AND SET DOWN PASSENGERS, GO ON TILL NSUZE BRIDGE, NO PICK UP AND SET
DOWN, CROSS IT GO ON AND PASS VULEKA ON THE TARRED ROAD TILL STOP SIGN, TURN RIGHT TO JOIN P50/3, GO STRAIGHT TO TOWN PASS
POLICE STATION, TURN RIGHT TO NKANDLA TAXI RANK AND RETURN

FROM (NKANDLA) DOLWANE TAXI RANK, TURN LEFT TO JOIN P16/2, PICK UP SET DOWN GO ON THE Y-JUNCTION, WRITTEN QUDENI AND NQUTU, TAKE THE LEFT HAND TO JOIN P16/3, PICK UP AND SET DOWN PASSENGERS, DIVE ON TO PASS EKOMBE POLICE STATION AND HOSPITAL, PASS QUDENI TAXI RANK, PASS MACHUWNINI CLINIC, UP TO SLUTSHANA PICK UP AND SET DOWN PASSENGERS, ON THE STOP SIGN TURN LEFT TO JOIN R68, SET DOWN PASSENGERS AND GO STRAIGHT TO NQUTU, AT THE 4 WAY STOP, TURN RIGHT TO SET DOWN PASSENGERS, TURN LEFT TO NQUTU TAXI RANK AND RETURN THE SAME AS ABOVE.

2207EP2207KA10121258 - DOLWANE TO KRANSKOP 12.9

FROM (NKANDLA) DOLWANE TAXI RANK, TURN RIGHT TO JOIN R16/2, PICK UP AND SET DOWN PASSENGERS TO JOHNSONS DRIFT, PICK UP AND SET DOWN PASSENGERS, CROSS THE TUGELA BRIDGE, GO UP AND PASS GCOTHOYI, PICK UP AND SET DOWN PASSENGERS, TILL TO KRANSKOP, AT THE STOP SIGN TURN RIGHT TO KRANSKOP TAXI RANK AND RETURN



LGKZNG19-2021-SEP

REGION: ALL

Application Number: APP0132079 1)

Applicant: C NDLOVU ID NO. 6007105814080 3) Association: NOT AVAILABLE

Existing Licence Holder: NOT APPLICABLE **ID NO.** NOT APPLICABLE 5)

Type of application: NEW OPERATING LICENCE 7) Vehicle Type: MINIBUS 9)

11) Region: UTHUKELA

Gazette Number: LGKZNG19-2021-SEP 2)

Applicant Address: 4) P.O BOX 1187 EMONDLO 3105

Existing Licence Holder Address: NOT APPLICABLE 6)

Operating Licence Number: NOTAVAILABLE 8)

1 X 15 (SEATED) + 0 (STANDING) 10)

12.1

KZPRERC2841718 - SCHOLARS AND THEIR PERSONAL EFFECTS:
NO.251102 EMKHUMBANE TO LINDAKAHLE PRIMARY SCHOOL
FROM NO.251102 EMKHUMBANE TO LINDAKAHLE PRIMARY SCHOOL
FROM NO.251102 EMKHUMBANE JOIN MADRESINI ROAD PROCEED UNTIL HOME BASE SHOP TURN LEFT TO JOIN KHOKHOBA ROAD UNTIL HOUSE
OPPOSITE MATHENJANE STORE TAKE ONE CHILD KWAMBATHA PICK UP ONE CHILD AT BUTHELEZI PICK ONE CHILD MBATHA HOUSE PICK ONE
CHILD KWAMTHETHWA. TURN LEFT AND GO TO MADRESINI ROAD TURN RIGHT NEXT TO KWALIHLE STORE PICK THREE KIDS KWAXULU PICK ONE
KID KWA HADEBE AND ONE CHILD KWAMDONDO TURN LEFT AT MADRESINI ROAD TURN LEFT AND GO DOWN TO JOIN GOBINSIMBI ROAD, TURN
LEFT AT GOBINSIMBI AND TAKE ONE CHILD KWAMFUSI PROCEED WITH GOBINSIMBI OPPOSITE NDLOVU BUS STOP PICK UP 4 KIDS PROCEED TO
DANISA AND PICK UP 2 KIDS PROCEED TO PICK UP TWO KIDS AT MADONSELA HOUSE. TURN RIGHT TO MKHUMBANE AND PICK UP ON KID AT
BUTHELEZI HOUSE GO DOWN THE SAME STREET TAKE ONE KID BY NDLOVUS HOUSE. TURN LEFT PROCEED TO A SECTION AND PICK UP ONE KID
AT KHOZA HOUSE PROCEED MITH MGOZI UNTIL THE GARADGE TURN LEFT TO JOIN GOBINSIMBI ROAD GO STRAIGHT TO LINDAKAHLE PRIMARY
SCHOOL TO DROP OFF ALL KIDS.

IN THE AFTERNOON USE THE SAME ROUTE IN REVERSE.



LGKZNG19-2021-SEP **REGION: ALL**

Application Number: APP0132081 1)

Applicant: SATYWA FAMILY TRUST ID NO. IT000231/2021 3)

Association: GLENWOOD TAXI ASSOCIATION

Existing Licence Holder: EN SATYWA ID NO. 7702115527081

5)

Type of application: NORMAL TRANSFER

Vehicle Type: MINIBUS 9) 11) Region: UMGUNGUNDLOVU

Gazette Number: LGKZNG19-2021-SEP

Applicant Address: 53 MAGIC WAND CIRCLE CINDERALLA PARK 4) **PIETERMARITZBURG**

3201

2)

Existing Licence Holder Address: 53 MAGIC WAND CIRCLE 6) CINDERELLA PARK **PIETERMARITZBURG**

Operating Licence Number: LGKZN0403001900 8)

10) 1 X 15 (SEATED) + 0 (STANDING)

12.1 22068T22068T00051996 - TAMBOVILLE TERMINUS TO FREEDOM SQUARE TERMINUS NO.2 PMB.

FROM TAMBOVILLE TERMINUS INTO GL11-18.G11-19. INTO GL11-41,G11-35, INTO GL11-39 INTO GL1-31 ONTO BISHOPSTOWE ROAD INTO MANNING AVENUE RIGHT INTO EAST STREET, LEFT INTO CHURCH STREET, TO FREEDOM SQUARE TERMINAS NO.2.

FROM FREEWAY SQUARE TERMINUS NO.2 INTO OLD MARKET STREET LEFT INTO LONG MARKET STREET, LEFT INTO MURPHY STREET, RIGHT INTO CHURCH STREET, RIGHT INTO EAST STREET, LEFT INTO MANNING AVENUE INTO BISHOPSTOWE ROAD, INTO GL 11-31,GL11-35,GL11-41,GL11-31,GL11-19, TO TAMBOVILLE TERMINUS AT GL11-18

22068T22068T00051998 - GLENWOOD TERMINUS - LES VAN WYK TO FREEDOM SQUARE NO.2 PMB. 12.2

FROM GLENWOOD TERMINUS ON LES VAN WYK INTO BISHOPSTOWE ROAD INTO MANNING AVENUE RIGHT INTO EAST STREET, LEFT INTO CHURCH STREET, TO FREEDOM SQUARE TERMINUS NO.2.

OUTWARD ROUTE.

FROM FREEDOM SQUARE TERMINUS NO 2 INTO OLD MARKET STREET LEFT INTO LONG MARKET STREET. LEFT INTO MURPHY STREET, RIGHT INTO CHURCH STREET, RIGHT INTO EAST STREET, LEFT INTO MANNING AVENUE INTO BISHOPSTOWE ROAD TO TERMINUS AT LES VAN WYK, GLENWOOD.



LGKZNG19-2021-SEP

REGION: ALL

Gazette Number: LGKZNG19-2021-SEP

Application Number: APP0132082 1)

Applicant: SATYWA FAMILY TRUST ID NO. 1T000231/2021 3)

Association: GLENWOOD TAXI ASSOCIATION

Existing Licence Holder: EN SATYWA ID NO. 7702115527081 5)

Existing Licence Holder Address: 53 MAGIC WAND CIRCLE CINDERELLA PARK 6)

PIETERMARITZBURG 3201

Applicant Address: 53 MAGIC WAND CIRCLE CINDERELLA PARK

PIETERMARITZBURG

3201

Type of application: NORMAL TRANSFER Operating Licence Number: LGKZN0403002502 8)

Vehicle Type: MINIBUS 1 X 15 (SEATED) + 0 (STANDING) 10)

11) Region: UMGUNGUNDLOVU

22068T22068T00051996 - TAMBOVILLE TERMINUS TO FREEDOM SQUARE TERMINUS NO.2 PMB.

FROM TAMBOVILLE TERMINUS INTO GL11-18,G11-19, INTO GL11-41,G11-35, INTO GL11-39 INTO GL1-31 ONTO BISHOPSTOWE ROAD INTO MANNING AVENUE RIGHT INTO EAST STREET, LEFT INTO CHURCH STREET, TO FREEDOM SQUARE TERMINAS NO.2.

2)

4)

OUTWARD ROUTE.

FROM FREEWAY SQUARE TERMINUS NO.2 INTO OLD MARKET STREET LEFT INTO LONG MARKET STREET, LEFT INTO MURPHY STREET, RIGHT INTO CHURCH STREET, RIGHT INTO EAST STREET, LEFT INTO MANNING AVENUE INTO BISHOPSTOWE ROAD, INTO GL 11-31,GL11-35,GL11-41,GL11-31,GL11-19, TO TAMBOVILLE TERMINUS AT GL11-18

12.2 22068T22068T00051998 - GLENWOOD TERMINUS - LES VAN WYK TO FREEDOM SQUARE NO.2 PMB.

FROM GLENWOOD TERMINUS ON LES VAN WYK INTO BISHOPSTOWE ROAD INTO MANNING AVENUE RIGHT INTO EAST STREET, LEFT INTO CHURCH STREET, TO FREEDOM SQUARE TERMINUS NO.2.

OUTWARD ROUTE.

FROM FREEDOM SQUARE TERMINUS NO.2 INTO OLD MARKET STREET LEFT INTO LONG MARKET STREET, LEFT INTO MURPHY STREET, RIGHT INTO CHURCH STREET, RIGHT INTO EAST STREET, LEFT INTO MANNING AVENUE INTO BISHOPSTOWE ROAD TO TERMINUS AT LES VAN WYK, GLENWOOD.



LGKZNG19-2021-SEP **REGION: ALL**

Application Number: APP0132122 1)

Applicant: G DLAMINI ID NO. 6209106011084 3)

5)

Association: QADI-NYUSWA TAXI OWNERS ASSOCIATION

Gazette Number: LGKZNG19-2021-SEP 2)

Applicant Address: 4) P O BOX 452 BOTHA'S HILL **PINETOWN** KWA-ZULU NATAL

3660

Existing Licence Holder Address: NOT APPLICABLE 6)

Type of application: NEW OPERATING LICENCE 7)

Existing Licence Holder: NOT APPLICABLE **ID NO.** NOT APPLICABLE

Vehicle Type: MINIBUS TAXI 9)

8) 1 X 9-16 (SEATED) + 0 (STANDING)

10)

Operating Licence Number: LKNKZN015200

11) Region: DURBAN WEST

21004R21004R00047933 - NYUSWA TO PINETOWN
FROM QADI/NYUSWA RANK ALONG UNNAMED ROADS THROUGH SHELELE, MGOGOZI, MABEDLANA, MLAMBO, MKHIZWANE, EZITHOLENI,
MATHEBETHU, MNAMATHA, SHAYAMOYA, SIKHELEKEHLENI, INTO OLD MAIN ROAD PASS VALLEY TRUST, QADI EXTENSION, BOTHA'S HILL, BOTHA'S
HILL STATION, PASS KEARSNEY COLLEGE, INTO MKHIZE ROAD, ASSAGAY ROAD, ALONG THE M13 TO HILLCREST TAXI RANK IN INANDA ROAD,
RETURN TO THE M13, PASS POLICE STATION, HILDENE, WISTON PARK, GILLETS, MAYTIME CENTRE, KLOOF SHOPPING CENTRE, PROCEED ALONG
THE M13 THROUGH FIELD'S HILL TO THE INTERSECTION WITH OLD MAIN ROAD AND RICHMOND ROAD.

ALTERNATE:
TURN LEFT INTO OLD MAIN ROAD IN PINETOWN AND PROCEED TO ANDERSON STREET TAXI RANK AND RETURN TO THE STARTING POINT ALONG
THE SAME ROUTE IN THE OPPOSITE DIRECTION.

TURN RIGHT INTO RICHMOND ROAD, LEFT INTO TRAFFORD ROAD, HILLCLIMB ROAD, SUZUKA ROAD, KYALAMI ROAD, CIRCUIT ROAD, MALCOLM ROAD, CLARK ROAD, MOSS ROAD, ALEXANDER ROAD, BACK IN TO RICHMOND ROAD, INTO OLD MAIN ROAD, LEFT INTO ANDERSON STREET INTO ANDERSON TAXI RANK AND RETURN TO THE STARTING POINT ALONG THE SAME ROUTE IN THE OPPOSITE DIRECTION.



LGKZNG19-2021-SEP

REGION: ALL

- 1) Application Number: APP0132136
- 3) Applicant: MM SHEZI ID NO. 9105205968082 Association: NOT AVAILABLE
- 5) Existing Licence Holder: NOT APPLICABLE ID NO. NOT APPLICABLE
- 7) Type of application: NEW OPERATING LICENCE
- 9) Vehicle Type: METERED TAXI
- 11) Region: UTHUKELA

- 2) Gazette Number: LGKZNG19-2021-SEP
- 4) Applicant Address: 65 AMATIKULU AVENUE NCANDU PARK NEWCASTLE 2940
- 6) Existing Licence Holder Address: NOT APPLICABLE
- 8) Operating Licence Number: NOTAVAILABLE
- 10) 1 X 0-8 (SEATED) + 0 (STANDING)
- 12.1 KZPRERC2834368 FROM 80 SCOTT STREET MALL, NEWCASTLE PARKING BAYS TO ARRANGED PICKUP POINTS WITHIN 50 KM RADIUS DIRECT AND RETURN.



LGKZNG19-2021-SEP

REGION: ALL

Application Number: APP0132145 1)

Applicant: SD NGUBENI 3) ID NO. 7408285322085

Association: NTUZUMA TAXI ASSOCIATION

Existing Licence Holder: NOT APPLICABLE ID NO. NOT APPLICABLE 5)

Type of application: NEW OPERATING LICENCE 7)

Vehicle Type: MINIBUS 9)

11) Region: GREATER NORTH

Gazette Number: LGKZNG19-2021-SEP 2)

Applicant Address: 4)

> GILONKI ROAD NTI IZLIMA P.O KWA-MASHU 4359

Existing Licence Holder Address: NOT APPLICABLE 6)

Operating Licence Number: LGKZN1403000251 8)

1 X 13 (SEATED) + 0 (STANDING) 10)

2206MY2206SA00049298 - NTUZUMA TO PHOENIX (UMHLANGA)

FROM THE STARTING POINT (ITHENDELE DRIVE TAXI RANK)NEAR KWANOZAZA SHOPPING CENTRE ALONG ANY OF THE INNER CIRCLE ROUTES 1 TO 4 WITHIN NTUZUMA TOWNSHIP ALONG ITHENDELE DRIVE LEFT INTO NTUZUMA ACCESS ROAD INTO INDUSTRIAL PARK ROAD LEFT INTO PHOENIX HIGHWAY RIGHT INTO UNTO MA'L LEFT INTO UMLAGON DRIVE RIGHT INTO LIGHT HOUSE ROAD LEFT INTO TANAGER WAY RIGHT INTO LAGOON DRIVE RIGHT INTO LIGHT HOUSE ROAD LEFT INTO MAGNIT AND LEFT INTO UMGENI ROAD LEFT INTO UMGENI ROAD AND PROCEED TO THE RANK (S) AS PER ANY OF THE ROUTES (1.1 TO 1.5) ALTERNATIVE ROUTE ALONG THE M25 LEFT INTO THE N2 RIGHT INTO THE M41 AND PROCEED AS PER THE ABOVE ROUTE.

12.2 2206S92206MY00049300 - KWAMASHU TO NTUZUMA

> FROM KWAMASHU MAIN TAXI RANK ON MALANDELA ROAD. INTO BHEJANE ROAD. LEET INTO NYALA ROAD. INTO ITHENDELE DRIVE AND PROCEED TO THE INNER CIRCLE ROUTES WITHIN NTUZUMA AND TO THE RANK ON ITHENDELE DRIVE NEAR BHEKUZULU DRIVE 6.1.1 ALTERNATIVE ROUTE

16.1.1 ALTERNATIVE ROUTE
FROM KWAMASHU MAIN TAXI RANK ON MALANDELA ROAD, INTO BHEJANE ROAD, LEFT INTO NYALA ROAD, INTO UNDIYAZANA GROVE, INTO
INGCEBO DRIVE, RIGHT INTO IBHUCU DRIVE, RIGHT INTO UMBHALANE, RIGHT INTO IHOBHE AVENUE, LEFT INTO ITHENDELE DRIVE AND PROCEED
TO THE INNER CIRCLE ROUTES WITHIN NTUZUMA TAKE-OUT AND TO THE END POINT ON ITHENDELE DRIVE NEAR BHEKUZULU DROVE.

TO THE INNER CIRCLE ROUTES WITHIN NTUZUMA TAKE-OUT AND TO THE END POINT ON ITHENDELE DRIVE NEAR BHEKUZULU DROVE.
6.2. BESTER'S TAXI RANK TO NTUZUMA
FROM BESTER'S TAXI RANK, LEFT INTO NTUZUMA ACCESS ROAD, RIGHT INTO ITHENDELE DRIVE AND PROCEED TO ANY OF THE INNER CIRCLE
ROUTE(S) 1 TO 4 ABOVE, AND TO THE END POINT ON ITHENDELE DRIVE AND BHEKUZULU DRIVE TAXI RANK.
6.3. KWAMASHU CROSSROADS TO NTUZUMA
FROM KWAMASHU CROSSROADS TAXI RANK, LEFT INTO MALANDELA ROAD, LEFT INTO KWAMASHU HIGHWAY (M25), LEFT INTO NTUZUMA ACCESS
ROAD, RIGHT INTO ITHENDELE DRIVE AND PROCEED TO ANY OF THE INNER CIRCLE ROUTE(S) 1 TO 4 ABOVE, UNTIL THE END POINT ON ITHENDELE
NEAR BHEKUZULU DRIVE TAXI RANK.

12.3

2206MY21004R00049295 - NTUZUMA TO DURBAN
FROM ITHENDELE DRIVE TAXI RANK NEAR KWANOZAZA SHOPPING CENTRE ALONG ANY OF ROUTES (S) 1 TO 4 ABOVE INTO NTUZUMA ACESS ROAD
RIGHT INTO KWAMASHU HIGHWAY (M25) INTO NORTH COAST ROAD INTO UMGENI ROAD (PROCEED TO SOLDIER'S WAY AND TO SOLDIER'S WAY TAXI
RANK OR RIGHT INTO LEOPOLD STREET RIGHT INTO WARWICK AVENUE INTO CENTENARY ROAD AND PROCEED TO CENTENARY ROAD TAXI RANK.

FROM ITHENDELE DRIVE TAXI RANK NEAR KWANOZAZA SHOPPING CENTRE ALONG ANY OF THE INNER CIRCLE ROUTES WITHIN NTUZUMA AS PER ROUTES 1 TO 4 ABOVE INTO KWAMASHU HIGHWAY(M25) RIGHT INTO THE N2 LEFT INTO INANDA ROAD (M21) INTO SEA COW LAKE ROAD RIGHT INTO NORTH COAST ROAD AND PROCEED TO THE END POINTS AS IN 1.1 ABOVE.

FROM THE STATING POINT IN 1.1 ABOVE INTO KWAMASHU HIGHWAY (M25 RIGHT INTO THE N2 LEFT INTO INANDA ROAD (M21) OFF RAMP LEFT INTO UMGENI ROAD (M19) ALONG UMGENI ROAD AND PROCEED TO THE END POINTS AS IN 1.1

FROM THE STARTING POINT IN 1.1 ABOVE INTO KWAMASHU HIGHWAY RIGHT INTO THE N2 ALONG THE N2 LEFT INTO THE N3 ALONG THE N3 INTO OLD DUTCH ROAD (LEFT INTO CENTENARY ROAD AND PROCEED TO CENTENARY ROAD TAXI RANK OR INTO ALICE STREET RIGHT INTO SOLDIER'S WAY AND PROCEED TO SOLDIER'S WAY TAXI RANK.

FROM THE STARTING POINT IN 1.1 ABOVE INTO KWAMASHU HIGHWAY (M25) INTO NORTH COAST ROAD INTO UMGENI ROAD LEFT INTO ARGYLE ROAD RIGHT INTO BRICKHILL ROAD INTO POINT ROAD RIGHT INTO BAY TERRACE RIGHT INTO STANGER STREET LEFT INTO ORDNANCE ROAD LEFT INTO SOLDIER'S WAY RIGHT INTO QUEEN STREET RIGHT INTO FIELD STREET AND PROCEED TO SOLDIER'S WAY TAXI RANK OR INTO LEOPOLD STREET RIGHT INTO WARWICK AVENUE INTO CENTENARY ROAD AND PROCEED TO CENTENARY ROAD TAXI RANK.

2206MY2206RK00049296 - NTUZUMA TO PINETOWN

FROM THE STARTING POINT ON ITHENDELE DRIVE NEAR KWANOZAZA SHOPPING CENTRE ALONG ANY OF THE INNER CIRCLE ROUTES 1 TO 4 WITHIN NTUZUMA TOWNSHIP ALONG ITHENDELE DRIVE LEFT INTO NTUZUMA ACCEDD ROAD RIGHT INTO KWAMASHU HIGHWAY (M25) TURN RIGHT INTO HIR Z ALONG THE NZ LEFT INTO INANDA ROAD (M21) OFF RAMP RIGHT INTO UNGENI ROAD (M19) INTO ST JOHNS AVENUE RIGHT INTO OLD MAIN ROAD LEFT INTO MOODIE STREET RIGHT INTO HILL STREET AND PROCEED TO THE END POINT ON HILL STREET.

FROM THE STARTING POINT ABOVE ALONG THE ROUTES INDICATED ABOVE RIGHT INTO THE N2 ALONG THE N2 INTO THE N3 INTO THE M13 RIGHT INTO OLD MAIN ROAD RIGHT INTO MOODIE STREET RIGHT INTO HILL STREET AND PROCEED TO THE END POINT ON HILL STREET.

INTO OLD MAIN ROAD RIGHT INTO MOODIE STREET RIGHT INTO HILL STREET AND PROCEED TO THE END POINT ON HILL STREET.
AND
FROM THE STARTING POINT ABOVE ALONG THE ROUTES INDICATED ABOVE RIGHT INTO UMGENI ROAD (M19) ALONG THE M19 RIGHT INTO OTTO
VOLEK ROAD LEFT INTO SHEPSTONE ROAD LEFT INTO REGENT STREET RIGHT INTO CHELSEA AVENUE LEFT INTO CHELSEA AVENUE LEFT INTO
ESCOM ROAD RIGHT INTO OLD MAIN ROAD RIGHT INTO TRAFFORD ROAD LEFT INTO HILLCLIMB ROAD LEFT INTO KYALAMI ROAD INTO CIRCUIT ROAD
LEFT INTO MALCOLM ROAD LEFT INTO ALBERT ROAD LEFT INTO ALEXANDER ROAD LEFT INTO OLD MAIN ROAD RIGHT INTO MOODIE STREET RIGHT
INTO HILL STREET AND PROCEED TO THE TAXI RANK ON HILL STREET.

12.5 2206MY2206U200049297 - NTUZUMA TO VERULAM

> FROM THE STARTING POINT (ITHENDELE DRIVE TAXI RANK) NEAR KWANOZAZA SHOPPING CENTRE ALONG ANY OF THE INNER CIRCLE ROUTES WITHIN NTUZUMA TOWNSHIP ALONG ITHENDELE DRIVE LEFT INTO NTUZUMA ACCESS ROAD RIGHT INTO KWAMASHU HIGHWAY (M25) ALONG THE M25 LEFT INTO R102 PASS WHITE HOUSE SHOPPING CENTRE ALONG R102 RIGHT INTO WICK STREET LEFT INTO IRELAND STREET AND PROCEED TO AN APPROVED TAXI RANK ON IRELAND STREET.

ALTERNATIVE ROUTE ALONG THE SAME ROUTE ABOVE INTO NTUZUMA ACCESS ROAD INTO INDUSTRIAL PARK ROAD LEFT INTO PHOENIX HIGHWAY LEFT INTO R102 AND PROCEED TO VERULAM AS PER THE ABOVE ROUTE.

RESTRICTION: NO PICKING UP OF PASSENGERS ON PHOENIX HIGHWAY.



GAZETTE LGKZNG19-2021-SEP

REGION: ALL

12.6 21004R2206MY00049299 - DURBAN TO NTUZUMA

FROM SOLDIER'S WAY TAXI RANK RIGHT INTO FIELD STREET INTO ALBERT STREET INTO UMGENI ROAD INTO NORTH COAST ROAD INTO KWAMASHU HIGHWAY (M25) LEFT INTO NTUZUMA ACCESS ROAD ALONG NTUZUMA ACCESS ROAD RIGHT INTO ITHENDELE DRIVE AND PROCEED TO NTUZUMA ALONG ANY OF THE INNER CIRLE ROUTES WITHIN NTUZUMA.

FROM CENTENARY ROAD TAXI RANK RIGHT INTO MARKET ROAD LEFT INTO ALICE STREET LEFT INTO ALBERT STREET INTO UMGENI ROAD INTO NORTH COAST ROAD INTO KWAMASHU HIGHWAY (M25) AND PROCEED TO THE END POINT ALONG ROUTES IN 5.1 ABOVE.

FROM SOLDIER'S WAY TAXI RANK RIGHT INTO FIELD STREET LEFT INTO LEOPOLD STREET INTO CANONGATE ROAD OR FROM CENTENARY ROAD TAXI RANK RIGHT INTO MARKET ROAD RIGHT INTO LEOPOLD STREET INTO CANONGATE ROAD INTO THE WESTERN FREEWAY (N3) INTO THE N2 LEFT INTO KWAMASHU HIGHWAY (M25) AND PROCEED TO THE END POINT ALONG ROUTES IN 5.1 ABOVE.



LGKZNG19-2021-SEP

REGION: ALL

1) Application Number: APP0132152

3) Applicant: LG ZUMA ID NO. 5705260376081

Association: NHLALAKAHLE TAXI ASSOCIATION

5) Existing Licence Holder: ME ZUMA ID NO. 4902045520080

7) Type of application: DECEASED TRANSFER

Yehicle Type: MINIBUS

11) Region: UMGUNGUNDLOVU

2) Gazette Number: LGKZNG19-2021-SEP

4) Applicant Address: P O BOX1146 GREYTOWN 3250

6) Existing Licence Holder Address: P.O. BOX 1146

GREYTOWN KWAZULU-NATAL

3250

8) Operating Licence Number: LGKZN0203000766

10) 1 X 15 (SEATED) + 0 (STANDING)

12.1 2202C82202C700052436 - NHLALAKAHLE TO GREYTOWN

FROM APPROVED TAXI RANK, PASS BUHLEBUYEZA SECONDARY SCHOOL, AND INTO MAPHANGA ROAD, INTO KOMBA ROAD, INTO JABULA, INTO ZIGZAG ROAD, INTO GWANA ROAD, INTO NGWENYA ROAD, INTO SOKHABASE ROAD, MTHEMBU ROAD, INTO COCHRAINE ROAD, INTO MAKHWACA ROAD, INTO ZONDI ROAD, INTO INDUNA AVENUE, INTO FRANCE ROAD, INTO ANGOLA ROAD, INTO HOSPITAL ROAD, INTO DR. GLIOT ROAD, INTO LOUIS BOTHA AVENUE, INTO BROWNING STREET, INTO PINE STREET, INTO DURBANSTREET, INTO VOORTREKKER STREET, INTO CATHCART STREET, INTO YORK STREET, COOPER STREET, INTO SARGEANT STREET, INTO SHEPSTONE STREET, INTO ERSKINE STREET, INTO MC CULLUM STREET, INTO HARDING STREET, INTO SCOTT STREET, INTO SLATTER STREET, INTO KELLY STREET, INTO BELL STREET, INTO GREYTOWN APPROVED TAXI RANK.OFFLOAD, LOAD AND RETURN ALONG FORWARD ROUTE IN REVERSE.



LGKZNG19-2021-SEP

REGION: ALL

Application Number: APP0132153 1)

Applicant: LG ZUMA ID NO. 5705260376081 3)

Association: NHLALAKAHLE TAXI ASSOCIATION

Existing Licence Holder: ME ZUMA ID NO. 4902045520080 5)

4)

Applicant Address: P OBOX 1146 GREYTOWN 3250

2)

Existing Licence Holder Address: P.O. BOX 1146 6)

GREYTOWN KWAZULU-NATAL

3250

Type of application: DECEASED TRANSFER

Vehicle Type: MINIBUS 11) Region: UMGUNGUNDLOVU

Operating Licence Number: LGKZN0203000768 8)

Gazette Number: LGKZNG19-2021-SEP

1 X 15 (SEATED) + 0 (STANDING) 10)

2202C82202C700052436 - NHLALAKAHLE TO GREYTOWN

FROM APPROVED TAXI RANK, PASS BUHLEBUYEZA SECONDARY SCHOOL, AND INTO MAPHANGA ROAD, INTO KOMBA ROAD, INTO JABULA, INTO ZIGZAG ROAD, INTO GWANA ROAD, INTO NGWENYA ROAD, INTO SOKHABASE ROAD, MTHEMBU ROAD, INTO COCHRAINE ROAD, INTO MAKHWACA ROAD, INTO ZONDI ROAD, INTO INDUNA AVENUE, INTO FRANCE ROAD, INTO ANGOLA ROAD, INTO HOSPITAL ROAD, INTO DR. GORDIN, INTO DR. ELLIOT ROAD, INTO LOUIS BOTHA AVENUE, INTO BROWNING STREET, INTO PINE STREET, INTO DURBANSTREET, INTO VOORTREKKER STREET, INTO CATHCART STREET, INTO YORK STREET, COOPER STREET, INTO SARGEANT STREET, INTO SHEPSTONE STREET, INTO ERSKINE STREET, INTO MC CULLUM STREET, INTO HARDING STREET, INTO SCOTT STREET, INTO SLATTER STREET, INTO KELLY STREET, INTO BELL STREET, INTO GREYTOWN APPROVED TAXI RANK.OFFLOAD, LOAD AND RETURN ALONG FORWARD ROUTE IN REVERSE.



REGION: ALL

LGKZNG19-2021-SEP

Application Number: APP0132158

Applicant: DH NKWANYANA 3) ID NO. 7206080447085

Association: KENVILLE TAXI ASSOCIATION

Existing Licence Holder: NOT APPLICABLE ID NO. NOT APPLICABLE 5)

Type of application: NEW OPERATING LICENCE

Vehicle Type: MINIBUS

Region: GREATER NORTH 11)

Gazette Number: LGKZNG19-2021-SEP 2)

Applicant Address 4) 1803 BRYNSTON HEIGHTS 169 BEREA ROAD DURBAN KWA-ZULU NATAL 4001

Existing Licence Holder Address: NOT APPLICABLE 6)

Operating Licence Number: NOTAVAILABLE 8)

1 X 13 (SEATED) + 0 (STANDING) 10)

21004R2206M900047789 - KENVILLE TO DURBAN
FROM THE STARTING POINT TRIUMPH ROAD KENVILLE RIGHT INTO MYHILL ROAD INTO BOXWOOD PLACE, ROGHT INTO MAYNARD ROAD LEFT INTO FROM THE STARTING POINT TRIUMPH ROAD KENVILLE RIGHT INTO MYHILL ROAD INTO BOXWOOD PLACE, ROGHT INTO MAYNARD ROAD LEFT INTO JOHANNA ROAD INTO SEA COW LAKE ROAD INTO MYHILL ROAD INTO GUM ROAD TREE ROAD RIGHT INTO SMITTFIELD ROAD RIGHT INTO STEEPLE ROAD INTO TEMPLE ROAD RIGHT INTO SMITTFIELD ROAD RIGHT INTO SOLDIERS WAY, RIGHT INTO QUEEN STREET RIGHT INTO RUSSEL STREET LEFT INTO - (OR) - RIGHT INTO LEOPOLD STREET, RIGHT INTO WARMICK AVENUE, DROP OFF POINT, RIGHT INTO ALLICE STREET AND PROCEED TO THE END POINT ON ALICE STREET AXI RANK (RANK NO. 111) AND RETURN AS FOLLOWS, FROM RANK NO. 1111 ON ALICE STREET, RIGHT INTO SOLDIERS WAY, RIGHT INTO LEOPOLD STREET, RIGHT INTO WARWICK AVENUE PICKING UP PASSENGERS, RIGHT INTO ALICE STREET, LEFT INTO ALBERT STREET, LEFT INTO BATTRICE STREET, LEFT INTO GREY STREET, LEFT INTO ALICE STREET, LEFT INTO ALICE STREET, LEFT INTO ALICE STREET, LEFT INTO BATTRICE STREET, LEFT INTO BATTRICE STREET, INTO WARWICK AVENUE PICKING UP PASSENGERS, RIGHT INTO ALICE STREET, LITO WANGENI ROAD, INTO NORTH COAST ROAD, LEFT INTO INADA, LEFT INTO WARWICK AVENUE PICKING UP PASSENGERS, RIGHT INTO ALICE STREET, LITO WANGENI ROAD, INTO NORTH COAST ROAD, LEFT INTO DIADA, LEFT INTO WARWICK AVENUE PICKING UP PASSENGERS, RIGHT INTO ALICE STREET, LEFT INTO MANDA ROAD, INTO MAHOGAN FIELD WAY, LEFT INTO TO SHI FILED AVENUE, LEFT INTO PALMFIELD, RIGHT INTO WILLOW FIELD CRESCENT, LEFT INTO MAYNARD ROAD, RIGHT INTO MAYNARD ROAD, RIGHT INTO MAYNARD ROAD, LEFT INTO SMITHFIELD ROAD, RIGHT INTO MAYNARD ROAD, LEFT INTO SMITHFIELD ROAD, RIGHT INTO MAYNARD ROAD, INTO HENDON ROAD, LEFT INTO SMITHFIELD ROAD, RIGHT INTO MIMOSA ROAD, RIGHT INTO HENDON ROAD, LEFT INTO OBJECT INTO BAYNARD ROAD, INTO HE

12.2

ROAD.

2206M921004R00047788 - KENVILLE TO DURBAN METRO
FROM THE STARTING POINT ON TRIUMPH ROAD, RIGHT INTO MYHILL ROAD, INTO BOXWOOD PLACE, RIGHT INTO MAYNARD ROAD, LEFT INTO
JOHANNA ROAD, INTO SEA COW LAKE ROAD, INTO MYHILL ROAD, INTO GUM TREE ROAD, RIGHT INTO SMITHFIELD ROAD, RIGHT INTO STEEPLE
ROAD, INTO TEMPLE ROAD, RETURN ALONG TEMPLE ROAD, INTO SCEPLE ROAD, RIGHT INTO SMITHFIELD ROAD, INTO SCIDIERS WAY, RIGHT INTO NORTH COAST ROAD, PASS CONNAUGHT BRIDGE, INTO UMNGENI ROAD, INTO SOLDIERS WAY, RIGHT INTO QUEEN
STREET, RIGHT INTO RUSSELL STREET, LEFT INTO LEOPOLD STREET, RIGHT INTO WARWICK AVENUE (DROP OFF POINT, RIGHT INTO ALICE STREET
AND PROCEED TO THE END POINT ON POINT, RIGHT INTO ALICE STREET, AND PROCEED TO THE END POINT ON ALICE STREET TAXI RANK(RANK NO.
111) AND RETURN AS FOLLOWS:FROM RANK NO. 111 ON ALICE STREET, RIGHT INTO SOLDIERS WAY, RIGHT INTO DEPOLD STREET, RIGHT INTO
WARWICK AVENUE PICKING UP PASSENGERS, RIGHT INTO ALICE STREET, LEFT INTO ALBERT STREET, LEFT INTO BEATRICE STREET, LEFT INTO
GREY STREET, LEFT INTO ALICE STREET, LEFT INTO ALBERT STREET, LEFT INTO BEATRICE STREET, LEFT INTO
HITO WILLOW FIELD CRESCENT, RIGHT INTO MAHOGANY FIELD WAY, LEFT INTO OAD, INTO NORTH COAST ROAD, LEFT INTO INANDA, LEFT
INTO WILLOW FIELD CRESCENT, LEFT INTO MAHOGANY FIELD WAY, LEFT INTO ASH FIELD AVENUE, LEFT INTO PALMFIELD, RIGHT INTO WILLOW
FIELD CRESCENT, LEFT INTO MAYNARD ROAD, RIGHT INTO PETER ROAD AND RETURN, LEFT INTO INANDA ROAD, LEFT INTO SEA COW LAKE ROAD,
INTO JOHANNA ROAD, RIGHT INTO HENDON ROAD, INTO ROSARY ROAD, LEFT INTO MIMOSA ROAD, INTO DARK STATION ROAD, RETURN ALONG
PARK STATION ROAD, NITO MIMOSA ROAD, RIGHT INTO ROSARY ROAD, LEFT INTO MIMOSA ROAD, INTO PARK STATION ROAD, RETURN ALONG
PARK STATION FOAD, INTO MIMOSA ROAD, RIGHT INTO ROSARY ROAD INTO HENDON ROAD, LEFT INTO SMITHFIELD ROAD INTO GUM TREE ROAD
AND PROCEED INTO THE END POINT ON TRIUMPH ROAD.



LGKZNG19-2021-SEP

REGION: ALL

Application Number: APP0132159

Applicant: DH NKWANYANA 3) ID NO. 7206080447085

Association: KENVILLE TAXI ASSOCIATION

Existing Licence Holder: NOT APPLICABLE ID NO. NOT APPLICABLE 5)

Type of application: NEW OPERATING LICENCE

Vehicle Type: MINIBUS Region: GREATER NORTH 11)

Applicant Address 4)

1803 BRYNSTON HEIGHTS 169 BEREA ROAD DURBAN KWA-ZULU NATAL 4001

Existing Licence Holder Address: NOT APPLICABLE 6)

Operating Licence Number: NOTAVAILABLE 8)

Gazette Number: LGKZNG19-2021-SEP

1 X 15 (SEATED) + 0 (STANDING) 10)

21004R2206M900047789 - KENVILLE TO DURBAN
FROM THE STARTING POINT TRIUMPH ROAD KENVILLE RIGHT INTO MYHILL ROAD INTO BOXWOOD PLACE, ROGHT INTO MAYNARD ROAD LEFT INTO FROM THE STARTING POINT TRIUMPH ROAD KENVILLE RIGHT INTO MYHILL ROAD INTO BOXWOOD PLACE, ROGHT INTO MAYNARD ROAD LEFT INTO JOHANNA ROAD INTO SEA COW LAKE ROAD INTO MYHILL ROAD INTO GUM ROAD TREE ROAD RIGHT INTO SMITTFIELD ROAD RIGHT INTO STEEPLE ROAD INTO TEMPLE ROAD RIGHT INTO SMITTFIELD ROAD RIGHT INTO SOLDIERS WAY, RIGHT INTO QUEEN STREET RIGHT INTO RUSSEL STREET LEFT INTO - (OR) - RIGHT INTO LEOPOLD STREET, RIGHT INTO WARMICK AVENUE, DROP OFF POINT, RIGHT INTO ALLICE STREET AND PROCEED TO THE END POINT ON ALICE STREET AXI RANK (RANK NO. 111) AND RETURN AS FOLLOWS, FROM RANK NO. 1111 ON ALICE STREET, RIGHT INTO SOLDIERS WAY, RIGHT INTO LEOPOLD STREET, RIGHT INTO WARWICK AVENUE PICKING UP PASSENGERS, RIGHT INTO ALICE STREET, LEFT INTO ALBERT STREET, LEFT INTO BATTRICE STREET, LEFT INTO GREY STREET, LEFT INTO ALICE STREET, LEFT INTO ALICE STREET, LEFT INTO ALICE STREET, LEFT INTO BATTRICE STREET, LEFT INTO BATTRICE STREET, INTO WARWICK AVENUE PICKING UP PASSENGERS, RIGHT INTO ALICE STREET, LITO WANGENI ROAD, INTO NORTH COAST ROAD, LEFT INTO INADA, LEFT INTO WARWICK AVENUE PICKING UP PASSENGERS, RIGHT INTO ALICE STREET, LITO WANGENI ROAD, INTO NORTH COAST ROAD, LEFT INTO DIADA, LEFT INTO WARWICK AVENUE PICKING UP PASSENGERS, RIGHT INTO ALICE STREET, LEFT INTO MANDA ROAD, INTO MAHOGAN FIELD WAY, LEFT INTO TO SHI FILED AVENUE, LEFT INTO PALMFIELD, RIGHT INTO WILLOW FIELD CRESCENT, LEFT INTO MAYNARD ROAD, RIGHT INTO MAYNARD ROAD, RIGHT INTO MAYNARD ROAD, LEFT INTO SMITHFIELD ROAD, RIGHT INTO MAYNARD ROAD, LEFT INTO SMITHFIELD ROAD, RIGHT INTO MAYNARD ROAD, INTO HENDON ROAD, LEFT INTO SMITHFIELD ROAD, RIGHT INTO MIMOSA ROAD, RIGHT INTO HENDON ROAD, LEFT INTO OBJECT INTO BAYNARD ROAD, INTO HE

2)

12.2

ROAD.

2206M921004R00047788 - KENVILLE TO DURBAN METRO
FROM THE STARTING POINT ON TRIUMPH ROAD, RIGHT INTO MYHILL ROAD, INTO BOXWOOD PLACE, RIGHT INTO MAYNARD ROAD, LEFT INTO
JOHANNA ROAD, INTO SEA COW LAKE ROAD, INTO MYHILL ROAD, INTO GUM TREE ROAD, RIGHT INTO SMITHFIELD ROAD, RIGHT INTO STEEPLE
ROAD, INTO TEMPLE ROAD, RETURN ALONG TEMPLE ROAD, INTO SCEPLE ROAD, RIGHT INTO SMITHFIELD ROAD, INTO KENVILLE ROAD, LEFT INTO
INANDA ROAD (M21), RIGHT INTO NORTH COAST ROAD, PASS CONNAUGHT BRIDGE, INTO UMNGENI ROAD, INTO SOLDIERS WAY, RIGHT INTO QUEEN
STREET, RIGHT INTO RUSSELL STREET, LEFT INTO LEOPOLD STREET, RIGHT INTO WARWICK AVENUE (DROP OFF POINT, RIGHT INTO ALICE STREET
AND PROCEED TO THE END POINT ON POINT, RIGHT INTO ALICE STREET, AND PROCEED TO THE END POINT ON ALICE STREET TAXI RANK(RANK NO.
111) AND RETURN AS FOLLOWS:FROM RANK NO. 111 ON ALICE STREET, RIGHT INTO SOLDIERS WAY, RIGHT INTO OLDIED STREET, LEFT INTO
WARWICK AVENUE PICKING UP PASSENGERS, RIGHT INTO ALICE STREET, LEFT INTO ALBERT STREET, LEFT INTO BEATRICE STREET, LEFT INTO
GREY STREET, LEFT INTO ALICE STREET, LEFT INTO ALBERT STREET, LEFT INTO DALICE STREET, LEFT INTO MYNON FIELD CRESCENT, RIGHT INTO MAHOGANY FIELD WAY, LEFT INTO MOAD, INTO NORTH COAST ROAD, LEFT INTO INANDA, LEFT
INTO WILLOW FIELD CRESCENT, RIGHT INTO MAHOGANY FIELD WAY, LEFT INTO ASH FIELD AVENUE, LEFT INTO PALMFIELD, RIGHT INTO WILLOW
FIELD CRESCENT, LEFT INTO MAYNARD ROAD, RIGHT INTO PETER ROAD AND RETURN, LEFT INTO INANDA ROAD, LEFT INTO SEA COW LAKE ROAD,
INTO JOHANNA ROAD, RIGHT INTO HENDON ROAD, INTO ROSARY ROAD, LEFT INTO MIMOSA ROAD, INTO DARK STATION ROAD, RETURN ALONG
PARK STATION ROAD, NITO MIMOSA ROAD, RIGHT INTO ROSARY ROAD, LEFT INTO MIMOSA ROAD, INTO PARK STATION ROAD, RETURN ALONG
PARK STATION ROAD, INTO MIMOSA ROAD, RIGHT INTO ROSARY ROAD INTO HENDON ROAD, LEFT INTO SMITHFIELD ROAD INTO GUM TREE ROAD
AND PROCEED INTO THE END POINT ON TRIUMPH ROAD.



LGKZNG19-2021-SEP

REGION: ALL

Application Number: APP0132161 1)

Applicant: LP NTOMBELA ID NO. 6703250645085 3) Association: NOT AVAILABLE

Existing Licence Holder: NOT APPLICABLE **ID NO.** NOT APPLICABLE 5)

Type of application: NEW OPERATING LICENCE 7)

Vehicle Type: MINIBUS 9)

11) Region: UTHUKELA

Gazette Number: LGKZNG19-2021-SEP 2)

Applicant Address: P.O BOX 1812 EMONDLO 4) 3105

Existing Licence Holder Address: NOT APPLICABLE 6)

Operating Licence Number: NOTAVAILABLE 8)

1 X 15 (SEATED) + 0 (STANDING) 10)

12.1

KZPRERC2841767 - SCHOLARS AND THEIR PERSONAL EFFECTS:
A617 MGOZI STREET TO VELANKOSI PRIMARY SCHOOL
FROM A617 MGOZI STREET, MONDLO DRIVE TO THE MAIN ROAD C SECTION AREA TURN LEFT ON THE ROAD AND PICK UP 3 CHILDREN KWAPHIRI
AND CONTINUE AND TURN RIGHT TO PICK UP 3 KIDS KWAWAMBATHA, THEN GO BACK TO MAIN ROAD AND TURN LEFT TO NGUNJINI AREA THEN ENTER
ON RIGHT SECTION AND PICK UP 4 KIDS KWA CELE GO STRAIGHT TO PICK UP 2 KIDS KWA KHOZA AND CONTINUE TO PICK UP 3 KIDS KWAZIMA AND
TURN AND GO TO THE MAIN ROAD TO MONDLO PROCEED STRAIGHT PASS THE GARAGE AND DROP OFF ALL KIDS AT VELANKOSI PRIMARY SCHOOL.
IN THE AFTERNOON USE THE SAME ROUTE IN REVERSE TO TAKE CHILDREN BACK HOME.

5)



GAZETTE

LGKZNG19-2021-SEP

REGION: ALL

Application Number: APP0132164 Gazette Number: LGKZNG19-2021-SEP 2)

Applicant: DH NKWANYANA 3) ID NO. 7206080447085 Association: KENVILLE TAXI ASSOCIATION

Applicant Address 4) 1803 BRYNSTON HEIGHTS 169 BEREA ROAD DURBAN KWA-ZULU NATAL 4001

Existing Licence Holder: NOT APPLICABLE ID NO. NOT APPLICABLE Existing Licence Holder Address: NOT APPLICABLE 6)

Type of application: NEW OPERATING LICENCE Operating Licence Number: NOTAVAILABLE 8)

Vehicle Type: MINIBUS 1 X 14 (SEATED) + 0 (STANDING) 10)

Region: GREATER NORTH 11)

21004R2206M900047789 - KENVILLE TO DURBAN
FROM THE STARTING POINT TRIUMPH ROAD KENVILLE RIGHT INTO MYHILL ROAD INTO BOXWOOD PLACE, ROGHT INTO MAYNARD ROAD LEFT INTO FROM THE STARTING POINT TRIUMPH ROAD KENVILLE RIGHT INTO MYHILL ROAD INTO BOXWOOD PLACE, ROGHT INTO MAYNARD ROAD LEFT INTO JOHANNA ROAD INTO SEA COW LAKE ROAD INTO MYHILL ROAD INTO GUM ROAD TREE ROAD RIGHT INTO SMITTFIELD ROAD RIGHT INTO STEEPLE ROAD INTO TEMPLE ROAD RIGHT INTO SMITTFIELD ROAD RIGHT INTO SOLDIERS WAY, RIGHT INTO QUEEN STREET RIGHT INTO RUSSEL STREET LEFT INTO - (OR) - RIGHT INTO LEOPOLD STREET, RIGHT INTO WARMICK AVENUE, DROP OFF POINT, RIGHT INTO ALLICE STREET AND PROCEED TO THE END POINT ON ALICE STREET AXI RANK (RANK NO. 111) AND RETURN AS FOLLOWS, FROM RANK NO. 1111 ON ALICE STREET, RIGHT INTO SOLDIERS WAY, RIGHT INTO LEOPOLD STREET, RIGHT INTO WARWICK AVENUE PICKING UP PASSENGERS, RIGHT INTO ALICE STREET, LEFT INTO ALBERT STREET, LEFT INTO BATTRICE STREET, LEFT INTO GREY STREET, LEFT INTO ALICE STREET, LEFT INTO ALICE STREET, LEFT INTO ALICE STREET, LEFT INTO BATTRICE STREET, LEFT INTO BATTRICE STREET, INTO WARWICK AVENUE PICKING UP PASSENGERS, RIGHT INTO ALICE STREET, LITO WANGENI ROAD, INTO NORTH COAST ROAD, LEFT INTO INADA, LEFT INTO WARWICK AVENUE PICKING UP PASSENGERS, RIGHT INTO ALICE STREET, LITO WANGENI ROAD, INTO NORTH COAST ROAD, LEFT INTO DIADA, LEFT INTO WARWICK AVENUE PICKING UP PASSENGERS, RIGHT INTO ALICE STREET, LEFT INTO MANDA ROAD, INTO MAHOGAN FIELD WAY, LEFT INTO TO SHI FILED AVENUE, LEFT INTO PALMFIELD, RIGHT INTO WILLOW FIELD CRESCENT, LEFT INTO MAYNARD ROAD, RIGHT INTO MAYNARD ROAD, RIGHT INTO MAYNARD ROAD, LEFT INTO SMITHFIELD ROAD, RIGHT INTO MAYNARD ROAD, LEFT INTO SMITHFIELD ROAD, RIGHT INTO MAYNARD ROAD, INTO HENDON ROAD, LEFT INTO SMITHFIELD ROAD, RIGHT INTO MIMOSA ROAD, RIGHT INTO HENDON ROAD, LEFT INTO OBJECT INTO BAYNARD ROAD, INTO HE

ROAD.

2206M921004R00047788 - KENVILLE TO DURBAN METRO
FROM THE STARTING POINT ON TRIUMPH ROAD, RIGHT INTO MYHILL ROAD, INTO BOXWOOD PLACE, RIGHT INTO MAYNARD ROAD, LEFT INTO
JOHANNA ROAD, INTO SEA COW LAKE ROAD, INTO MYHILL ROAD, INTO GUM TREE ROAD, RIGHT INTO SMITHFIELD ROAD, RIGHT INTO STEEPLE
ROAD, INTO TEMPLE ROAD, RETURN ALONG TEMPLE ROAD, INTO SCEPLE ROAD, RIGHT INTO SMITHFIELD ROAD, INTO SCIDIERS WAY, RIGHT INTO NORTH COAST ROAD, PASS CONNAUGHT BRIDGE, INTO UMNGENI ROAD, INTO SOLDIERS WAY, RIGHT INTO QUEEN
STREET, RIGHT INTO RUSSELL STREET, LEFT INTO LEOPOLD STREET, RIGHT INTO WARWICK AVENUE (DROP OFF POINT, RIGHT INTO ALICE STREET
AND PROCEED TO THE END POINT ON POINT, RIGHT INTO ALICE STREET, AND PROCEED TO THE END POINT ON ALICE STREET TAXI RANK(RANK NO.
111) AND RETURN AS FOLLOWS:FROM RANK NO. 111 ON ALICE STREET, RIGHT INTO SOLDIERS WAY, RIGHT INTO DEPOLD STREET, RIGHT INTO
WARWICK AVENUE PICKING UP PASSENGERS, RIGHT INTO ALICE STREET, LEFT INTO ALBERT STREET, LEFT INTO BEATRICE STREET, LEFT INTO
GREY STREET, LEFT INTO ALICE STREET, LEFT INTO ALBERT STREET, LEFT INTO BEATRICE STREET, LEFT INTO
HITO WILLOW FIELD CRESCENT, RIGHT INTO MAHOGANY FIELD WAY, LEFT INTO OAD, INTO NORTH COAST ROAD, LEFT INTO INANDA, LEFT
INTO WILLOW FIELD CRESCENT, LEFT INTO MAHOGANY FIELD WAY, LEFT INTO ASH FIELD AVENUE, LEFT INTO PALMFIELD, RIGHT INTO WILLOW
FIELD CRESCENT, LEFT INTO MAYNARD ROAD, RIGHT INTO PETER ROAD AND RETURN, LEFT INTO INANDA ROAD, LEFT INTO SEA COW LAKE ROAD,
INTO JOHANNA ROAD, RIGHT INTO HENDON ROAD, INTO ROSARY ROAD, LEFT INTO MIMOSA ROAD, INTO DARK STATION ROAD, RETURN ALONG
PARK STATION ROAD, NITO MIMOSA ROAD, RIGHT INTO ROSARY ROAD, LEFT INTO MIMOSA ROAD, INTO PARK STATION ROAD, RETURN ALONG
PARK STATION FOAD, INTO MIMOSA ROAD, RIGHT INTO ROSARY ROAD INTO HENDON ROAD, LEFT INTO SMITHFIELD ROAD INTO GUM TREE ROAD
AND PROCEED INTO THE END POINT ON TRIUMPH ROAD. 12.2



LGKZNG19-2021-SEP **REGION: ALL**

Application Number: APP0132171 1)

Applicant: HM ZONDO 3) ID NO 7202045493082

Association: NONGOMA TAXI ASSOCIATION

Existing Licence Holder: SR QWABE 5)

ID NO. 7311170350080

Gazette Number: LGKZNG19-2021-SEP 2)

Applicant Address: 4) P O BOX 1851 NONGOMA 3950

Existing Licence Holder Address: P O BOX 1851 6)

NONGOMA

Operating Licence Number: LGKZN0803000525 8)

> 1 X 15 (SEATED) + 0 (STANDING) 10)

Type of application: NORMAL TRANSFER 7)

Vehicle Type: MINIBUS 9) 11) Region: ZULULAND

12.1 22076I21004B10050355 - NONGOMA TO DURBAN

> FROM AN APPROVED NONGOMA TAXI RANK, TURN RIGHT TO NONGOMA MAIN ROAD INTO R66, PROCEED ALONG R66 AND PASS ULUNDI AND MELMOTH (NO DROP OR PICK UP WILL BE MADE), PROCEED INTO R34 AND PASS NDUNDULU AND TURN RIGHT INTO R66 AND PASS ESHOWE. FROM ESHOWE TOWN TURN LEFT TO TOTAL GARAGE (WHICH IS REFRESHMENT AREA. NO DROP OR PICK UP WILL BE MADE), PROCEED ALONG R66 AND PASS GINGINDLOVU (NO DROP OR PICK UP WILL BE MADE), AND PROCEED TO DOKODWENI N2 ON-RAMP TURN RIGHT AND JOIN N2 TOLL ROAD, PASS THROUGH UMVOTI PLAZA AND PASS BALLITO AND TURN INTO RIGHT INTO M4 (DROP MAY BE MADE, NO PICKUPS), AND PROCEED ALONG M4 TO DURBAN INTO ORDINANCE ROAD, TURN LEFT INTO SOLDIERS WAY (DROP OF AT THE KINGS GATE), TURN RIGHT INTO LEOPOLD ROAD REACHING WARWICK AVENUE, TURN RIGHT AND (DROP CAN BE MADE AT MARKET, NO PICK-UPS. PROCEED TO ALBERT ROAD AND TURN RIGHT TO UMNGENI ROAD, AND EXIT LEFT TO OSBORNE STREET AT THE APPROVED TAX! RANK. OFF LOAD, LOAD AND RETURN ALONG THE FORWARD ROUTE

ALTERANTIVE ROUTE FROM APPROVED TAXI RANK IN NONGOMA FOLLOW ROUTE AS PER NO.1 ABOVE UP TO BALLITO, PROCEED ALONG N2 TOLL ROAD THROUGH UMVOTI PLAZA AND EXIT TO R102 AT THE GATEWAY MALL TO UMNGENI ROAD, TURN LEFT AND DROP OFF AT THE DURBAN STATION, PROCEED TO LEOPOLD ROAD AND DROP OFF AT KING'S GATE AND PROCEED ALONG AS DETAILED ABOVE.

ALTERNATIVE ROUTE

FROM APPROVED TAXI RANK IN NONGOMA, PROCEED TO N2 TOLL ROAD, EXITING LEFT INTO N3. PROCEED ALONG N3, EXIT TO M13. DROP-OFF AT ENGEN GARAGE, CROSS OVER TO WARWICK AVENUE, INTO ALICE ROAD (DROP WILL BE MADE AT GREY STREET), PROCEED TO AN APPROVED RANK AT OSBORNE STREET AND RETURN ALONG ROUTE NUMBER 1 ABOVE.

12.2 22076I2202BQ10050359 - NONGOMA TO NEWCASTLE

> FROM NONGOMA TAXI RANK, TURN LEFT INTO R618, PROCEED ALONG R618 TO NGOME (DROP ONLY), AND TURN LEFT INTO R69, AND CROSS OVER TO R33 ALONG VRYHEID. PROCEED ALONG R33 AND BLOOD RIVIER T-JUNCTION TURN RIGHT INTO R34 PROCEED ALONG R34 TO UTRECHT (DROP CAN BE MADE ONLY). PROCEED ALONG R34 AND PASS OSIZWENI AND MADADENI (NO DROP ONLY) AND PROCEED TO NEWCASTLE, INTO NEWCASTLE TAXI RANK. OFF LOAD, LOAD AND RETURN ALONG THE FORWARD ROUTE IN REVERSE

12.3 22076I2207J510050360 - NONGOMA TO VRYHEID

FROM NONGOMA TAXI RANK, TURN LEFT INTO R618, PROCEED ALONG R618 TO NGOME (DROP CAN BE MADE ONLY), PROCEED ALONG R618 AND TURN LEFT INTO R69, PROCEED ALONG TO VRYHEID TAXI RANK. OFFLOAD, LOAD AND RETURN ALONG FORWARD ROUTE IN REVERSE.

12.4 22076|22076|00050361 - NONGOMA TO PONGOLA

> FROM NONGOMA TAXI RANK, TURN RIGHT INTO R66, PROCEED ALONG R66 AND PASS MAHLANGASI (DROP CAN BE MADE), AND PROCEED TO MAGUDU ALONG R66, AT THE T JUNCTION TURN LEFT ALONG N2 ROAD, ENTERING TOWN, AND TURN RIGHT TO THE APPROVED TAXI RANK IN PONGOLA. OFF-LOAD, LOAD AND RETURN ALONG FORWARD ROUTE IN REVERSE

12.5 22076I22077Z10050362 - NONGOMA TO MKHUZE

> FROM NONGOMA TAXI RANK, TURN LEFT TO MAIN ROAD AND PROCEED TO THE JUNCTION AND TAKE RIGHT ALONG R618 AT SIPHAMBANWENI, TURN LEFT ALONG P234, AND PASS EKUTHOKOZENI (PICK-UPS IS MADE SUBJECT TO CONDITION 5 BELOW), PROCEED ALONG P234 TO N2 AND CROSS OVER TO NET MICHIEL MAIN ROAD AND TURN LEFT TO APPROVED TAXI RANK AT MKHUZE. OFFLOAD AND LOAD RETURN ALONG THE FORWARD ROUTE IN REVERSE

12.6 2207612207XJ10050363 - NONGOMA TO EMPANGENI

> FROM NONGOMA TAXI RANK TURN LEFT TO THE MAIN ROAD AT THE JUNCTION TURN RIGHT ALONG R618, AND PASS ALONG BUXEDEN AND HLABISA (NO PICK AND DROP MADE), PROCEED TO MATUBATUBA, AT THE N2 JUNCTION, TURN RIGHT INTO N2 AND PROCEED TO RICHARDS BAY (DROP IS MADE, NO PICK UPS). PROCEED ALONG R34 TO EMPANGENI AND DROP OFF ONLY PASSENGERS AT 'B' RANK AND PROCEED TO 'A' RANK. OFF-LOAD, LOAD AND RETURN ALONG THE FORWARD ROUTE IN REVERSE.

FROM NONGOMA TAXI RANK, TURN RIGHT ALONG R66 AND PASS ULUNDI (NO PICK OR DROP) AND PROCEED TO MELMOTH ALONG R66 AND DROP WILL BE MADE ONLY. PROCEED ALONG R34 TO NDUNDULU (DROP ONLY), AND PROCEED ALONG R34 TO EMPANGENI. OFFLOAD AND LOAD AT EMPANGENI 'A' RANK AND RETURN ALONG THE FORWARD ROUTE IN REVERSE.

22076122076100050365 - NONGOMA TO UMFOLOZI

FROM APPROVED TAXI RANK IN NONGOMA, TURN RIGHT INTO R66, PROCEED ALONG R66 AND PASS HOLINYOKA (DROPPING ONLY). TURN LEFT TO FROM APPROVED TAX! RANK IN NONGOMENT HIGHT INTO R66, PROCEED ALONG R66 ND PASS HOLINYOKA (DROPPING ONLY), TURN LIGHT INTO L428 TO EZIMPISINI AREA (DROPPING ONLY), TURN RIGHT INTO D1619 TO EXIMPISINI AREA (DROP ONLY), TURN RIGHT INTO D1619 TO KWA-MINYA AREA, INTO R618, TURN RIGHT INTO D1619 TO KWA-MINYA AREA, INTO R618, TURN RIGHT INTO D1619 TO KWA-MINYA AREA (DROP ONLY), TURN RIGHT INTO D1619 TO D1618 TO D1618 AND PROCEED TO KWA-GOMONDO AREA, TURN LEFT ALONG D1618 AND PROCEED TO KWA-GOMONDO AREA, TURN LEFT ALONG D1618 TO D1618 T REVERSE



LGKZNG19-2021-SEP

REGION: ALL

Application Number: APP0132177 1)

Applicant: SD NGUBENI 3) ID NO. 7408285322085

Association: NTUZUMA TAXI ASSOCIATION

Existing Licence Holder: NOT APPLICABLE 5) **ID NO.** NOT APPLICABLE

Type of application: NEW OPERATING LICENCE 7)

Vehicle Type: MINIBUS 9)

Region: GREATER NORTH 11)

Gazette Number: LGKZNG19-2021-SEP 2)

Applicant Address 4) FI510 GILONKI ROAD NTUZUMA KWA-MASHU 4359

Existing Licence Holder Address: 6) NOT APPLICABLE

Operating Licence Number: LGKZN1403000252 8)

10) 1 X 15 (SEATED) + 0 (STANDING)

12.1 2206MY2206SA00049298 - NTUZUMA TO PHOENIX (UMHLANGA)

> FROM THE STARTING POINT (ITHENDELE DRIVE TAXI RANK)NEAR KWANOZAZA SHOPPING CENTRE ALONG ANY OF THE INNER CIRCLE ROUTES 1 TO 4 WITHIN NTUZUMA TOWNSHIP ALONG ITHENDELE DRIVE LEFT INTO NTUZUMA ACCESS ROAD INTO INDUSTRIAL PARK ROAD LEFT INTO PHOENIX HIGHWAY RIGHT INTO INTO M41 LEFT INTO UMILANGA ROCKS DRIVE INTO LIGHTHOUSE ROAD LEFT INTO TANAGER WAY RIGHT INTO LAGOON DRIVE RIGHT INTO LIGHT HOUSE ROAD LEFT INTO AN ON RAMP TO THE M4 RIGHT INTO ARGYLE ROAD LEFT INTO UMGENI ROAD LEFT INTO UMGENI ROAD AND PROCEED TO THE RANK (S) AS PER ANY OF THE ROUTES (1.1 TO 1.5) ALTERNATIVE ROUTE ALONG THE M25 LEFT INTO THE N2 RIGHT INTO THE M41 AND PROCEED AS PER THE ABOVE ROUTE.

12.2 2206S92206MY00049300 - KWAMASHU TO NTUZUMA

FROM KWAMASHU MAIN TAXI RANK ON MALANDELA ROAD, INTO BHEJANE ROAD, LEFT INTO NYALA ROAD, INTO ITHENDELE DRIVE AND PROCEED TO THE INNER CIRCLE ROUTES WITHIN NTUZUMA AND TO THE RANK ON ITHENDELE DRIVE NEAR BHEKUZULU DRIVE.
6.1.1 ALTERNATIVE ROUTE

FROM KWAMASHU MAIN TAXI RANK ON MALANDELA ROAD, INTO BHEJANE ROAD, LEFT INTO NYALA ROAD, INTO UNDIYAZANA GROVE, INTO FROM BESTER'S TAXI RANK, LEFT INTO NTUZUMA ACCESS ROAD, RIGHT INTO ITHENDELE DRIVE AND PROCEED TO ANY OF THE INNER CIRCLE PROCEED TO ANY OF THE INNER CIRCLE ROUTES WITHIN NTUZUMA TAKE-OUT AND TO THE END POINT ON ITHENDELE DRIVE NEAR BHEKUZULU DROVE.
6.2. BESTER'S TAXI RANK, TO NTUZUMA
FROM BESTER'S TAXI RANK, LEFT INTO NTUZUMA ACCESS ROAD, RIGHT INTO ITHENDELE DRIVE AND PROCEED TO ANY OF THE INNER CIRCLE

ROUTE(S) 1 TO 4 ABOVE, AND TO THE END POINT ON ITHENDELE DRIVE AND BHERUZULU DRIVE TAXI RANK.
6.3. KWAMASHU CROSSROADS TO NTUZUMA
FROM KWAMASHU CROSSROADS TAXI RANK, LEFT INTO MALANDELA ROAD, LEFT INTO KWAMASHU HIGHWAY (M25), LEFT INTO NTUZUMA ACCESS
ROAD, RIGHT INTO ITHENDELE DRIVE AND PROCEED TO ANY OF THE INNER CIRCLE ROUTE(S) 1 TO 4 ABOVE, UNTIL THE END POINT ON ITHENDELE NEAR BHEKUZULU DRIVE TAXI RANK.

12.3

2206MY21004R00049295 - NTUZUMA TO DURBAN FROM ITHENDELE DRIVE TAXI RANK NEAR KWANOZAZA SHOPPING CENTRE ALONG ANY OF ROUTES (S) 1 TO 4 ABOVE INTO NTUZUMA ACESS ROAD RIGHT INTO KWAMASHU HIGHWAY (M25) INTO NORTH COAST ROAD INTO UMGENI ROAD (PROCEED TO SOLDIER'S WAY AND TO SOLDIER'S WAY TAX RANK OR RIGHT INTO LEOPOLD STREET RIGHT INTO WARWICK AVENUE INTO CENTENARY ROAD AND PROCEED TO CENTENARY ROAD TAXI RANK.

FROM ITHENDELE DRIVE TAXI RANK NEAR KWANOZAZA SHOPPING CENTRE ALONG ANY OF THE INNER CIRCLE ROUTES WITHIN NTUZUMA AS PER ROUTES 1 TO 4 ABOVE INTO KWAMASHU HIGHWAY(M25) RIGHT INTO THE N2 LEFT INTO INANDA ROAD (M21) INTO SEA COW LAKE ROAD RIGHT INTO NORTH COAST ROAD AND PROCEED TO THE END POINTS AS IN 1.1 ABOVE.

FROM THE STATING POINT IN 1.1 ABOVE INTO KWAMASHU HIGHWAY (M25 RIGHT INTO THE N2 LEFT INTO INANDA ROAD (M21) OFF RAMP LEFT INTO UMGENI ROAD (M19) ALONG UMGENI ROAD AND PROCEED TO THE END POINTS AS IN 1.1

FROM THE STARTING POINT IN 1.1 AROVE INTO KWAMASHI I HIGHWAY RIGHT INTO THE N2 ALONG THE N2 LEFT INTO THE N3 ALONG THE N3 INTO OLD DUTCH ROAD (LEFT INTO CENTENARY ROAD AND PROCEED TO CENTENARY ROAD TAXI RANK OR INTO ALICE STREET RIGHT INTO SOLDIER'S WAY AND PROCEED TO SOLDIER'S WAY TAXI RANK.

FROM THE STARTING POINT IN 1.1 ABOVE INTO KWAMASHU HIGHWAY (M25) INTO NORTH COAST ROAD INTO UMGENI ROAD LEFT INTO ARGYLE ROAD RIGHT INTO BRICKHILL ROAD INTO POINT ROAD RIGHT INTO BAY TERRACE RIGHT INTO STANGER STREET LEFT INTO ORDNANCE ROAD LEFT INTO SOLDIER'S WAY RIGHT INTO QUEEN STREET RIGHT INTO FIELD STREET AND PROCEED TO SOLDIER'S WAY TAXI RANK OR INTO LEOPOLD STREET RIGHT INTO WARWICK AVENUE INTO CENTENARY ROAD AND PROCEED TO CENTENARY ROAD TAXI RANK.

12.4 2206MY2206RK00049296 - NTUZUMA TO PINETOWN

> FROM THE STARTING POINT ON ITHENDELE DRIVE NEAR KWANOZAZA SHOPPING CENTRE ALONG ANY OF THE INNER CIRCLE ROUTES 1 TO 4 WITHIN NTUZUMA TOWNSHIP ALONG ITHENDELE DRIVE LEFT INTO NTUZUMA ACCEDD ROAD RIGHT INTO KWAMASHU HIGHWAY (M25) TURN RIGHT INTO THE N2 ALONG THE N2 LEFT INTO INANDA ROAD (M21) OFF RAMP RIGHT INTO UMGENI ROAD (M19) INTO ST JOHNS AVENUE RIGHT INTO OLD MAIN ROAD LEFT INTO MOODIE STREET RIGHT INTO HILL STREET AND PROCEED TO THE END POINT ON HILL STREET.

> FROM THE STARTING POINT ABOVE ALONG THE ROUTES INDICATED ABOVE RIGHT INTO THE N2 ALONG THE N2 INTO THE N3 INTO THE M13 RIGHT INTO OLD MAIN ROAD RIGHT INTO MOODIE STREET RIGHT INTO HILL STREET AND PROCEED TO THE END POINT ON HILL STREET. AND

AND THE STARTING POINT ABOVE ALONG THE ROUTES INDICATED ABOVE RIGHT INTO UMGENI ROAD (M19) ALONG THE M19 RIGHT INTO OTTO VOLEK ROAD LEFT INTO SHEPSTONE ROAD LEFT INTO REGENT STREET RIGHT INTO CHELSEA AVENUE LEFT INTO CHELSEA AVENUE LEFT INTO ESCOM ROAD RIGHT INTO OLD MAIN ROAD RIGHT INTO MOAD RIGHT INTO OLD MAIN ROAD RIGHT INTO MALOLM ROAD LEFT INTO CIRCUIT ROAD LEFT INTO MALCOLM ROAD LEFT INTO ALEXANDER ROAD LEFT INTO OLD MAIN ROAD RIGHT INTO MOODIE STREET RIGHT INTO HILL STREET AND PROCEED TO THE TAXI RANK ON HILL STREET.

12.5 2206MY2206U200049297 - NTUZUMA TO VERULAM

FROM THE STARTING POINT (ITHENDELE DRIVE TAXI RANK) NEAR KWANOZAZA SHOPPING CENTRE ALONG ANY OF THE INNER CIRCLE ROUTES WITHIN NTUZUMA TOWNSHIP ALONG ITHENDELE DRIVE LEFT INTO NTUZUMA ACCESS ROAD RIGHT INTO KWAMASHU HIGHWAY (M25) ALONG THE M25 LEFT INTO 1102 PASS WHITE HOUSE SHOPPING CENTRE ALONG R102 RIGHT INTO WICK STREET LEFT INTO IRELAND STREET AND PROCEED TO

ALTERNATIVE ROUTE

ALONG THE SAME ROUTE ABOVE INTO NTUZUMA ACCESS ROAD INTO INDUSTRIAL PARK ROAD LEFT INTO PHOENIX HIGHWAY LEFT INTO R102 AND PROCEED TO VERULAM AS PER THE ABOVE ROUTE

RESTRICTION: NO PICKING UP OF PASSENGERS ON PHOENIX HIGHWAY.



GAZETTE LGKZNG19-2021-SEP

REGION: ALL

12.6

21004R2206MY00049299 - DURBAN TO NTUZUMA

FROM SOLDIER'S WAY TAXI RANK RIGHT INTO FIELD STREET INTO ALBERT STREET INTO UMGENI ROAD INTO NORTH COAST ROAD INTO KWAMASHU HIGHWAY (M25) LEFT INTO NTUZUMA ACCESS ROAD ALONG NTUZUMA ACCESS ROAD RIGHT INTO ITHENDELE DRIVE AND PROCEED TO NTUZUMA ALONG ANY OF THE INNER CIRLE ROUTES WITHIN NTUZUMA.

FROM CENTENARY ROAD TAXI RANK RIGHT INTO MARKET ROAD LEFT INTO ALICE STREET LEFT INTO ALBERT STREET INTO UMGENI ROAD INTO NORTH COAST ROAD INTO KWAMASHU HIGHWAY (M25) AND PROCEED TO THE END POINT ALONG ROUTES IN 5.1 ABOVE.

FROM SOLDIER'S WAY TAXI RANK RIGHT INTO FIELD STREET LEFT INTO LEOPOLD STREET INTO CANONGATE ROAD OR FROM CENTENARY ROAD TAXI RANK RIGHT INTO MARKET ROAD RIGHT INTO LEOPOLD STREET INTO CANONGATE ROAD INTO THE WESTERN FREEWAY (N3) INTO THE N2 LEFT INTO KWAMASHU HIGHWAY (M25) AND PROCEED TO THE END POINT ALONG ROUTES IN 5.1 ABOVE.



LGKZNG19-2021-SEP **REGION: ALL**

Application Number: APP0132178 1)

Applicant: SD NGUBENI 3) ID NO. 7408285322085

Association: NTUZUMA TAXI ASSOCIATION

Existing Licence Holder: NOT APPLICABLE 5) **ID NO.** NOT APPLICABLE

Type of application: NEW OPERATING LICENCE 7)

Vehicle Type: MINIBUS 9)

Region: GREATER NORTH 11)

Gazette Number: LGKZNG19-2021-SEP 2)

Applicant Address: 4)

> NTUZUMA KWA-MASHU 4359

Existing Licence Holder Address: NOT APPLICABLE 6)

Operating Licence Number: LGKZN1403000259 8)

10) 1 X 13 (SEATED) + 0 (STANDING)

12.1 2206MY2206SA00049298 - NTUZUMA TO PHOENIX (UMHLANGA)

> FROM THE STARTING POINT (ITHENDELE DRIVE TAXI RANK)NEAR KWANOZAZA SHOPPING CENTRE ALONG ANY OF THE INNER CIRCLE ROUTES 1 TO 4 WITHIN NTUZUMA TOWNSHIP ALONG ITHENDELE DRIVE LEFT INTO NTUZUMA ACCESS ROAD INTO INDUSTRIAL PARK ROAD LEFT INTO PHOENIX HIGHWAY RIGHT INTO INTO M41 LEFT INTO UMILANGA ROCKS DRIVE INTO LIGHTHOUSE ROAD LEFT INTO TANAGER WAY RIGHT INTO LAGOON DRIVE RIGHT INTO LIGHT HOUSE ROAD LEFT INTO AN ON RAMP TO THE M4 RIGHT INTO ARGYLE ROAD LEFT INTO UMGENI ROAD LEFT INTO UMGENI ROAD AND PROCEED TO THE RANK (S) AS PER ANY OF THE ROUTES (1.1 TO 1.5) ALTERNATIVE ROUTE ALONG THE M25 LEFT INTO THE N2 RIGHT INTO THE M41 AND PROCEED AS PER THE ABOVE ROUTE.

12.2 2206S92206MY00049300 - KWAMASHU TO NTUZUMA

FROM KWAMASHU MAIN TAXI RANK ON MALANDELA ROAD, INTO BHEJANE ROAD, LEFT INTO NYALA ROAD, INTO ITHENDELE DRIVE AND PROCEED TO THE INNER CIRCLE ROUTES WITHIN NTUZUMA AND TO THE RANK ON ITHENDELE DRIVE NEAR BHEKUZULU DRIVE.
6.1.1 ALTERNATIVE ROUTE

FROM KWAMASHU MAIN TAXI RANK ON MALANDELA ROAD, INTO BHEJANE ROAD, LEFT INTO NYALA ROAD, INTO UNDIYAZANA GROVE, INTO

FROM BESTER'S TAXI RANK, LEFT INTO NTUZUMA ACCESS ROAD, RIGHT INTO ITHENDELE DRIVE AND PROCEED TO ANY OF THE INNER CIRCLE PROCEED TO ANY OF THE INNER CIRCLE ROUTES WITHIN NTUZUMA TAKE-OUT AND TO THE END POINT ON ITHENDELE DRIVE NEAR BHEKUZULU DROVE.
6.2. BESTER'S TAXI RANK, TO NTUZUMA
FROM BESTER'S TAXI RANK, LEFT INTO NTUZUMA ACCESS ROAD, RIGHT INTO ITHENDELE DRIVE AND PROCEED TO ANY OF THE INNER CIRCLE

ROUTE(S) 1 TO 4 ABOVE, AND TO THE END POINT ON ITHENDELE DRIVE AND BHERUZULU DRIVE TAXI RANK.
6.3. KWAMASHU CROSSROADS TO NTUZUMA
FROM KWAMASHU CROSSROADS TAXI RANK, LEFT INTO MALANDELA ROAD, LEFT INTO KWAMASHU HIGHWAY (M25), LEFT INTO NTUZUMA ACCESS
ROAD, RIGHT INTO ITHENDELE DRIVE AND PROCEED TO ANY OF THE INNER CIRCLE ROUTE(S) 1 TO 4 ABOVE, UNTIL THE END POINT ON ITHENDELE NEAR BHEKUZULU DRIVE TAXI RANK.

12.3

2206MY21004R00049295 - NTUZUMA TO DURBAN FROM ITHENDELE DRIVE TAXI RANK NEAR KWANOZAZA SHOPPING CENTRE ALONG ANY OF ROUTES (S) 1 TO 4 ABOVE INTO NTUZUMA ACESS ROAD RIGHT INTO KWAMASHU HIGHWAY (M25) INTO NORTH COAST ROAD INTO UMGENI ROAD (PROCEED TO SOLDIER'S WAY AND TO SOLDIER'S WAY TAX RANK OR RIGHT INTO LEOPOLD STREET RIGHT INTO WARWICK AVENUE INTO CENTENARY ROAD AND PROCEED TO CENTENARY ROAD TAXI RANK.

FROM ITHENDELE DRIVE TAXI RANK NEAR KWANOZAZA SHOPPING CENTRE ALONG ANY OF THE INNER CIRCLE ROUTES WITHIN NTUZUMA AS PER ROUTES 1 TO 4 ABOVE INTO KWAMASHU HIGHWAY(M25) RIGHT INTO THE N2 LEFT INTO INANDA ROAD (M21) INTO SEA COW LAKE ROAD RIGHT INTO NORTH COAST ROAD AND PROCEED TO THE END POINTS AS IN 1.1 ABOVE.

FROM THE STATING POINT IN 1.1 ABOVE INTO KWAMASHU HIGHWAY (M25 RIGHT INTO THE N2 LEFT INTO INANDA ROAD (M21) OFF RAMP LEFT INTO UMGENI ROAD (M19) ALONG UMGENI ROAD AND PROCEED TO THE END POINTS AS IN 1.1

FROM THE STARTING POINT IN 1.1 AROVE INTO KWAMASHI I HIGHWAY RIGHT INTO THE N2 ALONG THE N2 LEFT INTO THE N3 ALONG THE N3 INTO OLD DUTCH ROAD (LEFT INTO CENTENARY ROAD AND PROCEED TO CENTENARY ROAD TAXI RANK OR INTO ALICE STREET RIGHT INTO SOLDIER'S WAY AND PROCEED TO SOLDIER'S WAY TAXI RANK.

FROM THE STARTING POINT IN 1.1 ABOVE INTO KWAMASHU HIGHWAY (M25) INTO NORTH COAST ROAD INTO UMGENI ROAD LEFT INTO ARGYLE ROAD RIGHT INTO BRICKHILL ROAD INTO POINT ROAD RIGHT INTO BAY TERRACE RIGHT INTO STANGER STREET LEFT INTO ORDNANCE ROAD LEFT INTO SOLDIER'S WAY RIGHT INTO QUEEN STREET RIGHT INTO FIELD STREET AND PROCEED TO SOLDIER'S WAY TAXI RANK OR INTO LEOPOLD STREET RIGHT INTO WARWICK AVENUE INTO CENTENARY ROAD AND PROCEED TO CENTENARY ROAD TAXI RANK.

12.4 2206MY2206RK00049296 - NTUZUMA TO PINETOWN

> FROM THE STARTING POINT ON ITHENDELE DRIVE NEAR KWANOZAZA SHOPPING CENTRE ALONG ANY OF THE INNER CIRCLE ROUTES 1 TO 4 WITHIN NTUZUMA TOWNSHIP ALONG ITHENDELE DRIVE LEFT INTO NTUZUMA ACCEDD ROAD RIGHT INTO KWAMASHU HIGHWAY (M25) TURN RIGHT INTO THE N2 ALONG THE N2 LEFT INTO INANDA ROAD (M21) OFF RAMP RIGHT INTO UMGENI ROAD (M19) INTO ST JOHNS AVENUE RIGHT INTO OLD MAIN ROAD LEFT INTO MOODIE STREET RIGHT INTO HILL STREET AND PROCEED TO THE END POINT ON HILL STREET.

> FROM THE STARTING POINT ABOVE ALONG THE ROUTES INDICATED ABOVE RIGHT INTO THE N2 ALONG THE N2 INTO THE N3 INTO THE M13 RIGHT INTO OLD MAIN ROAD RIGHT INTO MOODIE STREET RIGHT INTO HILL STREET AND PROCEED TO THE END POINT ON HILL STREET. AND

AND THE STARTING POINT ABOVE ALONG THE ROUTES INDICATED ABOVE RIGHT INTO UMGENI ROAD (M19) ALONG THE M19 RIGHT INTO OTTO VOLEK ROAD LEFT INTO SHEPSTONE ROAD LEFT INTO REGENT STREET RIGHT INTO CHELSEA AVENUE LEFT INTO CHELSEA AVENUE LEFT INTO ESCOM ROAD RIGHT INTO OLD MAIN ROAD RIGHT INTO MOAD RIGHT INTO OLD MAIN ROAD RIGHT INTO MALOLM ROAD LEFT INTO CIRCUIT ROAD LEFT INTO MALCOLM ROAD LEFT INTO ALEXANDER ROAD LEFT INTO OLD MAIN ROAD RIGHT INTO MOODIE STREET RIGHT INTO HILL STREET AND PROCEED TO THE TAXI RANK ON HILL STREET.

12.5 2206MY2206U200049297 - NTUZUMA TO VERULAM

FROM THE STARTING POINT (ITHENDELE DRIVE TAXI RANK) NEAR KWANOZAZA SHOPPING CENTRE ALONG ANY OF THE INNER CIRCLE ROUTES WITHIN NTUZUMA TOWNSHIP ALONG ITHENDELE DRIVE LEFT INTO NTUZUMA ACCESS ROAD RIGHT INTO KWAMASHU HIGHWAY (M25) ALONG THE M25 LEFT INTO 1102 PASS WHITE HOUSE SHOPPING CENTRE ALONG R102 RIGHT INTO WICK STREET LEFT INTO IRELAND STREET AND PROCEED TO

ALTERNATIVE ROUTE

ALONG THE SAME ROUTE ABOVE INTO NTUZUMA ACCESS ROAD INTO INDUSTRIAL PARK ROAD LEFT INTO PHOENIX HIGHWAY LEFT INTO R102 AND PROCEED TO VERULAM AS PER THE ABOVE ROUTE

RESTRICTION: NO PICKING UP OF PASSENGERS ON PHOENIX HIGHWAY.



LGKZNG19-2021-SEP REGION: ALL

126

21004R2206MY00049299 - DURBAN TO NTUZUMA

FROM SOLDIER'S WAY TAXI RANK RIGHT INTO FIELD STREET INTO ALBERT STREET INTO UMGENI ROAD INTO NORTH COAST ROAD INTO KWAMASHU HIGHWAY (M25) LEFT INTO NTUZUMA ACCESS ROAD ALONG NTUZUMA ACCESS ROAD RIGHT INTO ITHENDELE DRIVE AND PROCEED TO NTUZUMA ALONG ANY OF THE INNER CIRLE ROUTES WITHIN NTUZUMA.

FROM CENTENARY ROAD TAXI RANK RIGHT INTO MARKET ROAD LEFT INTO ALICE STREET LEFT INTO ALBERT STREET INTO UMGENI ROAD INTO NORTH COAST ROAD INTO KWAMASHU HIGHWAY (M25) AND PROCEED TO THE END POINT ALONG ROUTES IN 5.1 ABOVE.

FROM SOLDIER'S WAY TAXI RANK RIGHT INTO FIELD STREET LEFT INTO LEOPOLD STREET INTO CANONGATE ROAD OR FROM CENTENARY ROAD TAXI RANK RIGHT INTO MARKET ROAD RIGHT INTO LEOPOLD STREET INTO CANONGATE ROAD INTO THE WESTERN FREEWAY (N3) INTO THE N2 LEFT INTO KWAMASHU HIGHWAY (M25) AND PROCEED TO THE END POINT ALONG ROUTES IN 5.1 ABOVE.



LGKZNG19-2021-SEP **REGION: ALL**

Application Number: APP0132181 1)

Applicant: SD NGUBENI 3) ID NO. 7408285322085

Association: NTUZUMA TAXI ASSOCIATION

Existing Licence Holder: NOT APPLICABLE ID NO. NOT APPLICABLE 5)

Type of application: NEW OPERATING LICENCE 7)

Vehicle Type: MINIBUS 9)

11) Region: GREATER NORTH

Gazette Number: LGKZNG19-2021-SEP 2)

Applicant Address: 4)

GILONKI AVENUE NTI IZLIMA KWA-MASHU 4359

Existing Licence Holder Address: NOT APPLICABLE 6)

Operating Licence Number: LGKZN1403000249 8)

1 X 13 (SEATED) + 0 (STANDING) 10)

2206MY2206SA00049298 - NTUZUMA TO PHOENIX (UMHLANGA)

FROM THE STARTING POINT (ITHENDELE DRIVE TAXI RANK)NEAR KWANOZAZA SHOPPING CENTRE ALONG ANY OF THE INNER CIRCLE ROUTES 1 TO 4 WITHIN NTUZUMA TOWNSHIP ALONG ITHENDELE DRIVE LEFT INTO NTUZUMA ACCESS ROAD INTO INDUSTRIAL PARK ROAD LEFT INTO PHOENIX HIGHWAY RIGHT INTO INTO MA'L LEFT INTO UMILANGA ROCKS DRIVE INTO LIGHTHOUSE ROAD LEFT INTO TANAGER WAY RIGHT INTO LAGOON DRIVE RIGHT INTO LIGHT HOUSE ROAD LEFT INTO MORENI ROAD LEFT INTO UMGENI ROAD AND PROCEED TO THE RANK (S) AS PER ANY OF THE ROUTES (1.1 TO 1.5) ALTERNATIVE ROUTE ALONG THE M25 LEFT INTO THE N2 RIGHT INTO LIGHT HOUSE ROAD LEFT INTO THE N2 RIGHT INTO LIGHT PROCEED AS DEED THE AROVE DO LIFE OF THE ROUTES (1.1 TO 1.5) ALTERNATIVE ROUTE ALONG THE M25 LEFT INTO THE N2 RIGHT INTO THE M41 AND PROCEED AS PER THE ABOVE ROUTE.

12.2 2206S92206MY00049300 - KWAMASHU TO NTUZUMA

> FROM KWAMASHU MAIN TAXI RANK ON MALANDELA ROAD. INTO BHEJANE ROAD. LEET INTO NYALA ROAD. INTO ITHENDELE DRIVE AND PROCEED TO THE INNER CIRCLE ROUTES WITHIN NTUZUMA AND TO THE RANK ON ITHENDELE DRIVE NEAR BHEKUZULU DRIVE 6.1.1 ALTERNATIVE ROUTE

16.1.1 ALTERNATIVE ROUTE
FROM KWAMASHU MAIN TAXI RANK ON MALANDELA ROAD, INTO BHEJANE ROAD, LEFT INTO NYALA ROAD, INTO UNDIYAZANA GROVE, INTO
INGCEBO DRIVE, RIGHT INTO IBHUCU DRIVE, RIGHT INTO UMBHALANE, RIGHT INTO IHOBHE AVENUE, LEFT INTO ITHENDELE DRIVE AND PROCEED
TO THE INNER CIRCLE ROUTES WITHIN NTUZUMA TAKE-OUT AND TO THE END POINT ON ITHENDELE DRIVE NEAR BHEKUZULU DROVE.

TO THE INNER CIRCLE ROUTES WITHIN NTUZUMA TAKE-OUT AND TO THE END POINT ON ITHENDELE DRIVE NEAR BHEKUZULU DROVE.
6.2. BESTER'S TAXI RANK TO NTUZUMA
FROM BESTER'S TAXI RANK, LEFT INTO NTUZUMA ACCESS ROAD, RIGHT INTO ITHENDELE DRIVE AND PROCEED TO ANY OF THE INNER CIRCLE
ROUTE(S) 1 TO 4 ABOVE, AND TO THE END POINT ON ITHENDELE DRIVE AND BHEKUZULU DRIVE TAXI RANK.
6.3. KWAMASHU CROSSROADS TO NTUZUMA
FROM KWAMASHU CROSSROADS TAXI RANK, LEFT INTO MALANDELA ROAD, LEFT INTO KWAMASHU HIGHWAY (M25), LEFT INTO NTUZUMA ACCESS
ROAD, RIGHT INTO ITHENDELE DRIVE AND PROCEED TO ANY OF THE INNER CIRCLE ROUTE(S) 1 TO 4 ABOVE, UNTIL THE END POINT ON ITHENDELE
NEAR BHEKUZULU DRIVE TAXI RANK.

12.3

2206MY21004R00049295 - NTUZUMA TO DURBAN
FROM ITHENDELE DRIVE TAXI RANK NEAR KWANOZAZA SHOPPING CENTRE ALONG ANY OF ROUTES (S) 1 TO 4 ABOVE INTO NTUZUMA ACESS ROAD
RIGHT INTO KWAMASHU HIGHWAY (M25) INTO NORTH COAST ROAD INTO UMGENI ROAD (PROCEED TO SOLDIER'S WAY AND TO SOLDIER'S WAY TAXI
RANK OR RIGHT INTO LEOPOLD STREET RIGHT INTO WARWICK AVENUE INTO CENTENARY ROAD AND PROCEED TO CENTENARY ROAD TAXI RANK.

FROM ITHENDELE DRIVE TAXI RANK NEAR KWANOZAZA SHOPPING CENTRE ALONG ANY OF THE INNER CIRCLE ROUTES WITHIN NTUZUMA AS PER ROUTES 1 TO 4 ABOVE INTO KWAMASHU HIGHWAY(M25) RIGHT INTO THE N2 LEFT INTO INANDA ROAD (M21) INTO SEA COW LAKE ROAD RIGHT INTO NORTH COAST ROAD AND PROCEED TO THE END POINTS AS IN 1.1 ABOVE.

FROM THE STATING POINT IN 1.1 ABOVE INTO KWAMASHU HIGHWAY (M25 RIGHT INTO THE N2 LEFT INTO INANDA ROAD (M21) OFF RAMP LEFT INTO UMGENI ROAD (M19) ALONG UMGENI ROAD AND PROCEED TO THE END POINTS AS IN 1.1

FROM THE STARTING POINT IN 1.1 ABOVE INTO KWAMASHU HIGHWAY RIGHT INTO THE N2 ALONG THE N2 LEFT INTO THE N3 ALONG THE N3 INTO OLD DUTCH ROAD (LEFT INTO CENTENARY ROAD AND PROCEED TO CENTENARY ROAD TAXI RANK OR INTO ALICE STREET RIGHT INTO SOLDIER'S WAY AND PROCEED TO SOLDIER'S WAY TAXI RANK.

FROM THE STARTING POINT IN 1.1 ABOVE INTO KWAMASHU HIGHWAY (M25) INTO NORTH COAST ROAD INTO UMGENI ROAD LEFT INTO ARGYLE ROAD RIGHT INTO BRICKHILL ROAD INTO POINT ROAD RIGHT INTO BAY TERRACE RIGHT INTO STANGER STREET LEFT INTO ORDNANCE ROAD LEFT INTO SOLDIER'S WAY RIGHT INTO QUEEN STREET RIGHT INTO FIELD STREET AND PROCEED TO SOLDIER'S WAY TAXI RANK OR INTO LEOPOLD STREET RIGHT INTO WARWICK AVENUE INTO CENTENARY ROAD AND PROCEED TO CENTENARY ROAD TAXI RANK.

2206MY2206RK00049296 - NTUZUMA TO PINETOWN

FROM THE STARTING POINT ON ITHENDELE DRIVE NEAR KWANOZAZA SHOPPING CENTRE ALONG ANY OF THE INNER CIRCLE ROUTES 1 TO 4 WITHIN NTUZUMA TOWNSHIP ALONG ITHENDELE DRIVE LEFT INTO NTUZUMA ACCEDD ROAD RIGHT INTO KWAMASHU HIGHWAY (M25) TURN RIGHT INTO HIR Z ALONG THE NZ LEFT INTO INANDA ROAD (M21) OFF RAMP RIGHT INTO UNGENI ROAD (M19) INTO ST JOHNS AVENUE RIGHT INTO OLD MAIN ROAD LEFT INTO MOODIE STREET RIGHT INTO HILL STREET AND PROCEED TO THE END POINT ON HILL STREET.

FROM THE STARTING POINT ABOVE ALONG THE ROUTES INDICATED ABOVE RIGHT INTO THE N2 ALONG THE N2 INTO THE N3 INTO THE M13 RIGHT INTO OLD MAIN ROAD RIGHT INTO MOODIE STREET RIGHT INTO HILL STREET AND PROCEED TO THE END POINT ON HILL STREET.

INTO OLD MAIN ROAD RIGHT INTO MOODIE STREET RIGHT INTO HILL STREET AND PROCEED TO THE END POINT ON HILL STREET.
AND
FROM THE STARTING POINT ABOVE ALONG THE ROUTES INDICATED ABOVE RIGHT INTO UMGENI ROAD (M19) ALONG THE M19 RIGHT INTO OTTO
VOLEK ROAD LEFT INTO SHEPSTONE ROAD LEFT INTO REGENT STREET RIGHT INTO CHELSEA AVENUE LEFT INTO CHELSEA AVENUE LEFT INTO
ESCOM ROAD RIGHT INTO OLD MAIN ROAD RIGHT INTO TRAFFORD ROAD LEFT INTO HILLCLIMB ROAD LEFT INTO KYALAMI ROAD INTO CIRCUIT ROAD
LEFT INTO MALCOLM ROAD LEFT INTO ALBERT ROAD LEFT INTO ALEXANDER ROAD LEFT INTO OLD MAIN ROAD RIGHT INTO MOODIE STREET RIGHT
INTO HILL STREET AND PROCEED TO THE TAXI RANK ON HILL STREET.

12.5 2206MY2206U200049297 - NTUZUMA TO VERULAM

> FROM THE STARTING POINT (ITHENDELE DRIVE TAXI RANK) NEAR KWANOZAZA SHOPPING CENTRE ALONG ANY OF THE INNER CIRCLE ROUTES WITHIN NTUZUMA TOWNSHIP ALONG ITHENDELE DRIVE LEFT INTO NTUZUMA ACCESS ROAD RIGHT INTO KWAMASHU HIGHWAY (M25) ALONG THE M25 LEFT INTO R102 PASS WHITE HOUSE SHOPPING CENTRE ALONG R102 RIGHT INTO WICK STREET LEFT INTO IRELAND STREET AND PROCEED TO AN APPROVED TAXI RANK ON IRELAND STREET.

ALTERNATIVE ROUTE ALONG THE SAME ROUTE ABOVE INTO NTUZUMA ACCESS ROAD INTO INDUSTRIAL PARK ROAD LEFT INTO PHOENIX HIGHWAY LEFT INTO R102 AND PROCEED TO VERULAM AS PER THE ABOVE ROUTE.

RESTRICTION: NO PICKING UP OF PASSENGERS ON PHOENIX HIGHWAY.



LGKZNG19-2021-SEP REGION: ALL

126

21004R2206MY00049299 - DURBAN TO NTUZUMA

FROM SOLDIER'S WAY TAXI RANK RIGHT INTO FIELD STREET INTO ALBERT STREET INTO UMGENI ROAD INTO NORTH COAST ROAD INTO KWAMASHU HIGHWAY (M25) LEFT INTO NTUZUMA ACCESS ROAD ALONG NTUZUMA ACCESS ROAD RIGHT INTO ITHENDELE DRIVE AND PROCEED TO NTUZUMA ALONG ANY OF THE INNER CIRLE ROUTES WITHIN NTUZUMA.

FROM CENTENARY ROAD TAXI RANK RIGHT INTO MARKET ROAD LEFT INTO ALICE STREET LEFT INTO ALBERT STREET INTO UMGENI ROAD INTO NORTH COAST ROAD INTO KWAMASHU HIGHWAY (M25) AND PROCEED TO THE END POINT ALONG ROUTES IN 5.1 ABOVE.

FROM SOLDIER'S WAY TAXI RANK RIGHT INTO FIELD STREET LEFT INTO LEOPOLD STREET INTO CANONGATE ROAD OR FROM CENTENARY ROAD TAXI RANK RIGHT INTO MARKET ROAD RIGHT INTO LEOPOLD STREET INTO CANONGATE ROAD INTO THE WESTERN FREEWAY (N3) INTO THE N2 LEFT INTO KWAMASHU HIGHWAY (M25) AND PROCEED TO THE END POINT ALONG ROUTES IN 5.1 ABOVE.



LGKZNG19-2021-SEP

REGION: ALL

Application Number: APP0132185 1)

Applicant: P CHETTY 3) ID NO. 7803065230088

Association: CHATSWORTH MINIBUS ASSOCIATION

Existing Licence Holder: G MOGANADEN 5)

ID NO. 6606215262088

Gazette Number: LGKZNG19-2021-SEP 2)

Applicant Address 4) 26 TELSTAR PLACE BAYVIEW **CHATSWORTH** 4092

Existing Licence Holder Address: 6) 574 DEMAT ROAD SAVANNA PAGE CHATSWORTH KWAZULU-NATAL

Type of application: RENEWAL AND DECEASED TRANSFER Operating Licence Number: LGKZN1203000968 8)

Vehicle Type: MINIBUS 1 X 15 (SEATED) + 0 (STANDING) 10)

Region: NINGIZMU 2 11)

12.1 22064X21004R00050283 - CHATSWORTH TO DURBAN METRO

22/04/21/04/41/05/05/24/13/WOT IT TO DUNDAYN WELTOV
FROM PRIVATE RANKING FACILITIES: CHECKERS CENTRE IN JOYHURST STREET TO SHALLCROSS RIDGE CENTRE IN LINK ROAD, TURN RIGHT INTO
JOYHURST STREET, TURN RIGHT INTO CHATSWORTH CIRCLE, LEFT INTO CROFTDENE DRIVE, RIGHT INTO MONTDENE DRIVE, LEFT INTO ROAD 702,
LEFT INTO ROAD 701, RIGHT INTO ROAD 751, RIGHT INTO MOORTON DRIVE, LEFT INTO ARENA PARK DRIVE, DIRECT TO MOORCOOSS DRIVE, RIGHT
INTO CROSSMOOR DRIVE, LEFT INTO MOORCROSS DRIVE, RIGHT INTO KLAARWATER ROAD, RIGHT INTO LINK ROAD, UP UNTIL SHALLCROSS RIDGE CENTRE AND RETURN ALONG THE SAME ROUTE TO CHECKERS CENTRE IN JOYHURST STREET.

22064X21004R00050287 - CHECKERS CENTRE IN JOYHURST STREET IN CHATSWORTH, TO DURBAN

FROM CHECKERS CENTRE IN JOYHURST STREET, CHATSWORTH, RIGHT INTO MAIN STREET, LEFT INTO CHATSDENE STREET, RIGHT INTO FROM CHECKERS CENTRE IN JOYHURST STREET, CHATSWORTH, RIGHT INTO MAIN STREET, LEFT INTO CHATSDENE STREET, RIGHT INTO FLORENCE NIGHTINGALE DRIVE, LEFT INTO INIGGINSON HIGHWAY, RIGHT INTO GOSSMOOR DRIVE, LEFT INTO MOORCROSS DRIVE, LIFT INTO ROAD 1124 UP UNTIL THE CORNER WITH KLAARWATER DRIVE, AND RETURN ALONG ROAD 1124, LEFT INTO MOORCROSS DRIVE, INTO ARENA PARK DRIVE, RIGHT INTO MOORTON DRIVE, LEFT INTO ROAD 501, RIGHT INTO MOORTON DRIVE, LEFT INTO ROAD 507, RIGHT INTO MOORTON DRIVE, LEFT INTO ROAD 507, RIGHT INTO MOODHURST DRIVE, RIGHT INTO ARENA PARK DRIVE, LEFT INTO CHATSWORTH CIRCLE, RIGHT INTO WAIN STREET, INTO ROAD 301, RIGHT INTO WOODHURST DRIVE, INTO COLLIER AVENUE, RIGHT INTO CHATSWORTH MAIN ROAD, INTO PELICAN DRIVE, LEFT INTO HAVENSIDE DRIVE, RIGHT INTO MOORE ROAD, RIGHT INTO WARWICK AVENUE, RIGHT INTO ALDE STREET, RIGHT INTO SOLDIERS WAY, RIGHT INTO FINE STREET RANK NO. 84 OR ALTERNATIVELY, INTO ALBERT STREET, THEN LEFT INTO PRINCE EDWARD STREET INTO RANK 116 AND RETURN ALONG PRINCE ALFRED, INTO SWITTLE REFERENT ALONG PRINCE ALFRED, INTO SMITH STREET, INTO SOUTHERN FREEWAY AND RETURN ALONG THE FORWARD ROUTE IN REVERSE

12.3 22064X22064X00050284 - CHATSWORTH TOWN CENTRE TO CHATSWORTH

RIGHT BHAKTIVEDANTA SWAMI CIRCLE, RIGHT INTO MAIN STREET, DIRECT INTO FLORENCE NIGHTINGALE DRIVE, LEFT INTO SUNSET AVENUE, LEFT INTO ERICA AVENUE, RIGHT INTO SYRINGA AVENUE, LEFT INTO WOOHURST DRIVE, RIGHT INTO COLLIER AVENUE, LEFT INTO CHATSWORTH MAIN ROAD, AND PROCEED TO LOTUS GARAGE AND RETURN ALONG THE FORWARD ROUTE IN REVERSE TO CHECKERS CENTRE IN JOYHURST STREET.

RIGHT INTO JOYHURST STREET, RIGHT INTO CHATSWORTH CIRCLE, LEFT INTO CROFTDENE DRIVE, RIGHT INTO SILVERGLEN DRIVE, DIRECT INTO BULL-BULL DRIVE, LEFT INTO HAVENSIDE DRIVE, LEFT INTO SUMMERFIELD ROAD, LEFT INTO PELICAN DRIVE, LEFT INTO SILVERGLEN DRIVE, AND PROCEED INTO SILVERGLEN SHOPPING MALL AND RETURN ALONG THE FORWARD ROUTE IN REVERSE TO CHECKERS IN JOYHURST STREET.

22064X21004R00050286 - CHECKERS CENTRE IN JOYHURST STREET IN CHATSWORTH, TO DURBAN

FROM CHECKERS CENTRE IN JOYHURST STREET, CHATSWORTH, RIGHT INTO MAIN STREET, LEFT INTO CHATSDENE STREET, RIGHT INTO FLORENCE NIGHTINGALE DRIVE, LEFT INTO HIGGINSON HIGHWAY, RIGHT INTO CROSSMOOR DRIVE, LEFT INTO MOORCROSS DRIVE, LEFT INTO ROAD 1124 UP UNTIL THE CORNER WITH KLAARWATER DRIVE, AND RETURN ALONG ROAD 1124, LEFT INTO MOORCROSS DRIVE, INTO ARENA PARK DRIVE, RIGHT INTO MOORTON DRIVE, LEFT INTO ROAD 751, LEFT INTO ROAD 761, RIGHT INTO MOORCROSS DRIVE, INTO ROAD 501, RIGHT INTO MOORTON DRIVE, LEFT INTO CHATSWORTH CIRCLE, RIGHT INTO ROAD 701, RIGHT INTO ROAD 301, RIGHT INTO WOODHURST DRIVE, INTO COLLIER AVENUE, RIGHT INTO CHATSWORTH MAIN ROAD, INTO PELICAN DRIVE, LEFT INTO HAVENSIDE DRIVE, RIGHT INTO MOORD RIGHT INTO HIGGINSON HIGHWAY, INTO GRIMBYS ROAD, LEFT INTO SOUTH COAST ROAD, RIGHT INTO SOUTHERN FREEWAY, LEFT INTO MOORE ROAD, RIGHT INTO ARRWICK AVENUE, RIGHT INTO ALCE STREET, RIGHT INTO SOLDIERS WAY, RIGHT INTO PINE STREET RANK NO. 84 OR ALTERNATIVELY INTO ALBERT STREET, THEN LEFT INTO PRINCE EDWARD STREET INTO RANK 116 AND RETURN ALONG PRINCE ALFRED, INTO SMITH STREET, INTO SOUTHERN FREEWAY AND RETURN ALONG THE FORWARD ROUTE IN REVERSE.

22064X22064X00050290 - CHATSWORTH CIRCLE TO CHATSWORTH RIDGE CENTRE

FROM BANK NO. 80 AT B. K. KHANS HOSPITAL IN CHATSWORTH CIRCLE TO CHATSWORTH RIDGE CENTRE IN LINK ROAD. LEFT INTO CHATSWORTH CIRCLE, LEFT INTO CROFTDENE DRIVE, RIGHT INTO MONTDENE DRIVE, LEFT INTO ROAD 702, LEFT INTO ROAD 701, RIGHT INTO ROAD 751, RIGHT INTO MOORTON DRIVE, LEFT INTO ARENA PARK DRIVE, DIRECT INTO MOORCROSS DRIVE, RIGHT INTO CROSSMOOR DRIVE, LEFT INTO THE FORWARD ROUTE IN REVERSE TO R. K. KHANS HOSPITAL IN CHATSWORTH CIRCLE.

12.7 22064S22064S00050291 - MONTFORD TO MONTFORD

> FROM RANK NO. 113 AT MONTFORD SHOPPING COMPLEX TO SEVEN TANKS, LEFT INTO ROAD 701, RIGHT INTO ROAD 702, RIGHT INTO ROAD 704, RIGHT INTO NATURE RESERVE ROAD, PROCEED TO SEVEN TANKS AND RETURN ALONG THE FORWARD ROUTE IN REVERSE TO RANK NO. 113 AT MONTFORD SHOPPING COMPLEX.

22064X2202J000050289 - 6.CHATSWORTH TO MOBENI HEIGHTS FROM RANK NO 80 AT R. K. KHANS HOSPITAL IN CHATSWORTH CIRCLE TO MOBENI HEIGHTS SHOPPING CENTRE IN IMPALA DRIVE, RIGHT INTO CHATSWORTH CIRCLE, RIGHT INTO FLORENCE NIGHTINGALE DRIVE, RIGHT INTO WESTCLIFF DRIVE, DIRECT INTO PELICAN DRIVE, RIGHT INTO HAVENSIDE DRIVE, RIGHT INTO IMPALA DRIVE, INTO MOBENI HEIGHTS SHOPPING CENTRE AND RETURN ALONG THE FORWARD ROUTE IN REVERSE TO R. K. KHAN HOSPITAL IN CHATSWORTH CIRCLE.

12.9

21004R21004R00050288 - RESTRICTIONS
ROUTE 5 (FROM CHECKERS CENTRE IN JOYHURST STREET IN CHATSWORTH, TO DURBAN) IS LIMITED TO 300 VEHICLES PER DAY TO BE IDENTIFIED BY THE TAXI ASSOCIATION BY MEANS OF AN OPERATIONAL SCHEDULE WHICH MUST BE SUBMITTED TO THE BOARD AND THE METRO POLICE ON A MONTHLY BASIS OR WHEN A CHANGE OCCURS.



LGKZNG19-2021-SEP REGION: ALL

1) Application Number: APP0132194

3) Applicant: S NZIMANDE ID NO. 8003225298088

Association: NYANDEZULU TAXI ASSOCIATION

5) Existing Licence Holder: TA MBUTHO

ID NO. 8210095275084

7) Type of application: NORMAL TRANSFER

9) Vehicle Type: MINIBUS

11) Region: UGU-OGWINI

2) Gazette Number: LGKZNG19-2021-SEP

4) Applicant Address: P.O BOX 42807 PORT SHEPSTONE 4242

4242

6) Existing Licence Holder Address: P.O BOX43 IZOTSHA

8) Operating Licence Number: LGKZN1003001567

10) 1 X 15 (SEATED) + 0 (STANDING)

12.1 2206LS22067A10054998 - GUGULETHU TO PORT SHEPSTONE

1. GUGULETHU D916, OKHALWENI, MADLALA, RAILWAY TRACKING, TURN RIGHT TO P55 NORTON FARM. NYANDEZULU RANK, KWANTAKA, BOMELA CHURCH, FAITH CHURCH, KWATATA, NQOKO BOTTLE STORE, MDLUNGWANA, SANGWENI RANK, BETENIA, SPORT GROUND, FLUSNER FARM SETTLEMENT STORE, TURN LEFT IZOTSHA ROBOTS, ZEST, APOSTODEN, MEMEZI, NORWEGIAN CHURCH, KZT, JOIN NY AMABBURG AND TURN RIGHT MANDELA DRIVE GATES, PORT NATAL, TAJ HOTEL, TURN LEFT ROBOTS AND RIGHT INTO PORT SHEPSTONE RANK DIRECT AND RETURN.

(THESE ARE PICKING AND DROPPINGS).

ALTERNATIVE 1.

GUGULETHU D916 OKHALWENI, MADLALA, RAILWAY TRACKING, TURN LEFT ON P55 PADDOCK ROAD, TURN LEFT AT PLANGWENI, MATHANGE, MADLALA, MANSFIELD FARM, LAYNETTE ROAD, D178 MCHUNU STORE, MBUMBAZI, TURN OFF NORTON FARM, NYANDEZULU TAXI RANK, PROCEED WITH PICKUPS AND DROPS ON PARAGRAPH O1 TURN LEFT AT ROBOT T O RIDER STREET TO PORT SHEPSTONE TAXI RANK DIRECT AND RETURN.

ALTERNATIVE 2

GUGULETHU D916 OKHALWENI SPORT GROUNDS, COMMUNITY HALL ESIKHALENI, MZINDLE, KWA MAFU, NO1. THINGWANA BRIDGE, MADWALENI, MZINDLE, KWA MAFU, NO. 1 THINGWANA BRIDGE, MADWALENI, KWAMAFU NO.2, RAILWAY TRACKING TURN RIGHT P55 USING ROUTE STATE ON PARAGRAPH 02.

ALTERNATIVE 3.

GUGULETHU D916 OKHALWENI, MADLALA, NSANGWINI, MADLALA TURN RIGHT TO P55 NYANDEZULU, KWANTAKA, BOMELA, KWATATA, ASSEMBLIES OF GOD, SANGWENI, BUYANI, CROSS IZOTSHA ROBOTS P55, FOSI, TURN LEFT MYOLA, DRIVE INN, MC DONALD FARM, NASH GARAGE, BOBOYI RIVER, OSLO BEACH 02, DAWN VIEW, SHIP WRECK, HOSPITAL, CORNER STREET, MCARTHUR STREET REYNOLD STREET, DENNIS SHEPSTONE STREET, QUARRY ROAD CROSS ROBOT AT NELSON MANDELA DRIVE INTO RIDER STREET INTO PORT SHEPSTONE TAXI RANK DIRECT AND RETURN.

12.2 22067A22067A00054999 - NYANDEZULU TO PORT SHEPSTONE

NYANDEZULU TAXI RANK, MBUTHWENI, SHABENI, THINGWANA RIVER, DAFELENI STORE ROAD A442, MAPHUMULO, NKOMO, DLANGENI ESIKHALENI, NDUMENI FARM TURN OFF DIP TANK, WESELI, BHULUNGA, THAFENI KWAHLONGWA, BHEGU, BRIDGE, INSINGIZI SCHOOL D1055 BACK TO P55 PROCEED TO PORT SHEPSTONE USING PARAGRAPH 01 DIRECT AND RETURN NYANDEZULU P55 PROCEED TO PORT SHEPSTONE TURN RIGHT TO KWAMAMTOLO STORE ROAD A2408, SHIBE TO MASELE, MBELE MKHIZE, MATOTO TURN AROUND PROCEED AND JOIN P55 TO PORT SHEPSTONE TAXI PANK

12.3 2206F42206EZ00055000 - NYANDEZULU TO MARGATE

FROM OHLANGENI (BOUNDARIES), EZIMANGWENI, MAVUNDLA SCHOOL TURN SHELEMBE FLUSNERS FARM, STAND PIPE, MSIKABA A2410, SANGWENI TAXI RANK, BETHANI SPORT GROUND, BUYANI, CROSS ROBOTS P55, FOSI, SHELLY BEACH BUS STOP, TURN RIGHT AND JOIN R620. PICK & PAY, UNION MOTORS, ST MIKES DROP OFF R620, UVONGO BUS STOP, DOUGLAS MITCHEL BIRD PARK DROP OFF, FEDERATED TIMBERS, MANABA, LÜCKYS LOMAN, MIDAS, INTO MARINE DRIVE, ROAD, INTO R620, TO MARGATE TAXI.

12.4 2206EZ2206EZ00055001 - SANGWENI TO MARGATE

FROM SANGWENI TAXI RANK TURN LEFT TO ROAD D1014, MZOTHO PICK UP, ZULU GUMBI, MTOLO PICK UP, NKOSI NDWALANE, IZOTSHA RIVER BOUNDARY TURN AROUND TO P55 TOWARDS, MARGATE DIRECT AND RETURN.

12.5 22067A22067A00055002 - ESIGQONGWENI TO PORT SHEPSTONE

ESIGQOKWENI CRÈCHE, MACHI, TURN RIGHT INTO P55 INYANDEZULU KWANTAKA, BOMELA CHURCH, FAITH MISSION, KWATATA, NQOKO BOTTLE STORE, MDLUNGWANA, SANGWENI, RANK, BETINIA, SPORT GROUND, KLUSNER FARM SETTLEMENT STORE, TURN LEFT IZOTSHA ROBOTS, ZEST, APOSTOLIDEN, MEMEZI, NORWEGIAN CHURCH, KZT JOIN N2 MARBURG AND TURN RIGHT INTO MANDELA DRIVE, BATES, PORT SHEPSTONE TAXI RANK DIRECT AND RETURN.

12.6 22067A2206EZ00055003 - ESIGQONGWENI TO MARGATE

FROM ESIGOOKWENI CRÈCHE MACHU TURN RIGHT INTO P55 INYANDEZULU KWANTAKA, BOMELA CHURCH, FAITH MISSION, KWATATA, NQOKO BOTTLE STORE, MDLUNGWANA, SANGWENI RANK, BETINA SPORT GROUND, KLUSNER FARM SETTLEMENT STORE, GO THROUGH IZOTSHA ROBOTS, KWAFOSI, SOUTH COAST MALL, JOIN R620. SHELLY BEACH BUS STOP, UNION MOTORS, ST MITCHEL, UVONGO BUS STOP, DOUGLAS MITCHEL, BIRD PARK DROP OFF, FEDERATED TIMBERS, MANABA, LUCKY LOMATI, MIDAS, TURN LEFT AT ROBOT INTO MARINE DRIVE, MARGATE HOTEL, MARGATE SANDS, TURN RIGHT INTO UPLAND ROAD AND TURN RIGHT INTO ERASMUS ROAD, SAPS, AND TURN LEFT INTO R620 TO MARGATE TAXI RANK DIRECT AND RETURN USING THE SAME ROUTE.



LGKZNG19-2021-SEP REGION: ALL

	Province of Kwazulu-Natai		
1)	Application Number: APP0132201	2)	Gazette Number: LGKZNG19-2021-SEP
3)	Applicant: ZN MBATHA	4)	Applicant Address:
	ID NO. 4804195433082 Association: MTUBATUBA TAXI OWNERS L&L DISTANCE ASS.		PO BOX 118 MTUBATUBA
-\	Existing License Holder, NOT APPLICABLE	C \	3935 Existing Licence Holder Address:
5)	Existing Licence Holder: NOT APPLICABLE ID NO. NOT APPLICABLE	6)	NOT APPLICABLE
7)	Type of application: NEW OPERATING LICENCE	8)	Operating Licence Number: LGKZN0603000242
9)	Vehicle Type: MINIBUS	10)	1 X 15 (SEATED) + 0 (STANDING)
11)	Region: UMKHANYAKUDE		
12.1	2207TM22074410146169 - HLUHLUWE TO MTUBATUBA		
	FROM APPROVED TAXI RANK IN HLUHLUWE DAM TO APPROVED TAXI RAI TANK, ETHEMPELINI, KWAMTHOLO SCHOOL, NIJIKIJELA, MPUKANE, GWAI MADANISHINI THEN JOIN ROAD P495 VIA OPHONDWENI, MGINIDI TEA ROO STRAIGHT TO MTUBATUBA AND RETURN.	BALANDA,	DUTCH CHURCH, HLAZANE, THULASIBONE HIGH SCHOOL,
12.2	22074422077Z10146175 - 29. MTUBATUBA TAXI RANK TO MKHUZE TAXI RA	NK.	
	FROM APPROVED TAXI RANK IN MTUBATUBA TO APPROVED TAXI RANK II P235-1 STRAIGHT TO N2 ROAD THEN TURN RIGHT ON THE ROAD P234. PF	N MKHUZE ROCEED S	E TURN INTO JOHN ROSS HIGHWAY JOIN P237 ROAD AND JOIN TRAIGHT TO MKHUZE TAXI RANK AND RETURN
12.3	22074422074400146082 - BHEKUZULU TO MTUBATUBA		
	FROM APPROVED TAXI RANK IN BHEKUZULU TO APPROVED TAXI RANK IN ROAD P235 - VIA KWANINELA MANYAMFU,THANDANANI STORE STAIGHT T	N MTUBA TO MTUBA	TUBA, PASS ENKOSI THABETHE STORE, ESIBHAYI, TURN LEFT ON ITUBA.
12.4	22074422074400146170 - MONZI TO MTUBATUBA		
	FROM APPROVED TAXI RANK MONZI ON ROAD P397 TO APPROVED TAXI I AND JOIN ROAD P237AND TURN LEFT VIA PINE CAM SAFCOL, 121 BATTAL		
12.5	22074422074400146171 - MTUBATUBA TO KWANGWANASE		
	FROM MTUBATUBA TAXI RANK STRAIGHT TO JOHN ROSS HIGHWAY JOIN IN N2 ROAD THEN TURN RIGHT ON ROAD P522-1 VIA JOZINI PROCEED STI SIKHEMELELE, PHELANDABA DIRECT TO MANGUZI TAXI RANK AND RETUI	RAIGHT O	ND AND JOIN P235 - 1 STRAIGHT TO N2 ROAD PROCEED STRAIGHT N N2 ROAD THEN TURN RIGHT ON ROAD P522-1 VIA BHAMBANANA,
12.6	22074422074400146173 - MTUBATUBA TO MBAZWANA.		
	FROM MTUBATUBA TAXI RANK STRAIGHT TO JOHN ROSS HIGHWAY JOIN PROCEED STRAIGHT AND JOIN P453 VIA HLUHLUWE PROCEED TO JOIN F PROCEED STRAIGHT VIA LOWER MKHUZE AND PROCEED STRAIGHT TO F	ROAD P2-8	AND TURN LEFT THEN TURN RIGHT TO JOIN ROAD P466-1
12.7	22074422074400146174 - NTAMU TO MTUBATUBA		
	FROM APPROVED TAXI RANK IN NTAMU STORE TO APPROVED TAXI RANK ETHANDENI, EKWAKHENI SCHOOL AND TURN LEFT ON ROAD P235-1 THEI RETURN.	K IN MTUB N JOIN JO	ATUBA TAXI RANK VIA NKONYANA SCHOOL, MASANGO, KWANTULI, HN ROSS HIGHWAY DIRECT TO MTUBATUBA TAXI RANK AND
12.8	22074422074400146177 - PHAPHASI TO MTUBATUBA		
	FROM APPROVED TAXI RANK IN PHAPHASI TO APPROVED TAXI RANK IN N CROSS N2 ROAD AND JOIN ROAD P237 TURN LEFT ON RIVERVIEW ROAD JOHNROSS HIGHWAY AND GO STRAIGHT TO MTUBATUBA AND RETURN.		
12.9	22074422074400146178 - 31. FROM TAXI RANK IN BHEKAMANDLA TO TAXI	RANK IN N	ITUBATUBA.
	FROM APPROVED TAXI RANK IN BHEKAMANDLA TO APPROVED TAXI RAN KWANQIMULANE, TURN RIGHT ON N2, VIA EMASUNDWINI, MANGENEHLAT HEADING TO MTUBATUBA DIRECT TO MTUBATUBA TAXI RANK AND RETUI	THINI, KWA	
12.10	22074422074400146179 - 32. FROM TAXI RANK IN SHIKISHELA TO MTUBATU	UBA TAXI	RANK.
	FROM APPROVED TAXI RANK IN SHIKISHELA TO APPROVED TAXI RANK IN KWAMADABULI, SPHONGO, TURN LEFT TO JOIN ROAD P235/1, DIRECT TO		
12.11	22074422074400146180 - 33. FROM APPROVED TAXI RANK IN MAZALA TO A	APPROVE	D TAXI RANK IN MTUBATUBA.
	FROM APPROVED TAXI RANK IN MAZALA TO APPROVED TAXI RANK IN MT EMASUNDWINI, MONDI STRAIGHT, TURN LEFT AT NKODIBE INTERSECTIO		
12.12	22074422074400146182 - 34. FROM APPROVED TAXI RANK IN OGENGELE T	O APPRO	VED TAXI RANK IN MTUBATUBA.
	FROM APPROVED TAXI RANK IN OGENGELE TO APPROVED TAXI RANK IN PHUMLANI, SOLOMDONI, MTHETHWA, SIBHAYI STORE, NDLAZI, JOIN ROA		
12.13	22074I22074400147457 - ST LUCIA TO MTUBATUBA TAXI RANK		
	FROM APPROVED TAXI RANK IN ST LUCIA TO APPROVED TAXI RANK IN M AND RETURN (NO INTERMIEDIATE PASSENGERS TO BE CONVEYED).	TUBATUB	A GO STRAIGHT ON ROAD P237 STRAIGHT TO MTUBA TAXI RANK
12.14	2207442207XJ10053397 - MTUBATUBA TO EMPANGENI.		

3. FROM APPROVED TAXI RANK IN MTUBATUBA, TURN LEFT ON INYATHI ROAD, TURN LEFT ON RIVERVIEW ROAD, TURN RIGHT ON P237 ROAD, JOIN N2, TURN LEFT AND PROCEED STRAIGHT, TURN RIGHT TO JOIN ROAD R102, PROCEED STRAIGHT TO EMPANGENI, TAKE TURNER ROAD, STRAIGHT TO B-RANK RETURN BACK ON TURNER ROAD, TURN LEFT ON R34, TURN RIGHT TO A-RANK AND RETURN.



LGKZNG19-2021-SEP REGION: ALL

12.15 2207442209QU10053396 - MTUBATUBA TO MANDENI

FROM APPROVED TAXI RANK IN MTUBATUBA, TURN LEFT ON INYATHI ROAD, TURN LEFT ON RIVERVIEW ROAD, TURN RIGHT ON P237 ROAD, JOIN N2, BEFORE EMPANGENI, TURN RIGHT, JOIN ROAD R102, PASS EMPANGENI, PASS GINGINDLOVU, TURN RIGHT ON ROAD P459, STRAIGHT TO MANDENI TAXI RANK AND RETURN.

RESTRICTION: ONLY DROPPING OF PASSENGERS IS ALLOWED.

12.16 22074420018410053408 - MTUBATUBATO DURBAN.

1. FROM APPROVED TAXI RANK IN MTUBATUBA, TURN LEFT ON INYATHI ROAD, LEFT ON RIVERVIEW ROAD, TURN RIGHT ON P237 ROAD, JOIN N2 ROAD, TURN LEFT, STRAIGHT EMPANGENI, TURN RIGHT TO ROAD R102, PASS EMPANGENI, STANGER, TONGAAT, VERULAM (DROPPING OFF PASSENGERS CAN ONLY BE DONE) THAN JOIN M41 ROAD, PASS GATEWAY AND JOIN M4, PROCEED STRAIGHT TO DURBAN, TURN RIGHT ON ARGYLE STREET, TURN LEFT TO UMNGENI ROAD, PROCEED TO LEOPARD ROAD, TURN RIGHT TO ALICE STREET STRAIGHT TO UMNGENI, TURN LEFT, PROCEED TO UMNGENI ROAD, STRAIGHT TO DURBAN STATION AND RETURN NO IMMEDIATE PASSENGERS BETWEEN THE TWO POINTS.

RESTRICTIONS: NO PICKING UP ALONG THE ROUTE.

ALTERNATIVE ROUTE

FROM APPROVED TAXI RANK IN MTUBATUBA, TURN LEFT IN INYATHI ROAD, TURN LEFT ON RIVERVIEW ROAD, TURN RIGHT ON P237 ROAD, JOIN N2, PROCEED STRAIGHT ON FREEWAY, PASS MTHUNZINI TOLLGATE, MVOTI PLAZA, TURN LEFT ON M4 ROAD, PASS BALLITO, MHLANGA, LALUCIA, STRAIGHT TO DURBAN, JOIN ARGYLE STREET, TURN LEFT UMNGENI ROAD, PROCEED LEOPARD ROAD, TURN RIGHT PROCEED TO WARWICK AVENUE, TURN RIGHT ALICE STREET, STRAIGHT TO UMNGENI ROAD, TURN LEFT, PROCEED ON UMNGENI ROAD, STRAIGHT TO DURBAN STATION AND RETURN.

ALTERNATIVE ROUTE.

FROM APPROVED TAXI RANK IN MTUBATUBA, TURN LEFT ON INYATHI ROAD, TURN LEFT ON RIVERVIEW, TURN RIGHT ON P237 ROAD, JOIN N2, TURN LEFT, PROCEED STRAIGHT PASS MTHUNZINI TOLLGATE, UMVOTI PLAZA, TONGATHI TOLLGATE PROCEED STRAIGHT, TURN LEFT ON ROAD R102, PROCEED STRAIGHT AND JOIN UMNGENI ROAD, TURN LEFT PROCEED AND UMNGENI ROAD, STRAIGHT TO DURBAN STATION AND RETURN.

ONLY DROPPING OF PASSENGERS IS ALLOWED.

12.17 2207442207W310053398 - MTUBATUBA TO RICHARDS BAY

FROM APPROVED TAXI RANK IN MTUBATUBA, TURN LEFT INYATHI ROAD, LEFT ON RIVERVIEW ROAD, TURN RIGHT ON P237 ROAD, JOIN N2, TURN LEFT, PROCEED STRAIGHT, TURN RIGHT ON D249, STRAIGHT TO ENSELENI, DROP AND PROCEED ON ROAD P517, CROSS N2, JOIN P231, STRAIGHT TO RICHARDS BAY AND RETURN.

12.18 22074422076I10053400 - MTUBATUBA TO NONGOMA.

FROM APPROVED TAXI RANK IN MTUBATUBA TO APPROVED TAXI RANK IN NONGOMA, FROM MTUBATUBA TAXI RANK, JOIN INYATHI ROAD, TURN RIGHT ON RIVERVIEW ROAD, STRAIGHT TO JOIN ROAD P235/1, PASS HLABISA, NO PICKING UP ANDDROPPING OFF OF PASSENGERS, PROCEED STRAIGHT TO ROAD P235/1, PROCEED STRAIGHT TO NONGOMA TAXI RANK AND RETURN.

12.19 22074422074400053418 - NTONDWENI TAXI RANK TO MTUBATUBA TAXI RANK.

FROM APPROVED TAXI RANK NTONDWENI TO APPROVED TAXI RANK IN MTUBTUBA PASS ZAMANI STORE ON ROAD D495, DUMA SCHOOL, MEYIWA BUTHELEZI, HLAZANE, SIKOTHINI STORE, NDIMANDE HIGH SCHOOL, WOZA STORE, EMBONGOLWENI AND KOIN RAOD D1913 TURN RIGHT PASS KHULEKANI STORE, NDIMANDE BRIDGE, SEBENZANATHI TEA ROOM, MANZAMNANDI SCHOOL, KHULEKANI STORE, NDIMANDE BRIDGE, SEBENZANATHI TEA ROOM, MANZAMNANDI SCHOOL, KHULEKANI STORE, DNIMANDE BRIDGE, SEBENZANATHI TEA ROOM, MANZAMNANDI SCHOOL, MBONGWENI SCHOOL, BHEKUMUSA CHURCH, QEDUMONA STORE, EZAGILENI, EMGANWINI EMKHULHUNIN, CROSS IHLAZANE RIVER STRAIGH TO JOIN N2 ROAD AND TURN RIGHT AT KWASQUMBE INTERSECTION THEN LEFT AT NKODIBE INTERSECTION TO JOIN ROAD P2S5/1DIRECT TO MTUBATUBA TAXI RANK.

12.20 22074422074400053407 - KWAMSANE TAXI RANK TO MTUBATUBA TAXI RANK

FROM APPROVED TAXI RANK IN MTUBATUBA TO APPROVED TAXI RANK IN KWAMSANE TOWNSHIP FROM MTUBATUBA TAXI RANK, TURN LEFT ON INYATHI ROAD, TURN LEFT ON N2 ROAD PASS FOUR OF US, MKHONZA, EGUGULETHU SUPERMARKET KWAMKHONZA, TURN TO THE TAXI RANK AND RETURN NO RESTRICTION ON PICK UP AND DROP PASSENGERS.

12.21 22074422074400053406 - VULAMEHLO TAXI RANK TO MTUBATUBA TAXI RANK.

FROM APPROVED TAXI RANK IN VULAMEHLO, PASS EMALANDA H.P.SCHOOL, EMAJUBENI, BHEKANI EZINGQAWENI, KWANSISANDE JOIN ROAD P235, STRAIGHT TO MTUBATUBA TAXI RANK AND RETURN.

12.22 22074422074400053405 - RIVERVIEW TAXI RANK TO MTUBATUBA TAXI RANK

FROM APPROVED TAXI RANK IN RIVERVIEW TO APPROVED TAXI RANK IN MTUBATUBA, PROCEED ON RIVERVIEW ROAD, PASS MTUBATUBA PRIMARY SCHOOL, DIRECT TO MTUBATUBA TAXI RANK AND RETURN.

12.23 22074422074400053404 - PHAPHASI TAXI RANK TO MTUBATUBA TAXI RANK

FROM APPROVED TAXI RANK IN PHAPHASI TO APPROVED TAXI RANK IN MTUBATUBA, PASS BONGANI STORE, DUTCH REFORM CHURCH, KWASHANDU STORE, JOIN ROAD P484, VIA SWELIHLE STORE, ESIGQOKWENI, NKOMBOSE, MNYAKAZI, MDUNGE BUTCHERY, EMNGAMAZINI, FOUR OF US SERVICE STATION, CROSS N2 ROAD, JOIN P237, TURN LEFT ON RIVERVIEW ROAD, TURN RIGHT ON INYATHI ROAD, STRAIGHT TO MTUBATUBA TAXI RANK AND RETURN.

ALTERNATIVE ROUTE

FROM APPROVED TAXI RANK IN PHAPHASI TO APPROVED TAXI RANK IN MTUBATUBA. FROM P484 ROAD VIA MYAKAZA, NKOMBOSE, BHOBOZA, CROSS N2 AND JOIN ROAD P237 TURN LEFT ON RIVERVIEW ROAD AND TURN RIGHT TO JOIN INYATHI ROAD, AND TURN RIGHT AGAIN TO JOIN JOHNROSS HIGHWAY AND GO STRAIGHT TO MTUBATUBA TAXI RANK AND RETURN.

12.24 22074422074400053403 - SOMKHELE TAXI RANK TO MTUBATUBA TAXI RANK.

FROM APPROVED TAXI RANK IN SOMKHELE TO APPROVED TAXI RANK IN MTUBATUBA, PROCEED STRAIGHT TO ROAD P235/1, PASS MGWAZENI SCHOOL, MGEZA, NKWALINI, MDOLOMBA, NINELA MANYAMFO, THANDANANI STORE, ZAKHE BOTTLE STORE, MASUKU DIRECT TO MTUBATUBA TAXI RANK AND RETURN.

12.25 22074422074400053402 - 8. FROM KWAMAZIBUKO TAXI RANK TO MTUBATUBA TAXI RANK.

FROM APPROVED TAXI RANK IN KWAMAZIBUKO TO APPROVED TAXI RANK IN MTUBATUBA, PASS ECHIBINI, PROCEED STRAIGHT ON P235/1, AND PASS MPUKUNYONI, MADIDA, EKUPHELENI, NKODIBE N2 INTERSECTION, ESKOM DIRECT TO MTUBATUBA TAXI RANK.



GAZETTE LGKZNG19-2021-SEP

REGION: ALL

	12.26	2207442207TM10053401 - 7. MTUBATUBA TO HLUHLUWE.
		FROM APPROVED TAXI RANK IN MTUBATUBA TO APPROVED TAXI RANK IN HLUHLUWE, FROM MTUBATUBA TAXI RANK, STRAIGHT TO JOHN ROSS HIGHWAY, JOIN ROAD P327, TURN LEFT JOINING RIVERVIEW ROAD, TURN RIGHT AND PROCEED STRAIGHT JOINING N2 ROAD, PROCEED STRAIGHT JOINING P453, STRAIGHT TO HLUHLUWE TAXI RANK AND RETURN.
ĺ	12.27	22074422074400053399 - MTUBATUBA TO HLABISA
		FROM APPROVED TAXI RANK IN MTUBATUBA TO APPROVED TAXI RANK IN HLABISA, FROM MTUBA TAXI RANK GO STRAIGHT, JOIN JOHN ROSS HIGHWAY, TURN LEFT JOIN ROAD P237,TURN RIGHT, JOIN ROAD P235-1, PROCEED STRAIGHT TO HLABISA AND RETURN.
	12.28	22074422074400147455 - NKUNDUSI TAXI RANK TO MTUBATUBA TAXI RANK
		FROM APPROVED TAXI RANK IN NKUNDUSI, JOIN ROAD D1992 TO APPROVED TAXI RANK IN MTUBATUBA, PASS NKUNDUSI, QAKWINI, MFEKAYI, EMPANGENI, JOIN ROAD P380, TURN RIGHT TO JOIN N2 ROAD AND TURN LEFT ON ROAD P237, NQIMULANE, TURN RIGHT ON JOHN ROSS HIGHWAY, STRAIGHT TO MTUBATUBA TAXI RANK AND RETURN.



LGKZNG19-2021-SEP

REGION: ALL

Application Number: APP0132243 1)

Applicant: NP NGCOBO ID NO. 7208030333084 3)

Association: SOBANTU TAXI ASSOCIATION

Existing Licence Holder: GT NGCOBO 5)

ID NO. 4201295214084

Gazette Number: LGKZNG19-2021-SEP 2)

Applicant Address: 4) 514 SIKHOSANA STREET SOBANTU

3201

Existing Licence Holder Address: 514 SKHOSANA STREET PIETERMARITZBURG KWAZULU-NATAL KWA-ZULU NATAL 3201

Type of application: RENEWAL AND DECEASED TRANSFER

Vehicle Type: MINIBUS 9)

8) Operating Licence Number: LGKZN0403001400

1 X 12 (SEATED) + 0 (STANDING) 10)

11) Region: UMGUNGUNDLOVU

22066822068T00049021 - SOBANTU TO RETIEF STREET

INBOUND (FORWARD)
FROM (ORIGIN): SOBANTU TERMINUS - SIKHOSANA/MENDI (KPR0195) VIA: SIKHOSANA, RETURN SIKHOSANA, PROMED, OHRTMANN, ECHO, BULWER,
RETIEF TO (DESTINATION): RETIEF STREET RANK NO.4-CHURCH TO LONGMARKET (KPC0049)OUTBOUND (RETURN) FROM (ORIGIN): RETIEF STREET
TANK NO.4 CHURCH TO LONGMARKET (KPC0049) VIA: RETIEF, BULWER, ECH, OHRTMANN, PROMED, SIKHOSANA TO (DESTINATION): SOBANTU
TERMINUS - SIKHOSANA/MENDI (KPR0195).

6)

12.2 22066822068T00049020 - SOBANTU TO FREEDOM SQUARE

INBOUND (FORWARD)
FROM (ORIGIN): SOBANTU TERMINUS - SIKHOSANA/MENDI (KPR0195) VIA SIKHOSANA, RETURN, SIKHOSANA, PROMED, OHRTMANN, ECHO, BULWER,
RETIEF, CHURCH, OLD MARKETTO (DESTINATION): FREEDOM SQUARE RANK NO.1 OFF - LONGMARKET (KPC007) OUTBOUND (RETURN) FROM
(ORIGIN): FREEDOM SQUARE RANK NO.1 OFF E LONGMARKET (KPC007) VIA LONGMARKET, RETIEF, BULWER, ECHO, OHRTMANN, PROMED,
SIKHOSANA TO (DESTINATION): SOBANTU TERMINUS - SIKHOSANA/MENDI (KPR0195).



LGKZNG19-2021-SEP

REGION: ALL

Application Number: APP0132250 1)

Applicant: BF MBATHA ID NO. 7006040664088 3) Association: NOT AVAILABLE

Existing Licence Holder: NOT APPLICABLE 5) **ID NO. NOT APPLICABLE**

Type of application: NEW OPERATING LICENCE

Vehicle Type: MINIBUS 9)

11) Region: AMAJUBA

Gazette Number: LGKZNG19-2021-SEP 2)

Applicant Address: 4) P O BOX 23248 NEWCASTLE 2940

Existing Licence Holder Address: 6) NOT APPLICABLE

8) Operating Licence Number: NOTAVAILABLE

1 X 15 (SEATED) + 0 (STANDING) 10)

REGION: AMAJUBA

KZPRERC2842061 - SCHOLARS AND THEIR PERSONAL EFFECTS:
161072 MANZANA (OSIZWENI TOWNSHIP) TO KHASELIHLE PRIMARY SCHOOL
STARTING FROM HOUSE NUMBER 161072 MANZANA (OSIZWENI TOWNSHIP), TURN RIGHT TO HOUSE NUMBER 161073 MANZANA OSIZWENI
TOWNSHIP PICK UP ONE CHILD DRIVE STRAIGHT TURN RIGHT DRIVE STRAIGHT TO HOUSE NUMBER 161073 MANZANA OSIZWENI
TOWNSHIP PICK UP ONE CHILD, DRIVE STRAIGHT TURN LEFT DRIVE STRAIGHT TO HOUSE NUMBER 161113 MANZANA OSIZWENI TOWNSHIP PICK UP
ONE CHILD, DRIVE STRAIGHT TURN LEFT DRIVE STRAIGHT TOH HOUSE NUMBER 161113 MANZANA OSIZWENI TOWNSHIP
PICK UP ONE CHILD, DO A U-TURN DRIVE STRAIGHT TURN LEFT DRIVE STRAIGHT TO HOUSE 201599 MANZANA OSIZWENI TOWNSHIP PICK UP THREE
CHILDREN, DRIVE STRAIGHT TOH HOUSE STRAIGHT TOHOUSE NUMBER 201682 MANZANA OSIZWENI TOWNSHIP PICK UP ONE CHILD DRIVE STRAIGHT
TURN RIGHT DRIVE STRAIGHT TO HOUSE NUMBER 201692 MANZANA OSIZWENI PICK UP ONE CHILD DRIVE STRAIGHT
TURN RIGHT DRIVE STRAIGHT TOHOUSE NUMBER 201692 MANZANA OSIZWENI TOWNSHIP PICK UP ONE CHILD DRIVE STRAIGHT
TURN RIGHT DRIVE STRAIGHT TOHOUSE NUMBER 201693 MANZANA OSIZWENI TOWNSHIP PICK UP ONE CHILD DRIVE STRAIGHT
TURN RIGHT DRIVE STRAIGHT TOHOUSE NUMBER 201590 MANZANA OSIZWENI PICK UP ONE CHILD DRIVE STRAIGHT
TOHOUSE NUMBER CA10 OSIZWENI PICK UP ONE CHILD, DRIVE STRAIGHT TURN RIGHT DRIVE STRAIGHT TO HOUSE NUMBER C315 OSIZWENI PICK UP ONE CHILD DRIVE STRAIGHT
TOHOUSE NUMBER C413 OSIZWENI PICK UP CHILD, DRIVE STRAIGHT TURN RIGHT DRIVE STRAIGHT TURN RIGHT DRIVE STRAIGHT TURN RIGHT DRIVE STRAIGHT TOHOUSE NUMBER
C530 OSIZWENI PICK UP ONE CHILD, DRIVE STRAIGHT TURN RIGHT DRIVE STRAIGHT TURN RIGHT DRIVE STRAIGHT TOHOUSE NUMBER
C530 OSIZWENI PICK UP ONE CHILD, DRIVE STRAIGHT TURN RIGHT DRIVE STRAIGHT TOHOUSE STRAIGHT TOHOUSE NUMBER
C530 OSIZWENI PICK UP ONE CHILD, DRIVE STRAIGHT TURN RIGHT DRIVE STRAIGHT PASS SPAR STORE MADADENI
TOWNSHIP, DRIVE STRAIGHT PASS NODLELA BOTTLE STORE OSIZWENI TOWNSHIP, DRIVE STRAIGHT PASS SPAR STORE MADADENI
TOWNSHIP REACH STOP SIGN TURN RIGHT DRIVE STRAIGHT TEACH ROOD FIRM

This gazette is also available free online at www.gpwonline.co.za



LGKZNG19-2021-SEP

REGION: ALL

Application Number: APP0132252

Applicant: PU MAGAGULA 3) ID NO. 6310230415082

Association: MADADENI TAXI OWNERS ASSOCIATION

Existing Licence Holder: Z MAGAGULA 5) ID NO. 5305195466089

Type of application: DECEASED TRANSFER

Vehicle Type: MINIBUS

11) Region: AMAJUBA

Existing Licence Holder Address:

Applicant Address:

O BOX 6068

INGQAYIZIVELE

P O BOX60685 MADADENI KWAZULU- NATAL

Operating Licence Number: LGKZN0103001102 8)

Gazette Number: LGKZNG19-2021-SEP

1 X 13 (SEATED) + 0 (STANDING) 10)

2202BR2100F500057617 - MADADENI (KWANYEMBE) TO NEWCASTLE
FROM N SECTION TAXI RANK KWANYEMBE, TURN RIGHT ENTER P SECTION ENTER ROAD FROM P1 STOP, VIA POST BOX, TURN LEFT AT STAFFORD
CLINIC OR RIGHT. TURN RIGHT ENTER M SECTION. TURN RIGHT AT ROAD INTERSECTION VIA DEDANGIFUNDE HIGH SCHOOL, TURN LEFT
MUZIKAYISE JUNIOR PRIMARY, TURN RIGHT ENTER L SECTION STRAIGHT TURN LEFT ON ROAD BETWEEN SECTION 7 AND SECTION 6 TO MADADENI
BREWERPY VIA VIRGINIA SUPERMARKET, VIA MADADENI LIGHT INDUSTRIES, VIA BINDA HARDWARE MOYOMUHLE TAXI RANK AND COMMUNITY
CENTRE. AT ROBOT TURN RIGHT ENTER MAIN ROAD P483 FROM NEWCASTLE TO OSIZWENI, BUFFALO FLATS AND UTRECHT TO NEWCASTLE AT
INGAGANE ROBOT CROSS-OVER INGAGANE RIVER TURN LEFT AT KEYWAY MOTORS ROBOT INTO ASIPHEPHE ROAD ENTER ALBERT WESSELS
ROAD. VIA LIGHT AND TEXTILE INDUSTRIES EMABHODINI TO NEWCASTLE VIA PROTECTION SERVICE TURN RIGHT ALLEN STREET PROCEED TURN
LEFT AT KIRKLAND STREET, TURN RIGHT AT VOORTREKKER STREET PROCEED ACROSS TERMINUS STREET, ENTER APPROVED NEWCASTLE TAXI
RANK. RETURN WITH SAME ROUTE TO MADADAENI TOWNSHIP.

2)

4)

6)

12.2

2202BQ2100F500057632 - NEWCASTLE TAXI RANK TO NEWCASTLE TOWNLANDS
FROM TAXI RANK INTO TERMINUS STREET TURN LEFT AT VOORTREKKER STREET TURN LEFT INTO KIRKLAND STREET, TURN LEFT INTO ALLEN
STREET, PROCEED STRAIGHT TURN RIGHT AT DRAKENSBURG DRIVE PROCEED STRAIGHT, VIA MONTE VISTA, TURN LEFT INTO AQUAMARINE DRIVE,
TURN RIGHT INTO AMETHYST ROAD PROCEED STRAIGHT TURN RIGHT AT DRAKENSBURG DRIVE, TURN LEFT INTO VICTORIA ROAD PROCEED
STRAIGHT VIA AMAJUBA LODGE, CHECKERS SHOPPING CENTRE, TURN RIGHT AT ROBOT INTO ALLEN STREET PICK AND DROP TO AND FROM.
RETURN WITH SAME ROUTE TO NEWCASTLE TAXI RANK.

12.3 2100F52202BQ00057662 - NEWCASTLE TO NORMANDEEN

FROM NEWCASTLE TAXI RANK EXIT WITH TERMINUS STREET TURN LEFT WITH SUTHERLAND STREET TURN RIGHT WITH SCOTT STREET TO LENNOXTON WITH ROAD P39 TO NORMANDIEN PICK AND DROP RETURNING USING SAME ROUTE.

12.4

LENNOXTON WITH ROAD P39 TO NORMANDIEN PICK AND DROP RETURNING USING SAME ROUTE.

2202BR2202BS00057622 - MADADENI TO OSIZWENI
FROM MADADENI TO OSIZWENI TO OSIZWENI
FROM MADADENI TO OSIZWENI TOWNSHIP FROM MAGISTRATE OFFICE, MADADENI TOWNSHIP, TURN LEFT ENTER ROAD BETWEEN SECTION 2 AND
MUNICIPALITY OFFICES. TURN RIGHT AT BP GARAGE PROCEED STRAIGHT VIA IMBONGOLWENI CHURCH, VIA KHUZANI SHOPPING CENTRE VIA
METHODIST CHURCH. SECTIONS 1 PROCEED STRAIGHT AT FOUR WAY STOP ON ROAD BETWEEN RIVERSIDE HOUSES AND SECTION 3 TURN RIGHT
AT KWAMABOYA. VIA EHASHINI STOP. VIA ST HOHN CHURCH, TURN RIGHT AT CHECKERS SHOPPING CENTER VIA CLINIC SECTION 3, TURN LEFT AT
CLINIC, AND PROCEED VIA MADADENI LIBRARY, VIA BEER WHOLESALE DEPORT, VIA MAZIBUYE TESTING STATION. PROCEED STRAIGHT, AT
ZENZELE SHOPPING CENTER, TURN RIGHT AND TURN LEFT VIA MADADENI HOSPITAL ROAD BETWEEN SECTION 6 AND MADADENI HOSPITAL, TURN
LEFT AT AMAZULU HIGH SCHOOL, TURN RIGHT AT ROAD INTERSECTION (ROAD BETWEEN SECTION 6 AND SECTION), VIA MADODAD SHOPPING
ENTERPRISE, TURN RIGHT AT MADADENI BREWERY VIA MOYOMUHLE TAXI RANK, TURN LEFT AT THE ROBOT ENTER ROAD TO OSIZWENI AND
UTRECHT VIA NINE MILLE STOP, VIA BLAAUBOSCH AREA, TURN RIGHT AT KANARAGENI, TURN LEFT AT THE ROBOT ENTER ROAD TO OSIZWENI AND
UTRECHT VIA OHUBIMFUNDO S. P. SCHOOL AND VIA XOLANI HIGH SCHOOL. TURN RIGHT AT KWAMASHU STOP. TURN LEFT AT MPHAZIMA
POST OFFICE (OSIZWENI) AND S.A.P.S. STATION, TURN LEFT PROCEED STRAIGHT TO TOP TANK, TURN LEFT KWAMBHOKO (SAND SUPPLY DEPORT)
VIA LONG HOMES HOUSING, TURN RIGHT AT MYSHEKETSHENI SECTION, VIA KWA BOS SHOPPING CENTRE, ROD KERTSHOW HIGH SCHOOL FOR THE ROAD TO MASKOPHASINI, TURN LEFT AT WHAZIMA
POST OFFICE (OSIZWENI) AND S.A.P.S. STATION, TURN LEFT PROCEED STRAIGHT TO TOP TANK, TURN LEFT KWAMBHOKO (SAND SUPPLY DEPORT)
VIA LONG HOMES HOUSING, TURN RIGHT AT MYSHEKETSHENI SECTION, VIA KWA BOS SHOPPING CENTRE, ROD FIRE STATION LEFT AT WHAZIMA
POST OFFICE (OSIZWENI) AND S.A.P.S. STATION, TURN LEFT PROCEED STRAIGHT TO TOP TANK, TURN LEFT KWAMBHOKO (SAND SUPPLY DEPORT)
VIA

12.5

2202BQ2202BQ00057642 - NEWCASTLE TO DANNHAUSER
FROM NEWCASTLE TAXI RANK ENTER TERMINUS STREET, TURN LEFT AT VOORTREKKER STREET TURN LEFT KIRKLAND STREET, TURN RIGHT INTO
ALLEN STREET PROCEED STRAIGHT TO ARBOR PARK SUBURB, TURN RIGHT INTO N11 ROAD PROCEED STRAIGHT TO BALLENGICH TURN LEFT INTO
R621 ROAD TO SKOBARIN SETTLEMENT PROCEED STRAIGHT TURN RIGHT ENTER DANNHAUSER TOWN TURN LEFT TO DANNHAUSER APPROVED TAXI RANK, RETURN WITH SAME ROUTE TO NEWCASTLE



LGKZNG19-2021-SEP

REGION: ALL

Application Number: APP0132255 1)

Applicant: CZ MALEMBE ID NO. 7112175557087 3) Association: NOT AVAILABLE

Gazette Number: LGKZNG19-2021-SEP 2)

Applicant Address: 4) P.O BOX 25467 NEWCASTLE 2940

Existing Licence Holder Address: 6)

Existing Licence Holder: NOT APPLICABLE **ID NO.** NOT APPLICABLE

NOT APPLICABLE

Type of application: NEW OPERATING LICENCE

8) Operating Licence Number: NOTAVAILABLE

Vehicle Type: MINIBUS 9)

1 X 15 (SEATED) + 0 (STANDING) 10)

11) Region: AMAJUBA

IZZPERC2842110 - SCHOLARS AND THEIR PERSONAL EFFECTS:

NO. 330 KWAMATHUKUZA, MADADENI TO MBALENHLE PRIMARY SCHOOL
STARTING AT HOUSE NO. 930 KWAMATHUKUZA MADADENI TURN LEFT DRIVE STRAIGHT ON LOCAL STREET DRIVE STRAIGHT TURN RIGHT TO HOUSE NO. 1104 KWAMATHUKUZA MADADENI PICK UP 2 LEARNERS, TURN BACK DRIVE STRAIGHT TURN RIGHT TO HOUSE NO. 1124
KWAMATHUKUZA MADADENI PICK UP 1 LEARNER, DRIVE STRAIGHT TURN LEFT DRIVE STRAIGHT TO HOUSE NO. 1257 KWAMATHUKUZA MADADENI PICK UP 1
LEARNER, DRIVE STRAIGHT TURN RIGHT AND DRIVE STRAIGHT TURN RIGHT TO HOUSE NO. 1297 KWAMATHUKUZA MADADENI PICK UP 1
LEARNER, DRIVE STRAIGHT TURN LEFT DRIVE STRAIGHT TO HOUSE NO. 1304 KWAMATHUKUZA MADADENI PICK UP 1
LEARNER, DRIVE STRAIGHT TURN RIGHT DRIVE STRAIGHT TO HOUSE NO. 1304 KWAMATHUKUZA MADADENI PICK UP 1
LEARNER, DRIVE STRAIGHT TURN RIGHT TO HOUSE NO. 1360 KWAMATHUKUZA MADADENI PICK UP 1
LEARNER, DRIVE STRAIGHT TURN RIGHT ON THE LOCAL STREET DRIVE STRAIGHT TO HOUSE NO. 1379 KWAMATHUKUZA
MADADENI PICK UP 1
LEARNER, DRIVE STRAIGHT TURN RIGHT ON THE LOCAL STREET DRIVE STRAIGHT TO HOUSE NO. 1379 KWAMATHUKUZA
MADADENI PICK UP 1
LEARNER, DRIVE STRAIGHT TURN RIGHT DRIVE STRAIGHT TO HOUSE NO. 995 KWAMATHUKUZA MADADENI PICK UP 1
LEARNER, TURN BACK DRIVE STRAIGHT TURN RIGHT DRIVE STRAIGHT TO HOUSE NO. 995 KWAMATHUKUZA MADADENI PICK UP 1
LEARNER, DRIVE
STRAIGHT TURN RIGHT AND DRIVE STRAIGHT TURN RIGHT TO HOUSE NO. 995 KWAMATHUKUZA MADADENI PICK UP 1
LEARNER, DRIVE
STRAIGHT TURN RIGHT AND DRIVE STRAIGHT TURN RIGHT TO HOUSE NO. 995 KWAMATHUKUZA MADADENI PICK UP 1
LEARNER, DRIVE
STRAIGHT TURN RIGHT AND DRIVE STRAIGHT TURN RIGHT TO HOUSE NO. 995 KWAMATHUKUZA MADADENI PICK UP 1
LEARNER, DRIVE
STRAIGHT TURN RIGHT AND DRIVE STRAIGHT TURN RIGHT ON THE LOCAL STREET DRIVE STRAIGHT TO HOUSE NO. 415 KWAMATHUKUZA
MADADENI PICK UP 1
LEARNER, DRIVE STRAIGHT TURN RIGHT ON THE LOCAL STREET DRIVE STRAIGHT TO HOUSE NO. 415 KWAMATHUKUZA
MADADENI PICK UP 1
LEARNER, DRIVE STRAIGHT TURN RIGHT TO HOUSE NO. 4938 KWAMATHUKUZA
MADADENI PICK UP 1
LEARNER, DRIVE STRAIGHT TURN R

IN THE AFTERNOON USE THE SAME ROUTE IN REVERSE TO PICK ALL LEARNERS AT SCHOOL PICK-UP ZONE AND DROP LEARNERS AT THEIR HOMES.



LGKZNG19-2021-SEP **REGION: ALL**

- 1) Application Number: APP0132256
- Applicant: KS ZUKE ID NO. 0007095263088 Association: NOT AVAILABLE 3)
- Existing Licence Holder: NOT APPLICABLE ID NO. NOT APPLICABLE 5)
- Type of application: NEW OPERATING LICENCE 7)
- Vehicle Type: MOTORCAR 9)
- 11) Region: UGU-OGWINI

- 2) Gazette Number: LGKZNG19-2021-SEP
- Applicant Address: P.O BOX 45071 PORT SHEPSTONE 4) 4240
- **Existing Licence Holder Address:** NOT APPLICABLE 6)
- Operating Licence Number: NOTAVAILABLE 8)
- 1 X 4 (SEATED) + 0 (STANDING) 10)
- KZPRERC2841473 FROM PORT SHEPSTONE CBD TO POINTS WITHIN THE RADIUS OF 50KM AND RETURN.



LGKZNG19-2021-SEP

REGION: ALL

- Application Number: APP0132258 1)
- Applicant: S NAICKER ID NO. 5006055123089 Association: NOT AVAILABLE 3)
- Existing Licence Holder: NOT APPLICABLE ID NO. NOT APPLICABLE 5)
- 7) Type of application: NEW OPERATING LICENCE
- 9) Vehicle Type: MOTORCAR
- 11) Region: UMGUNGUNDLOVU

- Gazette Number: LGKZNG19-2021-SEP 2)
- Applicant Address: 12 DORIS CRESCENT NORTHDALE 4) PIETERMARITZBURG 3201
- Existing Licence Holder Address: NOT APPLICABLE 6)
- Operating Licence Number: LGKZN0404000004 8)
- 10) 1 X 4 (SEATED) + 0 (STANDING)
- 12.1 FROM 12 DORIS CRESCENT, PIETERMARITZBURG TO POINTS WITHIN A RADIUS OF 50 (FIFTY) KILOMETERS THEREFROM AND RETURN.



LGKZNG19-2021-SEP **REGION: ALL**

1) Application Number: APP0132259

Applicant: S NXESI ID NO. 8606075985081 Association: NOT AVAILABLE 3)

Existing Licence Holder: NOT APPLICABLE ID NO. NOT APPLICABLE 5)

Type of application: NEW OPERATING LICENCE 7)

Vehicle Type: MOTORCAR 9)

11) Region: UGU-OGWINI

2) Gazette Number: LGKZNG19-2021-SEP

Applicant Address: DAN PIENAAR DRIVE NO9 PORT SHEPSTONE 4) 4240

Existing Licence Holder Address: NOT APPLICABLE 6)

Operating Licence Number: NOTAVAILABLE 8)

1 X 4 (SEATED) + 0 (STANDING) 10)



LGKZNG19-2021-SEP

REGION: ALL

1) Application Number: APP0132260

3) Applicant: CS NDAWO ID NO. 6205060481081

Association: KLIPRIVER TAXI ASSOCIATION

5) Existing Licence Holder: MC NDAWO

ID NO. 6201125784080

2) Gazette Number: LGKZNG19-2021-SEP

4) Applicant Address: 37 CALDENE DRIVE LADYSMITH 3370

6) Existing Licence Holder Address: 37 CALDENE DRIVE

LADYSMITH KWAZULU-NATAL

3370

7) Type of application: DECEASED TRANSFER

9) Vehicle Type: MINIBUS

8) Operating Licence Number: LGKZN0303000368

10) 1 X 13 (SEATED) + 0 (STANDING)

11) Region: UTHUKELA

12.1 2202E22100BF00051130 - MODDELKLOOF TO LADYSMITH.

INBOUND

FROM LIMITHILL TAXI RANK TURN LEFT INTO HELPMEKAAR ROAD AND LEFT INTO BLOUKRANS ROAD, RIGHT INTO FIRST AVENUE, RIGHT INTO SIXTH STREET, RIGHT INTO THIRD AVENUE, LEFT INTO FIRST STREET, RIGHT INTO METFORD ROAD, LEFT INTO SECOND AVENUE, LEFT INTO AQUARUIS ROAD, LEFT INTO FIRST STREET AND JOIN MULLER STREET, RIGHT INTO RIETFORD ROAD, LEFT INTO LONGTON ROAD, LEFT INTO KOMMANDO ROAD, RIGHT INTO RIDDEL ROAD, RIGHT INTO RIDDEL ROAD, RIGHT INTO SECOND INTO THE ROAD ROAD ROAD INTO ILLING ROAD, ROAD, ROAD, ROAD ROAD ROAD INTO ILLING ROAD, OFFLOAD AND LOAD AND TURN RIGHT INTO ALFRED STREET, LEFT INTO CRAWSHAW ROAD, INTO LYELL STREET TAXI RANK.

ALTERNATIVELY.

FROM ALFRED STREET TURN LEFT INTO MURCHISON STREET, TURN LEFT INTO KING STREET, TURN LEFT INTO LYELL STREET TAXI RANK.

OUTBOUND.

FROM LYELL STREET TAXI RANK TURN LEFT INTO QUEEN STREET TURN RIGHT INTO LYELL STREET INTO CRAWSHAW ROAD INTO NEWCASTLE
ROAD N11 PROCEED AND TURN RIGHT INTO HELPMEKAAR ROAD AND TURN LEFT INTO FIRST AVENUE TURN RIGHT INTO SIXTH STREET TURN LEFT
INTO THIRD AVENUE, TURN LEFT INTO FOURTH STREET, TURN RIGHT INTO SECOND AVENUE, TURN LEFT INTO AQUARIUS ROAD, TURN LEFT INTO
FIRST AVENUE, JOIN MULLER STREET, RIGHT INTO METFOND ROAD TURN LEFT INTO LONGTON AVENUE, TURN LEFT INTO KOMMANDO ROAD TURN
RIGHT INTO RIDDEL ROAD, TURN RIGHT INTO NEWCASTLE ROAD, LEFT INTO HELPMEKAAR ROAD TURN LEFT INTO LIMITHILL TAXI RANK.



LGKZNG19-2021-SEP

REGION: ALL

Application Number: APP0132262 1)

Applicant: CS NDAWO 3) ID NO 6205060481081

Association: KLIPRIVER TAXI ASSOCIATION

Existing Licence Holder: MC NDAWO 5)

ID NO. 6201125784080

Gazette Number: LGKZNG19-2021-SEP 2)

Applicant Address 4) 37 CALDENE DRIVE LADYSMITH 3370

Existing Licence Holder Address: 37 CALDENE DRIVE 6)

LADYSMITH KWAZULU-NATAL

3370

Type of application: DECEASED TRANSFER 7)

9) Vehicle Type: MINIBUS

Operating Licence Number: LGKZN0303001495 8)

1 X 15 (SEATED) + 0 (STANDING) 10)

11) Region: UTHUKELA

2202DH2202DH00051110 - LADYSMITH TO WEENEN. 12.1

INBOUND

FROM LYELL STREET TAXI RANK, TURN LEFT INTO QUEEN STREET, TURN LEFT INTO LYELL STREET, ALONG LYELL STREET, TURN LEFT INTO N11, ALONG N11, INTO R103, PROCEED ALONG R103, TURN LEFT INTO R74, PROCEED ALONG R74, TURN LEFT INTO ANDRIES PRETORIUS STREET, TURN LEFT INTO RETIRF STREET, TURN LEFT INTO VALLEY STREET TAXI RANK IN WEENEN.

FROM WEENEN TAXI RANK IN VALLEY STREET, TURN LEFT INTO BOSHOFF STREET, TURN LEFT INTO ANDRIES PRETORIOUS STREET, TURN RIGHT INTO R74, PROCEDURY, TO TURN RIGHT INTO R103, PROCEED INTO R103, TURN LEFT INTO N11, INTO LYELL STREET, TURN EIGHT INTO LYELL STREET TAXI RANK IN LADYSMITH.

2100BF2202EV10051116 - LADYSMITH/EMNAMBITHI TO WINTERTON
FROM LYELL STREET TAXI RANK TURN LEFT INTO QUEEN STREET, TURN LEFT INTO LYELL STREET, TURN LEFT INTO N11 AND PROCEED ALONG N11,
TURN RIGHT INTO R616 PROCEED ALONG R616 TURN LEFT INTO WINTERTON ROAD R616 PROCEED AND TURN LEFT INTO R74 AND TURN RIGHT INTO WINTERTON TAXI RANK

FROM WINTERTON TAXI RANK TURN LEFT INTO R74, TURN RIGHT INTO R600 PROCEED ALONG R600 TURN RIGHT INTO R616 TURN LEFT INTO R103 TURN LEFT INTO N11 AND PROCEED ALONG N11 AND TURN INTO LYELL STREET UNTIL THE TAXI RANK.

12.3 2100BF2202C710051117 - LADYSMITH TO GREYTOWN.

INBOUND

FROM LYELL STREET TAXI RANK TURN LEFT INTO QUEEN STREET, TURN INTO LYELL STREET, TURN LEFT INTO N11 AND PROCEED ALONG N11 AND INTO R103 AND TURN LEFT INTO R74 INTO MUDEN ROAD AND TURN RIGHT INTO BELL STREET, TURN INTO UMHLANGEINI TAXI RANK IN GREYTOWN.

FROM UMHLANGENI TAXI RANK TURN RIGHT INTO BELL STREET, TURN LEFT INTO MUDEN ROAD AND PROCEED ALONG MUDEN ROAD AND TURN INTO R74 TURN RIGHT INTO R103 PROCEED ALONG R103 AND TURN LEFT INTO N11 AND PROCEED ALONG N11, TURN INTO LYELL STREET TAXI

12.4 2100BF2100F510051118 - LADYSMITH TO NEWCASTLE.

FROM LYELL STREET TAXI RANK TURN LEFT INTO QUEEN STREET, TURN INTO LYELL STREET, TURN LEFT INTO CRAWSHAW ROAD, CRAWSHAW ROAD TURN INTO NEWCASTLE ROAD INTO N11 AND PROCEED ALONG NEWCASTLE ROAD N11 AND TURN LEFT INTO ATTEN STREET AND TURN INTO KIRKLAND STREET TURN RIGHT INTO NEWCASTLE RANK INTO TERMINUS STREE.

FROM NEWCASTLE TAXI RANK IN TERMINUS STREET AND TURN LEFT INTO KIRKLAND STREET, TURN RIGHT INTO ATTEN STREET, TURN RIGHT INTO NEWCASTLE ROAD N11. PROCEED ALONG NEWCASTLE ROAD N11 TURN RIGHT INTO THOMPSON ROAD ALONG THOMPSON ROAD INTO ILLING ROAD AND DROP AND TURN RIGHT INTO ALFRED STREET AND TURN LEFT INTO CRAWSHAW ROAD INTO LYELL STREET TAXI RANK.

12.5 2100BF2207BP10051119 - LADYSMITH TO DUNDEE.

INBOUND.

FROM LYELL STREET TAXI RANK TURN LEFT INTO QUEEN STREET, TURN INTO LYELL STREET, TURN INTO CRAWSHAW ROAD INTO NEWCASTLE ROAD N11 PROCEED ALONG NEWCASTLE ROAD N11 AND TURN RIGHT INTO R602 ROAD ELANDSLAAGTE ALONG R602 ROAD TURN RIGHT INTO R614 AND TURN RIGHT INTO R68 KARILANDMAN STREET, TURN LEFT INTO VICTORIA STREET, TURN LEFT INTO SMITH STREET AND PROCEED ALONG SMITH STREET AND TURN LEFT INTO DUNDEE TAXI RANK.

OUTROUND

FROM DUNDEE TAXI RANK TURN RIGHT INTO SMITH STREET, TURN INTO SMITH STREET, AND RIGHT INTO VICTORIA STREET R68. VICTORIA STREET R68 TURN LEFT INTO RIGHT INTO KARILANDMAN STREET R68 TURN LEFT INTO R614 AND PROCEED ALONG R614 TURN LEFT INTO R602. TURN LEFT INTO NEWCASTLE ROAD NI1 AND PROCEED ALONG NEWCASTLE ROAD NI1 TURN LEFT INTO THOMPSON ROAD. FROM THOMPSON ROAD TURN INTO ILLING ROAD AND DROP OFF AND TURN RIGHT INTO ALFRED STREET PROCEED ALONG ALFRED STREET AND TURN LEFT INTO CRAWSHAW ROAD INTO LYELL TAXI RANK.



LGKZNG19-2021-SEP REGION: ALL

2202DH2202EN10051257 - LADYSMITH TO ESTCOURT.

INBOUND

FROM LYELL STREET TAXI RANK, TURN LEFT INTO QUEEN STREET, TURN LEFT INTO LYELL STREET, TURN LEFT INTO R103, PROCEED R103 INTO HARDING STREET, TURN LEFT INTO ESTCOURT TAXI RANK.

OUTROUND

FROM ESTCOURT TAXI RANK, TURN LEFT INTO ALEXANDRA STREET, TURN LEFT INTO HARDING STREET, INTO R103, PROCEED ALONG R103, TURN LEFT INTO N11, INTO LYELL STREET, ALONG LYELL STREET, AND TURN RIGHT INTO LYELL STREET.

2202DH2100H310051112 - LADYSMITH TO PIETERMARITZBURG 12.7

PROM LYELL STREET TAXI RANK, TURN LEFT INTO QUEEN STREET, TURN LEFT INTO LYELL STREET, ALONG LYELL STREET, TURN LEFT INTO N11, INTO R103, PROCEED ALONG R103, TURN LEFT INTO N3, PROCEED ALONG R103, TURN LEFT INTO R3, PROCEED ALONG N3, TURN RIGHT INTO CHURCH STREET, TURN RIGHT INTO EAST STREET, TURN LEFT INTO BOSHOFF STREET BOSHOFF STREET, TURN LEFT BOSHOFF STREET BOSHOFF ST RIGHT INTO CHURCH STREET, TURN RIGHT INTO OTTO LANE, TURN LEFT INTO PIETERMARITZ STREET, TURN LEFT INTO PINE STREET TAXI RANK

OUTBOUND:

OUIBOUND:
FROM PINE STREET TAXI RANK, TURN LEFT INTO CHURCH STREET, TURN LEFT INTO WEST STREET, TURN RIGHT INTO VICTORIA STREET, TURN
LEFT INTO BOSHOFF STREET, INTO THE CIRCLE, PROCEED ALONG, TURN LEFT INTO N3 FREEWAY, PROCEED ALONG N3 FREEWAY, TURN LEFT INTO
COLENSO, OFF JOIN R103, PROCEED ALONG N11, INTO LYELL STREET, ALONG LYELL STREET, TURN RIGHT INTO LYELL STREET TAXI RANK

2100BF2202DH00051113 - LADYSMITH TO HARRISMITH. 12.8

INBOUND.

LADYSMITH/EMNAMBITHI TO HARRISMITH
FROM LYELL STREET TAXI RANK, TURN LEFT INTO QUEEN STREET, TURN LEFT INTO KEATES STREET, TURN RIGHT INTO PORT ROAD, OR FROM
LYELL STREET TAXI RANK, TURN LEFT INTO QUEEN STREET, TURN LEFT INTO LYELL STREET, TURN RIGHT INTO KING STREET, ALONG KING STREET,
INTO PORT ROAD, INTO HARRISMITH ROAD R103, PROCEED ALONG HARRISMITH ROAD R103 INTO HARRISMITH ROAD R103, INTO HARRISMITH ROAD R103, PROCEED ALONG HARRISMITH ROAD R103 INTO HARRISMITH ROAD R103, INTO HARRISMITH R0AD R103, INTO HARRISMITH R104, INTO HARRISMITH R104, INTO HARRISMITH R104, INTO HARRISMITH R104, INTO HARRISMITH R1 RANK IN MARCLEECHNIA STREET.

OUTBOUND.

FROM HARRISMITH TAXI RANK IN MARCHECHNIA STREET CORNER, GARVODE STREET, INTO HARRISMITH STREET ROAD R103, PROCEED ALONG HARRISMITH ROAD R103, INTO PORT ROAD, INTO KING STREET, ALONG KING STREET, TURN RIGHT INTO LYELL STREET RANK.

12.9

2100BF7203CE10051114 - LADYSMITH TO QWAQWA
110BOUND FROM: LYELL STREET TAXI RANK, TURN LEFT INTO QUEEN STREET, TURN LEFT INTO DEATE STREET, INTO HARRISMITH ROAD, TURN LEFT
INTO HARRISMITH R103, ALONG HARRISMITH R103 ROAD, INTO R527 PROCEED R527, TURN LEFT INTO MOMLOOT STREET QWAQWA, PROCEED
ALONG MAMLOOT STREET INTO PHUTHADITSHABA CORNER MAMDOI STREET AND MOTEBANG STREET TAXI RANK IN QWAQWA OUTBOUND FROM
APPROVED TAXI RANK IN PHUTHADITSHABA, CORNER MAMDOI STREET AND MOTEGANG STREET, INTO MAMPOI STREET, TURN RIGHT INTO R527
ROAD, PROCEED ALONG R527 ROAD, INTO MARCKECHNIA STREET, INTO HARRISMITH ROAD R103, PROCEED ALONG HARRISMITH R103, INTO PORT
ROAD, INTO KING STREET, TURN LEFT INTO LYELL STREET, TURN RIGHT INTO LYELL STREET TAXI RANK

12.10

2100BF21001910051115 - LADYSMITH TO BERGVILLE INBOUND:
FROM LYELL STREET TAXI RANK, TURN LEFT INTO LYELL STREET, ALONG LYELL STREET, TURN LEFT INTO N11, ALONG N11, TURN RIGHT INTO R616,
PROCEED ALONG R616, TURN LEFT INTO R74, TURN LEFT INTO KINGSWAY STREET, TURN RIGHT INTO SOUTH STREET, TURN LEFT INTO WEST
STREET, ALONG WEST STREET, TURN LEFT INTO APPROVED TAXI RANK IN BERGVILLE OUTBOUND: FROM APPROVED TAXI RANK IN BERGVILLE,
INTO HIGH STREET, TURN RIGHT INTO SHAWATT STREET, TURN RIGHT INTO SOUTH STREET, TURN LEFT INTO KINGSWAY STREET, TURN RIGHT INTO
R74, TURN RIGHT INTO R616, PROCEED ALONG R616, TURN LEFT INTO R103, TURN LEFT INTO N11, INTO LYELL STREET, TURN RIGHT INTO LYELL
STREET TAXI RANK

12.11 2202DH21004R10051120 - LADYSMITH TO DURBAN

INBOUND:
FROM LYELL STREET TAXI RANK TURN LEFT INTO QUEEN STREET, TURN INTO LYELL STREET, TURN INTO N11 AND INTO R103 AND PROCEED ALONG R103 TURN LEFT INTO N3 AND PROCEED ALONG AND TURN LEFT INTO WAS AND PROCEED ALONG AND TURN LEFT INTO PINETOWN OLD MAIN ROAD, TURN INTO CROMPTON ROAD AND DROP OFF ALONG CROMPTON ROAD BACK INTO N3 PROCEED ALONG N3 INTO OLD DUTCH ROAD TURN INTO ALICE STREET TURN LEFT INTO UMNGENI ROAD AND PROCEED AND TURN LEFT INTO OSBORNE STREET TAXI RANK. OUTBOUND

FROM OSBORNE STREET TAXI RANK TURN LEFT INTO FIRST AVENUE AND JOIN EPSOME ROAD INTO UMNGENI ROAD AND TURN RIGHT INTO LEOPOLD STREET, JOIN N3 AND PROCEED ALONG N3 AND TURN RIGHT INTO N11 TURN INTO LYELL STREET TAXI RANK.

12.12 2100BE2202EN10051111 - LYELL STREET TO ESTCOURT

FROM LYELL STREET TAXI RANK, TURN LEFT INTO QUEEN STREET, TURN LEFT INTO LYELL STREET, TURN LEFT INTO R103, PROCEED R103 INTO HARDING STREET, TURN LEFT INTO ESTCOURT TAXI RANK.

FROM ESTCOURT TAXI RANK, TURN LEFT INTO ALEXANDRA STREET, TURN LEFT INTO HARDING STREET, INTO R103, PROCEED ALONG R103, TURN LEFT INTO N11, INTO LYELL STREET, ALONG LYELL STREET, AND TURN RIGHT INTO LYELL STREET TAXI RANK.



LGKZNG19-2021-SEP REGION: ALL

12.13 | 2202DH2202DH00051141 - CONDITIONS/RESTRICTIONS

PASSENGERS MAY BE PICKED UP AND/OR SET DOWN ONLY AT DESIGNATED TAXI RANK OR TAXI STOP, WHICH SHALL EXCLUDE BUS STOPS.

ON THE INBOUND TRIP TO DURBAN, NEWCASTLE, DUNDEE, COLENSO, GREYTOWN NO PASSENGERS MAY BE PICKED UP ENROUTE FROM LEAVING THE MAGISTERIAL OF KLIPRIVER UNTIL REACHING THE DESTINATION RANK.

ON THE RETURN TRIP TO KKLIPRIVER, NO PASSENGERS MAY BE SET DOWN UNTIL REACHING THE MAGISTERIAL DISTRICT OF KLIPRIVER.

ENTRY OR RANKING ON PRIVATE PROPERTY IS NOT PERMITTED WITHOUT PERMISSION OF THE LANDLORD, A COPY OF WHICH MUST BE SUPPLIED TO THE BOARD BEFORE ISSUE OPERATING LICENCE.

WITHOUT HAVING ENTERED INTO AN AGREEMENT WITH OTHER OPERATORS ON A COMMON ROUTE, AS CONTEMPLATED BY SECTION 88 (2) (B) OF ACT 22 OF 2000, THE PICKING UP OR SETTING DOWN OF PASSENGERS ON SUCH ROUTE IS NOT PERMITTED. A COPY OF SUCH AGREEMENT MUST BE SUPPLIED TO THE BOARD.

AT RANKS, WHETHER ON -STREET OR OFF-STREET, ONLY THE TAXIS THAT CAN BE ACCOMMODATED IN THE DEMARCATED AREA MAY OCCUPY THE RANK, EXCESS VEHICLES MUST HOLD ELSEWHERE AT DESIGNATED HOLDING AREAS.

RANK PERMITS OR LETTERS OF AUTHORITY MUST BE PRODUCED IN RESPECT OF ALL RANKS IN MUNICIPAL ARREARS, IN PARTICULAR MAJOR TOWNS AND CITIES.

THE ALLOCATION OF ANY ROUTE OR PORTION OF A ROUTE IS SUBJECT TO THE CONDITION THAT IT HAS BEEN APPROVED AND ALLOCATED IN GOOD FAITH AND THAT SUCH ROUTE WILL BE INVALID SHOULD IT TRANSPIRE THAT THE ROUTE OR PORTION THEREOF WILL, OR HAS CAUSED CONFLICT DUE TO IT HAVING BEEN APPROVED BASED ON INCORRECT OR FALSE INFORMATION SUPPLIED TO THE BOARD OR AS A RESULT OF AN ERROR. IN SUCH INSTANCE THE OPERATING LICENCE MUST BE RETURNED TO THE BOARD FOR CORRECTION.

THE VEHICLE MUST BE COVERED BY MOTOR VEHICLE INSURANCE AS WELL AS PERSONAL LIABILITY INSURANCE.



LGKZNG19-2021-SEP

REGION: ALL

1) Application Number: APP0132263

Applicant: S NXESI ID NO. 8606075985081 Association: NOT AVAILABLE 3)

Existing Licence Holder: NOT APPLICABLE ID NO. NOT APPLICABLE 5)

Type of application: NEW OPERATING LICENCE 7)

Vehicle Type: MOTORCAR 9)

11) Region: UGU-OGWINI

Applicant Address: DAN PIENAAR DRIVE NO9 PORT SHEPSTONE

4240

2)

4)

Existing Licence Holder Address: NOT APPLICABLE 6)

Operating Licence Number: NOTAVAILABLE 8)

Gazette Number: LGKZNG19-2021-SEP

1 X 4 (SEATED) + 0 (STANDING) 10)

KZPRERC2841473 - FROM PORT SHEPSTONE CBD TO POINTS WITHIN THE RADIUS OF 50KM AND RETURN.



LGKZNG19-2021-SEP REGION: ALL

1)	Application Number: APP0132270	2)	Gazette Number: LGKZNG19-2021-SEP
3)	Applicant: T MANQELE	4)	Applicant Address:
	ID NO. 6012315389089 Association: NKANDLA TAXI OWNERS ASSOCIATION		P O BOX 259 NKANDLA
			3855
5)	Existing Licence Holder: NOT APPLICABLE	6)	Existing Licence Holder Address:
	ID NO. NOT APPLICABLE		NOT APPLICABLE
7)	Type of application: NEW OPERATING LICENCE	8)	Operating Licence Number: LGKZN0703000712
9)	Vehicle Type: MINIBUS	10)	1 X 15 (SEATED) + 0 (STANDING)
11)	Region: UTHUNGULU		
12.1	2207EP2207XJ10053509 - NKANDLA TO EMPANGENI FROM APPROVED TAXI RANK AT NKANDLA, INTO P50/3 R66, AND PROCE	ED TO EMP	PANGENI TAXI RANK AND RETURN.
12.2	2207EP2207BP10053510 - NKANDLA TO DUNDEE FROM APPROVED TAXI RANK AT NKANDLA INTO P50/3, LEFT INTO R68, L	EFT INTO F	R34, PROCEED TO DUNDEE TAXI RANK AND RETURN.
12.3	2207EP2207GY10053511 - NKANDLA TO NQUTHU FROM APPROVED TAXI RANK AT NKANDLA INTO P50/3, TURN LEFT INTO	R34, RIGH	T INTO R68, PROCEED TO NQUTHU TAXI RANK AND RETURN.
12.4	2207EP2207J510053512 - NKANDLA TO VRYHEID FROM APPROVED TAXI RANK AT NKANDLA INTO P50/3, TURN LEFT INTO AND RETURN.	R34, PASS	NQUTHU, TURN RIGHT AND PROCEED TO VRYHEID TAXI RANK
12.5	2207EP2207EP00053515 - NKANDLA TO KWA – DLOMO		
	FROM APPROVED TAXI RANK AT NKANDLA, INTO P50/3, TURN LEFT TO PAND RETURN.	707, RIGHT	INTO P708 AND PROCEED TO ENDUNGA STORE/CLINIC AXI RANK
12.6	2207EP1205GJ10053516 - NKANDLA TO JOHANNESBURG: FROM APPROVED TAXI RANK AT NKANDLA, INTO P50/3, INTO R34, PASS TURN RIGHT INTO N3 AND PROCEED TO JOHANNESBURG, INTO TURN LILEFT ANDERSON ROAD THEN TURN RIGHT INTO TROY STREET. PROCEI M2 ROAD TURN TO RISSIK STREET THEN STRAIGHT AND TURN RIGHT TO RETURN.	EFT TO M2 ED STRAIG	MAIN ROAD AND TURN LEFT TO HARROW ROAD AND THEN TURN HT TO PARK CITY TAXI RANK DIRECT AND RETURN ALONG WITH
12.7	2207EP2206Y410053506 - NKANDLA TO MELMOTH FROM APPROVED TAXI RANK AT NAKANDLA INTO P50/3, INTO R34, INTO	D P50/2 ANI	D PROCEED TO MELMOTH TAXI RANK RETURN.
12.8	2207EP2206YH10053507 - NKANDLA TO ULUNDI FROM APPROVED TAXI RANK AT NKANDLA INTO P50/3 R34, INTO R34, IN	TO R66 (P5	2/1) AND PROCEEDTO ULUNDI TAXI RANK AND RETURN.
12.9	2207EP22071T10053508 - NKANDLA TO ESHOWE FROM APPROVED TAXI RANK AT NAKANDLA INTO P50/3 INTO R66 AND P ALTERNATIVE ROUTE: FROM APROVED TAXI RANK AT NKANDLA INTO P5 TAXI RANK AND RETURN.		
12.10	2207EP2207EP00053519 - NKANDLA TO FORT LOUIS		
	FROM APPROVED TAXI RANK AT NKANDLA INTO P50/3, AND PROCEED T	O FORT LC	UIS TAXI RANK AND RETURN.
12.11	2207EP2207EP00053522 - NKANDLA TO VUMANHLAMVU		
	FROM APPROVED TAXI RANK AT NKANDLA P50/3, TURN RIGHT AND PRO	CEED TO V	/UMANHLAMVU TAXI RANK AND RETURN.
12.12	2207EP2207EP00053523 - NKANDLA TO KWA-JELE		
	FROM APPROVED TAXI RANK AT NKANDLA INTO P50/3, LEFT INTO P90 A	ND PROCE	ED TO KWA-JELE TAXI RANK TAXI RANK AND RETURN.
12.13	2207EP2206LS10053524 - NKANDLA TO DURBAN: AS PER ROUTE TO ESH		
	PROCEED TO APPROVED TAXI RANK IN DURBAN AND RETURN. ALTERNATIVE ROUTE: AS PER ROUTE ABOVE, PROCEED INTO N2, PASS RETURN.		
	•		



LGKZNG19-2021-SEP **REGION: ALL**

Application Number: APP0132272 1)

Applicant: MP NGUBANE ID NO. 5708305469085 3)

Association: ESTCOURT DISTRICT TAXI ASSOCIATION

Existing Licence Holder: NOT APPLICABLE 5) **ID NO.** NOT APPLICABLE

Type of application: NEW OPERATING LICENCE 7)

9) Vehicle Type: MINIBUS

11) Region: UTHUKELA

Gazette Number: LGKZNG19-2021-SEP 2)

Applicant Address: 4) P.O.BOX 50801 ESTCOURT KWAZULU-NATAL 3310

Existing Licence Holder Address: NOT APPLICABLE 6)

Operating Licence Number: LGKZN0303000514 8)

10) 1 X 15 (SEATED) + 0 (STANDING)

2202EK2202EN00050211 - WEMBEZI TO ESCOURT

FROM APPROVED TAXI RANK IN WEMBEZI TO APPROVED TAXI RANK IN ESCOURT AND WEMBEZI RANK, INTO LONGHOMES, MAHHASHINI, KHWEZI, V. Q. DEPO, FIVE ROOM, NKWEZELA, TURN LEFT TO LOCKSLOV, NEWLANDS, LOADING AND OFFLOADING AND TURN INTO C SECTION LOADING AND OFFLOADING TURN RIGHT INTO P29 NTABAMHLOPHE ROAD INTO MARTIN ROAD, HELLET ROAD, CONNOR STREET AND TURN LEFT INTO ALEXANDRA STREET INTO TAXI RANK, OFFLOADING AND LOADING AND RETURN ALONG THE FORWARD ROUTE IN REVERSE.

ALTERNATIVE ROUTE

FROM P29 NTABAMHLOPHE ROAD, INTO HARRY MILLER ROAD, SUBWAY ROAD, ALBERT STREET, PHILLIP STREET, AND TURN RIGHT INTO ALEXANDRA STREET INTO TAXI RANK. OFFLOADING, LOADING AND RETURN THE FORWARD ROUTE IN REVERSE.

SETTING DOWN AND PICKING UP PASSENGERS:

1. BACON FACTORY ROAD R103 INTO CONNOR STREET INTO ALEXANDRA STREET INTO TAXI RANK. 2. NARROWTEX INTO LOSKOP ROAD. 3. MASONITE INTO BROOMCLIFFE ROAD.

4. MASONITE INTO BANK ROAD.

5. MOSAIC INTO BANK ROAD



LGKZNG19-2021-SEP

REGION: ALL

Application Number: APP0132281 1)

Applicant: DS MVELASE 3) ID NO. 6112285344088

Association: BHEKISIZWE TAXI ASSOCIATION

Existing Licence Holder: NOT APPLICABLE 5)

Type of application: NEW OPERATING LICENCE

Vehicle Type: MINIBUS 9) Region: UTHUNGULU

11)

ID NO. NOT APPLICABLE

Gazette Number: LGKZNG19-2021-SEP 2)

Applicant Address: 4) PRIVATE BAG 121 NKANDLA

Existing Licence Holder Address: 6) NOT APPLICABLE

Operating Licence Number: NOTAVAILABLE 8)

1 X 15 (SEATED) + 0 (STANDING) 10)

2207EP1205GJ10121271 - NKANDLA TO JOHANNESBURG CBD

2207EP1205GJ10121Z71 - NKANDLA TO JOHANNESBURG CBD FROM DOLWANE (NKANDLA) TAXI, RANK TAKE P16/2 & P16/3 ROAD, TO R55, TURN LEFT TO R48, THEN LEFT TO R68 IN NQUTHU TO BLOOD RIVER STREET, INTO R34, UTRECHT CONTINUE TO STOP STREET, TURN RIGHT INTO R23 VOLKSRUST ROAD, INTO LAINGNEK STREET, TURN LEFT INTO JOUBERT STREET, RIGHT AGAIN INTO PIENAAR STREET IN VOLKSRUST, CONTINUE ALONG R23, INTO BOTHA STREET, RIGHT ON LOMBARD STREET, LEFT TO R23, PASS ON KROGH STREET, IS TANDERTON, CONTINUE ON R23, PASS GREYLINGSTAD, BALFOUR, TURNING RIGHT INTO N3, CONTINUE LEFT INTO M2 WEST, SET DOWN PASSENGERS, RIGHT INTO MAIN REEF ROAD, TURNING LEFT ON THE SAME STREET, JOIN JOHN PAGE ROAD, INTO JEPPE STATION, TURN LEFT INTO COM WINDISSIONER STREET SET DOWN PASSENGERS, CONTINUE TURN RIGHT INTO VON WIELLIGH, SET DOWN PASSENGERS, CONTINUE TURN RIGHT INTO VON WIELLIGH, SET DOWN PASSENGERS, CONTINUE TURN RIGHT INTO TISSIK STREET, SET DOWN PASSENGERS, CONTINUE TURN RIGHT INTO RISSIK STREET, SET DOWN PASSENGERS, CONTINUE TURN RIGHT INTO HISSIK STREET, SET DOWN PASSENGERS, CONTINUE INTO PARK CITY IN THE MUNICIPALITY OF INDIANALSHIPS. JOHANNESBURG

FROM PARK CITY ON THE DE VILLIERS, TURN LEFT INTO HARRISON STREET, CONTINUE TURN LEFT INTO MARKET STREET, CONTINUE TURN RIGHT INTO JOHN PAGE INTO MAIN REEF TURN INTO M2, CONTINUE LEFT INTO FREEWAY, CONTINUE SAME ROUTE AS ON THE FORWARD JOURNEY.

12.2 2207EP22068T10121256 - DOLWANE TO PIETERMARITZBURG

ZZO/ZF/ZZOOS 1/10/12/205 - DULWANE 107 |FELEMINATI/ZBUNG)
FROM (NKANDLA) DOLWANE TAXI RANK, TURN RIGHT ON P16/2, PICK UP AND SET DOWN, TO JOHNSON'S DRIFT UP TO KRANSKOP, PICK UP ON THE STOP SIGN , TURN RIGHT SET DOWN TO JOIN R74, GO (RESTRICTED FROM PICKING UP AND SETTING DOWN) PASS KRANSKOP, BEFORE GREYTOWN, TURN LEFT TO JOIN R33, GO AHEAD TO PASS MISAPH, AT THE STOP SIGN TURN LEFT TO JOIN R33 AND GREYTOWN ROAD, BHAMBATHA ROAD, JUST BEFORE ENTERING THE TOWN (PIETERMARITZBURG), TURN RIGHT TO MASUKWANE TAXI RANK AND NOT RETURN TRIP.

12.3

2207EP2206LS10121257 - DOLWANE TO DURBAN
FROM (NKANDLA) DOLWANE TAXI RANK, TURN RIGHT O JOIN R16/2, DOWN TO JOHNSON'S DRIFT UP TO KRANSKOP, ON THE STOP SIGN TURN RIGHT
TO JOIN R74, PASS KRANSKOP, DOWN TO STANGER, PASS STANGER AND KEEP LEFT TO JOIN N2 TO DURBAN, TURN LEFT TO JOIN VICTORY STREET,
TURN LEFT TO JOIN MARKET STREET, TURN LEFT TO MARKET TAXI RANK AND RETURN

12.4 2207EP2206Y410121267 - DOLWANE TO MELMOTH

PROM DOLWANE TAXI RANK, TURN LEFT TO JOIN P16/2, PICK UP AND SET DOWN PASSENGERS, GO AHEAD TILL Y-JUNCTION, WRITTEN QUDENI AND NQUTU, PICK UP AND SET DOWN PASSENGERS, TAKE THE RIGHT HAND TO JOIN P90, GO DOWN AND CROSS NSUZE BRIDGE, PICK UP AND SET DOWN PASSENGERS, GO AND PASS VULEKA, GO AHEAD AGAIN TILL STOP SIGN, TURN LEFT TO JOIN R68, GO ON AND CROSS MHLATHUZE BRIDGE, SET DOWN PASSENGERS, GO PASS KTAZA, STRAIGHT ON TILL STOP SIGN, TURN RIGHT TO JOIN R34, FROM ULUNDI, SET DOWN PASSENGERS, GO STRAIGHT TILL PASS GARAGE, TURN LEFT ON VICTORIA STREET, TURN LEFT AGAIN INTO MELMOTH TAXI RANK

12.5 2207EP2206YH10121270 - 8.DOLWANE TO ULUNDI.

> FROM (NKANDLA) DOLWANE TAXI RANK, TURN LEFT TO JOIN P16/2, PICK UP AND SET DOWN PASSENGERS, GO ON TILL Y-JUNCTION WRITTEN QUDENI AND NQUTU, PICK UP AND SET DOWN PASSENGERS, TAKE THE RIGHT HAND TO JOIN P90, PICK UP AND SET DOWN PASSENGERS, GO DOWN TILL NSUZE BRIDGE, GO ON AND PASS VULKA TILL STOP SIGN, SET DOWN PASSENGERS ONLY, TURN LEFT TO JOIN P50/3, DRIVE 1KM, TURN RIGHT TO JOIN R68, GO ON AND CROSS MHLATHUZE BRIDGE, SET DOWN PASS KATAZA, JURY AFTER KATAZA, TURN LEFT, GO STRAIGHT PASS MTHONJANENI LODGE TILL STOP SIGN, TURN LEFT TO JOIN R66, GO DOWN TURN RIGHT TILL UNDER RAILWAY BRIDGE, TURN RIGHT TO ULUNDI TAXI RANK AND NO RETURN TRIPS.

12.6 2207EP22071T10121260 - DOLWANE TO ESHOWE

220/EP220/11021269 - JOLWANE TO ESHOWE
FROM (NKANDLA) DOLWANE TAXI RANK, TURN RIGHT TO JOIN P16/3, SET DOWN, PICK UP PASSENGERS, JUST BEFORE JOHNSONS DRIFT BRIDGE,
TURN LEFT TO JOIN P15, PICK UP AND SET DOWN PASSENGERS, GO AHEAD TILL NSUZE BRIDGE, PICK AND SET DOWN PASSENGERS, CROSS IT UP
TO LINDELA, AT THE STOP SIGN, SET DOWN PASSENGERS ONLY, RIGHT ON P15, GO AHEAD TILL STOP SIGN P50/2, TURN RIGHT, GO STRAIGHT AND
PASS GEORGE HOTEL AT ESHOWE, TAKE LEFT TO ESHOWE TAXI RANK AND RETURN.

12.7 2207EP2207EP00121259 - DOLWANE TO NKANDLA

2207EP207EP20121259 - DOLWANE TO NKANDLA FROM THE TO JOIN PICK UP AND SET DOWN PASSENGERS P16/2, GO AHEAD TILL Y-JUNCTION, WRITTEN GUDENI AND NQUTU, TAKE THE RIGHT HAND, JOIN P90, PICK UP AND SET DOWN PASSENGERS, GO ON TILL NSUZE BRIDGE, NO PICK UP AND SET DOWN, CROSS IT GO ON AND PASS VULEKA ON THE TARRED ROAD TILL STOP SIGN, TURN RIGHT TO JOIN P50/3, GO STRAIGHT TO TOWN PASS POLICE STATION, TURN RIGHT TO NKANDLA TAXI RANK AND RETURN

2207EP2207GY10121268 - DOLWANE TO NOUTU 12.8

ZZOZEPZZOZETIOIZ ZOU WAINE 10 NQOTU
FROM (INKANDLA) DOLWANE TAXI RANK, TURN LEFT TO JOIN P16/2, PICK UP SET DOWN GO ON THE Y-JUNCTION, WRITTEN QUDENI AND NQUTU,
TAKE THE LEFT HAND TO JOIN P16/3, PICK UP AND SET DOWN PASSENGERS, DRIVE ON TO PASS EKOMBE POLICE STATION AND HOSPITAL, PASS
QUDENI TAXI RANK, PASS MACHUWNINI CLINIC, UP TO SULTSHANA PICK UP AND SET DOWN PASSENGERS, ON THE STOP SIGN TURN LEFT TO JOIN
R68, SET DOWN PASSENGERS AND GO STRAIGHT TO NQUTU, AT THE 4 WAY STOP, TURN RIGHT TO SET DOWN PASSENGERS, TURN LEFT TO NQUTU TAXI RANK AND RETURN THE SAME AS ABOVE.

2207EP2207KA10121258 - DOLWANE TO KRANSKOP FROM (NKANDLA) DOLWANE TAXI RANK, TURN RIGHT TO JOIN R16/2, PICK UP AND SET DOWN PASSENGERS TO JOHNSONS DRIFT, PICK UP AND SET DOWN PASSENGERS, CROSS THE TUGELA BRIDGE, GO UP AND PASS GCOTHOYI, PICK UP AND SET DOWN PASSENGERS, TILL TO KRANSKOP, AT THE STOP SIGN TURN RIGHT TO KRANSKOP TAXI RANK AND RETURN



LGKZNG19-2021-SEP **REGION: ALL**

Application Number: APP0132284 1)

Applicant: LRC BASI 3) ID NO. 7510200666080

Association: FREDVILLE TAXI OWNERS ASSOCIATION

Existing Licence Holder: NOT APPLICABLE 5) **ID NO.** NOT APPLICABLE

Type of application: NEW OPERATING LICENCE

Vehicle Type: MINIBUS 9)

Region: DURBAN WEST 11)

Gazette Number: LGKZNG19-2021-SEP 2)

Applicant Address: 4) P.O. BOX 16 INCHANGA KWA-ZULU NATAL 3670

Existing Licence Holder Address: 6) NOT APPLICABLE

Operating Licence Number: NOTAVAILABLE 8)

1 X 15 (SEATED) + 0 (STANDING) 10)

2100H32100H300049312 - CONDITIONS:

1.PASSENGERS MAY BE PICKED UP AND/OR SET DOWN ONLY AT DESIGNATED TAXI RANK OR TAXI STOP, WHICH SHALL EXCLUDE BUS STOPS.

2.ON THE INBOUND TRIP TO DURBAN, PINETOWN AND PIETERMARITZBURG NO PASSENGERS MAY BE PICKED UP END ROUTE FROM ENTERING THE N3 OR M13, UNTIL REACHING THE DESTINATION TAXI RANK.

3.ON THE RETURN TRIP TO FREDVILLE, NO PASSENGERS MAY BE SET DOWN UNTIL LEAVING THE N3 OR M13

4.ENTRY OR RANKING ON PRIVATE PROPERTY IS NOT PERMITTED WITHOUT WRITTEN PERMISSION OF THE LANDLORD, A COPY OF WHICH MUST BE SUPPLIED TO THE BOARD.

5. WITHOUT HAVING ENTERED INTO AN AGREEMENT WITH OTHER OPERATORS ON A COMMON ROUTE, AS CONTEMPLATED BY SECTION 88(2)(B) OF ACT 22 OF 2000, THE PICKING UP OR SETTING DOWN OF PASSENGERS ON SUCH ROUTE IS NOT PERMITTED. A COPY OF SUCH AGREEMENT MUST BE SUPPLIED TO THE BOARD.

BE SUPPLIED TO THE BOARD.

6.AT RANKS, WHETHER ON – STREET OR OFF – STREET, ONLY THE TAXIS THAT CAN BE ACCOMODATED IN THE DEMARCATED AREA MAY OCCUPY THE RANK, EXCESS VEHICLES MUST HOLD ELSEWHERE AT DESIGNATED HOLDING AREAS.

7.RANK PERMITS OR LETTERS OF AUTHORITY MUST BE PRODUCED IN RESPECT OF ALL RANKS IN MUNICIPAL AREAS, IN PARTICULAR MAJOR TOWNS AND CITIES SUCH AS PINETOWN, PIETERMARITZBURG AND DURBAN.

8.THE ALLOCATION OF ANY ROUTE OR PORTION OF A ROUTE IS SUBJECT TO THE CONDITION THAT IT HAS BEEN APPROVED AND ALLOCATED IN GOOD FAITH AND THAT SUCH ROUTE WILL BE INVALID SHOULD IT TRANSPIRE THAT THE ROUTE OR PORTION THEREOF WILL, OR HAS CAUSED CONFLICT DUE TO IT HAVING BEEN APPROVED BASED ON INCORRECT OR FALSE INFORMATION SUPPLIED TO THE BOARD OR AS A RESULT OF AN ERROR. IN SUCH INSTANCE THE OPERATING LICENCE MUST BE RETURNED TO THE BOARD FOR CORRECTION.

9.PICKING UP OR SETTING DOWN OF PASSENGERS ON THE NS AND / OR NEAR THE PAVILLION SHOPPING CENTRE IS SPECIFICALLY FORBIDDEN.

10.THE VEHICLE MUST BE COVERED BY MOTOR VEHICLE INSURANCE AS WELL AS PERSONAL LIABILITY INSURANCE

22068T21004R10049318 - FREDVILLE INCHANGA TO DURBAN

FROM FREDVILLE TAXI RANK, TURN RIGHT INTO P1-3, TURN LEFT INTO P 245 LEFT INTO N3 AND PROCEED ALONG N3 TOWARDS DURBAN, PASS MARIANHILL TOLL PLAZA, LEFT INTO BEREA ROAD NORTH, DROPPING PASSENGERS, BECOMING OLD DUTCH ROAD, RIGHT INTO MARKET ROAD RIGHT INTO SERVICE ROAD BEHIND ENGLISH MARKET, JOIN UNIVERSITY AVENUE, RIGHT INTO LANCERS ROAD, LEFT INTO WILLS ROAD AND RANK AT APPROVED RANKS FOR WHICH RANK PERMITS HAVE BEEN ISSUED (500/289, 600/609) AND RETURN FROM WILLS ROAD, LEFT INTO LANCERS ROAD, LEFT INTO WARWICK AVENUE, LEFT INTO CANONGATE ROAD, RÌGHT TÓ JOIN NŚ AND DRIVE BACK AS PER THE FORWARD ROUTE IN

12.3 22068T22065P10049315 - FREDVILLE INCHANGA TO HAMMARSDALE

> FROM FREDVILLE TAXI RANK, TURN RIGHT INTO P1-3. TURN LEFT INTO P245. TURN RIGHT INTO P385, PROCEED ALONG P385 TOWARDS HAMMARSDALE, TURN LEFT INTO KELLY ROAD AND RANK OUTSIDE BEE GEE AND RETURN ALONG THE SAME ROUTE TO FREDVILLE IN REVERSE

22068T22068T00049313 - FREDVILLE INCHANGA TO CATO RIDGE ABATTOIR FROM FREDVILLE TAXI RANK TURN RIGHT INTO P1-3/ R103 TURN RIGHT INTO P423/ EDDIE HAGAN DRIVE TOWARD CATO RIDGE ABATTOIR AND RANK 12.4 AT THE ABATTOIR.

RETURN ALONG THE SAME ROUTE TO FREDVILLE IN REVERSE.

12.5 22068T22068T00049314 - FREDVILLE INCHANGA TO PIETERMARITZBURG

> FROM FREDVILLE TAXI RANK, TURN RIGHT INTO P1-3 / R103 PASS RADNOR CALTEX FILLING STATION, CATO RIDGE DROPPING PASSENGERS, RIGHT INTO N3, RIGHT INTO P418, RIGHT INTO P1-3, TURN AROUND AT CAMPERDOWN MAGISTRATE COURT PROCEED ALONG P1, REJOIN N3 AT UMLAAS ROAD TOWARDS PIETERMARITZBURG. FROM THE N3 TURN LEFT INTO OLD GREYTOWN ROAD/ CHURCH STREET, RIGHT INTO EAST STREET, LEFT INTO PERGETREMARITZ STREET, RIGHT INTO PIES STREET, RIGHT INTO DERG STREET AND PROCEED TO THE TAXI RANK AT CORNER OF BERG AND RETIEF STREET AND ROCEED TO THE TAXI RANK AT CORNER OF BERG AND RETIEF STREET AND ROCEED TO THE TAXI RANK AT CORNER OF BERG AND RETIEF STREET AND ROCEED TO THE TAXI RANK AT CORNER OF BERG AND RETIEF STREET AND ROCEED TO THE TAXI RANK AT CORNER OF BERG AND RETIEF STREET, RIGHT INTO EAST STREET, LEFT INTO OLD GREYTOWN ROAD, RIGHT INTO ON RAMP INTO AND ALONG THE N3 TOWARDS CAMPERDOWN AND FOLLOW THE FORWARD ROUTE IN REVERSE TO FREDVILLE

12.6 22068T2206NE10049316 - FREDVILLE INCHANGA TO HILLCREST

4.1.FROM FREDVILLE TAXI RANK, TURN RIGHT INTO P1-3M, LEFT INTO P245, LEFT INTO N3, LEFT INTO M13, LEFT INTO KASSIER ROAD DROPPING PASSENGERS, RIGHT INTO OLD MAIN ROAD (R103) TOWARDS HILLCREST, LEFT INTO INANDA ROAD (M33), RIGHT INTO HILLCREST TAXI RANK AND RETURN ALONG THE SAME ROUTE TO FREDVILLE IN REVERSE.

4.2 FROM FREDVILLE TAXI RANK, TURN LEFT INTO P1-3 PROCEED ALONG P1-3/ R103 TOWARDS HILLCREST PASS DRUMMOND, BOTHA'S HILL DROPPING PASSENGERS LEFT INTO INANDA ROAD, RIGHT INTO HILLCREST TAXI RANK AND RETURN ALONG THE SAME ROUTE TO FREDVILLE IN

12.7 22068T2206RK10049317 - FREDVILLE INCHANGA TO PINETOWN

FROM FREDVILLE TAXI RANK, TURN RIGHT INTO P1-3, TURN LEFT INTO P245, LEFT INTO N3, LEFT INTO M13, PASS EMBERTON GILLITS, MAYTIME STORES, KLOOF DROPPING PASSENGERS PASS FIELDS HILL LEFT INTO OLD MAIN ROAD, RIGHT INTO ANDERSON ROAD INTO ANDERSON ROAD TAXI RANK AND RETURN ALONG THE SAME ROUTE TO FREDVILLE IN REVERSE.



LGKZNG19-2021-SEP

REGION: ALL

Application Number: APP0132302 1)

Applicant: CS NDAWO ID NO. 6205060481081 3)

Association: KLIPRIVER TAXI ASSOCIATION

Existing Licence Holder: MC NDAWO 5)

ID NO. 6201125784080

Gazette Number: LGKZNG19-2021-SEP 2)

Applicant Address: 37 CALDENE DRIVE 4) LADYSMITH 3370

Existing Licence Holder Address: 37 CALDENE DRIVE 6)

LADYSMITH KWAZULU-NATAL

3370

Type of application: DECEASED TRANSFER 7)

Vehicle Type: MINIBUS 9)

Operating Licence Number: LGKZN0303000224 8)

1 X 15 (SEATED) + 0 (STANDING) 10)

11) Region: UTHUKELA

2202DK2100BF00051105 - BURFORD TO LADYSMITH/EMNAMBITHI
FROM APPROVED TAXI RANK AT BURFORD - ESIDAKENI, TURN LEFT OR RIGHT INTO 287 AND PROCEED ALONG D287 INTO SGODIPHOLA, LOAD AND
OFFLOAD ALONG D287 AND TURN RIGHT INTO DRIEFONTEIN ROAD AND TURN RIGHT INTO NEWCASTLE ROAD N11.TURN LEFT INTO THOMPSON
ROAD AND PROCEED WITH THOMPSON ROAD INTO ILLING ROAD, OFFLOAD, TURN RIGHT INTO ALFRED STREET ALONG SALLFRED STREET AND
TURN LEFT INTO MURCHISON STREET ALONG MURCHINSON OFFLOAD AND TURN LEFT INTO KING STREET AND TURN LEFT INTO LYELL STREET TAXI RANK AND RETURN TO ILLING ROAD.

AI TERNATIVE

ACTIONATIVE.
FROM ALFRED STREET TURN LEFT INTO CRAWSHAW ROAD INTO CRAWSHAW ROAD INTO LYELL STREET ALONG LYELL STREET TURN LEFT INTO LYELL STREET TAXI RANK, AND RETURN TO ILLING ROAD TAXI RANK.

2202DH2202DH00053442 - EZAKHENI TO LADYSMITH/LYELL STREET TAXI RANK ROUTE ONE 12.2

22/22/DH22/22/DH2/0053442 - L2/AKHENI TO LADYSMITH/LYELL STREET TAXI RANK ROUTE ONE
A INBOUND: FROM EZAKHENI TAXI RANK AT SHAKA STREET, ALONG SHAKA STREET TURN INTO P325 LOAD AND OFFLOAD, ALONG P325 TURN LEFT
INTO HELPMEKAAR ROAD LOAD AND OFFLOAD INTO DANSKRAAL LOAD AND OFFLOAD, ALONG HELPMEKAAR ROAD TURN LEFT INTO NEWCASTLE
ROAD, TURN LEFT INTO THOMPSON ROAD INTO ILLING ROAD LOAD AND OFFLOAD ALONG ILLING ROAD TURN RIGHT INTO ALFRED STREET TURN
LEFT INTO CRAWSHAW ROAD INTO LYEEL STREET, TURN RIGHT INTO LYELL STREET TAXI RANK OR PROCEED ALONG ALFRED STREET, TURN LEFT
INTO MURCHISON STREET OFFLOAD ALONG MURCHISON TURN LEFT INTO KING STREET TURN LEFT INTO LYELL STREET AND TURN RIGHT INTO LYELL STREET TAXI RANK.

B. OUTBOUND: FROM LYELL STREET TAXI RANK TURN LEFT INTO QUEEN STREET, TURN RIGHT INTO LYELL STREET ALONG LYEEL STREET INTO CRASHSHAW ROAD ALONG CRAWSHAW ROAD INTO NEWCASTLE ROAD ALONG NEWCASTLE ROAD TURN RIGHT INTO HELPMEKAAR ROAD ALONG HELPMEKAAR ROAD TURN RIGHT INTO P323 ROAD ALONG P325 ROAD TURN RIGHT INTO SHAKA STREET IN EZAKHENI TAXI RANK

INDUIL I WO.
A. INBOUND: FROM EZAKHENI D SECTION BUS TERMINUS STIMELA ROAD ALONG STIMELA ROAD TURN LEFT INTO P333 TURN LEFT INTO EZAKHENI INDUSTRIAL AREA(PIETERS).

B. OUTBOUND:USE THE SAME ROUTE AS PER FORWARD ROUTE

7)



GAZETTE

LGKZNG19-2021-SEP

REGION: ALL

Application Number: APP0132309 1)

Applicant: JB MSIMANGO 3) ID NO 5507125658087

Association: BHEKITHEMBA TAXI ASSOCIATION

Existing Licence Holder: NV MAGCABA 5)

Type of application: NORMAL TRANSFER

ID NO. 6701090260081

Gazette Number: LGKZNG19-2021-SEP 2)

Applicant Address: 4) P.O. BOX 12605 JACOBS 4026

Existing Licence Holder Address: Z 1400 UKUKHANYA AVENUE 6) PO BOX

UMLAZI

Operating Licence Number: LGKZN1203000617 8)

10) 1 X 15 (SEATED) + 0 (STANDING)

Vehicle Type: MINIBUS 9) Region: NINGIZMU 2 11)

12.1

2206PX2209WC00049169 - SECTION CC TO ISIPINGO / PROSPECTON
FROM CC SECTION TAXI RANK INTO SOUTH SPINAL ROAD, LEFT INTO 2104, LEFT INTO 2103 AND PROCEED TO M.R. 60 AND TURN LEFT INTO AND
ALONG UMBUMBULU ROAD (M 35) AND PROCEED TO ISIPINGO OR PROSPECTON AS PER ROUTES 6.1 OR 6.2 AND RETURN ALONG THE SAME ROUTE
IN REVERSE.

2206PY238V1A00049170 - LIMI AZI SECTIONAA TO ISIPINGO / PROSPECTON 12.2

2200F1230V1700049170 - UMIAZI SECTIONAA TO BIRINGO / PROSPECTION FROM AA SECTION TAXI RANK INTO DINIZULU GROOVE, RIGHT INTO BHUBESI LANE, RIGHT INTO DINGANE AVENUE, RIGHT INTO NGWENYA GROOVE, LEFT INTO BOYI SIMELANE AVENUE, LEFT INTO MPONGELE LANE AND PROCEED TO SIMELANE DRIVE. ENTER SOUTH SPINAL ROAD, LEFT INTO 2104, LEFT INTO 2103 TO MR 60 AND LEFT INTO UMBUMBULU ROAD (M 35) AND PROCEED AS PER ROUTE NO 1.

2206QF2209WC00049171 - UMLAZI SECTIONAA TO ISIPINGO 12.3

FROM M 35, LEFT INTO OLD MAIN ROAD, LEFT INTO ALEXANDRA AVENUE, RIGHT INTO THOMAS AVENUE AND PROCEED TO ISIPINGO TAXI RANK C AND RETURN ALONG THE SAME ROUTE IN REVERSE.

12.4

2206QB2209WC00049173 - UMLAZI SECTIONZ TO PROSPECTON
TO PROSPECTON PROCEED FROM M 35, LEFT INTO OLD MAIN ROAD, RIGHT INTO JEFFELS ROAD, INTO JOINER ROAD AND PROCEED INTO TO PROSPECTION PROCEED FROM MISS, LEFT INTO OLD MAIN ROAD, RIGHT INTO DEFFECT ROAD, INTO JOINEH ROAD AND PROCEED INTO PROSPECTON ROAD AND PROCEED, LEFT INTO WILCOX ROAD, INTO JEFFELS ROAD AND PROCEED, LEFT INTO WILCOX ROAD, INTO JEFFELS ROAD AND PROCEED INTO OLD MAIN ROAD AND PROCEED TO UMLAZI AS PER THE FORWARD ROUTE IN REVERSE.

12.5

238V1A238TB900049176 - M35 TO PROSPECTON ROAD FROM M35, LEFT INTO OLD MAIN ROAD, RIGHT INTO JEFFELS ROAD, INTO JOINER ROAD AND PROCEED INTO PROSPECTON ROAD, RIGHT INTO AVENUE EAST, RETURN AND TURN RIGHT INTO PROSPECTON ROAD AND PROCEED, INTO OLD MAIN ROAD AND PROCEED TO UMLAZI AS PER THE FORWARD ROUTE IN REVERSE.

12.6 2206QB2209WC00049174 - UMLAZI SECTIONZ TO DURBAN.

> FROM ABOVE SECTIONS AND GOES TO M35 WITH THE FOLLOWING ROUTES 2103 AND M.R 60 TURN LEFT PF OLD MAIN ROAD ENTERED TO JEFFELS ROAD CONTINUE TO WILCOX ROAD TURN RIGHT OF PROSPECTION ROAD TURN LEFT OF N2 CONTINUE TO M4 (INKOSI ALBERT LUTHULI), GOES LEFT OF MOORE ROAD TURN RIGHT OF WARWICK AVENUE GOES TO THE RANK AT CITY MARKET ENTER WITH RIGHT OF WEST STREET ALIGHT ONLY, TURN WITH LEFT OF FIELD STREET ENTER WITH RIGHT OF VICTORIA STREET ENTER TO QUEEN STREET AT THE RANK (RANK 104)

TO QUEEN STREET TAXI RANK, RIGHT OF ALBERT STREET, LEFT OF LEOPOLD STREET, LEFT OF MARKET ROAD INTO WILLIAMS/ SYDNEY ROAD, UMBILO ROAD / SARMA ROAD, EDWIN SWALES, RIGHT OF SOUTH COAST ROAD, LEFT OF HIMALAYAS ROARD, RIGHT OF M14 INTO N2 CONTINUE WITH THE ABOVE ROUTE WHICH GOES TO UMLAZI.

IN MA (INKOSI ALBERT LUTHUL) TURN RIGHT OF WEST STREET, TURN LEFT OF RUSSELS STREET, TURN RIGHT TO VICTORIA STREET, AND TURN RIGHT WITHQUEEN STRET AND GO TO RANK AT QUEEN STREET OR GOES TO QUEEN STREET AND TURN LEFT OF GREY STREET AND TURN RIGHT OF PINE STREET, WE TURN TO LEFT CONTINUE WITH DEVIS LANE IN THE RANK.

FROM QUEEN STREET TAXI RANK TURN LEFT OF GREY STREET CONTINUE TO BROAD STREET TURN RIGHT OF SMITH STREET CONTINUED TO M14, AND CONTINUED TO N2 AND TURN LEFT TO PROSPECTION OFF RAMP ENTER WITH RIGHT OF PROSPECTON ROAD, CONTINUE WITH LEFT OF WILCOX ROAD, AND JOIN JEFFELS ROAD ENTER TO OLD MAIN ROAD,

AND TURN RIGHT OF UMBUMBULULU ROAD (M35) AND GOES TO UMLAZI. IF WE START AT DEVIS LANE TAXI RANK WE TURN LEFT AND GOES TO SAVILLE STREET TURN RIGHT OF BROAD STREET AND WE RETURN BACK AS WE MENTIONED ABOVE.

PROVINCIAL NOTICE 108 OF 2021



INKOSI LANGALIBALELE MUNICIPAL NOTICE

ERRATUM

Notice for the correction of the rates randage for industrial category 2021/2022 financial year as advertised in terms of section 14 (1) and (2) of Local Government Municipal Property Rates Act of 2004. Notice no 16/2021.

Dear Customers

Please be informed that there was an error in the industrial tariff that was published and is being corrected from 0.02216065 to 0.04151030.

Apologies for any inconvenient that may have been caused.

Enquiries: Lindelwa Nzuza on 036-342-7840 or email lindelwa@ilm.gov.za

MUNICIPAL MANAGER P.S MKHIZE

Notice no. 40/2021

PROVINCIAL NOTICE 109 OF 2021

KWAZULU-NATAL LAND ADMINISTRATION AND IMMOVABLE ASSET MANAGEMENT ACT, 2014 (ACT No. 2 OF 2014)

NOTICE IN TERMS OF SECTION 5 (3) OF THE KWAZULU-NATAL LAND ADMINISTRATION AND IMMOVABLE ASSET MANAGEMENT ACT, 2014 (ACT NO. 2 OF 2014)

I, Member of the Executive Council for Human Settlements and Public Works of the KwaZulu-Natal Provincial Government hereby give notice In terms of Section 5 (2) of the KwaZulu-Natal Land Administration and Immovable Asset Management Act, 2014 (Act No. 2 of 2014), that I intend disposing the below mentioned properties by way of Donation, to the Umhlatuze Municipality for Human Settlement purposes.

Š.	Property	stration	Extent	Title Deed	Applicable	Current	Current	Magisterial	Improvements
	description	Division		No	rights	Zoning	Usage	District	•
1.	Erf 208 Esikhawini H	N9	637m²	T52530/1999	None	Residential	Human	King	Residential
							Settlement	Cetshwayo	accommodation
2.	Erf 236 Esikhawini H	GN	376m²	T52530/1999	None	Residential	Human	King	Residential
							Settlement	Cetshwayo	accommodation
3.	Erf 287 Esikhawini H	N9	376m²	T52530/1999	None	Residential	Human	King	Residential
							Settlement	Cetshwayo	accommodation
4.	Erf 440 Esikhawini H	N9	394m²	T52530/1999	None	Residential	Human	King	Residential
							Settlement	Cetshwayo	accommodation
5.	Erf 441 Esikhawini H	N9	394m²	T52530/1999	None	Residential	Human	King	Residential
							Settlement	Cetshwayo	accommodation
9.	Erf 454 Esikhawini H	N9	764m²	T52530/1999	None	Residential	Human	King	Residential
							Settlement	Cetshwayo	accommodation
7.	Erf 502 Esikhawini H	N9	711m^2	T52530/1999	None	Residential	Human	King	Residential
							Settlement	Cetshwayo	accommodation
8.	Erf 800 Esikhawini H	N9	$410m^{2}$	T52530/1999	None	Residential	Human	King	Residential
							Settlement	Cetshwayo	accommodation
9.	Erf 819 Esikhawini H	N9	421m²	T52530/1999	None	Residential	Human	King	Residential
							Settlement	Cetshwayo	accommodation
10.	Erf 820 Esikhawini H	N9	421m²	T52530/1999	None	Residential	Human	King	Residential
							Settlement	Cetshwayo	accommodation

KWAZULU-NATAL LAND ADMINISTRATION AND IMMOVABLE ASSET MANAGEMENT ACT, 2014 (ACT No. 2 OF 2014)

NOTICE IN TERMS OF SECTION 5 (3) OF THE KWAZULU-NATAL LAND ADMINISTRATION AND IMMOVABLE ASSET MANAGEMENT ACT, 2014 (ACT NO. 2 OF 2014)

In terms of Section 5 (2) of the KwaZulu-Natal Land Administration and Immovable Asset Management Act, 2014 (Act No. 2 of 2014), , Member of the Executive Council for Human Settlements and Public Works of the KwaZulu-Natal Provincial Government hereby give notice that I intend disposing the below mentioned properties by way of Donation, to the Umhlatuze Municipality for Human Settlement purposes.

Residential Human Settlement Settlement Settlement Settlement	Property description	Registration Division	Extent	Title Deed No:	Applicable rights	Current	Current Heade	Magisterial District	Improvements:
None Residential Human King Settlement Cetshwayo	Erf 898 Ngwelezane A GU 2,4795ha	2,4795ha	T	T64286/2000	None	Residential	Human	King	Residential
None Residential Human King Settlement Cetshwayo							Settlement	Cetshwayo	accommodation
None Residential Human King Settlement Cetshwayo	Erf 899 Ngwelezane A GU 1,0825ha	1,0825ha		T64286/2000	None	Residential	Human	King	Residential
None Residential Human King Settlement Cetshwayo None Residential Human King None Residential Human King None Residential Human King Settlement Cetshwayo							Settlement	Cetshwayo	accommodation
None Residential Human King Settlement Cetshwayo	Erf 988 Ngwelezane A GU 465m²	465m²		T64286/2000	None	Residential	Human	King	Residential
None Residential Human King Settlement Cetshwayo None Residential Human King None Residential Human King None Residential Human King Settlement Cetshwayo Settlement Cetshwayo None Residential Human King Settlement Cetshwayo None Residential Human King Settlement Cetshwayo None Residential Human King Settlement Cetshwayo Settlement Cetshwayo None Residential Human King Settlement Cetshwayo Settlement Cetshwayo None Residential Human King Settlement Cetshwayo None Residential Human King Settlement Cetshwayo None Residential Human King Settlement Cetshwayo							Settlement	Cetshwayo	accommodation
None Residential Human King Settlement Cetshwayo Settlement Cetshwayo None Residential Human King Settlement Cetshwayo	Erf 990 Ngwelezane A GU 465m²	465m²		T64286/2000	None	Residential	Human	King	Residential
None Residential Human King None Residential Human King							Settlement	Cetshwayo	accommodation
None Residential Human King Settlement Cetshwayo Settlement Cetshwayo None Residential Human King Settlement Cetshwayo	Erf 991 Ngwelezane A GU 465m²	465m²		T64286/2000	None	Residential	Human	King	Residential
None Residential Human King							Settlement	Cetshwayo	accommodation
None Residential Human King None Residential Human King Settlement Cetshwayo Settlement Cetshwayo None Residential Human King Settlement Cetshwayo Settlement Cetshwayo Settlement Cetshwayo None Residential Human King Settlement Cetshwayo None Residential Human King Settlement Cetshwayo Settlement Cetshwayo None Residential Human King Settlement Cetshwayo Settlement Cetshwayo Settlement Cetshwayo	Erf 992 Ngwelezane A GU 766m²	766m²		T64286/2000	None	Residential	Human	King	Residential
None Residential Human King Settlement Cetshwayo None Residential Human King Settlement Cetshwayo None Residential Human King Settlement Cetshwayo Settlement Cetshwayo Settlement Cetshwayo Settlement Cetshwayo Settlement Cetshwayo None Residential Human King Settlement Cetshwayo None Residential Human King Settlement Cetshwayo Settlement Cetshwayo Settlement Cetshwayo							Settlement	Cetshwayo	accommodation
None Residential Human King Settlement Cetshwayo Settlement Cetshwayo None Residential Human King Settlement Cetshwayo	Erf 994 – 999 Ngwelezane A GU 465m²	465m²		T64286/2000	None	Residential	Human	King	Residential
None Residential Human King Settlement Cetshwayo None Residential Human King Settlement Cetshwayo Settlement Cetshwayo Settlement Cetshwayo None Residential Human King Settlement Cetshwayo Settlement Cetshwayo Settlement Cetshwayo Settlement Cetshwayo Settlement Cetshwayo							Settlement	Cetshwayo	accommodation
None Residential Human King None Residential Human King Settlement Cetshwayo Settlement Cetshwayo None Residential Human King Settlement Cetshwayo Settlement Cetshwayo Settlement Cetshwayo Settlement Cetshwayo Settlement Cetshwayo None Residential Human King	Erven 454 – 457 Nseleni A GU 450m²	450m²		T64291/2000	None	Residential	Human	King	Residential
None Residential Human King None Residential Human King None Residential Human King Settlement Cetshwayo Settlement Cetshwayo None Residential Human King None Residential Human King Settlement Cetshwayo Settlement Cetshwayo			_				Settlement	Cetshwayo	accommodation
None Residential Human King None Residential Human King None Residential Human King Settlement Cetshwayo Settlement Cetshwayo Settlement Cetshwayo Settlement Cetshwayo Settlement Cetshwayo	Erf 459 Nseleni A GU 600m²	600m²		T64291/2000	None	Residential	Human	King	Residential
None Residential Human King None Residential Human King None Residential Human King None Residential Human King Settlement Cetshwayo Settlement Cetshwayo							Settlement	Cetshwayo	accommodation
None Residential Human King None Residential Human King None Residential Human King Settlement Cetshwayo Settlement Cetshwayo	Erven 463 – 465 Nseleni A GU 450m²	450m ²		T64291/2000	None	Residential	Human	King	Residential
None Residential Human King None Residential Human King Settlement Cetshwayo							Settlement	Cetshwayo	accommodation
None Residential Human King Settlement Cetshwayo Settlement Cetshwayo	Erven 467 – 477 Nseleni A GU 450m²	450m²		T64291/2000	None	Residential	Human	King	Residential
None Residential Human King Settlement Cetshwayo							Settlement	Cetshwayo	accommodation
Cetshwayo	Erf 480 Nseleni A GU 450m²	450m²		T64291/2000	None	Residential	Human	King	Residential
							Settlement	Cetshwayo	accommodation

_	_	_	_	_		_	_	_	_	_	_	_	_	_	_
Residential accommodation															
King Cetshwayo															
Human Settlement															
Residential															
None															
T64291/2000	Unregistered	Unregistered													
450m²	488m²	539m²	450m²	450m²	450m²	599m²	1114m²	500m²	500m²	516m²	516m²	516m²	1,5592ha	954m²	662m²
no	no	no	no	ПЭ	no	GO	no	GO	no	no	ПЭ	ОЭ	GO	GO	GÜ
Erf 481 Nseleni A	Erf 482 Nseleni A	Erf 483 Nseleni A	Erf 484 Nseleni A	Erf 487 Nseleni A	Erf 488 Nseleni A	Erf 489 Nseleni A	Erf 490 Nseleni A	Erven 491 – 495 Nseleni A	Erven 497 – 500 Nseleni A	Erf 633 Nseleni A	Erf 637 Nseleni A	Erven 641 & 642 Nseleni A	Erf 762 Nseleni A	Erf 314 Vulindlela A	Erf 117 Vulindlela A
23.	24.	25.	26.	27.	28.	29.	30.	31.	32.	33.	34.	35.	36.	37.	38.

Written representations with regard to the proposed disposal can be made, within thirty (30) days of the publication of this notice to the Head: Public Works (KwaZulu-Natal) at the address hereunder for consideration

Contact details

Head: Public Works KZN

POSTAL ADDRESS PHYSICAL ADDRESS

PIETERMARITZBURG Private Bag X9041 O.R. Tambo House

191 Prince Alfred Street **Pietermaritzburg**

3200

Attention: Ms. R. Asaram/ Deputy Director: Disposals (033) 355 5472

Mr. N.M. Sibiya

Honourable MEC: Human Settlements and Public Works

Date

PROVINCIAL NOTICE 110 OF 2021



KWAZULU-NATAL GAMING AND BETTING BOARD

1. NOTICE OF AN APPLICATION RECEIVED FOR RELOCATION OF A BETTING BUSINESS TO OTHER PREMISES

In terms of sections 4(1) (b) and 4(3), read with section 4(4) of the Promotion of Administrative Justice Act, 2000 (Act No.3 of 2000) as amended, notice is hereby given of the application in terms of Sections 44 (1) and 120 (1) of the KwaZulu-Natal Gaming and Betting Act, 2010 (Act No.8 of 2010) for the relocation of the below mentioned betting business, the full particulars of the applicant are set out in the table below:

APPLICANT	CURRENT LOCATION OF PREMISES	PROPOSED LOCATION OF PREMISES
Marshalls World of Sport KZN1 (Pty) Ltd Bookmaking Right Ethek39	341 Griffiths Mxenge Highway Umlazi Durban	The Atrium Shops 56 & 57 430 Peter Makoba Road Overport Durban

2. Public inspection of application

The above mentioned application will, subject to any ruling by the Board to the contrary in accordance with the provisions of section 34 of the KwaZulu-Natal Gaming and Betting Act, 2010 (Act No. 08 of 2010) read with Regulation 14, be open for public inspection at the offices of the Board at the addresses mentioned below for the period from **07 October 2021 to 26 October 2021.**

KwaZulu-Natal Gaming & Betting Board 1 George MacFarlane drive Redlands estate Wembley Pietermaritzburg 3201

Or

KwaZulu-Natal Gaming & Betting Board 22 Dorothy Nyembe Street 18th Floor, Marine Building Durban

3. Invitation to lodge representations

Interested persons are hereby invited to lodge any representations in respect of the application by **no** later than **16:00** on **26 October 2021**. Representations should be in writing and must contain at least the following information:

- (a) The name of the applicant to whom the representations relate
- (b) The ground(s) on which representations are made.
- (c) The name, address telephone number of the person submitting the representations.
- (d) An indication as to whether or not the person making the representations wishes to make oral representations when the Board hears the application.

Any representations that do not contain all of the information referred to in paragraph 3 above, will be deemed not to have been lodged with the Board and will not be considered by the Board.

Representations should be addressed to: The Chief Executive Officer KwaZulu-Natal Gaming and Betting Board Private Bag X9102 PIETERMARITZBURG 3200

Or faxed to: (033) 3427853.

PROVINSIALE KENNISGEWING 110 VAN 2021



KWAZULU-NATAL DOBBEL EN WEDDERY RAAD

1. KENNISGEWING VAN AANSOEKE ONTVANG VIR VERWYDERING EN VERHOUDING VAN PRIMÊRE WEDDERY BESIGHEDE AAN ANDER PREMIES

Ingevolge van artikel 4(1) (b) en 4(3), saamgelees met artikel 4(4) van die Promotion of Administrative Justice Act, 2000 (Act No.3 of 2000) soos gewysig, kennisgewing word hiermee gegee van die aansoek ontvang ingevolge artikels 44 (1) en 120 (1) van die KwaZulu-Natal Dobbelary en Weddery Wet, 2010 (Wet No 8 van 2010) vir die hervestiging van die onderstaande primêre weddery besigheid, die volledige besonderhede van die aansoeker word in die tabel hieronder uiteengesit:

APPLIKANT	HUIDIGE ADRES	VOORGESTELDE ADRES
Marshalls World of Sport KZN1 (Pty) Ltd Bookmaking Right Ethek39	341 Griffiths Mxenge Highway Umlazi Durban	The Atrium Shops 56 & 57 430 Peter Makoba Road Overport Durban

3. Openbare inspeksie van aansoeke

Die aansoek lê, behoudens enige teenstrydige reëling deur die raad in ooreenstemming met die bepalings van artikel 34 van die KwaZulu-Natal Dobbelary en Weddery Wet, 2010 (Wet No. 08 van 2010) gelees met Regulasie 14, vir openbare inspeksie ter insae by die kantoor van die Raad by die ondergemelde adres vir die tydperk van **07 Oktober 2021 to 26 Oktober 2021**.

KwaZulu-Natal Dobbelary en Weddery Raad 1 George MacFarlane Drive Redlands Estate Wembley Pietermaritzburg 3201

Of

KwaZulu-Natal Dobbelary en Weddery Raad 22 Dorothy Nyembe Street 18th Floor, Marine Building Durban 4001

4. Uitnodiging om vertoë te rig

Belanghebbende persone word hierby uitgenooi om enige vertoë ten opsigte van die aansoeker te rig teen nie later as **16:00** op **26 Oktober 2021**. Vertoë moet skriftelik geskied en moet minstens die volgende inligting bevat:

- (a) Die name van die aansoeker waarop die vertoë betrekking het;
- (b) Die grond(e) waarop die vertoë berus;
- (c) Die naam, adres en telefoonnommer van die persoon wat die vertoë rig en
- (d) 'n Aanduiding of die persoon wat die vertoë rig ook mondelikse vertoë wil rig, aldan nie, wanneer die raad die aansoek aanhoor.

Enige vertoë wat nie al die besonderhede bevat wat in paragraaf 3 vermeld word nie, sal geag word nie by die raad ingedien te wees nie en sal nie deur die raad oorweeg word nie.

Vertoë moet gerig word aan: Die Hoof- Uitvoerende Beampte KwaZulu-Natal Dobbelary en Weddery Raad Private Sak 9102 Pietermaritzburg 3200

Of per faks gestuur word na: (033) 342-7853



IBHODI YEZOKUGEMBULA YAKWAZULU-NATALI

1. ISAZISO NGESICELO ESAMUKELIWE SOKUSHINTSHWA KWENDAWO YOKUGEMBULA

Ngokwesigaba 4(1)(b) no 4(3), sifundwa nesigaba 4(4) ngaphansi koMthetho oKhuthaza Ukwaziswa koMphakathi (uMthetho No. 3 ka 2000), nangokwe sigaba 44(1) kanye nesigaba 120(1) ngaphansi koMthetho wezokuGembula waKwaZulu-Natali, (uMthetho No. 08 ka 2010), ngalokhu lapha kunikezwa isaziso ngesicelo sokushintshwa kwendawo yokugembula. Ngenzansi igama lenkampani efake isicelo kanye nekheli layo:

UMFAKISICELO	INDAWO YOKUSEBENZELA KWAMANJE	INDAWO EKUZOTHUTHELWA KUYONA
Marshalls World of Sport KZN1 (Pty) Ltd Bookmaking Right Ethek39	341 Griffiths Mxenge Highway Umlazi Durban	The Atrium Shops 56 & 57 430 Peter Makoba Road Overport Durban

2. Ukuhlolwa kwesicelo ngumphakathi

Lesi sicelo esibalulwe ngenhla, kuye ngokuhambisana nanoma yisiphi isinqumo seBhodi esiphikisayo ngokwezinhlinzeko zesigaba 34 soMthetho wezokuGembula waKwaZulu-Natali ka 2010 (uMthetho No. 08 ka 2010) ufundwe kanye Nomthethonqubo 14, isicelo sizokwazi ukubonwa ngumphakathi emahhovisi eBhodi kuleli kheli elibhalwe ngezansi esikhathini esisukela kumhla zingu **07 uMfumfu 2021 kuya mhla zinga 26 uMfumfu 2021.**

KwaZulu-Natal Gaming and Betting Board 1 George MacFarlane Drive Redlands Estate Wembley Pietermaritzburg 3201

Noma ku

KwaZulu-Natal Gaming and Betting Board 22 Dorothy Nyembe Street 18th Floor, Marine Building Durban 4001

4. Isimemo sokwenza izethulo

Abantu abanentshisekelo bayamenywa ukuba benze izethulo kungakadluli **umhlaka 26 uMfumfu 2021** ngaphambi **kwehora lesine ntambama**. Izethulo kufanele zibhalwe futhi zibe nalemininingwane elandelayo:

- (a) Igama lomfakisicelo izethulo eziqondene naye;
- (b) Izizathu izethulo ezenziwa ngaphansi kwazo;
- (c) Igama, ikheli kanye nenombolo yocingo yomuntu oletha izethulo; kanye;
- (d) Nokubalula ukuthi umuntu owenza izethulo ufisa ukwenza izethulo ngomlomo uma iBhodi isilalela isicelo.

Noma iziphi izethulo ezingaluqukethe lonke lolu lwazi olubalulwe endimeni 3 ngenhla zizothathwa ngokuthi azikaze zethulwe kwiBhodi futhi iBhodi angeke izicubungule.

Izethulo kufanele zithunyelwe ku:

The Chief Executive Officer KwaZulu-Natal Gaming and Betting Board Private Bag X9102 PIETERMARITZBURG 3200

Noma zithunyelwe ngesikhahlamezi kule nombolo: (033) 3427853

PROVINCIAL NOTICE 111 OF 2021



PROVINCIAL GAZETTE

DEPARTMENT OF CO-OPERATIVE GOVERNANCE AND TRADITIONAL AFFAIRS

REQUEST FOR PUBLIC COMMENT ON THE DRAFT KZN PROVINCIAL SPATIAL DEVELOPMENT FRAMEWORK (PSDF) FOR THE KWAZULU-NATAL PROVINCE

The MEC for COGTA, Mr. S.E. Hlomuka, hereby publishes, in terms of section 15(6)(a) and (b) of the Spatial Planning and Land Use Management Act, 2013 (Act No. 16 of 2013) the Draft KZN Provincial Spatial Development Framework for public comment.

The public, interested and affected parties, organisations and institutions are invited to submit written representations on the above-mentioned Draft KZN Provincial Spatial Development Framework to the undermentioned address, within 90 days after the publication of this notice.

All submissions must be addressed to:

For attention:

The Chief Director: Municipal Planning

KwaZulu-Natal Department of Co-operative Governance and Traditional Affairs

Private Bag X9078 Pietermaritzburg, 3200

Comments and enquiries can be sent to the following email address:

E-mail: PSDF@kzncogta.gov.za

The Draft KZN Provincial Spatial Development Framework is available:

On the KZN COGTA website: https://www.kzncogta.gov.za/psdf/

On Respective KZN Municipal Websites

Alternatively, hard copies of the Draft KZN Provincial Spatial Development Framework may be accessed on weekdays between 08h00 and 16h00 at:

KwaZulu-Natal Department of Co-operative Governance and Traditional Affairs:

271 Church Street 7 Buro Crescent
Floor 2, Room 1 or Floor 2, Room 202
Southern Life Plaza COGTA Office
Pietermaritzburg Durban- Mayville

• All main Public Libraries, All District and Municipal Planning offices, All District Administration offices (Local Houses) for Traditional Councils, Traditional Council offices and Community Service Centers (CSCs).



IGAZETHI YESIFUNDAZWE

UMNYANGO WEZOKUBUSA NGOKUBAMBISANA KANYE NEZINDABA ZOMDABU

ISICELO SEMIBONO YOMPHAKATHI MAQONDANA NOHLAKA LOHLELO LOKUTHUTHUKISWA KWEZINDAWO (I-PSDF) LWESIFUNDAZWE SAKWAZULU-NATALI

UNgqongqoshe wakwa-COGTA, uMnu S.E. Hlomuka, ngokwesigaba 15(6)(a) no (b) soMthetho Wezokuhlelwa Kwezindawo kanye Nokulawulwa Kokusetshenziswa Komhlaba, wezi-2013 (uMthetho No. 16 wezi-2013), lapha ushicilela uHlaka LoHlelo Lokuthuthukiswa Kwezindawo lweSifundazwe saKwaZulu-Natali, ukuze umphakathi uphawule ngalo.

Umphakathi, izinhlangano kanye nezikhungo ezinentshisekelo nezithintekayo ziyamenywa ukuba zilethe izethulo ezibhaliwe ezimaqondana nalolu Hlelo Lokuthuthukiswa Kwezindawo Lwesifundazwe sakwaZulu-Natali oluseluhlaka olubalulwe lapha ngenhla, kuleli kheli elilapha ngezansi, zingakapheli izinsuku ezingama-90 kushicilelwe lesi saziso.

Zonke izethulo kumele zithunyelwe kanje:

Ziqondiswe ku:

The Chief Director: Municipal Planning

KwaZulu-Natal Department of Co-operative Governance and Traditional Affairs

Private Bag X9078 Pietermaritzburg, 3200

Imibono nemibuzo ingathunyelwa kuleli kheli le-imeyli elilandelayo:

I-imeyli: PSDF@kzncogta.gov.za

Luyatholakala uHlaka loHlelo Lokuthuthukiswa Kwezindawo Lwesifundazwe saKwaZulu-Natali:

Kusizindalwazi sakwa-COGTA waKwaZulu-Natali esithi: https://www.kzncogta.gov.za/psdf/

Nakuzizindalwazi zoMasipala baKwaZulu-Natali.

Ngale kwalokho, amakhophi aphathekayo oHlaka loHlelo Lokuthuthukiswa Kwezindawo Lwesifundazwe ayatholakala phakathi nezinsuku kusuka ngehora le-08h00 kuya ngehora le-16h00 kula mahhovisi:

uMnyango Wezokubusa Ngokubambisana kanye Nezindaba Zomdabu KwaZulu-Natali:

271 Church Street 7 Buro Crescent
Floor 2, Room 1 noma Floor 2, Room 202
Southern Life Plaza COGTA Office
Pietermaritzburg Durban - Mayville

• Kuyo yonke iMitapo Yolwazi yomphakathi emikhulu, wonke amahhovisi abhekele ezokuhlela koMasipala Bezifunda nabeziNdawo, amahhovisi eZifunda eMikhandlu Yobukhosi kanye nakuZikhungo Zomphakathi (ama-CSC).

PROVINCIAL NOTICE 112 OF 2021

In terms of Section 5 (2) of the KwaZulu-Natal Land Administration and Immovable Asset Management Act, 2014 (Act No. 2 of 2014), I Mr. N.M. Sibiya, Member of the Executive Council for Human Settlements and Public Works of the KwaZulu-Natal Provincial Government hereby give notice that I intend disposing the below mentioned properties to the University of KwaZulu-Natal for use by Nelson Mandela Medical School.

NOTICE IN TERMS OF SECTION 5 (3) OF THE KWAZULU-NATAL LAND ADMINISTRATION AND IMMOVABLE ASSET MANAGEMENT ACT, 2014 (ACT

NO. 2 OF 2014)

KWAZULU-NATAL LAND ADMINISTRATION AND IMMOVABLE ASSET MANAGEMENT ACT, 2014 (ACT No. 2 OF 2014)

Property description	Street Address	Extent:	Title Deed No.	Applicable rights	Current Zoning	Current Usage	Magisterial District	Improveme nts:
Portion 1 of Erf 8489 Durban	719 Umbilo Rd, Umbilo, Berea, 4001	1.2230ha			Education	University / School of Medicine	Ethekwini	None
			T10494/1952	None			Municipality	
	719 Umbilo Rd,					University /		
	Umbilo, Berea, 4001			None	Education	School of	Ethekwini	None
Remainder of Erf 8489 Durban		0.4654ha	T3209/1953			Medicine	Municipality	
	719 Umbilo Rd,			None	Education	University / School of	Ethekwini	None
Erf 8487 Durban	Umbilo, Berea, 4001	0.2643ha	T2037/1938			Medicine	Municipality	

Written representations with regard to the proposed disposal of a right can be made, within thirty (30) days of the publication of this notice to the Head: Public Works (KwaZulu-Natal) at the address hereunder for consideration

Private Bag X 9041 Pietermaritzburg Postal Address 3200 Head: Public Works KZN 191 Prince Alfred Street Attention: Mr S. Tsama Physical Address Pietermaritzburg

Contact details

Enquiries person: Mr. S. Tsama Tel. No.: (033) 260 4204 Fax. No. :(033) 260 4191

> Honourable MEC: Human Settlements and Public Works Mr. N.M. Sibiya

Date

This gazette is also available free online at www.gpwonline.co.za

Printed by and obtainable from the Government Printer, Bosman Street, Private Bag X85, Pretoria, 0001. Contact Centre Tel: 012-748 6200. eMail: info.egazette@gpw.gov.za Publications: Tel: (012) 748 6053, 748 6061, 748 6065